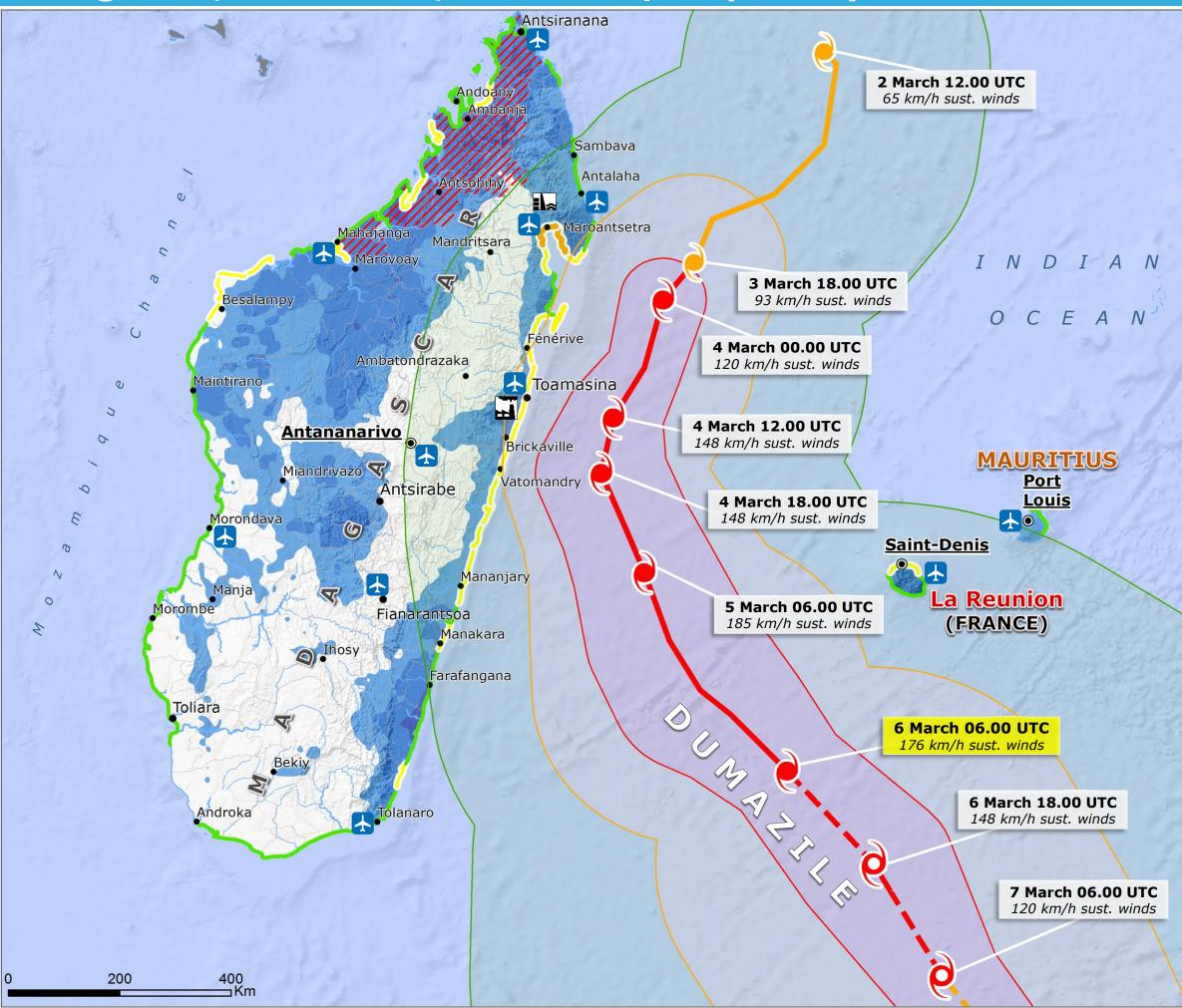
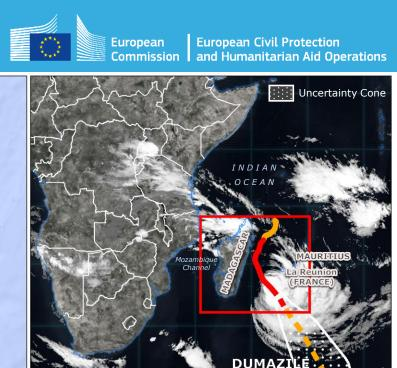
Emergency Response Coordination Centre (ERCC) – DG ECHO Daily Map | 06/03/2018 Madagascar, La Réunion, Mauritius | Tropical Cyclone DUMAZILE



© European Union, 2018. Map produced by JRC. The boundaries and the names shown on this map do not imply official endorsement or acceptance by the European Union.



7-DAYS RAINFALL FORECAST Source: NOAA/GFS



250-500 mm 100-250 mm 50-100 mm

Antananarivo



La Reunion (FRANCE)

MAURITIUS

INDIAN

OCEAN

6 March 16.00 UTC 6 March 18.00 UTC

TROPICAL CYCLONE Observed position Forecast position

INTENSITY

e > 118 km/h

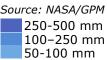
🤶 63 - 118 km/h

WIND BUFFER 63-92 km/h 93-118 km/h > 118 km/h STORM SURGE JRC, METEO: HWRF 0.2-0.5 m 0.5-1 m > 1 m Dam

Chemical Plant

PAST 7-DAYS

RAINFALL



COMMUNITY ADVISORY As of 6 March



Heavy Rain Red Alert (Source: <u>Meteo</u> <u>Madagascar</u>)



Heavy Rain, Strong Wind, Thunderstorms and High Wave Alert (Source: <u>Meteo France</u> <u>La Réunion</u>)

Aaa Strong Wind and High Wave Warning (Source: <u>Mauritius MET</u> <u>Service</u>)

