
F 731 .D26 Copy 1

THE GEOGRAPHY OF MONTANA

DAVIS AND M° BAIN







BY SHELDON E. DAVIS, PH.D.,

President State Normal College, Dillon

AND

J. FORD MCBAIN, A.M.

Professor of Science, State Normal College, Dillon

Map Studies. — 1. From the political map of the United States in your textbook determine what proportion of the boundary between our country and Canada is also the northern boundary of Montana.

2. Using the scale of miles, determine the distance across Montana from east to west. Using a railroad time table, compare this distance with the shortest railroad mileage across the state from east to west.

3. By means of east-west and north-south measurements estimate the area of the state. Compare the result with the area given in the Appendix. Which states are larger than Montana?

4. Compare the area and population of Montana with those of France. What is the population per square mile in each case? How many times as large as Illinois is Montana? How many times as great is the population of Illinois?

5. Compare the distance across Montana from east to west with that from New York to Chicago. Using a time table, compare the time required to travel from the most western station in Montana to the Dakota boundary with that required to go by rail from the last eastern Montana station to Chicago.

6. Name all the states which border upon Montana; the Canadian provinces. What parallel marks 8. The Missouri River is formed by the junction of three rivers near Three Forks. What is the source of each of these rivers? Account for the name of each. Find three branches of the Missouri in Montana; notice that the largest of these crosses the boundary into Dakota before uniting with the Missouri. Account for the fact that the Missouri is a clear stream in its upper course and very muddy in its lower course.

9. Where would you go in Montana if you wished to find a hill which drained from one side into the Atlantic and from the other into the Pacific? What two rivers in Montana flow toward the west and drain at last into the Pacific Ocean? Montana is the only state whose surface drains into three oceans; what part of Montana drains into the Arctic Ocean?

10. On the black-and-white map (page 5) locate the continental divide. In general would a train be going uphill or downhill in going from Butte to Missoula? Locate the following mountain ranges — Beartooth, Bitter Root, Mission, Belt, Little Rockies, Crazy.

11. Locate by county all Montana cities which have a population of more than 10,000 people. Locate the county in which you now are and name the counties which border upon it. Write the names of

the northern boundary of Montana? What natural boundary marks most of the line between Montana and Idaho?

7. From the map on the following page estimate the approximate elevation of the place where you live. The average elevation of all the earth's land surface is 2200 feet. What proportion of Montana's surface do you estimate to be higher? What parts to of the state have an elevation of less than 2000 feet?

the five counties which seem to you largest. Referring to the table in the Appendix, how many of the five largest did you name?

12. On Fig. 1, locate as accurately as you can the scene represented by each picture in this supplement. See if the map explains the smoothness or roughness of the land in each case. Also, identify on the map the streams and mountains wherever these are shown.

Copyright, 1923, by The Macmillan Company

23-10913

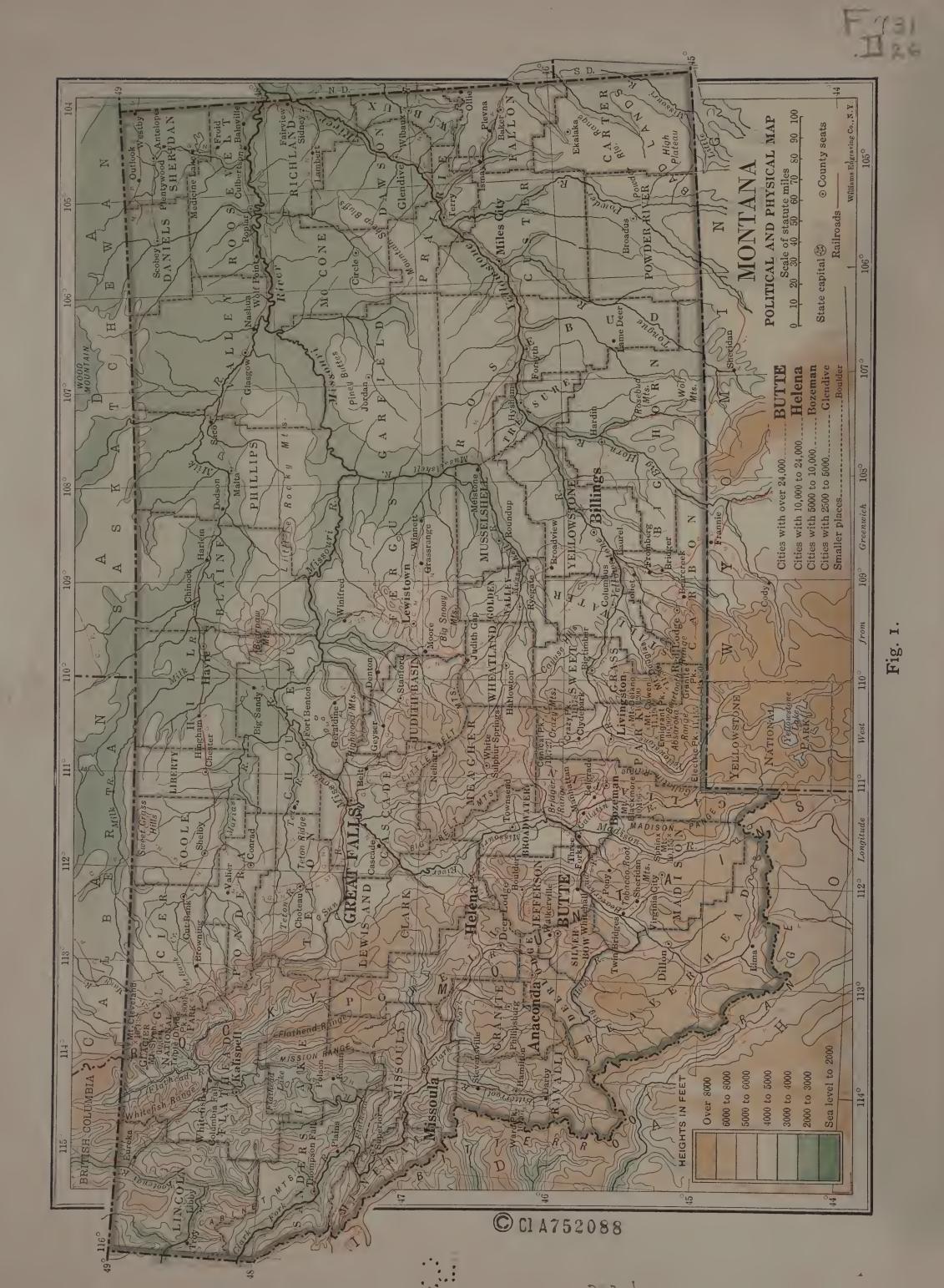




Fig. 2. — A nine hundred acre wheat field in eastern Montana Here you see a typical eastern-Montana landscape — gently rolling farm land with hills in the distance.

Why "Montana" — the mountain state? — A glance at the map of the Western States Two natural (main text, Fig. 175) shows surface divisions clearly the two natural physical regions into which Montana is divided. With surface resembling that of the Dakotas, the Great Plains region extends far into the state. The elevation of these plains at the eastern boundary is in most places more than 2000 feet, though the Missouri and Yellowstone valleys include small areas lower than this.

a hard (I is im

The map might at first sight appear to indicate that the eastern section of Montana is

I. Eastern
Montana not a
level plaina level plain, but traveling across
the state from east to west
proves this not to be true.Nearly everywhere the vast stretches of level
land are surmounted by hills, buttes, and
rim rocks. In most places something which
travelers from the plains states are likely to
call "mountains" may be seen, and these be-
come more rugged and more frequent as one
approaches the mountains themselves, which
at first seem to stand out upon the plains.

Eastern Montana, north of the Missouri River, is comparatively level. It is part of the region once ^{2. Surface} north and south covered by the great ice sheet ^{of the Missouri} (main text, Fig. 8). South of

the Missouri the valleys are more deeply cut and there are more rocky hills.

The Bad Lands common to southwest South Dakota, northeast Wyoming, and southeast Montana have been eroded by action of water and wind until the rocks show many strange forms, some resembling temples, towers, and castles. Vegetation in the Bad Lands is usually scant. Many fossil remains of prehistoric animals have been found in this region.

Like eastern Washington and Idaho, the western third of Montana is mountainous. The main range of the Rocky Mountains, which forms the Continental Divide, is paralleled by ^{3. Continental} Divide and neighboring ranges other ranges, most of these being east of the divide itself. Ranges are close together and valleys narrow, though a few ranges on the east of the divide are many miles out upon the high plains.



Fig. 3. — In the Bad Lands

The highest range, the Beartooth, includes Granite Peak (altitude 12,850 feet), the high-4. Highest and est point in the state. Most of lowest points the mountainous section of the state has an elevation in excess of 5000 feet, though many valleys are much lower. According to the United States Geological Survey the lowest point in Montana is in the Kootenai Valley, 1800 feet.

The Continental Divide separates drainage systems of Atlantic, Pacific, and Arctic slopes.

The Missouri from its formation at Three Forks by the union of the Jeffer- How Montana son, Madison, and is drained Gallatin rivers, breaks through the mountains north of Helena and enters the plains, flowing northeast. At Great Falls the river descends in several falls and rapids more than 500 feet. The rest of its course is mainly in an easterly direction.

West of the Divide is the

Kootenai, which rises in Canada and flows across the northwestern corner of the state, draining only a small section of Montana. Clark Fork, rising not far from Butte, flows northwest. As Clark Fork of the Columbia, it crosses the line into Idaho. It receives the Bitter Root and other large tributaries. Small streams rising in the northern part of Glacier Park drain into the Saskatchewan.

If Montana's surface be considered as a whole, mountains are seen to be the most



Fig. 4. — A sweet cherry orchard in the Bitter Root Valley Contrast this scene, typical of western Montana, with Fig. 2.

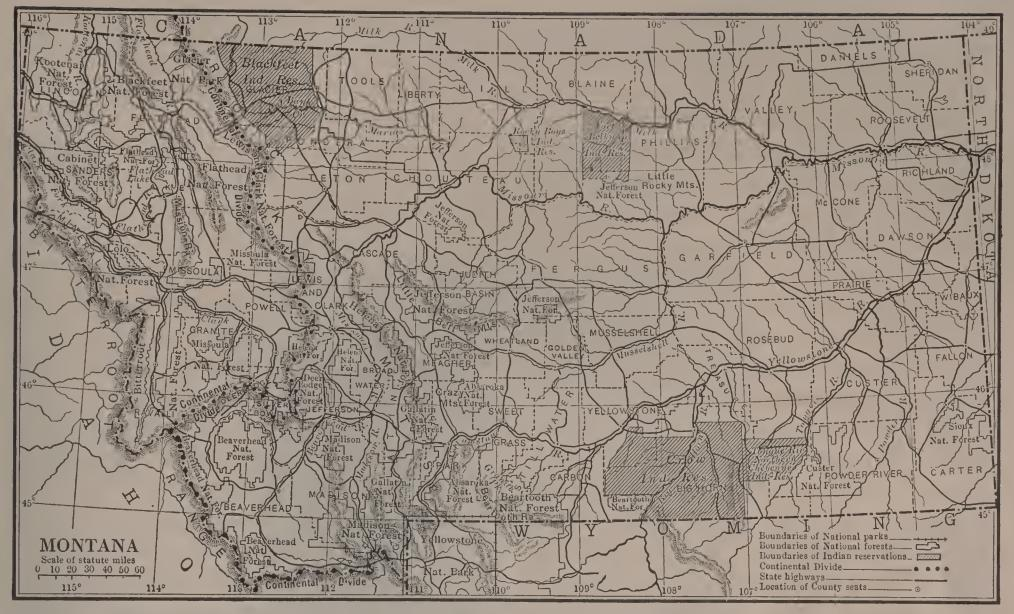


Fig. 5. — Drainage and transportation map of Montana, showing also Indian Reservations and National Forests

characteristic feature. In the western half of the state one is hardly ever far from them; in many places their rugged tops outline the horizon on all sides. Truly Montana is rightly named — the mountain state.

Facts to be especially well fixed. — 1. Area of the state. 2. Approximate distance across Montana from east to west. 3. Two surface divisions. 4. Location of highest and lowest elevations. 5. The two principal drainage systems.

Problems for independent study

Mean elevation	
State	Feet
Montana	3400
Idaho	5000
Wyoming	6700
Oregon	3300
North Dakota	1900
South Dakota	2200
Washington	1700
Colorado	6800
Utah	6100
United States	
(exclusive of Alaska)	2500

1. What does "mean elevation" mean to you after reading the preceding paragraphs? 2. How much above Montana's mean elevation is Granite Peak? 3. How much lower than the mean elevation is the lowest point in the Kootenai Valley? 4. Compare the mean elevation of Montana with that of adjoining states. With that of the United States.

5. The Kootenai and Flathead excepted, no river in Montana flows south. Account for this fact.

How the climate and other natural resources of Montana have favored settlement. — Most of Montana is in Relation bethat part of North America tween Montana's climate which has "mild summers and and agriculextreme winters" (main text, tural possibilities Fig. 12). This does not mean I. What is that summers are never hot; in meant by "mild summers and at least half of the state, many extreme winters" days are as hot as in the North Central States, though the nights are usually cool. "Extreme winters" also is not a term which, as used here, indicates long-continued severe cold.

For several reasons it is difficult for those who are not familiar with mountain regions 2. How climate to understand Montana climate. varies locally It may be excessively cold up in the mountains and merely cool, or moderately cold, in the valley. Vigorous winds may blow almost constantly in one valley while there are few windy days in another. Windswept plains are colder than protected valleys and seem even colder than they are.

The prevailing dryness of the atmosphere greatly decreases the discomfort of cold or

3. How dryness modifies the effects of extreme temperature hot weather when compared with the same or less extreme degrees of temperature in more humid climates. Thus those who live in Illinois, Iowa, or Kansas

read of the extremely low temperature occasionally recorded in Montana and wonder how friends or relatives can "stand such cold." Montana visitors who go East are likewise surprised to feel that they are "freezing with a damp cold" even when the thermometer is not registering a low temperature.

Another peculiarity of the Montana climate is the thin air common to regions of high altitude. This results in bril-4. How altiliant sunlight with great warmth tude affects climate while the air may be uncomfortably cool in the shadows. The air cools rapidly after sundown, resulting in cool nights, especially in the higher sections of the state. The operation of many well-known climatic laws is easily discovered in Montana. Temperature always decreases as altitude increases, except where cold air sinks to the bottom of small, pocket-like valleys, which

may on that account be colder at times than the hills surrounding them.

Montana lies in the region of prevailing westerlies (main text, Fig. 242). This accounts for the warm winds, <u>5. Chinooks</u> known as Chinooks, which so and their effects frequently melt the snows and raise the winter temperatures (main text, pages 147, 184). Winds from the west are descending as they pass over the state; how does this affect the temperature (page 235)?

In seeking an explanation of the warm Chinook winds, the cause of rainfall is also discovered, and it may be seen why Montana is mainly a region of deficient rainfall (main text,

Figs. 13, 18). The winds, passing over several mountain ranges to the west, are cooled and lose a large portion of their moisture, giving parts of Washington and Oregon heavy precipitation. (See main text, page 132.) Not only have the winds parted with most of their water vapor, but since they are descending, their temperature increases and their water-carrying power is greater. During much of the time they are drying winds instead of rain-bringing winds (main text, pages 232-235).

Rainfall may be influenced locally by mountains. Eastern slopes usually have less rain or snow than western slopes. As an illustration, precipitation at Bozeman averages nearly twenty inches and at Livingston, not more than twenty-five miles distant, it is about fifteen inches. Many ranges are snow-covered during more than half of the year while others may never have snow to cover their barren surface. One slope of a range may be covered with trees while the other is bare. "Talking about the weather" is sometimes regarded as idle talk, but there are practical reasons for understanding climate and its local variations in Montana. Many settlers

8. Why is it necessary to study our climate

have tried to establish homesteads upon slopes too dry for farming. Two regions of equal annual rainfall might at first

thought seem to be equally valuable for

agriculture, but the distribution by months may be as important as the total amount. A few inches of rain in May, June, and July may insure a crop; the same amount in August, September, or October may prove of little value, or even injurious to some crops. Another practical application of climate relates to the number of days between killing frosts. Length of frost-free period is far more important agriculturally than the average annual temperature.

There are great general differences be-

and mountain sections differ

9. How plains part of the state and that in the mountainous region. In general, | in many cases do now. St. Louis was their in climate there are more wind and greater extremes of heat and cold in the eastern part of Montana and a longer growing season. In the west, as has been noted, there is much greater local variation, due to mountain ranges, and there is often a very short frostfree period. Even in some of the most im-

portant agricultural valleys, heavy snowfall in June is not unheard of, while occasionally there is snow in July. Frosts may occur in some of the irrigated valleys in all months except July; in a few hay-producing valleys heavy frosts occur in every month.

What are Montana's natural resources?

It means



Fig. 6. — A forest near Libby Can you name these trees?

tween the climate of the plains | tant. These traders followed the rivers as the Indians had done and as the railroads final market (main text, page 79). We no longer think of game as the most important source of wealth; but the beaver, mink, muskrat, and other fur-bearing animals still make a living for many people in the state. Deer, ducks, trout, and other kinds of game which are so abundant are protected

Courtesy J. S. Pitts

"Natural resources" is an ex- The other pression natural resources of with a Montana

change- I. How natuable sig- ral materials and conditions nificance. become resources

game to the hunter, fish to the fisherman, and mineral wealth to the miner. To the farmer it may mean fertile soil, well-distributed rainfall, or water for irrigation.

Fur-bearing animals, formerly trapped by the 2. What re-Indians sources the furtraders used and later by white traders, were long the chief product

of the territory and still remain impor-

7

by game laws so that hunters and fishermen of the future may share with us the pursuit of game. Such natural resources are worth preserving, even though we may not think of them as being worth money.

To Indians and fur traders, forests were not important as natural wealth. A pole

3. Why forests and mines were not at first important

now and then, material for boats and rafts, and fuel they needed; otherwise the forest had its principal meaning as the home of

game or an obstacle to travel. The mineral



Fig. 7. — Feeding wild hay in a valley too high for agriculture

wealth, too, upon which we now so much | with little or no other sustenance and usually depend, had not been discovered. The first mineral discoveries were those of gold and silver. Some of the richest fields were at Bannack and Virginia 4. How mineral wealth was City and at Helena. Wherever upon wild hay alone. developed gold was found, thousands flocked in its quest. The places just named became in turn the territorial capital because they

were the largest settlements. When gold was so far exhausted that a day of hard work no longer "panned out," the crowd moved on, leaving the field to be worked over by more thorough processes many years later.

Most of the gold and silver now produced is found in combination with other metals and must be separated by very complex and expensive processes. These can be conducted profitably only on a large scale. When copper mining developed, the forests took on new value, since mining timbers would have

> been almost prohibitively expensive had not the supply been near at hand.

> Gold, silver, copper, lead, and coal were all being produced in large quantities before 1900. Zinc, precious stones, manganese, petroleum, natural gas, are other mineral resources which have helped Montana to produce wealth since 1905.

> The peculiar form of natural wealth upon which the

grazing industry first developed 5. What re-sources are of was found on the value for grazvast plains, where

ing

the native grass cures into hay without being cut. Both cattle and sheep may winter

with little shelter except what nature affords. Some varieties of native bunch grass are almost like grain in their nutritive value. Large numbers of cattle are fattened for beef The soils in many parts of the State require only a sufficient supply of water to produce bountiful crops; such irrigation

projects as those in the Yellowstone Valley near Billings or the Milk River Project

moisture natural resources of an unleached

6. Farming resources and their peculiarities

insure good crops almost every year. The Gallatin and Judith Basin and other valleys produce remarkable yields of grain. Scientific methods and more general practice of summer fallowing will utilize increased acreage in dry farming. By conserving

virgin soil can be used which are lost when unskilled methods are employed. Farming practices, however, must differ widely from those in regions of abundant rainfall. Much loss and hardship have resulted because settlers have not understood how to farm where the great problem is conservation of moisture, and because the attempt has been made to farm land which might more profitably be left for grazing.

In considering the natural resources for farming, it may be noted that in many instances the brief frost-free

period, ranging from 71 to 140 days, is fully compensated for by the long days of summer sunlight. It is the number of heat units which counts in making and maturing crops rather than the number of days.

To the great natural resources which have

able sites for building dams. The construction of power dams in level regions often proves impracticable because the lake or reservoir formed may inundate large areas of valuable agricultural land. This is a difficulty seldom encountered in the narrow valleys of western Montana. Natural rock foundations make dam building comparatively easy.

Facts to be especially well fixed. -1. Differences between climate of eastern and western Montana.



Courtesy Great Falls Commercial Clut

Fig. 8. — Black Eagle Falls of the Missouri River One of three power projects near Great Falls.

2. Chinooks and their effects. 3. Importance of local variations in climate. 4. The principal natural resources.

Problems for independent study. — 1. Of the influences upon climate listed on page 240 of your main text, which appear to you to have the greatest effect upon climate in Montana? State your reasons fully.

been named must be added the abundant water power of Montana. The 7. How water power is made a streams in the western part of resource the state rise in very high altitudes. They descend through mountain valleys and gorges with steep slopes. There are many natural falls and cataracts and favor-

2. How do you account for the fact that Miles City has colder winters and warmer summers than Seattle?

3. The average annual temperature in the four cities listed below varies only about one degree. Account for the fact that the January-July variation is much greater in the last two than in the first two. Which shows the greatest differences between January and July average temperatures?

	Annual	January	July
Anaconda	42.7	24	62.7
Missoula	43	21.3	63.2
Glendive	42.9	11.3	72.7
Havre	41.9	13.5	68.1

4. Show several ways in which Chinook winds are injurious to farmers. To live stock growers. Of what value are these winds?

5. The average frost-free period is estimated at 108 days in Butte and 115 days in Missoula. After studying Fig. 1, account for this difference.



Courtesy National Forest Service Fig. 9. — Forest fire lookout cabin near Missoula Precautions of this kind help to keep down the annual loss caused by forest fires.

6. The seven principal occupations in the United States are named on page 213 of your main text. Which of these is least important in Montana? Which of the natural resources in our State makes

soula and Kalispell districts. The eastern slope of the Rockies and outlying ranges have a lighter stand, and the trees are shorter and yield a lower per cent of high-grade lumber. Why?

Timber lands of Montana are classified as (a) productive commercial areas and (b) protective forest areas. (See main text, page 221.) The productive commercial area is more than thirteen million acres, of which one half

> is covered with mature timber and one half by reproduction and young growth. About three tenths of the productive forest is privately owned; fifty-eight per cent is National Forest and the remainder about equally shared by National Parks, Indian reservations, and the state.

Most of the protective forest area is owned by the federal government. It is important in protecting the land from erosion and in conserving water supply. Timber reserves retard melting of the snow in the spring and make available a more steady supply for irrigation and water power.

Most forest trees in Montana are of conebearing varieties — pine, fir, larch, spruce, hemlock, and cedar. Cottonwoods and willows grow along the streams in every part of the state. Practically no hardwood lumber is produced in the State.

each of these occupations possible?

What purposes are served by the forestsof Montana? — The forest lands of MontanaWhere the
forests areare in the mountainous portion
of the state. The heaviest standof timber is west of the Continental Divide,
four fifths of all the timber being in the Mis-

From Fig. 5 it may be seen that a large part of the area of Montana is included within the National Forests. About 16,000,-000 acres are under the direct control of the federal government. Not all of this area is

covered with timber, and it is not the intention of the government to inter-

Forest reserves do not improvements in the state

fere with develinterfere with opment of the state's resources. Land suitable for

agriculture is open for settlement. Sites suitable for water-power development may be utilized, but the government does not permit any one to acquire a monopoly of such power or to hold sites without developing them. National forests are valuable for grazing. Forest reserves are the most extensive control exercised by the United States in the interest of conservation, but there are Indian

reservations, bird reserves, a bison range, and others designed to conserve mineral resources. Why does the national government control these? (See main text, pages 215–224.)





Fig. 10. — A forest-tree nursery in Lolo National Forest

The Government is solving the problem of keeping forests on the mountains by planting many thousands of young trees on cut-over slopes.

> What mining means to Montana. — The rich gold discoveries of California in 1848 brought gold-seekers, the "forty-niners," from every part of the earth. Prospectors

> > began to look for gold everywhere in the West and soon found the rich strikes at Bannack and Virginia City and later at Helena. No one actually knows how much gold was taken from any of these gulches, but estimates vary from \$100,000,000 to \$200,-000,000 for Virginia City, Alder Gulch, which may be considered typical. From a suddenly assembled population of many thousands, this former great mining camp has declined in population until only a few hundred people are left.

The first mining at Virginia City and vicinity was for native or pure gold. (See main text, page 132.) This was panned How gold or cradled (main text, pages 132mining has changed 134); then followed the sluicebox and placer mining. After these methods ceased to be profitable, the great gold excitement was over and population declined rapidly. Dredge-mining took the place of

stone and gravel, "the earth turned upside down" to the depth of twenty feet or more.

In quartz mining metals are not found in a native or pure state but are in the form of compounds called ores. Ores How ore veins occur in veins, not horizontally develop placed as we are apt to think from what we know of coal veins, but often almost vertical in position, following cracks or fissures caused

by breaking of the earth's

crust. Long ago hot water

deep in the earth dissolved

mineral compounds. Full

of such solutions, it rose in

the earth fissures and cooled.

Cool or cold water cannot

hold as much mineral in

solution as hot water does,

and as such mineral com-

pounds were deposited they

gradually filled the fissures.

These cracks filled with min-

eral deposit we call veins.

They are exceedingly irregu-

lar in shape and mining must

follow them wherever they

The most important mines

Courtesy National Forest Service

Fig. 12. — A cut-over area in the Bitter Root National Forest Note the brush piled for burning, to prevent the spread of fires; the trees left for seed; and the low stumps.

cruder early methods. Worked-over gravel dumps were again worked, and lower grade gravels were made to yield a steady income. Gravel which yielded only five to fifteen cents' worth of gold per cubic yard offered little chance for exciting "strikes," but dredge mining in the vicinity of Virginia City was conducted profitably until very recently. The ground worked over by a large dredge is an impressive lesson in the value which is placed upon the yellow metal. In front of the boat may be rich farm land; behind it,

are in or near Butte in Silver Bow County. (See Fig. 154.)

lead.

Though this was at first a gold camp, silver-bearing quartz soon mining beproved more profitable, since gold was never exceedingly abundant. Copper had been noticed

Why copper came more important than gold mining



from the first, but without railroads the high cost of transportation took away all possible profit from copper operations. In time the relative importance of gold, silver, and copper was the reverse of what it had been before. Since about 1880 the rank has been copper, silver, gold. It was not alone the coming of the railroad which increased the importance of copper mining by making marketing less expensive. Great progress in electrical engineering was made about the same time.

In the copper mines of the Butte district vertical shafts are constructed, some of them

I. What a large copper mine is like

being 3400 feet deep. From these are run out horizontal passages along the veins, usually

at each one hundred or two hundred feet; these are connected by passages. The volume of the stopes from which the ore has been taken varies from five to ten times that of the passages. In one mine the total length of all passages is more than seven hundred miles. How long does it require for you to walk a mile? If it were possible for you to walk through all these passages, how many days would it take for you to "explore" this one mine?

Ore is first loosened by blasting. A blast usually loosens waste rock along with the ore. This waste is piled

back in one of the stopes which 2. How ore is taken out of the has already been opened and ores many ingredients must be eliminated earth before pure copper results. timbered, or made safe and The great reduction plant where ore is strong by wooden supports instead of the rock and ore which may have been cracked smelted is at Anaconda, twenty-six miles from Butte. (See main text, Fig. 155.) It or removed in mining. was placed here because this was the nearest The loosened ore is shoveled into chutes suitable location where an abundant supply which carry it into mine cars on the main of water could be had. The works are arlevels. Electric locomotives haul the cars to stations where it is dumped into receiving ranged on a hillside because gravity helps in pockets in the shaft. From these it is loaded moving material from one department to aninto skips, hoisted to the surface, and disother.

tributed in the main bins. Electrically operated trains then carry it to the reduction works, where the ore is smelted.

Smelting and refining separate the metal from the ore. One of the principal copperproducing ores is sulphide of How "bliscopper, a compound of sulphur ter" copper is made from ore and copper united in such a way

that it does not look like either sulphur or copper. Getting rid of the sulphur is the

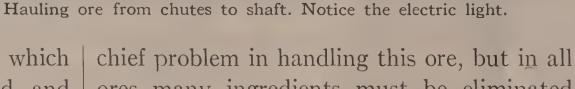




Fig. 13. — A copper mine

The ore as it is received from the mines is in particles ranging from the fineness of dust to pieces a foot or more in diameter. Mixed with it are large quantities of rock which have no value. All material is first run through the concentrator, where it is broken into pieces less than three eighths of an inch in diameter. By mechanical action and

running water, waste, which is lighter than ore, is carried away. The concentrator thus changes a mass which is only three per cent copper into a concentrate which contains eight per cent of copper.

Next, the concentrates are roasted to burn out most of the sulphur and then placed in large furnaces similar to those used in smelting iron. The result of smelting is copper *matte*, a product containing forty or fifty per cent of copper.

Matte is drawn from these furnaces

put through a refining furnace to remove other impurities. When this process is complete, the molten copper is drawn into cast-iron molds which form it into flat plates or anodes, weighing about three hundred pounds each. This is known as blister copper.

Blister copper is sent to the refining plant at Great Falls (or to Perth Amboy, New Jer-

sey). Abundant water power made Great Falls a suitable 4. What the refinery makes place for *electrolytic refining*. from "blister" By this electric process about

twenty ounces of silver and one-fourth ounce of gold per ton are extracted and copper of



Fig. 14. — A portion of the refining plant of the Anaconda Copper Mining Co. at Anaconda

in a molten condition and carried in huge | When certain oils are added to the mixture iron ladles to the converter, where it is of water and particles of ore and rock, they changed to metallic copper. This is next stick to the metallic minerals but not to those which are nonmetallic. As the oils are lighter than water, the valuable particles are floated to the surface of the water, where they are recovered. This plan, which may have reminded you of greasing a needle to make it float, seems very simple, but it has saved a great deal of money for the copper

99.98 per cent purity is obtained. This is known as electrolytic copper. It is melted and cast in various forms, depending upon the purpose for which it is to be used.

As you read about the concentration process, 5. How an in-

it may genious process saves waste have oc-

curred to you that some of the valuable ore particles would be carried away by the water along with worthless material. This did formerly happen and such particles were lost until the oil-flotation process was discovered. industry. Other ingenious methods are in use to prevent waste and new plans are being devised. At present, nothing of great value escapes the smelting and refining processes.

The first copper ores mined in Montana had to be sent to Swansea in Wales to be smelted, and it was not until 1892 that metallic copper was produced in Montana. ric acid is the most important by-product.

6. Science, inand skilled lalarge mines

The story of cop vention, capital, per production bor required in is one of achievement in over-

coming obstacles. It is the story of keen, well-trained men — inventors, scientists, and engineers — and of thousands of intelligent workmen. To operate the great mines so deep in the earth involves problems of safety devices, ventilation, sanitation, and pumping to keep mines dry. Great amounts of capital and skillful management are needed. Such mining is very different from the simple operations of the early gold days.

The story of zinc is like that of copper. For years zinc concentrates had to be shipped to the natural gas

Why the pro-Idaho to produce a high-grade fertilizer. duction of zinc ment in purifying the metal. Research is being carried on to perfect and man-Manganese, an essential ingreganese in methods of utilizing other by-products. dient in production of a very hard At Montana is Anaconda phosphates for fertilizers and a increasing and high-grade steel, is mined at Butte and in Granite County near Philipshost of less important by-products are now saved by scientific methods. burg. A plant at Great Falls receives manga-The metal mines at Butte rank among the nese ore and converts it into ferro-manganese greatest in the world, but there are produc-(iron-manganese). It is used extensively in tive mines in Beaverhead, Broadwater, the steel plants of America and Europe.

Lead ores are found, but most lead produced in Montana comes as a by-product in smelting and refining other ores. A large part of the silver now produced also comes as a by-product, though one of A few importhe world's largest silver mines tant mining by-products is at Butte. Most of the gold and platinum are also by-products. Sulphu-



Fig. 15. - Electrolytic refining plant, zinc plant, and wire and rod mills at Great Falls

fields of Oklahoma for final treat- | It is used along with phosphate mined in



Courtesy Great Falls Commercial Club miles from Great Falls

Fig. 16. — Coal mine at Stockett, fifteen miles from Great Falls

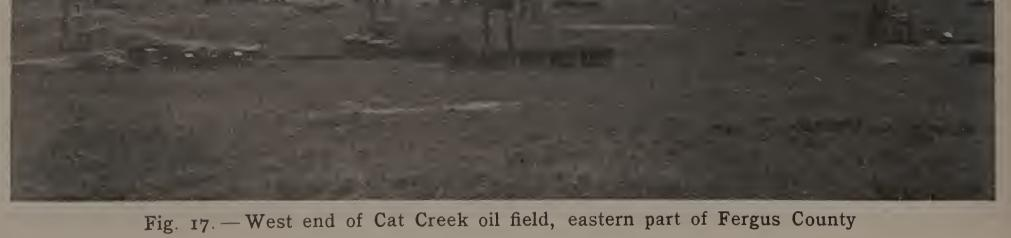
Cascade, Deer Lodge, Fergus, Granite, Montana's Jefferson, Lewis and Clark, Madison, Phillips, and Powell per, silver, gold, and zinc counties. Montana ranks first production in production of silver, manganese, and precious stones, and third in copper and zinc.

Montana is well supplied with coal. Large beds of lignite are well distributed, especially in the northern and eastern parts of the state. (See main text, page 6.) where coal The largest pro- is mined ducing mines of coal are at Roundup in Musselshell County, at Red Lodge and Bear Creek in Carbon County, and at Belt, Stockett, and Sand Coulee in Cascade County. The coal from these large mines is sub-bituminous. Much of it is used by the railroads. A great number of smaller mines in nearly every part of the state supply coal, usually of less satisfactory quality. For local fuel needs

these mines will doubtless be much more generally developed, especially where hardsurface roads are built.

Oil wells in Montana (Elk Creek Basin) produced nearly 100,000 barrels in 1917. In 1920 the total production in the State was 336,000 barrels; in in Montana 1921, 1,435,000 barrels; and in 1922 more than 2,000,000 barrels. In 1923





more than one hundred producing wells are reported, most of these being in the Cat Creek and Kevin-Sunburst fields. The depth of wells so far developed varies between 1000 and 2500 feet. Progress in the oil industry makes it impossible to make many statements which are sure to remain true very long. (See pages 36 and 114 of your main text.) Natural gas occurs at Havre, Glendive, and Baker, in the Elk Basin and Kevin oil fields. Billings is supplied with gas from Elk Basin field and Shelby from Kevin.

Limestone, granite, marble for building, phosphates, and graphite are other mineral resources which have been to some extent profitably devel-

oped. Precious stones, espe-

sources are

used cially sapphires, have been the source of a considerable income for many years. The fine sapphires bring a high price as ornaments and the smaller ones are used in making watch jewels, a purpose they serve well since they are one of the hardest of substances. Sapphires have been extensively produced in Granite, Lewis and Clark, and Deer Lodge counties, but for many years the largest supply has come from the Yogo Creek district in Judith Basin County. Originally these gems were picked up from various gravels, but the greatest supply now results from grinding the rock in which they occur and exposing it to weathering and the action of water. The total value of the sapphires produced during the most successful year of the industry was nearly a quarter of a million dollars.

Problems for independent study. — 1. Show how lumbering, grazing, and farming are related to mining.

2. Butte, Anaconda, and Great Falls are the important points in the great mining operations of Montana. What natural geographic conditions account for the fact that these places were selected?

3. If silver is worth one dollar an ounce and gold is worth twenty dollars an ounce, how much more is the silver from a ton of blister copper worth than the gold?

4. Make a list of all uses of copper of which you can think; of gold; of silver; of iron. Which is the longest list? Which do you consider the most useful metal? Why is gold highest in price?

5. Name four different ways in which the development of electricity affected the copper industry in Montana.

Agriculture and stock raising are common to nearly all parts of Montana. — Many early settlers who came to Mon- How farming tana in search of gold were dis- began in Monappointed. As food products tana were scarce and brought remarkably high prices in mining camps, some of these people very naturally turned to agriculture. Farming was long confined to river valleys in the western part of the state, but settlers later took up many homesteads upon the cattle and sheep ranges. Experience has now shown the advantages and disadvantages of farming in Montana. Compare some of the advantages and disadvantages of farming noted in the following paragraphs with those in western Kansas, as indicated on page 66 of your main text. We have already noted the fertility of much of the soil, due to the fact that it has not been leached by heavy rains. Conditions The long sunlight of summer favorable to days and the fact that most of profitable farming the rainfall comes during the growing season are important. The cool

Facts to be especially well fixed. — 1. Differences between early gold mining and present-day copper mining. 2. How ore is made into copper. 3. Where metals and coal are mined. 4. Where oil and gas are found. nights decrease danger from rust among grain crops. The large expanses of level or gently rolling land make use of tractors practicable. The price of farm land in Montana is not high; less capital is required to become a landowner than in most farming regions in the United States.

Yet there are many conditions which make farming peculiarly difficult. Occasional al-

Difficulties to be overcome in farming

ment before farming can be successfully carried on. In a few places there are large areas of gumbo soil which may possess most of the elements of fertility but seldom produces a crop because of its texture. The annual rainfall is not

kali spots require expensive treat-

more than twenty inches in most parts of the state and is often much less, which means that farming as practiced in states where rainfall is abundant is not sure to produce crops. The Chinooks, which may be welcomed in winter, sometimes become the hot winds of summer, parching promising crops in a few days. Within small areas hailstorms are often destructive. Insect pests, especially grasshoppers and cut-worms, affect small areas nearly every year.

In spite of these obstacles, agriculture is the most important occupation in the state, often notably successful and sure to be a profitable undertaking when conditions are better understood. The two distinct types of farming common to all of the Western States east of the mountains as described in your main text (irrigation, page 137, and dry farming, page 144) are found in nearly all parts of Montana.

Farming by irrigation developed first near mining camps. It proved so successful that in a few years most of the low-Where farmland valleys near the streams ing by irrigawere in farms. These early irri- tion first developed gated valleys, such as the Bitter Root, Beaverhead, Deer Lodge, Gallatin, and Yellowstone, have been very important in development of the state.

The first irrigation projects (main text, pages 136-138) were on a small scale, conducted either by individuals or How the irriby several persons in partner- gated areas ship. More recently the Recla- have been in-

mation Service of the United

creased

States has been developing new areas of irrigated land on a large scale. Four of these projects, Huntly, Lower Yellowstone, Milk River, and Sun River, known as Reclamation Service Projects, will, when completed, include nearly a half million acres. Three others, the Blackfeet, Flathead, and Fort Peck, known as Indian Service Projects, will



add four hundred thousand acres to the irrigated lands of the state.

There are also six Carey Act Projects, developed by private companies who work under supervision of state officials. These are the Valier, almost entirely in Pondera County, the Teton in Teton County, the "Billings Bench" near Billings, the Big Timber in Sweet Grass County, the Flatwillow in Fergus County, and the Little Missouri near the southeastern corner of the state. In some of these little development work had been done by 1923. The total area of the six is 162,285 acres; about half of this has been taken up by settlers. Because of the many homestead filings made during recent years there is no remaining area in the state large enough for profitable development under the Carey Act or by the United States government under any present laws. Projects in the future will probably be under the coöperative district plan.


About 30,000,000 acres, one third of Montana's area, have been classified as farming What proportion of Montana has been or may be irrigated and. About 7,000,000 acres are capable of being irrigated. Under irrigation or capable of irrigation projects already started are less than 2,000,000 acres.

Dry farming is practiced in parts of the state where water for irrigation is not avail-

How dry farming may be made successful able. The method of summer fallowing (main text, page 146) is successfully used, one crop being raised every two years. A



considerable part of the annual precipitation is in the form of snow, which melts gradually and sinks into the ground without great loss from run-off or evaporation. Since farming is less difficult, other conditions being equal, where the rainfall is comparatively heavy, farms on foothills and benches are more likely to be suc-



Figs. 19-22 illustrate four processes connected with summer fallowing: disking, plowing, packing soil, harrowing. Find out the reason for each process.



Fig. 23. — A cornfield in eastern Montana

cessful than those on the lowlands. Land lying immediately east of mountain ranges is seldom satisfactory for dry farming.

The principal dry-land crop has been wheat. Fall-sown wheat has usually produced a larger yield per acre than wheat planted in the spring, but the acreage of the latter is much greater. It matures earlier, thus being more likely to escape the drought

of summer. It is often too dry in the autumn to give winter wheat a start. During "open" winters it is sometimes winter-killed. On windswept areas whole fields are occasionally "blown away," and even the earliest maturing winter wheat does not always escape the hot, drying summer winds. Corn and sun-flowers are increasingly important dryfarming crops, since they may in part be made to serve the same purpose as summer fallowing and, when converted into ensilage, may furnish food for hogs and cattle. In the plains section of the state and in the lower valleys where the growing season and rainfall are sufficient for these crops, the dry-land farmer is less dependent upon small grain crops alone.

The principal grain crops of Montana are wheat, oats, flax, barley, rye, and corn. Wild hay is of an exceptionally nutritious what crops are most extensively raised

ha ally nutritious quality. Alfalfa, of which there are from two to four cuttings, is pro-

duced in nearly all parts of the state. Timothy and clover are used for hay and pasture.

Sugar beets (main text, page 142) are raised in large quantities in the neighborhood of Billings. Potatoes, cabbage, and peas are paying commercial crops. Most garden vegetables thrive, those which require a long frost-free season being more



Fig. 24.—A sugar beet field near Billings

generally grown in the eastern half of the state. The growing of such crops as alfalfa, sweet clover, potatoes, and peas for seed is of increasing importance.

The most important fruit section is the Bitter Root Valley in Ravalli County. Its best known fruit is the McIntosh Red apple, which always commands high prices in apple markets. Other important fruit regions are near Flathead Lake, in the vicinity of Billings, and in the valley of Clark's Fork of the Yellow-

stone. Apples, plums, cherries, and berries are raised successfully in each of these districts.

The great expanses of grasscovered plains afford opportunities for graz-

sources for ing similar to grazing those of other Plains states. Untillable mountain slopes and small valleys or those which are too isolated for profitable cultivation greatly increase opportunity for raising horses, cattle, and sheep. A large part of the National Forest area is available for grazing. In the mountain region of with an occasional surplus of a few for sale.

Cattle raising (main text, pages 80 and 146) has also changed. The first market cattle produced in Montana had to be driven long distances, perhaps to Ogden, before they could be loaded upon trains. Settlers pioneer days were few and far between and the ranchers and cowboys who took care of their herds did nothing else; some of them despised farming



Fig. 25. — Apple orchard in Bitter Root Valley

the state, altitude, cool summers, nutritious grasses, and well-watered ranges combine to grow stock of unusual size and remarkable freedom from disease.

Horse raising has diminished in importance and the enormous sales once held anand depended upon distant markets for many supplies which could have been produced at home. Large herds were the order of the day.

When we read about some of the large herds of earlier days we are apt to think that

nually at Dillon and Miles City many more cattle were produced than are Horse producno longer bring together thounow raised in the state. In this we should tion less imof course be wrong, for statistics show a gradportant than sands of horses for Eastern marformerly kets. Horse raising is rapidly ual though not uniform increase in cattle becoming like the same occupation in older production. There are now many more small ranches and farms upon which a few cattle farming regions. Each farm or ranch may are raised. Many dairy herds are required produce horses enough for its own needs



Fig. 26. - Grazing land, where plains and mountains meet in central Montana

to supply milk and butter to the increased population of our cities, and many of the large ranches are as large as ever. In fact in some parts of the state, both in the cattle and sheep industry, the largest ranches seem to be increasing in size.

Cattle are often kept upon the range during grazing season and driven to hay-producing valleys for wintering. Thus live-stock raising and agriculture are combined to the advan-



tage of each, since the distance from shipping points may render market-

ing hay unprofitable. In general and agriculthe raising of cattle is attended ture are rewith less loss through starvation

How grazing lated

and exposure than in the days where only large herds were found, and the quality of stock is being steadily improved.

Cattle raising in Montana encounters several peculiar obstacles. While a severe win-

> ter storm no Present problonger means the lems of cattle loss of thousands industry

of cattle, there is more loss than where farm buildings are adequate to protect all stock. An occasional very dry summer shortens the season for grazing and at the same time reduces the hay crop which is depended upon for winter feeding. If feed must be shipped from long distances its cost is likely to take away all profit from the cattle which are being fed. And finally, distance from the great cattle markets makes freight costs



Fig. 27. — On a sheep ranch in Beaverhead County

a serious problem, though cheap land and low price of feed during most seasons more than make up for this difficulty.

Much of what has been said about cattle production applies also to sheep raising. Sheep, however, bite closer to How sheep the ground and can live on range production differs from where cattle would starve. Profit cattle raising

upon their wool is not so seriously affected by freight rates because it is not heavy when compared with its value. Montana wool is of fine quality and commands high prices. Montana ranks near the head of the list of states in wool and sheep products.

Hog raising and poultry production have become occupations of great importance.

How increased variety of production affects farming in Montana

As more attention is given to corn cultivation it may be expected that pork production will continue to increase. Bee cul-

ture is successfully practiced in several farming communities, especially in southern Montana. As dairying and other minor rural industries become more important, the individual farmer is less dependent upon a single resource. Failure in principal crops there may still be, but total failures will seldom occur.

Facts to be especially well fixed. — I. The two methods of farming in Montana. 2. Principal crops. 3. Changed conditions in stock raising.

Problems for independent study. — 1. Make a list of the favorable and unfavorable conditions for agriculture in the community where you live.

gophers or grasshoppers, what could you do to save a crop?

4. By study of the table of Montana farm crops in the Appendix find (a) the comparative importance of winter and spring wheat; (b) the crop which produced the greatest value per acre in 1922; and (c) an example of a large crop which had less value than a smaller one the preceding year because of a decreased market price.

5. Using the same table, which of the crops do you think must in part or altogether be shipped out of Montana? What city or cities are the markets? Learn, if possible, the freight rates by the bushel, ton, or carload lot.

6. Account for the fact that more than half the acreage of Montana in small fruits is in Flathead, Ravalli, and Missoula counties (census 1920).

7. From the following table of principal counties producing orchard fruits determine two important orchard sections. Account for their location, using the map.

	TREES	Yield
	OF BEAR-	IN BUSH-
	ING AGE	ELS, 1919
Montana	1,161,441	702,523
Ravalli County	778,713	405,253
Flathead County	122,508	54,610
Missoula County	70,569	61,910
Carbon County	61,986	76,616
Yellowstone County	24,438	44,841

8. On page 136 of your main text is a map which shows seven irrigation projects in Montana. Compare their names with the names of projects mentioned in this study of agriculture in Montana. What river makes each project possible?

9. After reading page 45 of the main text, where should you expect Montana's wool clip to be marketed? In manufactured form some of this comes back to Montana. Why is not this manufacturing done nearer where the wool is produced?

10. In general, horse production in Montana is becoming less important and dairying, hog, and poultry raising are increasing. Account for these facts. Are they true in your community?

2. It is sometimes possible to increase crop yields by introducing new varieties of grain which may mature earlier or may be more hardy when exposed to frost or drought. Which branch of the University of Montana would you write to for advice as to agriculture? What is an experiment station?

3. Crops are sometimes protected by destroying animal or insect pests. If you had trouble with

The development of travel, trade, and manufacturing. — Of the transcontinental railroads in the United States, three cross Montana. Which are these? One of them, the Chicago, Milwaukee, and St. Paul, uses electric engines run by power generated at several hydroelectric plants How Montana (main text, page 152). The is connected electric locomotives are heavier with the East and West and more powerful than the steam locomotives which they displaced. They are so much more powerful in fact that

each one run by electricity can do about three times as much work as a steam locomotive. From Harlowton to a point beyond the western border of the state the "Milwaukee" (C. M. and St. P.) uses only electric power.

All the transcontinental lines must overcome steep grades and make abrupt curves How railroads in crosscross the mountains ing the mountains. "Pushers" must be used at certain points upon all but the shortest and

Courtesy Chicago, Milwaukee, and St. Paul Railway Co.

Fig. 28.—An electrified railroad line in Montana

lightest trains. One road has a two per cent the Union Pacific. If you were at Butte, by grade for twenty-one miles. If a train climbs how many different routes could you start to two feet each time it moves one hundred feet, Chicago? To St. Paul? To San Francisco? how much higher would it be at the end Automobile roads connect important points than at the beginning of its twenty-one-mile and reach scenic resorts (Fig. 2). The Yelclimb? Another has a one per cent grade for lowstone Trail and the Park to forty-nine miles. There are many abrupt Automobile Park Highway are being decurves and horseshoe-like bends. roads and attractions for veloped into excellent roads. On the map these roads appear to travel tourists Though not listed as a resource, in a nearly straight direction, but in finding Montana's attractions for tourists are inthe easiest way over the mountains all are creasingly receiving attention. Two great forced to go west, east, north, and south, to

follow crooked rivers even when they seem to be going in the wrong direction. At one point in a narrow pass trains pass each other on different lines, going in opposite directions, though the general course of each is from east to west. Travel in the mountainous parts of Montana is peculiarly interesting because of the ever-changing variety of scenery.

> The Chicago, Burlington, and Quincy Railroad enters the state from the southeast; it How Montana joins the is connected with the South Northern Pacific at Billings, and its trains run on the same tracks or upon those of the Great Northern to the west and north. With what important cities does the "Burlington" (C. B. and Q.) connect Montana?

At Butte the Oregon Short Line, a part of the Union Pacific system, con-

nects the other roads with the main lines of

National Parks are within or bordering upon the state.

More than a hundred thousand persons visit Yellowstone Park each season. Its I. Yellowstone greatest features of interest are National Park the geysers (main text, page 163), the great canyon, and the opportunity to study wild animals and plants of the mountain region. Bears, deer, and other four-footed creatures and wild birds are protected from hunters. They live about as they did before white men came to the West.

The forests have not been disturbed more than is necessary to construct roads and provide hotels and camps for tourists.

Glacier Park is interesting especially for its glaciers, rug-2. Glacier Na- ged mountains, tional Park and picturesque lakes. These two great parks are maintained by the United States Government.

Yellowstone Park has three principal entrances, Gardiner, Cody, and West Yellowstone. By what railroad is each

reached? What railroad reaches Glacier Park? In addition to these widely known parks, there are many beautiful valleys and impressive mountain ranges, such as the Bitter Root and Mission Range. There are scores of deep, cold, clear mountain lakes and one larger lake, Flathead. Hot springs are found in many counties. Trout fishing is excellent in hundreds of mountain streams. building which is extending the main highways, the natural dirt roads are usually good during the touring season. Provisions for the comfort and accommodation of auto tourists are being improved (main text, page 162).

Resources for manufacturing in Montana include first of all the raw materials from mines and quarries, farms and Why water ranches, gardens and orchards, power is forests and oil wells. Adequate delectric curtransportation facilities bring together raw materials and distribute finished



Courtesy Glusier Park Photo Shop

Fig. 29. — Lake McDonald, in Glacier National Park

products. Coal, natural gas, and abundant water power are important items in any consideration of the development of manufacturing in Montana.

Water power is an increasingly valuable manufacturing resource (main text, page 151). In a sense the power plants are manufacturing enterprises themselves, since they make the fast force of a waterfall useful in a form which creates other products. At each power plant large turbine wheels are connected with electrical generators which develop the electric current. This is carried by wires to distant towns

The pleasant summers which prevail in a large portion of the state give Montana unusual advantages for summer outings of tourists. In addition to permanent road-



Courtesy Chicago, Milwaukee, and St. Paul Railway Co. Fig. 30. — A large hydroelectric plant at Great Falls

and cities, where it is used for heating and lighting and cooking, running 1. Work which street cars, operating machinelectric power does ery, and driving trains on the Chicago, Milwaukee, and St. Paul and the Butte, Anaconda, and Pacific railroads. Electric power is used in mines and smelters. It is used near the plant where it is produced whenever this is possible, since much of it is lost if it must be transmitted long distances over wires.

Power plants already completed have a combined capacity of 420,000 horse-power. The principal completed hydroelectric

(water-power electric) plants are at the Rainbow Falls, Black Eagle

Falls, and Great ². What deter-mines location Falls of the Mis- of water-power souri River near

electric plants

Great Falls; at Hauser Lake, Canyon Ferry, and Holter on the Missouri River, where it breaks through the mountains, all within thirty miles of Helena; at Thompson Falls on Clark Fork of the Columbia; and on the Madison, Big Hole, and Yellowstone rivers. It is estimated that undeveloped

power sites may add 3,911,000 horse-power of electric current. Nearly all of the electricity used in Montana is generated by water power.

The most extensive manufacturing enterprises in the State are those connected with the mining industry. The smelt- Important ing and refining of ores have al- industries ready been described. At Great Falls copper is made into wire. Copper is thus carried from mine to finished product within Montana. As a by-product of smelting operations, arsenic, sulphuric acid, and acid-phosphate fertilizers are manufactured at Anaconda.

26



Lumber mills, to the number of more than one hundred, are in operation, the most important being at Bonner, Libby, Eureka, and other points in the northwestern part of the state. The average amount of lumber cut in the state annually for the period from 1916 to 1921 was 329,682,000 feet. There is also large production of railroad ties and mine timbers.

The largest flour mills are at Great Falls, Bozeman, and Billings, and there are mills in every wheat-producing section of the state. Meat-packing plants are in operation at Butte, Great Falls, and Billings.

Manufacture of beet sugar at Billings has proved to be a successful industry. Beets are extensively grown in Yellowstone, Rosebud, Treasure, Richland, Carbon, and Stillwater counties upon irrigated land. The crop is harvested in September and October. The factory operates about sixty days each year and employs several hundred men.

Cement is extensively manufactured at Trident in Gallatin County and at Hanover near Lewistown (main text, page 43). Bricks of excellent grade and various other kinds of clay products are made at Lewistown and Helena and a dozen other places. At Ramsey, near Butte, is a plant which manufactures various kinds of dynamite.

Oil refineries at several points near the oil

fields use crude oil as it comes from the wells as raw material. From this several commercially important products are made, the principal one being gasoline. As new oil fields are developed, it is probable that oil refineries will become increasingly important.

There are canneries at Bozeman and Stevensville and creameries in many places (54 in all). Nearly every city has small man- Large scale ufacturing concerns which serve manufacturing in a few centhe needs of the community.

Perhaps you can think of an ex- dustries in ample of this kind of manufac-

ters; local inevery city

turing. Such industries are important locally, and occasionally one may expand until it supplies a large territory. The source of raw material, cost of shipping, and the number of people who are within reasonable distance need to be considered in estimating the probable growth of a manufacturing undertaking. With these in mind, it seems that Montana's most important large industries will develop in using raw materials which our state alone can produce or which it can produce at a lower cost than other parts of the country. What are some of these?

Facts to be especially well fixed. — I. The transcontinental railroads which cross the state. 2. The important manufactures of Montana.



in western Montana

Problems for independent study. — 1. Describe a railroad journey between points named here, indicating names of railroads and points at which change must be made from one railroad to another:

Polson to Baker	Hamilton to Libby
Polson to Red Lodge	Conrad to Billings
Glendive to Lewistown	Glasgow to Dillon

2. What reasons can you give to prove that important kinds of manufacturing not now carried on in Montana will or will not be developed in the future?

3. In 1922, 1,250,000,000 kilowatt hours of electricity developed by water power were used in Mon-

tana. Under favorable conditions three pounds of coal are required to develop one kilowatt hour of electricity by steam power. How many tons of coal would have been consumed in developing this amount of power by steam? What would the coal be worth at six dollars a ton?

4. What are the most important commodities shipped into the town in or near which you live? Which of them come from other Montana

Courtesy Great Falls Commercial Cluo

Fig. 32. — A junior high school at Great Falls

communities? Which are manufactured goods and which are raw material?

5. What are the most important products Where are these sent?

What provision is made for schools? — School of Mines at Butte, and In education Montana holds high rank. State Normal College at Dillon. Every city and town has grade Why Montana and high schools. School buildranks high in education ings are usually modern, comfortable, and well equipped. There are nineteen (1923) county high schools. All high schools, whether county or city, are supported by a county tax and are free to all pupils who Montana young men and women. live within the county. In many villages and

towns the schoolhouse is by far the best building and is the pride of the community.

Rural schools differ very greatly in equipment. In some the best of school work is being done. In some one-Some rural teacher schools there are not school problems more than five pupils and in more than a third of the schools, not more than ten. Excellent work may be done in such small schools, but the cost per pupil is very great. In some localities rural schools are being consolidated into larger districts;

> but in many sparsely settled regions this plan is not practicable.

The per cent of illiteracy in Montana, that is, The per cent the num- of illiteracy is decreasing ber per hundred persons more than ten years of age who cannot write in any language, regardless of ability to read, is 2.3. The per cent

for the United States is 6.0. The total illiteracy of Montana in 1920 was 9544.

The state provides advanced training in the shipped out of the city in or near which you live? University of Montana. This includes the State University at Missoula, Where high State College at Bozeman, State school graduates continue their education Each specializes in training for certain professions or occupations. These institutions have grown rapidly in recent years and many new buildings have been provided by the people of the state, who have thus shown that they believe in providing the best of training for

Education is furnished for incorrigible boys in the Industrial School at Miles City and for incorrigible girls at the Girls' Vocational School near Helena. For the unfortunate, Montana makes provision in the Orphans'

Home at Twin Bridges; for the Deaf, Blind, and Feeble-minded, at Boulder. The State Hospital for the Insane is at Warm Springs, the State Tuberculosis Sanitarium at Galen, and the State Penitentiary at Deer Lodge.

The chief cities of Montana. — The population of Montana in 1920 was 548,889. In 1910 it was 376,053. What was the per cent of increase during the ten years? Of the total population (1920), 307,179 lived in the country and 241,710 in the cities and towns whose population is given in the statistics which follow. Nearly one third of the population lives in cities of more than 2500 inhabitants. Many places of less than 2500 are very important because they are trading centers for large

ern connects with the main line in the northern part of the state, and the Oregon Short Line connects with the Union Pacific in Idaho and Utah. The Butte, Anaconda, and Pacific unites Butte and Anaconda and carries ore to the smelter. Butte is thus the principal railroad center of Montana. Though mining is its chief industry, its railroad advantages make it an important wholesale and distributing center.

GREAT FALLS (24,121) derives the name from its location near the "great falls" of the Missouri River. It is the most important railroad center of northern Montana. Its water power, the coal fields



Fig. 33. — Copper mines at Butte

of Belt, Stockett, and Sand Coulee, clay for making brick, building stone, important oil fields in adjacent territory, and the great communities of farms and ranches tributary to it give Great Falls many advantages as a manufacturing and distributing center. Its flour mills are the largest in the state. The metal refineries, packing houses, brick yards, a wire mill, and railroad shops make work for

areas. They are very different from towns of equal population in older sections of the country. (See main text, page 152.)

BUTTE (41,611) is the mining center of the state. In addition to the large mines there are hundreds of smaller ones. Although several minerals are produced, copper is by far the most important. When the price of copper is low, many of the mines cease to operate; when copper is high, nearly all mines are worked and new prospects are developed. Because of the unusual opportunity for immediate acquaintance with mining, the State School of Mines is in Butte.

The main lines of two transcontinental railroads pass through Butte. A branch of the Great Norththousands of employees. Great Falls is justly proud of its well-laid-out streets and beautiful park system.

BILLINGS (15,100) is the center of a large area of irrigated farm land. It has numerous local manufacturing industries. Commercially the most important of these is the making of beet sugar. As an important railroad center, Billings is the wholesale



Fig. 34. — A general view of Billings

and distribution point for a large section of southern and eastern Montana.

MISSOULA (12,668) is the trading center for a large part of the Flathead, Blackfoot, Hell Gate, Bitter Root, and Grass valleys. Two transcontinental railroads here make their way through the only gap in the mountains, and branch lines give convenient access to the valleys just noted. Lumber and forest industries are important. The State University is at Missoula.

HELENA (12,037) as the seat of state government is important politically. Many business corporations direct their Montana enterprises from Helena headquarters. Several religious denominations manage their organizations from Helena. Helena may thus be called the governing center of the state in other than political respects. Montana Wesleyan College and St. Charles College are in Helena. The State Fair and the State Vocational School for girls are also here. Mining, once the only industry in Last Chance Gulch, is still of importance, a custom smelter being at East Helena. Helena is the shipping and distributing center of an agricultural section.

ANACONDA (11,668) is the "smelter city." Most

great cattle market. The State Industrial School for boys is at Miles City.

LIVINGSTON (6311) has large railroad shops, and is a center of tourist traffic for those who visit Yellowstone Park.

BOZEMAN (6183) is the center of the rich Gallatin Valley. Milling is important. The State College of Agriculture and Mechanic Arts is at Bozeman.

LEWISTOWN (6120) is important as the market of one of the principal grain-growing sections of the state. Brick and tile are manufactured here. One of the chief oil fields is tributary to Lewistown.

HAVRE (5429) is the largest city on the main line of the Great Northern Railroad. It has the advantage of being near newly developed oil fields. It has natural gas wells.

KALISPELL (5147) is the center of agricultural, horticultural, grazing, and lumbering interests of Flathead County.

RED LODGE (4515) is the center of the coal-mining industry of Carbon County.

GLENDIVE (3816) has division railroad shops and is a shipping point for wheat, oats, and barley raised on the Lower Yellowstone Irrigation Project. Glen-

of the ore mined at Butte is sent to Anaconda. Many useful by-products are made in addition to copper, which is the most important. The Washoe smelter of the Anaconda Copper Mining Company is said to be the largest ore-reducing plant in the world. MILES CITY (7937) is the largest town in eastern Montana. It is the center and distributing point of a large agricultural and grazing region, and a

dive is supplied with natural gas. DEER LODGE (3780) has railroad shops. It is the trading center of an agricultural and grazing region. The State Prison is located here. WHITEFISH (2867) is a tourist center and a railroad division point. DILLON (2701) is the center of a sheep and cattle region, and seat of the State Normal College.

$\operatorname{APPENDIX}{}^1$

AREA AND POPULATION OF COUNTIES

(According to United States Census of 1920. Items marked * are official estimates in cases of new counties or change of boundaries)

County	Land Area in Square Miles	Popu- lation	County Seat	Altitude of County Seat	County	Land Area in Square Miles	Popu- lation	County Seat	Altitude of County Seat
Beaverhead .	5,657	7,369	Dillon	5,098	Mineral	1,230	2,327	Superior	2,720
Big Horn	5,057 4,966	7,015	Hardin	2,966	Missoula	3,173	24,041	Missoula	3,223
Blaine	4,900	9,013	Chinook	2,407	Musselshell .	2,903	12,030	Roundup	3,184
Broadwater .	4,229 1,206	3,239	Townsend	3,813		-19-0	*8,330	I	
Carbon	2,060	3,239 15,279	Red Lodge	5,537	Park	2,661	11,330	Livingston	4,491
Carter		3,972	Ekalaka	3,000 est.	Phillips	5,178	9,311	Malta	2,248
Cascade	3,375 3,411	38,836	Great Falls	3,330	Pondera	1,658	5,741	Conrad	3,501
Cascauc	3,411	*37,145		5.55	Powder River	3,337	3,357	Broadus	3,050 est.
Chouteau	4,213	11,05I	Fort Benton	2,565	Powell	2,329	6,909	Deer Lodge	4,519
Custer	4,213 3,74I	12,194	Miles City	2,37I	Prairie	1,742	3,684	Terry	2,250
*Daniels	*1,422	*5,480	Scobey	2,458	Ravalli	2,391	10,098	Hamilton	3,571
Dawson	2,359	9,239	Glendive	2,071	Richland	*2,103	8,989	Sidney	1,978
Deer Lodge	745	15,323	Anaconda	5,288	Roosevelt	2,353	10,347	Wolf Point	I,922
Fallon	1,608	4,548	Baker	2,936	Rosebud	4,993	8,002	Forsyth	2,515
*Fergus	7,178	28,344	Lewistown	3,960	Sanders	2,861	4,903	Thompson	
	*6,026	*25,808						Falls	2,462
Flathead	6,109	21,705	Kalispell	2,946	Sheridan	2,686	13,847	Plentywood	2,046
Gallatin	2,507	15,864	Bozeman	4,77I		*1,758	*9,376		
Garfield	4,837	5,368	Jordan	2,800 est.	Silver Bow .	726	60,313	Butte	5,767
Glacier	2,981	4,178	Cut Bank	3,698	Stillwater .	I,777	7,630	Columbus	3,698
*Golden Valley	*1,175	*4,276	Ryegate	3,638	Sweet Grass .	1,969	4,926	Big Timber	4,072
Granite	1,717	4,167	Philipsburg	5,175		*1,932	*4,452		
Hill	2,884	13,958	Havre	2,480	Teton	2,044	5,870	Choteau	3,810
Tefferson	1 ,632	5,203	Boulder	4,919	Toole	I,958	3,724	Shelby	3,286
*Judith Basin .	*1,894	*4,283	Stanford	4,270	Treasure	960	1,990	Hysham	2,667
Lewis & Clark	3,447	18,660	Helena	4,157	Valley	5,447	11,542	Glasgow	2,093
Liberty		2,416	Chester	3,132		*5,064	*10,533		
Lincoln	3,624	7,797	Libby	2,053	Wheatland .	1,411	5,619	Harlowton	4,163
McCone	2,645	4,747	Circle	2,800 est.	Wibaux	883	3,113	Wibaux	2,635
Madison	3,622	7,495	Virginia City	5,822	Yellowstone .	2,611	29,600	Billings	3,117
Meagher	2,369	2,622	White Sul-						
0			phur Springs	5,000					

¹Up-to-date information regarding Montana's resources, valuable in bringing statistics up to date each year, may be found in the annual number of the publication "Montana," issued by the Montana State Department of Agriculture.

31

POPULATION OF MONTANA CITIES HAVING MORE THAN 2500 INHABITANTS

(United States Census of 1920)

City		City			POPULATION		POPULATION
Butte	41,611	Anaconda .	11,668	Lewistown	6,120	Glendive .	3,816
Great Falls	24,121	Miles City	• • • 7,937	Havre	• • • 5,429	Deer Lodge	3,780
Billings .	15,100	Livingston	6,311	Kalispell .	• • • 5,147	Whitefish .	2,867
Missoula .	12,668	Bozeman .	6,183	Red Lodge	4,515	Dillon	2,701
	12,037						

POPULATION OF INCORPORATED PLACES WITH LESS THAN 2500 INHABITANTS

(United States Census of 1920)

CITY POPULATION	City Populat	γιον City	POPULATION	City Ροι	ULATION
Antelope	Denton	431 Lambert	287	Scobey	I,I70
Bainville 396	Dodson	365 Laurel	2,239	Shelby	537
Baker 1,067		Dibby	I,522		
Bear Creek 744	Ekalaka	433 Lima	476	Sheridan	538
Belgrade 499	Eureka I,	082 Malta	I,427	Sidney	1,400
	Fairview	513		Stanford	300
Belt	Forsyth I,	838 Manhattan .		Stevensville	744
Big Sandy 589	Fort Benton 1,	o65 Medicine Lake	292	Terry	794
Big Timber 1,282		Melstone	· · 477		
Boulder 682	Froid	410 Moore	· · 355	Thompson Falls	508
Bridger 679	Fromberg	520 Nashua	272	Three Forks	1,071
D. L'an	0 111	354		Townsend	897
Broadview 191	Geyser	Neihart		Тгоу	763
Browning 986	C11	Outlook	20	Twin Bridges	755
Cascade 465		Philipsburg .			
Chester 402	Grass Range	262 Plains		Valier	613
Chinook 1,217	TT 11	Plentywood .	888	Virginia City	342
Choteau 1,043		³¹² Plevna	241	Walkerville	2,391
Clyde Park 352	Harlem	7 ²¹ Polson		Westby	253
Columbia Falls 611		856 Pony	, U	White Sulphur Springs	574
Columbus 987		Poplar			
Conrad	Hingham	¹ 54 Ronan		Whitehall	629
		360		Wibaux	611
Culbertson 547	-	344 Roundup	2,434	Winifred	262
Cutbank 1,181					
· · · · · · · · · · · · · · · · · · ·	Joliet	440 Ryegate	405	Winnett	316

MONTANA FARM CROPS, 1921, 1922

(From United States Department of Agriculture, Bureau of Agricultural Economics)

Crop ·	YEAR	Acres	Bushels per Acre	Average Price per Bushel	TOTAL VALUE
Winter wheat	1921	425,000	14	.85	\$5,058,000
Winter wheat	1922	386,000	16.5	.89	5,668,000
Spring wheat	1921	2,290,000	I 2	.85	23,358,000
Spring wheat	1922	2,313,000	I4.7	.89	30,261,000
Oats	1921	618,000	24	.34	5,043,000
Oats	1922	600,000	32	.37	7,104,000
Corn	1921	190,000	20	.67	2,546,000
Corn	1922	219,000	25	.53	2,902,000
Flax	1921	110,000	5	I.40	770,000
Flax	1922	127,000	7	I.97	1,751,000
Barley	1921	75,000	20.5	.60	923,000
Barley	1922	77,000	25	.50	962,000
Rye	1921	116,000	II.2	•53	688,000
Rye	I922	126,000	14.5	.54	987,000
Potatoes	1921	41,000	115	.80	3,772,000
Potatoes	1922	46,000	126	.40	2,318,000
Apples	1921			1.50	1,465,000
Apples	1922			I.00	610,000

.

•



