



s











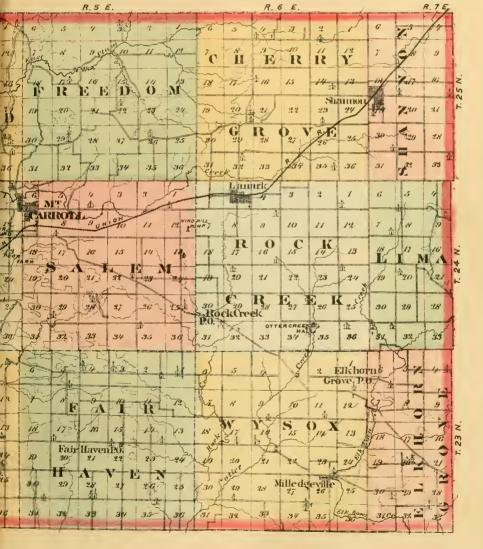






P OF ROLL NTY, ILL.







## THE HISTORY

O F

# CARROLL COUNTY

## ILLINOIS,

CONTAINING

A HISTORY OF THE COUNTY—ITS CITIES, TOWNS, ETC.

A BIOGRAPHICAL DIRECTORY OF ITS CITIZENS, WAR RECORD OF ITS
VOLUNTEERS IN THE LATE REBELLION, GENERAL
AND LOCAL STATISTICS,

PORTRAITS OF EARLY SETTLERS AND PROMINENT MEN,

HISTORY OF THE NORTHWEST, HISTORY OF ILLINOIS,

MAP OF CARROLL COUNTY, CONSTITUTION OF THE UNITED STATES,

MISCELLANEOUS MATTERS, ETc.

ILLUSTRATED.

CHICAGO:
II. F. KETT & CO., TIMES BUILDING.
1878.

## PREFACE.

While the contents of this HISTORY OF CARROLL COUNTY were being prepared for the press, the writer had occasion to visit one of the public schools, and during that visit one of the teachers remarked that a few days before one of the scholars had asked the following questions:

"When and at what point was Carroll County first settled?"

"Who was the first settler?"

"When was the county organized?

The teacher in question, a very thorough and competent one in all the branches usually taught in the common and graded schools of the country, and a lady of more than ordinary intelligence, admitted to the scholar, as she admitted to the writer, that she could not answer these questions until she had consulted her parents, and that even they could not answer all of them. This teacher, while conversant with the general history of the United States, with all the incidents of the late war, and familiar with the physical geography of the old world, humiliatingly confessed her ignorance of the history of the county in which she was born and raised and educated—a subject that bears the same relation to the history of the state that the alphabet does to orthography and the higher branches of ordinary education. And this is not an isolated case. More than twenty men were asked, "When was Carroll County organized?" and not one could tell. To supply such deficiencies in the historical literature of the county is the object of this volume.

That this volume will be *perfect* in all its details, the publishers do not expect, for perfection is yet to be attained by the most experienced book-makers. But it has been the purpose to render it not only readable, but to make it a standard book of reference—to preserve to those who will come to succeed the present population in the not very distant by and-by the annals and incidents pertinent to pioneer life

In the absence of writen records recourse has been had to the memories of the "Old Settlers" as have survived the years that have died since 1828. Volumes of history have been made in these forty nine years, and strong, indeed, would be the mind that could retain it all and remit it intact to printed pages. The tooth of time leaves its impression upon every thing-upon the minds of men, as well as upon the prairies, the hillsides, the rocky bluffs, and the majestic forests. So names, dates, incidents, and happenings will pass from the minds of men as their physical vigor wastes beneath accumulating years. But without the aid of these patriarchal pioneers this offering would not be so complete. Among the many citizens to whom the publishers would tender their obligations are Dr. Elias Wood-RUFF and DANIEL H. BOWEN, of Savanna; NORMAN D. FRENCH, of York; SAMUEL PRES-TON, NATHANIEL HALDERMAN, HON. J. F. CHAPMAN, MAJOR R. M. A. HAWK, VOLNEY ARMOUR, JAMES HALLETT and HON. JAMES SHAW, of Mount Carroll; LEVI WARNER, of Elkhorn Grove; Hon. D. W. Dame, of Lanark; and many others whose names are none the less worthy of mention. To make personal mention of all these would be to make a preface of many pages. In the progress of the work proper credit is given to all themand all of whom are an honor to the community in which they are honored and respected citizens.

To them must be ascribed a part of the merit that may be accorded to this grouping together the history of that County of the g.eat State of the *Illini*,\* which was named in honor of one of the boldest fathers of American Independence—Charles Carrollo, of Carrollton.

Fully appreciating and acknowledging the uniform kindness and courtesy extended to our representatives and agents, by the newspaper press and the people, and thanking them for their very liberal patronage,

We remain, with sentiments of sincere regard,

H. F. KETT & CO.,

\*Tribe of men.

## CONTENTS.

#### HISTORICAL.

PAGE.

History of Carroll Co.

tory of Carroll Co.
Township Organization ... 260
Agricultural Society ... 267
War Record ... 277
Old Settlers' Association. 298
Swamp Lands ... 313
Criminal Mention ... 316
Educational ... 320
Rallroads ... 322

Page.

PAGE.

History Northwest Territory. 19
Geographical Position... 19
Early Explorations... 20
Discovery of the Ohio... 33
English Explorations and

Settlements 35
American Settlements 60
Division of the Northwest

Division of the Northwest	Early Discoveries109	Educational320
Territory 66 Tecumseh and the War of 1812 70 Black Hawk and the Black	Early Settlements115	Railroads323
Toomseh and the War of	Education	Miscellaneous
1819 70	French Occupation112	Vote of County334 Property Statement335
Black Hawk and the Black	Genius of La Salle113	Property Statement335
Howk War 74	Material Resources 124	History of Towns:
Hawk War 74 Other Indian Troubles 79	Massacre at Ft. Dearborn,141	Mt. Carroll336
Present Condition of the	Physical Features121	Savanna359
Northwest 87	Progress of Development.123	Thomson
Illinois	Religion and Morals 128	Lanark367
Indiana 101	War Record130	Shannon
Iowa 102	History of Carroll Co221	Milledgeville383
Michigan103	Physical Geography230	Elkhorn Grove 381
Michigan	I dictor o cograpa,	
	ILLUSTRATIONS.	
	E MARIE 17 H MEIN H W COLOR	
Page.	Page.	Page.
Mouth of the Mississippi 21	Indians Attacking a Stockade, 72	and P. R. R , Crossing the
Source of the Mississippi 21	Black Hawk, the Sac Chieftain 75	Mississippi at Davenport, Iowa 96
Wild Prairie 23	Big Eagle 80	Iowa 96
T - C-U - London on the Shore	Captain Jack, the Modoc Chief-	A Western Dwelling100
La Salle Landing on the Shore	tain	Hunting Prairie Wolves in an
of Green Bay 25	Kinzie House 85	Early Day108
Buffalo Ilunt	Village Residence 86	Starved Rock, on the Illinois
Trapping	A Representative Pioncer 87	River, La Salle Co., Ill 110
Hunting 32 Iroquois Chief 34 Pontiac, the Ottawa Chieftain. 43	A Representative Floring	An Early Settlen ent116
Iroquots Chief34	Lincoln Monument, Spring- field, Ill	Chicago in 1833133
Pontiac, the Ottawa Chieftain. 43	neld, Ill.	Old Fort Dearborn, 1830 136
Indians Attacking Frontiers-	A Pioneer School House 89	Present Site Lake St. Bridge,
men 56	Farm View in the Winter 90	Chicago, 1833
A Prairie Storm 59	Spring Scene 91 Pioneers' First Winter 92	Ruins of Chicago142
A Pioneer Dwelling	Pioneers' First Winter 93	View of the City of Chicago. 144
Breaking Prairie	Apple Harvest 94	Shabbona149
	Great Iron Bridge of C, R, I.	Snabbona
Techmseh, the Shawhoe Chief-	dient from image of the	
Tecnmseh, the Shawnoe Chief- tain	dieat from mage or e, and	
tain	Great Hon Dridge of C, 14	
tain,		
tain,	THOGRAPHIC PORTRAIT	
tain	THOGRAPHIC PORTRALI	·s.
tain	THOGRAPHIC PORTRAII	·s.
tain	THOGRAPHIC PORTRAIT  PAGE. 417	·s.
tain	THOGRAPHIC PORTRAIT  PAGE. 417	Sessions, F. J. PAGE. 435 Shimer, Mrs. F. A. Wood 327
tain	THOGRAPHIC PORTRAIT  PAGE.  McDowell, F. H. 417  Mackay, D. 237  Millory, J. 309	PAGE. Sessions, F. J
tain	THOGRAPHIC PORTRATE   McDowell, F. H.	PAGE. Sessions, F. J
tain	PAGE.   PAGE.   McDowell, F. H.   417   Mackay, D.   237   Millard, J. E.   309   Mellendey, G. S.   273   Moffett G.   255	Sessions, F. J. PAGE. 435 Shimer, Mrs. F. A. Wood 327
tain	PAGE.   PAGE.   McDowell, F. H.   417   Mackay, D.   237   Millard, J. E.   309   Mellendey, G. S.   273   Moffett G.   255	PAGE. Sessions, F. J
tain	THOGRAPHIC PORTRATE   McDowell, F. H.	PAGE. Sessions, F. J
tain. 69  L1  PAGE.  Dame, D. W. 183 Dunn, S. S. 291 French, N. D. 363 Hollinger, J. V. 381 Hughes, W. D. 399 Hunter, J. M. 201	PAGE.   PAGE.   McDowell, F. H.   417   Mackay, D.   237   Millard, J. E.   309   Melendey, G. S.   273   Moffett, G.   255   Patch, B. L.   165	Sessions, F. J. 435 Shimer, Mrs. F. A. Wood 327 Shimer, Henry 345 Shaw, Jas. 147 Thorp, L. S. 453
tain. 69  L1  PAGE.  Dame, D. W. 183 Dunn, S. S. 291 French, N. D. 363 Hollinger, J. V. 381 Hughes, W. D. 399 Hunter, J. M. 201	PAGE.   PAGE.   McDowell, F. H.   417   Mackay, D.   237   Millard, J. E.   309   Mellendey, G. S.   273   Moffett G.   255	Sessions, F. J. 435 Shimer, Mrs. F. A. Wood 327 Shimer, Henry 345 Shaw, Jas. 147 Thorp, L. S. 453
tain	McDowell, F. H.   Page   August   Page   August   Page	Sessions, F. J
tain. 69  LI  PAGE.  Dame, D. W. 183 Dunn, S. S. 291 French, N. D. 363 Hollinger, J. V. 381 Hughes, W. D. 399 Hunter, J. M. 201  CAR	PAGE.   PAGE.	Sessions, F. J
tain. 69  Li  PAGE.  Dame, D. W. 183  Dunn, S. S. 291  French, N. D. 363  Hollinger, J. V. 381  Hughes, W. D. 399  Hunter, J. M. 201  CAR  PAGE.  Infantry 285	McDowell, F. H.   PAGE.     McDowell, F. H.   417     Mackay, D.   237     Millard, J. E.   309     Melendey, G. S.   273     Moffett, G.   255     Patch, B. L.   165     ROLL COUNTY WAR RECO	Sessions, F. J
tain. 69    Page   183	PAGE.   PAGE	Sessions, F. J
tain. 69  Li  Dame, D. W. 183 Dunn, S. S. 291 French, N. D. 363 Hollinger, J. V. 381 Hughes, W. D. 399 Hunter, J. M. 201  CAR  Infantry 285 15th 285 34th 287	McDowell, F. H.	Sessions, F. J
tain. 69  Li  Dame, D. W. PAGE. J. 183 Dunn, S. S	PAGE.   PAGE	Sessions, F. J
tain. 69  Li  Page. Dame, D. W. 183 Dunn, S. S. 291 French, N. D. 363 Hollinger, J. V. 381 Hughes, W. D. 399 Hunter, J. M. 201  CAR  Page. Infantry 285 15th 285 34th 287 45th 288 65th 290	PAGE	Sessions, F. J
tain. 69  Li  Dame, D. W. PAGE. J. 183 Dunn, S. S	PAGE.   PAGE	Sessions, F. J
tain. 69  Li  Dame, D. W. PAGE.  Dame, D. W. 183  Dunn, S. S. 291  French, N. D. 363  Hollinger, J. V. 381  Hughes, W. D. 399  Hunter, J. M. 201  CAR  PAGE.  Infantry 285  34th 2857  45th 2857  45th 2866  65th 290  71st. 290	McDowell, F. H.	Sessions, F. J
tain. 69  Li  Dame, D. W. PAGE.  Dame, D. W. 183  Dunn, S. S. 291  French, N. D. 363  Hollinger, J. V. 381  Hughes, W. D. 399  Hunter, J. M. 201  CAR  PAGE.  Infantry 285  34th 2857  45th 2857  45th 2866  65th 290  71st. 290	McDowell, F. H.	Sessions, F. J
tain. 69  Li  Dame, D. W. PAGE.  Dame, D. W. 183  Dunn, S. S. 291  French, N. D. 363  Hollinger, J. V. 381  Hughes, W. D. 399  Hunter, J. M. 201  CAR  PAGE.  Infantry 285  34th 2857  45th 2857  45th 2866  65th 290  71st. 290	PAGE	Sessions, F. J
tain. 69  LI  Dame, D. W. 183 Dunn, S. S. 291 French, N. D. 363 Hollinger, J. V. 381 Hughes, W. D. 399 Hunter, J. M. 201  CAR  Infantry 285 15th 285 34th 287 45th 288 65th 290 71st 290	PAGE.   PAGE	Sessions, F. J
tain. 69  Li  Dame, D. W. 183 Dunn, S. S. 291 French, N. D. 363 Hollinger, J. V. 381 Hughes, W. D. 399 Hunter, J. M. 201  CAB  Infantry 285 15th 285 34th 285 34th 285 34th 287 45th 288 65th 290 71st 290	PAGE.   PAGE	Sessions, F. J
tain. 69    Page   Fage   183	PAGE.   PAGE	Sessions, F. J
tain. 69  LI  PAGE. Dame, D. W. 183 Dunn, S. S. 291 French, N. D. 363 Hollinger, J. V. 381 Hughes, W. D. 399 Hunter, J. M. 201  CAR  PAGE. Infantry 285 15th 285 34th 287 45th 288 65th 290 71st 290  BIOGRA  Carroll Township 436 Carroll Township 436 Cherry Grove 470	PAGE.   PAGE.   McDowell, F. H.   417   Mackay, D.   237   Millard, J. E.   309   Melendey, G. S.   273   Moffett, G.   255   Patch, B. l.   165   ROLL COUNTY WAR RECO.   PAGE.   PAGE.   Infantry.   92d   290   142d   294   146th   295   153d   295   Miscellaneous Infantry.   495   Miscellaneous Infantry.   495   PHICAL TOWNSHIP DIR.   Lima   PAGE.   Lima   498   Wt. Carroll City   385   386   498   Wt. Carroll City   385   397   397   385   417   41	Sessions, F. J
tain	PAGE.   PAGE	Sessions, F. J
tain. 69  LI  PAGE.  Dame, D. W. 183 Dunn, S. S. 291 French, N. D. 363 Hollinger, J. V. 381 Hughes, W. D. 399 Hunter, J. M. 201  CAR  PAGE.  Infantry 285 15th 285 34th 287 45th 288 65th 290 71st. 290  BIOGR  Carroll Township 403 Cherry Grove 470 Eikhorn 482 Freedom 479	PAGE.   PAGE	PAGE   PAGE
tain	PAGE.   PAGE	Sessions, F. J

#### ABSTRACT OF ILLINOIS STATE LAWS.

Pice	Forms: Page.	PAGE.	
	Bonds176	Game	
Adoption of Children160		Interest	
Bills of Exchange and Prom-	Chatter Mortgages177	Jurisdiction of Courts154	
issory Notes	Codicil189		
County Courts	Lease of Farm and B'ld'gs,179	Limitation of Action155	
Conveyances164	Lease of House180	Landlord and Tenant169	
Church Organization 189	Landlord's Agreement180	Liens172	
Descent	Notes174	Married Women155	
Deeds and Mortgages 157	Notice Tenant to Quit 181	Millers	
Drainage163	Orders	Marks and Brands	
Dentage Trong Tropping 160	Quit Claim Deed 185	Paupers	
Damages from Trespass 169		Roads and Bridges	
Definition of Comercial Terms173	Receipt174		
Exemptions from Forced Sale, 156	Real Estate Mortgage to	Surveyors and Surveys160	
Estrays	secure paym't of Money,181	Suggestion to Persons purchas-	
Fences	Release186	ing Books by Subscription . 190	
Forms:	Tenant's Agreement180	Taxes	
Articles of Agreement 175	Tenant's Notice to Quit. 181	Wills and Estates	
Bills of Purchase174	Warranty Deed182	Weights and Measures158	
Bills of Sale176	Will 157	Wolf Scalps164	
Duts of Sale	1 17 111 1	The competition of	
MISCELLANEOUS.			
Disam	Dian	PAGE.	
PAGE.	Surveyors Measure211	Population of Fifty Principal	
Map of Carroll Co Front.	Surveyors Measure	rophiation of Fifty Frincipal	
Constitution of United States 192	How to keep accounts211	Cities of the U. S214	
Electors of President and	Interest Table 212 Miscellaneous Table 212	Population and Area of the	
Vice-President, 1876206	Miscellaneous Table212	United States215	
Practical Rules for every day	Names of the States of the	Population of the Principal	
Practical Rules for every day use207	Union and their Significa-	Countries in the World215	
U. S. Government Land Meas-	tions	Population Illinois 216 & 217	
	Population of the U. S214	Agricultural Productions of	
ure210	ropulation of the U. S14		
		Illinois by Counties 1870 218	

## THE NORTHWEST TERRITORY.

#### GEOGRAPHICAL POSITION.

When the Northwestern Territory was ceded to the United States by Virginia in 1784, it embraced only the territory lying between the Ohio and the Mississippi Rivers, and north to the northern limits of the United States. It coincided with the area now embraced in the States of Ohio, Indiana, Michigan, Illinois, Wisconsin, and that portion of Minnesota lying on the east side of the Mississippi River. The United States itself at that period extended no farther west than the Mississippi River; but by the purchase of Louisiana in 1803, the western boundary of the United States was extended to the Rocky Mountains and the Northern Pacific Ocean. The new territory thus added to the National domain, and subsequently opened to settlement, has been called the "New Northwest," in contradistinction from the old "Northwestern Territory."

In comparison with the old Northwest this is a territory of vast magnitude. It includes an area of 1,887,850 square miles; being greater in extent than the united areas of all the Middle and Southern States, including Texas. Out of this magnificent territory have been erected eleven sovereign States and eight Territories, with an aggregate population, at the present time, of 13,000,000 inhabitants, or nearly one third of the entire population of the United States.

Its lakes are fresh-water seas, and the larger rivers of the continent flow for a thousand miles through its rich alluvial valleys and farstretching prairies, more acres of which are arable and productive of the highest percentage of the cereals than of any other area of like extent on the globe.

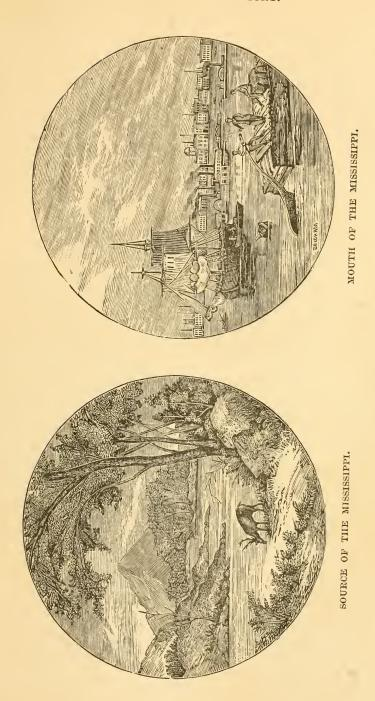
For the last twenty years the increase of population in the Northwest has been about as three to one in any other portion of the United States.

### EARLY EXPLORATIONS.

In the year 1541, DeSoto first saw the Great West in the New World. He, however, penetrated no farther north than the 35th parallel of latitude. The expedition resulted in his death and that of more than half his army, the remainder of whom found their way to Cuba, thence to Spain, in a famished and demoralized condition. DeSoto founded no settlements, produced no results, and left no traces, unless it were that he awakened the hostility of the red man against the white man, and disheartened such as might desire to follow up the career of discovery for better purposes. The French nation were eager and ready to seize upon any news from this extensive domain, and were the first to profit by DeSoto's defeat. Yet it was more than a century before any adventurer took advantage of these discoveries.

In 1616, four years before the pilgrims "moored their bark on the wild New England shore," Le Caron, a French Franciscan, had penetrated through the Iroquois and Wyandots (Hurons) to the streams which run into Lake Huron; and in 1634, two Jesuit missionaries founded the first mission among the lake tribes. It was just one hundred years from the discovery of the Mississippi by DeSoto (1541) until the Canadian envoys met the savage nations of the Northwest at the Falls of St. Mary, below the outlet of Lake Superior. This visit led to no permanent result; vet it was not until 1659 that any of the adventurous fur traders attempted to spend a Winter in the frozen wilds about the great lakes, nor was it until 1660 that a station was established upon their borders by Mesnard, who perished in the woods a few months after. In 1665, Claude Allouez built the earliest lasting habitation of the white man among the Indians of the Northwest. In 1668, Claude Dablon and James Marquette founded the mission of Sault Ste. Marie at the Falls of St. Mary, and two years afterward, Nicholas Perrot, as agent for M. Talon, Governor General of Canada, explored Lake Illinois (Michigan) as far south as the present City of Chicago, and invited the Indian nations to meet him at a grand council at Sault Ste. Marie the following Spring, where they were taken under the protection of the king, and formal possession was taken of the Northwest. This same year Marquette established a mission at Point St. Ignatius, where was founded the old town of Michillimackinac.

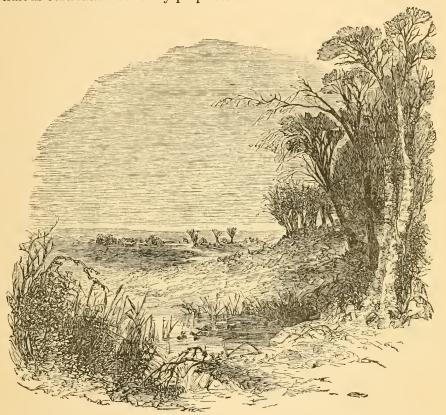
During M. Talon's explorations and Marquette's residence at St. Ignatius, they learned of a great river away to the west, and fancied—as all others did then—that upon its fertile banks whole tribes of God's children resided, to whom the sound of the Gospel had never come. Filled with a wish to go and preach to them, and in compliance with a



request of M. Talon, who earnestly desired to extend the domain of his king, and to ascertain whether the river flowed into the Gulf of Mexico or the Pacific Ocean, Marquette with Joliet, as commander of the expedition, prepared for the undertaking.

On the 13th of May, 1673, the explorers, accompanied by five assistant French Canadians, set out from Mackinaw on their daring voyage of discovery. The Indians, who gathered to witness their departure, were astonished at the boldness of the undertaking, and endeavored to dissuade them from their purpose by representing the tribes on the Mississippi as exceedingly savage and cruel, and the river itself as full of all sorts of frightful monsters ready to swallow them and their canoes together. But, nothing daunted by these terrific descriptions, Marquette told them he was willing not only to encounter all the perils of the unknown region they were about to explore, but to lay down his life in a cause in which the salvation of souls was involved; and having prayed together they separated. Coasting along the northern shore of Lake Michigan, the adventurers entered Green Bay, and passed thence up the Fox River and Lake Winnebago to a village of the Miamis and Kickapoos. Here Marquette was delighted to find a beautiful cross planted in the middle of the town ornamented with white skins, red girdles and bows and arrows, which these good people had offered to the Great Manitou, or God, to thank him for the pity he had bestowed on them during the Winter in giving them an abundant "chase." This was the farthest outpost to which Dablon and Allouez had extended their missionary labors the year previous. Here Marquette drank mineral waters and was instructed in the secret of a root which cures the bite of the venomous rattlesnake. He assembled the chiefs and old men of the village, and, pointing to Joliet, said: "My friend is an envoy of France, to discover new countries, and I am an ambassador from God to enlighten them with the truths of the Gospel." Two Miami guides were here furnished to conduct them to the Wisconsin River, and they set out from the Indian village on the 10th of June, amidst a great crowd of natives who had assembled to witness their departure into a region where no white man had ever yet ventured. The guides, having conducted them across the portage, The explorers launched their canoes upon the Wisconsin, which they descended to the Mississippi and proceeded down its unknown waters. What emotions must have swelled their breasts as they struck out into the broadening current and became conscious that they were now upon the bosom of the Father of Waters. The mystery was about to be lifted from the long-sought river. The scenery in that locality is beautiful, and on that delightful seventeenth of June must have been clad in all its primeval loveliness as it had been adorned by the hand of

Nature. Drifting rapidly, it is said that the bold bluffs on either hand "reminded them of the castled shores of their own beautiful rivers of France." By-and-by, as they drifted along, great herds of buffalo appeared on the banks. On going to the heads of the valley they could see a country of the greatest beauty and fertility, apparently destitute of inhabitants yet presenting the appearance of extensive manors, under the fastidious cultivation of lordly proprietors.



THE WILD PRAIRIE.

On June 25, they went ashore and found some fresh traces of men upon the sand, and a path which led to the prairie. The men remained in the boat, and Marquette and Joliet followed the path till they discovered a village on the banks of a river, and two other villages on a hill, within a half league of the first, inhabited by Indians. They were received most hospitably by these natives, who had never before seen a white person. After remaining a few days they re-embarked and descended the river to about latitude 33°, where they found a village of the Arkansas, and being satisfied that the river flowed into the Gulf of Mexico, turned their course


up the river, and ascending the stream to the mouth of the Illinois, rowed up that stream to its source, and procured guides from that point to the lakes. "Nowhere on this journey," says Marquette, "did we see such grounds, meadows, woods, stags, buffaloes, deer, wildcats, bustards, swans, ducks, parroquets, and even beavers, as on the Illinois River." The party, without loss or injury, reached Green Bay in September, and reported their discovery—one of the most important of the age, but of which no record was preserved save Marquette's, Joliet losing his by the upsetting of his canoe on his way to Quebec. Afterward Marquette returned to the Illinois Indians by their request, and ministered to them until 1675. On the 18th of May, in that year, as he was passing the mouth of a stream—going with his boatmen up Lake Michigan—he asked to land at its mouth and celebrate Mass. Leaving his men with the canoe, he retired a short distance and began his devotions. As much time passed and he did not return, his men went in search of him, and found him upon his knees, dead. He had peacefully passed away while at prayer. He was buried at this spot. Charlevoix, who visited the place fifty years after, found the waters had retreated from the grave, leaving the beloved missionary to repose in peace. The river has since been called Marquette.

While Marquette and his companions were pursuing their labors in the West, two men, differing widely from him and each other, were preparing to follow in his footsteps and perfect the discoveries so well begun by him. These were Robert de La Salle and Louis Hennepin.

After La Salle's return from the discovery of the Ohio River (see the narrative elsewhere), he established himself again among the French trading posts in Canada. Here he mused long upon the pet project of those ages—a short way to China and the East, and was busily planning an expedition up the great lakes, and so across the continent to the Pacific, when Marquette returned from the Mississippi. At once the vigorous mind of LaSalle received from his and his companions' stories the idea that by following the Great River northward, or by turning up some of the numerous western tributaries, the object could easily be gained. He applied to Frontenac, Governor General of Canada, and laid before him the plan, dim but gigantic. Frontenac entered warmly into his plans, and saw that LaSalle's idea to connect the great lakes by a chain of forts with the Gulf of Mexico would bind the country so wonderfully together, give unmeasured power to France, and glory to himself, under whose administration he earnestly hoped all would be realized.

LaSalle now repaired to France, laid his plans before the King, who warmly approved of them, and made him a Chevalier. He also received from all the noblemen the warmest wishes for his success. The Chev-

alier returned to Canada, and busily entered upon his work. He at once rebuilt Fort Frontenae and constructed the first ship to sail on these fresh-water seas. On the 7th of August, 1679, having been joined by Hennepin, he began his voyage in the Griffin up Lake Erie. He passed over this lake, through the straits beyond, up Lake St. Clair and into Huron. In this lake they encountered heavy storms. They were some time at Michillimackinac, where LaSalle founded a fort, and passed on to Green Bay, the "Baie des Puans" of the French, where he found a large quantity of furs collected for him. He loaded the Griffin with these, and placing her under the care of a pilot and fourteen sailors,



LA SALLE LANDING ON THE SHORE OF GREEN BAY.

started her on her return voyage. The vessel was never afterward heard of. He remained about these parts until early in the Winter, when, hearing nothing from the Griffin, he collected all his men—thirty working men and three monks—and started again upon his great undertaking.

By a short portage they passed to the Illinois or Kankakee, called by the Indians, "Theakeke," wolf, because of the tribes of Indians called by that name, commonly known as the Mahingans, dwelling there. The French pronounced it Kiakiki, which became corrupted to Kankakee. "Falling down the said river by easy journeys, the better to observe the country," about the last of December they reached a village of the Illinois Indians, containing some five hundred cabins, but at that moment

no inhabitants. The Seur de LaSalle being in want of some breadstuffs, took advantage of the absence of the Indians to help himself to a sufficiency of maize, large quantities of which he found concealed in holes under the wigwams. This village was situated near the present village of Utica in LaSalle County, Illinois. The corn being securely stored, the voyagers again betook themselves to the stream, and toward evening, on the 4th day of January, 1680, they came into a lake which must have been the lake of Peoria. This was called by the Indians Pim-i-te-wi, that is, a place where there are many fat beasts. Here the natives were met with in large numbers, but they were gentle and kind, and having spent some time with them, LaSalle determined to erect another fort in that place, for he had heard rumors that some of the adjoining tribes were trying to disturb the good feeling which existed, and some of his men were disposed to complain, owing to the hardships and perils of the travel. He called this fort "Crevecœur" (broken-heart), a name expressive of the very natural sorrow and anxiety which the pretty certain loss of his ship, Griffin, and his consequent impoverishment, the danger of hostility on the part of the Indians, and of mutiny among his own men, might well cause him. His fears were not entirely groundless. At one time poison was placed in his food, but fortunately was discovered.

While building this fort, the Winter wore away, the prairies began to look green, and LaSalle, despairing of any reinforcements, concluded to return to Canada, raise new means and new men, and embark anew in the enterprise. For this purpose he made Hennepin the leader of a party to explore the head waters of the Mississippi, and he set out on his journey. This journey was accomplished with the aid of a few persons, and was successfully made, though over an almost unknown route, and in a bad season of the year. He safely reached Canada, and set out again for the object of his search.

Hennepin and his party left Fort Crevecœur on the last of February, 1680. When LaSalle reached this place on his return expedition, he found the fort entirely deserted, and he was obliged to return again to Canada. He embarked the third time, and succeeded. Seven days after leaving the fort, Hennepin reached the Mississippi, and paddling up the icy stream as best he could, reached no higher than the Wisconsin River by the 11th of April. Here he and his followers were taken prisoners by a band of Northern Indians, who treated them with great kindness. Hennepin's comrades were Anthony Auguel and Michael Ako. On this voyage they found several beautiful lakes, and "saw some charming prairies." Their captors were the Isaute or Sauteurs, Chippewas, a tribe of the Sioux nation, who took them up the river until about the first of May, when they reached some falls, which Hennepin christened Falls of St. Anthony

in honor of his patron saint. Here they took the land, and traveling nearly two hundred miles to the northwest, brought them to their villages. Here they were kept about three months, were treated kindly by their captors, and at the end of that time, were met by a band of Frenchmen,



BUFFALO HUNT.

headed by one Seur de Luth, who, in pursuit of trade and game, had penetrated thus far by the route of Lake Superior; and with these fellow-countrymen Hennepin and his companions were allowed to return to the borders of civilized life in November, 1680, just after LaSalle had returned to the wilderness on his second trip. Hennepin soon after went to France, where he published an account of his adventures.

The Mississippi was first discovered by De Soto in April, 1541, in his vain endeavor to find gold and precious gems. In the following Spring, De Soto, weary with hope long deferred, and worn out with his wanderings, he fell a victim to disease, and on the 21st of May died. His followers, reduced by fatigue and disease to less than three hundred men, wandered about the country nearly a year, in the vain endeavor to rescue themselves by land, and finally constructed seven small vessels, called brigantines, in which they embarked, and descending the river, supposing it would lead them to the sea, in July they came to the sea (Gulf of Mexico), and by September reached the Island of Cuba.

They were the first to see the great outlet of the Mississippi; but, being so weary and discouraged, made no attempt to claim the country, and hardly had an intelligent idea of what they had passed through.

To La Salle, the intrepid explorer, belongs the honor of giving the first account of the mouths of the river. His great desire was to possess this entire country for his king, and in January, 1682, he and his band of explorers left the shores of Lake Michigan on their third attempt, crossed the portage, passed down the Illinois River, and on the 6th of February, reached the banks of the Mississippi.

On the 13th they commenced their downward course, which they pursued with but one interruption, until upon the 6th of March they discovered the three great passages by which the river discharges its waters into the gulf. La Salle thus narrates the event:

"We landed on the bank of the most western channel, about three leagues (nine miles) from its mouth. On the seventh, M. de LaSalle went to reconnoiter the shores of the neighboring sea, and M. de Tonti meanwhile examined the great middle channel. They found the main outlets beautiful, large and deep. On the 8th we reascended the river, a little above its confluence with the sea, to find a dry place beyond the reach of inundations. The elevation of the North Pole was here about twenty-seven degrees. Here we prepared a column and a cross, and to the column were affixed the arms of France with this inscription:

Louis Le Grand, Roi De France et de Navarre, regne; Le neuvieme Avril, 1682.

The whole party, under arms, chanted the *Te Deum*, and then, after a salute and cries of "*Vive le Roi*," the column was erected by M. de LaSalle, who, standing near it, proclaimed in a loud voice the authority of the King of France. LaSalle returned and laid the foundations of the Mississippi settlements in Illinois, thence he proceeded to France, where another expedition was fitted out, of which he was commander, and in two succeeding voyages failed to find the outlet of the river by sailing along the shore of the gulf. On his third voyage he was killed, through the

treachery of his followers, and the object of his expeditions was not accomplished until 1699, when D'Iberville, under the authority of the crown, discovered, on the second of March, by way of the sea, the mouth of the "Hidden River." This majestic stream was called by the natives "Malbouchia," and by the Spaniards, "la Palissade," from the great



TRAPPING.

number of trees about its mouth. After traversing the several outlets, and satisfying himself as to its certainty, he erected a fort near its western outlet, and returned to France.

An avenue of trade was now opened out which was fully improved. In 1718, New Orleans was laid out and settled by some European colonists. In 1762, the colony was made over to Spain, to be regained by France under the consulate of Napoleon. In 1803, it was purchased by

the United States for the sum of fifteen million dollars, and the territory of Louisiana and commerce of the Mississippi River came under the charge of the United States. Although LaSalle's labors ended in defeat and death, he had not worked and suffered in vain. He had thrown open to France and the world an immense and most valuable country; had established several ports, and laid the foundations of more than one settlement there. "Peoria, Kaskaskia and Cahokia, are to this day monuments of LaSalle's labors; for, though he had founded neither of them (unless Peoria, which was built nearly upon the site of Fort Crevecœur,) it was by those whom he led into the West that these places were peopled and civilized. He was, if not the discoverer, the first settler of the Mississippi Valley, and as such deserves to be known and honored."

The French early improved the opening made for them. Before the year 1698, the Rev. Father Gravier began a mission among the Illinois, and founded Kaskaskia. For some time this was merely a missionary station, where none but natives resided, it being one of three such villages, the other two being Cahokia and Peoria. What is known of these missions is learned from a letter written by Father Gabriel Marest, dated "Aux Cascaskias, autrement dit de l'Immaculate Conception de la Sainte Vierge, le 9 Novembre, 1712." Soon after the founding of Kaskaskia, the missionary, Pinet, gathered a flock at Cahokia, while Peoria arose near the ruins of Fort Crevecœur. This must have been about the year 1700. The post at Vincennes on the Oubache river, (pronounced Wă-bă, meaning summer cloud moving swiftly) was established in 1702, according to the best authorities.\* It is altogether probable that on LaSalle's last trip he established the stations at Kaskaskia and Cahokia. In July, 1701, the foundations of Fort Ponchartrain were laid by De la Motte Cadillac on the Detroit River. These stations, with those established further north, were the earliest attempts to occupy the Northwest Territory. At the same time efforts were being made to occupy the Southwest, which finally culminated in the settlement and founding of the City of New Orleans by a colony from England in 1718. This was mainly accomplished through the efforts of the famous Mississippi Company, established by the notorious John Law, who so quickly arose into prominence in France, and who with his scheme so quickly and so ignominiously passed away.

From the time of the founding of these stations for fifty years the French nation were engrossed with the settlement of the lower Mississippi, and the war with the Chicasaws, who had, in revenge for repeated

<sup>\*</sup>There is considerable dispute about this date, some asserting it was founded as late as 1742. When the new court house at Vincennes was erected, all authorities on the subject were carefully examined, and 1702 fixed upon as the correct date. It was accordingly engraved on the corner-stone of the court house.

injuries, cut off the entire colony at Natchez. Although the company did little for Louisiana, as the entire West was then called, yet it opened the trade through the Mississippi River, and started the raising of grains indigenous to that climate. Until the year 1750, but little is known of the settlements in the Northwest, as it was not until this time that the attention of the English was called to the occupation of this portion of the New World, which they then supposed they owned. Vivier, a missionary among the Illinois, writing from "Aux Illinois," six leagues from Fort Chartres, June 8, 1750, says: "We have here whites, negroes and Indians, to say nothing of cross-breeds. There are five French villages, and three villages of the natives, within a space of twenty-one leagues situated between the Mississippi and another river called the Karkadaid (Kaskaskias). In the five French villages are, perhaps, eleven hundred whites, three hundred blacks and some sixty red slaves or savages. The three Illinois towns do not contain more than eight hundred souls all told. Most of the French till the soil; they raise wheat, eattle, pigs and horses, and live like princes. Three times as much is produced as can be consumed; and great quantities of grain and flour are sent to New Orleans." This city was now the seaport town of the Northwest, and save in the extreme northern part, where only furs and copper ore were found, almost all the products of the country found their way to France by the mouth of the Father of Waters. In another letter, dated November 7, 1750, this same priest says: "For fifteen leagues above the mouth of the Mississippi one sees no dwellings, the ground being too low to be habitable. Thence to New Orleans, the lands are only partially occupied. New Orleans contains black, white and red, not more, I think, than twelve hundred persons. To this point come all lumber, bricks, salt-beef, tallow, tar, skins and bear's grease; and above all, pork and flour from the Illinois. These things create some commerce, as forty vessels and more have come hither this year. Above New Orleans, plantations are again met with; the most considerable is a colony of Germans, some ten leagues up the river. At Point Coupee, thirty-five leagues above the German settlement, is a fort. Along here, within five or six leagues, are not less than sixty habitations. Fifty leagues farther up is the Natchez post, where we have a garrison, who are kept prisoners through fear of the Chickasaws. Here and at Point Coupee, they raise excellent tobacco. Another hundred leagues brings us to the Arkansas, where we have also a fort and a garrison for the benefit of the river traders. \* \* \* From the Arkansas to the Illinois, nearly five hundred leagues, there is not a settlement. There should be, however, a fort at the Oubache (Ohio), the only path by which the English can reach the Mississippi. In the Illinois country are numberless mines, but no one to

work them as they deserve." Father Marest, writing from the post at Vincennes in 1812, makes the same observation. Vivier also says: "Some individuals dig lead near the surface and supply the Indians and Canada. Two Spaniards now here, who claim to be adepts, say that our mines are like those of Mexico, and that if we would dig deeper, we should find silver under the lead; and at any rate the lead is excellent. There is also in this country, beyond doubt, copper ore, as from time to time large pieces are found in the streams."



HUNTING.

At the close of the year 1750, the French occupied, in addition to the lower Mississippi posts and those in Illinois, one at Du Quesne, one at the Maumee in the country of the Miamis, and one at Sandusky in what may be termed the Ohio Valley. In the northern part of the Northwest they had stations at St. Joseph's on the St. Joseph's of Lake Michigan, at Fort Ponchartrain (Detroit), at Michillimackanac or Massillimacanac, Fox River of Green Bay, and at Sault Ste. Marie. The fondest dreams of LaSalle were now fully realized. The French alone were possessors of this vast realm, basing their claim on discovery and settlement. Another nation, however, was now turning its attention to this extensive country,

and hearing of its wealth, began to lay plans for occupying it and for securing the great profits arising therefrom.

The French, however, had another claim to this country, namely, the

#### DISCOVERY OF THE OHIO.

This "Beautiful" river was discovered by Robert Cavalier de La-Salle in 1669, four years before the discovery of the Mississippi by Joliet and Marquette.

While LaSalle was at his trading post on the St. Lawrence, he found leisure to study nine Indian dialects, the chief of which was the Iroquois. He not only desired to facilitate his intercourse in trade, but he longed to travel and explore the unknown regions of the West. An incident soon occurred which decided him to fit out an exploring expedition.

While conversing with some Senecas, he learned of a river called the Ohio, which rose in their country and flowed to the sea, but at such a distance that it required eight months to reach its mouth. In this statement the Mississippi and its tributaries were considered as one stream. LaSalle believing, as most of the French at that period did, that the great rivers flowing west emptied into the Sea of California, was anxious to embark in the enterprise of discovering a route across the continent to the commerce of China and Japan.

He repaired at once to Quebec to obtain the approval of the Governor. His eloquent appeal prevailed. The Governor and the Intendant, Talon, issued letters patent authorizing the enterprise, but made no provision to defray the expenses. At this juncture the seminary of St. Sulpice decided to send out missionaries in connection with the expedition, and LaSalle offering to sell his improvements at LaChine to raise money, the offer was accepted by the Superior, and two thousand eight hundred dollars were raised, with which LaSalle purchased four canoes and the necessary supplies for the outfit.

On the 6th of July, 1669, the party, numbering twenty-four persons, embarked in seven canoes on the St. Lawrence; two additional canoes carried the Indian guides. In three days they were gliding over the bosom of Lake Ontario. Their guides conducted them directly to the Seneca village on the bank of the Genesee, in the vicinity of the present City of Rochester, New York. Here they expected to procure guides to conduct them to the Ohio, but in this they were disappointed.

The Indians seemed unfriendly to the enterprise. LaSalle suspected that the Jesuits had prejudiced their minds against his plans. After waiting a month in the hope of gaining their object, they met an Indian

from the Iroquois colony at the head of Lake Ontario, who assured them that they could there find guides, and offered to conduct them thence.

On their way they passed the mouth of the Niagara River, when they heard for the first time the distant thunder of the cataract. Arriving



IROQUOIS CHIEF.

among the Iroquois, they met with a friendly reception, and learned from a Shawanee prisoner that they could reach the Ohio in six weeks. Delighted with the unexpected good fortune, they made ready to resume their journey; but just as they were about to start they heard of the arrival of two Frenchmen in a neighboring village. One of them proved to be Louis Joliet, afterwards famous as an explorer in the West. He

had been sent by the Canadian Government to explore the copper mines on Lake Superior, but had failed, and was on his way back to Quebec. He gave the missionaries a map of the country he had explored in the lake region, together with an account of the condition of the Indians in that quarter. This induced the priests to determine on leaving the expedition and going to Lake Superior. LaSalle warned them that the Jesuits were probably occupying that field, and that they would meet with a cold reception. Nevertheless they persisted in their purpose, and after worship on the lake shore, parted from LaSalle. On arriving at Lake Superior, they found, as LaSalle had predicted, the Jesuit Fathers, Marquette and Dablon, occupying the field.

These zealous disciples of Loyola informed them that they wanted

These zealous disciples of Loyola informed them that they wanted no assistance from St. Sulpice, nor from those who made him their patron saint; and thus repulsed, they returned to Montreal the following June without having made a single discovery or converted a single Indian.

After parting with the priests, LaSalle went to the chief Iroquois

After parting with the priests, LaSalle went to the chief Iroquois village at Onondaga, where he obtained guides, and passing thence to a tributary of the Ohio south of Lake Erie, he descended the latter as far as the falls at Louisville. Thus was the Ohio discovered by LaSalle, the persevering and successful French explorer of the West, in 1669.

persevering and successful French explorer of the West, in 1669.

The account of the latter part of his journey is found in an anonymous paper, which purports to have been taken from the lips of LaSalle himself during a subsequent visit to Paris. In a letter written to Count Frontenac in 1667, shortly after the discovery, he himself says that he discovered the Ohio and descended it to the falls. This was regarded as an indisputable fact by the French authorities, who claimed the Ohio Valley upon another ground. When Washington was sent by the colony of Virginia in 1753, to demand of Gordeur de St. Pierre why the French had built a fort on the Monongahela, the haughty commandant at Quebec replied: "We claim the country on the Ohio by virtue of the discoveries of LaSalle, and will not give it up to the English. Our orders are to make prisoners of every Englishman found trading in the Ohio Valley."

#### ENGLISH EXPLORATIONS AND SETTLEMENTS.

When the new year of 1750 broke in upon the Father of Waters and the Great Northwest, all was still wild save at the French posts already described. In 1749, when the English first began to think seriously about sending men into the West, the greater portion of the States of Indiana, Ohio, Illinois, Michigan, Wisconsin, and Minnesota were yet under the dominion of the red men. The English knew, however, pretty

conclusively of the nature of the wealth of these wilds. As early as 1710, Governor Spotswood, of Virginia, had commenced movements to secure the country west of the Alleghenies to the English crown. In Pennsylvania, Governor Keith and James Logan, secretary of the province, from 1719 to 1731, represented to the powers of England the necessity of securing the Western lands. Nothing was done, however, by that power save to take some diplomatic steps to secure the claims of Britain to this unexplored wilderness.

England had from the outset claimed from the Atlantic to the Pacific, on the ground that the discovery of the seacoast and its possession was a discovery and possession of the country, and, as is well known, her grants to the colonies extended "from sea to sea." This was not all her claim. She had purchased from the Indian tribes large tracts of land. This latter was also a strong argument. As early as 1684, Lord Howard, Governor of Virginia, held a treaty with the six nations. These were the great Northern Confederacy, and comprised at first the Mohawks, Oneidas, Onondagas, Cavugas, and Senecas. Afterward the Tuscaroras were taken into the confederacy, and it became known as the SIX NATIONS. They came under the protection of the mother country, and again in 1701, they repeated the agreement, and in September, 1726, a formal deed was drawn up and signed by the chiefs. The validity of this claim has often been disputed, but never successfully. In 1744, a purchase was made at Lancaster, Pennsylvania, of certain lands within the "Colony of Virginia," for which the Indians received £200 in gold and a like sum in goods, with a promise that, as settlements increased, more should be paid. The Commissioners from Virginia were Colonel Thomas Lee and Colonel William Beverly. As settlements extended, the promise of more pay was called to mind, and Mr. Conrad Weiser was sent across the mountains with presents to appease the savages. Col. Lee, and some Virginians accompanied him with the intention of sounding the Indians upon their feelings regarding the English. They were not satisfied with their treatment, and plainly told the Commissioners why. The English did not desire the cultivation of the country, but the monopoly of the Indian trade. 1748, the Ohio Company was formed, and petitioned the king for a grant of land beyond the Alleghenies. This was granted, and the government of Virginia was ordered to grant to them a half million acres, two hundred thousand of which were to be located at once. Upon the 12th of June, 1749, 800,000 acres from the line of Canada north and west was made to the Loyal Company, and on the 29th of October, 1751, 100,000 acres were given to the Greenbriar Company. All this time the French were not idle. They saw that, should the British gain a foothold in the West, especially upon the Ohio, they might not only prevent the French

settling upon it, but in time would come to the lower posts and so gain possession of the whole country. Upon the 10th of May, 1774, Vaudreuil, Governor of Canada and the French possessions, well knowing the consequences that must arise from allowing the English to build trading posts in the Northwest, seized some of their frontier posts, and to further secure the claim of the French to the West, he, in 1749, sent Louis Celeron with a party of soldiers to plant along the Ohio River, in the mounds and at the mouths of its principal tributaries, plates of lead, on which were inscribed the claims of France. These were heard of in 1752, and within the memory of residents now living along the "Oyo," as the beautiful river was called by the French. One of these plates was found with the inscription partly defaced. It bears date August 16, 1749, and a copy of the inscription with particular account of the discovery of the plate, was sent by DeWitt Clinton to the American Antiquarian Society, among whose journals it may now be found.\* These measures did not. however, deter the English from going on with their explorations, and though neither party resorted to arms, yet the conflict was gathering, and it was only a question of time when the storm would burst upon the frontier settlements. In 1750, Christopher Gist was sent by the Ohio Company to examine its lands. He went to a village of the Twigtwees, on the Miami, about one hundred and fifty miles above its mouth. He afterward spoke of it as very populous. From there he went down the Ohio River nearly to the falls at the present City of Louisville, and in November he commenced a survey of the Company's lands. During the Winter, General Andrew Lewis performed a similar work for the Greenbriar Company. Meanwhile the French were busy in preparing their forts for defense, and in opening roads, and also sent a small party of soldiers to keep the Ohio clear. This party, having heard of the English post on the Miami River, early in 1652, assisted by the Ottawas and Chippewas, attacked it, and, after a severe battle, in which fourteen of the natives were killed and others wounded, captured the garrison. (They were probably garrisoned in a block house). The traders were carried away to Canada, and one account says several were burned. This fort or post was called by the English Pickawillany. A memorial of the king's ministers refers to it as "Pickawillanes, in the center of the territory between the Ohio and the Wabash. The name is probably some variation of Pickaway or Picqua in 1773, written by Rev. David Jones Pickaweke."

<sup>\*</sup>The following is a translation of the inscription on the plate: "In the year 1749, reign of Louis XV., King of France, we, Celeron, commandant of a detachment by Monsieur the Marquis of Gallisoniere, commander-in-chief of New France, to establish tranquility in certain Indian villages of these cantons, have buried this plate at the confluence of the Toradakoin, this twenty-ninth of July, near the river Ohio, otherwise Beantiful River, as a monument of renewal of possession which we have taken of the said river, and all its tributaries; inasmuch as the preceding Kings of France have enjoyed it, and maintained it by their arms and treaties; especially by those of Ryswick, Utrecht, and Aix La Chapelle."

This was the first blood shed between the French and English, and occurred near the present City of Piqua, Ohio, or at least at a point about forty-seven miles north of Dayton. Each nation became now more interested in the progress of events in the Northwest. The English determined to purchase from the Indians a title to the lands they wished to occupy, and Messrs. Fry (afterward Commander-in-chief over Washington at the commencement of the French War of 1775-1763), Lomax and Patton were sent in the Spring of 1752 to hold a conference with the natives at Logstown to learn what they objected to in the treaty of Lancaster already noticed, and to settle all difficulties. On the 9th of June, these Commissioners met the red men at Logstown, a little village on the north bank of the Ohio, about seventeen miles below the site of Pittsburgh. Here had been a trading point for many years, but it was abandoned by the Indians in 1750. At first the Indians declined to recognize the treaty of Lancaster, but, the Commissioners taking aside Montour, the interpreter, who was a son of the famous Catharine Montour, and a chief among the six nations, induced him to use his influence in their favor. This he did, and upon the 13th of June they all united in signing a deed, confirming the Laneaster treaty in its full extent, consenting to a settlement of the southeast of the Ohio, and guaranteeing that it should not be disturbed by them. These were the means used to obtain the first treaty with the Indians in the Ohio Valley.

Meanwhile the powers beyond the sea were trying to out-manœuvre each other, and were professing to be at peace. The English generally outwitted the Indians, and failed in many instances to fulfill their contracts. They thereby gained the ill-will of the red men, and further increased the feeling by failing to provide them with arms and ammunition. Said an old chief, at Easton, in 1758: "The Indians on the Ohio left you because of your own fault. When we heard the French were coming, we asked you for help and arms, but we did not get them. The French came, they treated us kindly, and gained our affections. The Governor of Virginia settled on our lands for his own benefit, and, when we wanted help, forsook us."

At the beginning of 1653, the English thought they had secured by title the lands in the West, but the French had quietly gathered cannon and military stores to be in readiness for the expected blow. The English made other attempts to ratify these existing treaties, but not until the Summer could the Indians be gathered together to discuss the plans of the French. They had sent messages to the French, warning them away; but they replied that they intended to complete the chain of forts already begun, and would not abandon the field.

Soon after this, no satisfaction being obtained from the Ohio regard-

ing the positions and purposes of the French, Governor Dinwiddie of Virginia determined to send to them another messenger and learn from them, if possible, their intentions. For this purpose he selected a young man, a surveyor, who, at the early age of nineteen, had received the rank of major, and who was thoroughly posted regarding frontier life. This personage was no other than the illustrious George Washington, who then held considerable interest in Western lands. He was at this time just twenty-two years of age. Taking Gist as his guide, the two, accompanied by four servitors, set out on their perilous march. They left Will's Creek on the 10th of November, 1753, and on the 22d reached the Monongahela, about ten miles above the fork. From there they went to Logstown, where Washington had a long conference with the chiefs of the Six Nations. From them he learned the condition of the French, and also heard of their determination not to come down the river till the following Spring. The Indians were non-committal, as they were afraid to turn either way, and, as far as they could, desired to remain neutral. Washington, finding nothing could be done with them, went on to Venango, an old Indian town at the mouth of French Creek. Here the French had a fort, called Fort Machault. Through the rum and flattery of the French, he nearly lost all his Indian followers. Finding nothing of importance here, he pursued his way amid great privations, and on the 11th of December reached the fort at the head of French Creek. Here he delivered Governor Dinwiddie's letter, received his answer, took his observations, and on the 16th set out upon his return journey with no one but Gist, his guide, and a few Indians who still remained true to him, notwithstanding the endeavors of the French to retain them. Their homeward journey was one of great peril and suffering from the cold, yet they reached home in safety on the 6th of January, 1754.

From the letter of St. Pierre, commander of the French fort, sent by Washington to Governor Dinwiddie, it was learned that the French would not give up without a struggle. Active preparations were at once made in all the English colonies for the coming conflict, while the French finished the fort at Venango and strengthened their lines of fortifications, and gathered their forces to be in readiness.

The Old Dominion was all alive. Virginia was the center of great activities; volunteers were called for, and from all the neighboring colonies men rallied to the conflict, and everywhere along the Potomac men were enlisting under the Governor's proclamation—which promised two hundred thousand acres on the Ohio. Along this river they were gathering as far as Will's Creek, and far beyond this point, whither Trent had come for assistance for his little band of forty-one men, who were

working away in hunger and want, to fortify that point at the fork of the Ohio, to which both parties were looking with deep interest.

"The first birds of Spring filled the air with their song; the swift river rolled by the Allegheny hillsides, swollen by the melting snows of Spring and the April showers. The leaves were appearing; a few Indian scouts were seen, but no enemy seemed near at hand; and all was so quiet, that Frazier, an old Indian scout and trader, who had been left by Trent in command, ventured to his home at the mouth of Turtle Creek, ten miles up the Monongahela. But, though all was so quiet in that wilderness, keen eyes had seen the low intrenchment rising at the fork, and swift feet had borne the news of it up the river; and upon the morning of the 17th of April, Ensign Ward, who then had charge of it, saw upon the Allegheny a sight that made his heart sink—sixty batteaux and three hundred canoes filled with men, and laden deep with cannon and stores. \* \* That evening he supped with his captor, Contrecœur, and the next day he was bowed off by the Frenchman, and with his men and tools, marched up the Monongahela."

The French and Indian war had begun. The treaty of Aix la Chapelle, in 1748, had left the boundaries between the French and English possessions unsettled, and the events already narrated show the French were determined to hold the country watered by the Mississippi and its tributaries; while the English laid claims to the country by virtue of the discoveries of the Cabots, and claimed all the country from Newfoundland to Florida, extending from the Atlantic to the Pacific. first decisive blow had now been struck, and the first attempt of the English, through the Ohio Company, to occupy these lands, had resulted disastrously to them. The French and Indians immediately completed the fortifications begun at the Fork, which they had so easily captured, and when completed gave to the fort the name of DuQuesne. Washington was at Will's Creek when the news of the capture of the fort arrived. He at once departed to recapture it. On his way he entrenched himself at a place called the "Meadows," where he erected a fort called by him Fort Necessity. From there he surprised and captured a force of French and Indians marching against him, but was soon after attacked in his fort by a much superior force, and was obliged to yield on the morning of July 4th. He was allowed to return to Virginia.

The English Government immediately planned four campaigns; one against Fort DuQuesne; one against Nova Scotia; one against Fort Niagara, and one against Crown Point. These occurred during 1755—6, and were not successful in driving the French from their possessions. The expedition against Fort DuQuesne was led by the famous General Braddock, who, refusing to listen to the advice of Washington and those

acquainted with Indian warfare, suffered such an inglorious defeat. This occurred on the morning of July 9th, and is generally known as the battle of Monongahela, or "Braddock's Defeat." The war continued with various vicissitudes through the years 1756–7; when, at the commencement of 1758, in accordance with the plans of William Pitt, then Secretary of State, afterwards Lord Chatham, active preparations were made to carry on the war. Three expeditions were planned for this year: one, under General Amherst, against Louisburg; another, under Abercrombie, against Fort Ticonderoga; and a third, under General Forbes, against Fort DuQuesne. On the 26th of July, Louisburg surrendered after a desperate resistance of more than forty days, and the eastern part of the Canadian possessions fell into the hands of the British. Abercrombie captured Fort Frontenac, and when the expedition against Fort DuQuesne, of which Washington had the active command, arrived there, it was found in flames and deserted. The English at once took possession, rebuilt the fort, and in honor of their illustrious statesman, changed the name to Fort Pitt.

The great object of the campaign of 1759, was the reduction of Canada. General Wolfe was to lay siege to Quebec; Amherst was to reduce Ticonderoga and Crown Point, and General Prideaux was to capture Niagara. This latter place was taken in July, but the gallant Prideaux lost his life in the attempt. Amherst captured Ticonderoga and Crown Point without a blow; and Wolfe, after making the memorable ascent to the Plains of Abraham, on September 13th, defeated Montcalm, and on the 18th, the city capitulated. In this engagement Montcolm and Wolfe both lost their lives. De Levi, Montcalm's successor, marched to Sillery, three miles above the city, with the purpose of defeating the English, and there, on the 28th of the following April, was fought one of the bloodiest battles of the French and Indian War. It resulted in the defeat of the French, and the fall of the City of Montreal. The Governor signed a capitulation by which the whole of Canada was surrendered to the English. This practically concluded the war, but it was not until 1763 that the treaties of peace between France and England were signed. This was done on the 10th of February of that year, and under its provisions all the country east of the Mississippi and north of the Iberville River, in Louisiana, were ceded to England. At the same time Spain ceded Florida to Great Britain.

On the 13th of September, 1760, Major Robert Rogers was sent from Montreal to take charge of Detroit, the only remaining French post in the territory. He arrived there on the 19th of November, and summoned the place to surrender. At first the commander of the post, Beletre, refused, but on the 29th, hearing of the continued defeat of the

French arms, surrendered. Rogers remained there until December 23d under the personal protection of the celebrated chief, Pontiac, to whom, no doubt, he owed his safety. Pontiac had come here to inquire the purposes of the English in taking possession of the country. He was assured that they came simply to trade with the natives, and did not desire their country. This answer conciliated the savages, and did much to insure the safety of Rogers and his party during their stay, and while on their journey home.

Rogers set out for Fort Pitt on December 23, and was just one month on the way. His route was from Detroit to Maumee, thence across the present State of Ohio directly to the fort. This was the common trail of the Indians in their journeys from Sandusky to the fork of the Ohio. It went from Fort Sandusky, where Sandusky City now is, crossed the Huron river, then called Bald Eagle Creek, to "Mohickon John's Town" on Mohickon Creek, the northern branch of White Woman's River, and thence crossed to Beaver's Town, a Delaware town on what is now Sandy Creek. At Beaver's Town were probably one hundred and fifty warriors, and not less than three thousand acres of cleared land. From there the track went up Sandy Creek to and across Big Beaver, and up the Ohio to Logstown, thence on to the fork.

The Northwest Territory was now entirely under the English rule. New settlements began to be rapidly made, and the promise of a large trade was speedily manifested. Had the British carried out their promises with the natives none of those savage butcheries would have been perpetrated, and the country would have been spared their recital.

The renowned chief, Pontiac, was one of the leading spirits in these atrocities. We will now pause in our narrative, and notice the leading events in his life. The earliest authentic information regarding this noted Indian chief is learned from an account of an Indian trader named Alexander Henry, who, in the Spring of 1761, penetrated his domains as far as Missillimacnac. Pontiac was then a great friend of the French, but a bitter foe of the English, whom he considered as encroaching on his hunting grounds. Henry was obliged to disguise himself as a Canadian to insure safety, but was discovered by Pontiac, who bitterly reproached him and the English for their attempted subjugation of the West. He declared that no treaty had been made with them; no presents sent them, and that he would resent any possession of the West by that nation. He was at the time about fifty years of age, tall and dignified, and was civil and military ruler of the Ottawas, Ojibwas and Pottawatamies.

The Indians, from Lake Michigan to the borders of North Carolina, were united in this feeling, and at the time of the treaty of Paris, ratified February 10, 1763, a general conspiracy was formed to fall suddenly



PONTIAC, THE OTTAWA CHIEFTAIN.

upon the frontier British posts, and with one blow strike every man dead. Pontiae was the marked leader in all this, and was the commander of the Chippewas, Ottawas, Wyandots, Miamis, Shawanese, Delawares and Mingoes, who had, for the time, laid aside their local quarrels to unite in this enterprise.

The blow came, as near as can now be ascertained, on May 7, 1763. Nine British posts fell, and the Indians drank, "scooped up in the hollow of joined hands," the blood of many a Briton.

Pontiac's immediate field of action was the garrison at Detroit. Here, however, the plans were frustrated by an Indian woman disclosing the plot the evening previous to his arrival. Everything was carried out, however, according to Pontiac's plans until the moment of action, when Major Gladwyn, the commander of the post, stepping to one of the Indian chiefs, suddenly drew aside his blanket and disclosed the concealed musket. Pontiac, though a brave man, turned pale and trembled. He saw his plan was known, and that the garrison were prepared. He endeavored to exculpate himself from any such intentions; but the guilt was evident, and he and his followers were dismissed with a severe reprimand, and warned never to again enter the walls of the post.

Pontiac at once laid siege to the fort, and until the treaty of peace between the British and the Western Indians, concluded in August, 1764, continued to harass and besiege the fortress. He organized a regular commissariat department, issued bills of credit written out on bark, which, to his credit, it may be stated, were punctually redeemed. At the conclusion of the treaty, in which it seems he took no part, he went further south, living many years among the Illinois.

He had given up all hope of saving his country and race. After a time he endeavored to unite the Illinois tribe and those about St. Louis in a war with the whites. His efforts were fruitless, and only ended in a quarrel between himself and some Kaskaskia Indians, one of whom soon afterwards killed him. His death was, however, avenged by the northern Indians, who nearly exterminated the Illinois in the wars which followed.

Had it not been for the treachery of a few of his followers, his plan for the extermination of the whites, a masterly one, would undoubtedly have been carried out.

It was in the Spring of the year following Rogers' visit that Alexander Henry went to Missillimacnac, and everywhere found the strongest feelings against the English, who had not carried out their promises, and were doing nothing to conciliate the natives. Here he met the chief, Pontiae, who, after conveying to him in a speech the idea that their French father would awake soon and utterly destroy his enemies, said: "Englishman, although you have conquered the French, you have not

yet conquered us! We are not your slaves! These lakes, these woods, these mountains, were left us by our ancestors. They are our inheritance, and we will part with them to none. Your nation supposes that we, like the white people, can not live without bread and pork and beef. But you ought to know that He, the Great Spirit and Master of Life, has provided food for us upon these broad lakes and in these mountains."

He then spoke of the fact that no treaty had been made with them, no presents sent them, and that he and his people were yet for war. Such were the feelings of the Northwestern Indians immediately after the English took possession of their country. These feelings were no doubt encouraged by the Canadians and French, who hoped that yet the French arms might prevail. The treaty of Paris, however, gave to the English the right to this vast domain, and active preparations were going on to occupy it and enjoy its trade and emoluments.

In 1762, France, by a secret treaty, ceded Louisiana to Spain, to prevent it falling into the hands of the English, who were becoming masters of the entire West. The next year the treaty of Paris, signed at Fontainbleau, gave to the English the domain of the country in question. Twenty years after, by the treaty of peace between the United States and England, that part of Canada lying south and west of the Great Lakes, comprehending a large territory which is the subject of these sketches, was acknowledged to be a portion of the United States; and twenty years still later, in 1803, Louisiana was ceded by Spain back to France, and by France sold to the United States.

In the half century, from the building of the Fort of Crevecœur by LaSalle, in 1680, up to the erection of Fort Chartres, many French settlements had been made in that quarter. These have already been noticed, being those at St. Vincent (Vincennes), Kohokia or Cahokia, Kaskaskia and Prairie du Rocher, on the American Bottom, a large tract of rich alluvial soil in Illinois, on the Mississippi, opposite the site of St. Louis.

By the treaty of Paris, the regions east of the Mississippi, including all these and other towns of the Northwest, were given over to England; but they do not appear to have been taken possession of until 1765, when Captain Stirling, in the name of the Majesty of England, established himself at Fort Chartres bearing with him the proclamation of General Gage, dated December 30, 1764, which promised religious freedom to all Catholics who worshiped here, and a right to leave the country with their effects if they wished, or to remain with the privileges of Englishmen. It was shortly after the occupancy of the West by the British that the war with Pontiac opened. It is already noticed in the sketch of that chieftain. By it many a Briton lost his life, and many a frontier settle-

ment in its infancy ceased to exist. This was not ended until the year 1764, when, failing to capture Detroit, Niagara and Fort Pitt, his confederacy became disheartened, and, receiving no aid from the French, Pontiac abandoned the enterprise and departed to the Illinois, among whom he afterward lost his life.

As soon as these difficulties were definitely settled, settlers began rapidly to survey the country and prepare for occupation. During the year 1770, a number of persons from Virginia and other British provinces explored and marked out nearly all the valuable lands on the Monongahela and along the banks of the Ohio as far as the Little Kanawha. This was followed by another exploring expedition, in which George Washington was a party. The latter, accompanied by Dr. Craik, Capt. Crawford and others, on the 20th of October, 1770, descended the Ohio from Pittsburgh to the mouth of the Kanawha; ascended that stream about fourteen miles, marked out several large tracts of land, shot several buffalo, which were then abundant in the Ohio Valley, and returned to the fort.

Pittsburgh was at this time a trading post, about which was clustered a village of some twenty houses, inhabited by Indian traders. This same year, Capt. Pittman visited Kaskaskia and its neighboring villages. He found there about sixty-five resident families, and at Cahokia only forty-five dwellings. At Fort Chartres was another small settlement, and at Detroit the garrison were quite prosperous and strong. For a year or two settlers continued to locate near some of these posts, generally Fort Pitt or Detroit, owing to the fears of the Indians, who still maintained some feelings of hatred to the English. The trade from the posts was quite good, and from those in Illinois large quantities of pork and flour found their way to the New Orleans market. At this time the policy of the British Government was strongly opposed to the extension of the colonies west. In 1763, the King of England forbade, by royal proclamation, his colonial subjects from making a settlement beyond the sources of the rivers which fall into the Atlantic Ocean. At the instance of the Board of Trade, measures were taken to prevent the settlement without the limits prescribed, and to retain the commerce within easy reach of Great Britain.

The commander-in-chief of the king's forces wrote in 1769: "In the course of a few years necessity will compel the colonists, should they extend their settlements west, to provide manufactures of some kind for themselves, and when all connection upheld by commerce with the mother country ceases, an *independency* in their government will soon follow."

In accordance with this policy, Gov. Gage issued a proclamation in 1772, commanding the inhabitants of Vincennes to abandon their settlements and join some of the Eastern English colonies. To this they

strenuously objected, giving good reasons therefor, and were allowed to remain. The strong opposition to this policy of Great Britain led to its change, and to such a course as to gain the attachment of the French population. In December, 1773, influential citizens of Quebec petitioned the king for an extension of the boundary lines of that province, which was granted, and Parliament passed an act on June 2, 1774, extending the boundary so as to include the territory lying within the present States of Ohio, Indiana, Illinois and Michigan.

In consequence of the liberal policy pursued by the British Government toward the French settlers in the West, they were disposed to favor that nation in the war which soon followed with the colonies; but the early alliance between France and America soon brought them to the side of the war for independence.

In 1774, Gov. Dunmore, of Virginia, began to encourage emigration to the Western lands. He appointed magistrates at Fort Pitt under the pretense that the fort was under the government of that commonwealth. One of these justices, John Connelly, who possessed a tract of land in the Ohio Valley, gathered a force of men and garrisoned the fort, calling it Fort Dunmore. This and other parties were formed to select sites for settlements, and often came in conflict with the Indians, who yet claimed portions of the valley, and several battles followed. These ended in the famous battle of Kanawha in July, where the Indians were defeated and driven across the Ohio.

During the years 1775 and 1776, by the operations of land companies and the perseverance of individuals, several settlements were firmly established between the Alleghanies and the Ohio River, and western land speculators were busy in Illinois and on the Wabash. At a council held in Kaskaskia on July 5, 1773, an association of English traders, calling themselves the "Illinois Land Company," obtained from ten chiefs of the Kaskaskia, Cahokia and Peoria tribes two large tracts of land lying on the east side of the Mississippi River south of the Illinois. In 1775, a merchant from the Illinois Country, named Viviat, came to Post Vincennes as the agent of the association called the "Wabash Land Company." On the 8th of October he obtained from eleven Piankeshaw chiefs, a deed for 37,497,600 acres of land. This deed was signed by the grantors, attested by a number of the inhabitants of Vincennes, and afterward recorded in the office of a notary public at Kaskaskia. This and other land companies had extensive schemes for the colonization of the West; but all were frustrated by the breaking out of the Revolution. On the 20th of April, 1780, the two companies named consolidated under the name of the "United Illinois and Wabash Land Company." They afterward made

strenuous efforts to have these grants sanctioned by Congress, but all signally failed.

When the War of the Revolution commenced, Kentucky was an unorganized country, though there were several settlements within her borders.

In Hutchins' Topography of Virginia, it is stated that at that time "Kaskaskia contained 80 houses, and nearly 1,000 white and black inhabitants—the whites being a little the more numerous. Cahokia contains 50 houses and 300 white inhabitants, and 80 negroes. There were east of the Mississippi River, about the year 1771"—when these observations were made—"300 white men capable of bearing arms, and 230 negroes."

From 1775 until the expedition of Clark, nothing is recorded and nothing known of these settlements, save what is contained in a report made by a committee to Congress in June, 1778. From it the following extract is made:

"Near the mouth of the River Kaskaskia, there is a village which appears to have contained nearly eighty families from the beginning of the late revolution. There are twelve families in a small village at la Prairie du Rochers, and near fifty families at the Kahokia Village. There are also four or five families at Fort Chartres and St. Philips, which is five miles further up the river."

St. Louis had been settled in February, 1764, and at this time contained, including its neighboring towns, over six hundred whites and one hundred and fifty negroes. It must be remembered that all the country west of the Mississippi was now under French rule, and remained so until ceded again to Spain, its original owner, who afterwards sold it and the country including New Orleans to the United States. At Detroit there were, according to Capt. Carver, who was in the Northwest from 1766 to 1768, more than one hundred houses, and the river was settled for more than twenty miles, although poorly cultivated—the people being engaged in the Indian trade. This old town has a history, which we will here relate.

It is the oldest town in the Northwest, having been founded by Antoine de Lamotte Cadillac, in 1701. It was laid out in the form of an oblong square, of two acres in length, and an acre and a half in width. As described by A. D. Frazer, who first visited it and became a permanent resident of the place, in 1778, it comprised within its limits that space between Mr. Palmer's store (Conant Block) and Capt. Perkins' house (near the Arsenal building), and extended back as far as the public barn, and was bordered in front by the Detroit River. It was surrounded by oak and cedar pickets, about fifteen feet long, set in the ground, and had four gates — east, west, north and south. Over the first three of these

gates were block houses provided with four guns apiece, each a six-pounder. Two six-gun batteries were planted fronting the river and in a parallel direction with the block houses. There were four streets running east and west, the main street being twenty feet wide and the rest fifteen feet, while the four streets crossing these at right angles were from ten to fifteen feet in width.

At the date spoken of by Mr. Frazer, there was no fort within the enclosure, but a citadel on the ground corresponding to the present northwest corner of Jefferson Avenue and Wayne Street. The citadel was inclosed by pickets, and within it were erected barracks of wood, two stories high, sufficient to contain ten officers, and also barracks sufficient to contain four hundred men, and a provision store built of brick. The citadel also contained a hospital and guard-house. The old town of Detroit, in 1778, contained about sixty houses, most of them one story, with a few a story and a half in height. They were all of logs, some hewn and some round. There was one building of splendid appearance, called the "King's Palace," two stories high, which stood near the east gate. It was built for Governor Hamilton, the first governor commissioned by the British. There were two guard-houses, one near the west gate and the other near the Government House. Each of the guards consisted of twenty-four men and a subaltern, who mounted regularly every morning between nine and ten o'clock, Each furnished four sentinels, who were relieved every two hours. There was also an officer of the day, who performed strict duty. Each of the gates was shut regularly at sunset; even wicket gates were shut at nine o'clock, and all the keys were delivered into the hands of the commanding officer. They were opened in the morning at sunrise. No Indian or squaw was permitted to enter town with any weapon, such as a tomahawk or a knife. It was a standing order that the Indians should deliver their arms and instruments of every kind before they were permitted to pass the sentinel, and they were restored to them on their return. No more than twenty-five Indians were allowed to enter the town at any one time, and they were admitted only at the east and west gates. At sundown the drums beat, and all the Indians were required to leave town instantly. There was a council house near the water side for the purpose of holding council with the Indians. The population of the town was about sixty families, in all about two hundred males and one hundred females. This town was destroyed by fire, all except one dwelling, in 1805. After which the present "new" town was laid out.

On the breaking out of the Revolution, the British held every post of importance in the West. Kentucky was formed as a component part of Virginia, and the sturdy pioneers of the West, alive to their interests,

and recognizing the great benefits of obtaining the control of the trade in this part of the New World, held steadily to their purposes, and those within the commonwealth of Kentucky proceeded to exercise their civil privileges, by electing John Todd and Richard Gallaway, burgesses to represent them in the Assembly of the parent state. Early in September of that year (1777) the first court was held in Harrodsburg, and Col. Bowman, afterwards major, who had arrived in August, was made the commander of a militia organization which had been commenced the March previous. Thus the tree of loyalty was growing. The chief spirit in this far-out colony, who had represented her the year previous east of the mountains, was now meditating a move unequaled in its boldness. He had been watching the movements of the British throughout the Northwest, and understood their whole plan. He saw it was through their possession of the posts at Detroit, Vincennes, Kaskaskia, and other places, which would give them constant and easy access to the various Indian tribes in the Northwest, that the British intended to penetrate the country from the north and south, and annihilate the frontier fortresses. This moving, energetic man was Colonel, afterwards General, George Rogers Clark. He knew the Indians were not unanimously in accord with the English, and he was convinced that, could the British be defeated and expelled from the Northwest, the natives might be easily awed into neutrality; and by spies sent for the purpose, he satisfied himself that the enterprise against the Illinois settlements might easily succeed. Having convinced himself of the certainty of the project, he repaired to the Capital of Virginia, which place he reached on November 5th. While he was on his way, fortunately, on October 17th, Burgovne had been defeated, and the spirits of the colonists greatly encouraged thereby. Patrick Henry was Governor of Virginia, and at once entered heartily into Clark's plans. The same plan had before been agitated in the Colonial Assemblies, but there was no one until Clark came who was sufficiently acquainted with the condition of affairs at the scene of action to be able to guide them.

Clark, having satisfied the Virginia leaders of the feasibility of his plan, received, on the 2d of January, two sets of instructions—one secret, the other open—the latter authorized him to proceed to enlist seven companies to go to Kentucky, subject to his orders, and to serve three months from their arrival in the West. The secret order authorized him to arm these troops, to procure his powder and lead of General Hand at Pittsburgh, and to proceed at once to subjugate the country.

With these instructions Clark repaired to Pittsburgh, choosing rather to raise his men west of the mountains, as he well knew all were needed in the colonies in the conflict there. He sent Col. W. B. Smith to Hol-

ston for the same purpose, but neither succeeded in raising the required number of men. The settlers in these parts were afraid to leave their own firesides exposed to a vigilant foe, and but few could be induced to join the proposed expedition. With three companies and several private volunteers, Clark at length commenced his descent of the Ohio, which he navigated as far as the Falls, where he took possession of and fortified Corn Island, a small island between the present Cities of Louisville, Kentucky, and New Albany, Indiana. Remains of this fortification may yet be found. At this place he appointed Col. Bowman to meet him with such recruits as had reached Kentucky by the southern route, and as many as could be spared from the station. Here he announced to the men their real destination. Having completed his arrangements, and chosen his party, he left a small garrison upon the island, and on the 24th of June, during a total eclipse of the sun, which to them augured no good, and which fixes beyond dispute the date of starting, he with his chosen band, fell down the river. His plan was to go by water as far as Fort Massac or Massacre, and thence march direct to Kaskaskia. Here he intended to surprise the garrison, and after its capture go to Cahokia, then to Vincennes, and lastly to Detroit. Should be fail, he intended to march directly to the Mississippi River and, cross it into the Spanish country. Before his start he received two good items of information; one that the alliance had been formed between France and the United States; and the other that the Indians throughout the Illinois country and the inhabitants, at the various frontier posts, had been led to believe by the British that the "Long Knives" or Virginians, were the most fierce, bloodthirsty and cruel savages that ever scalped a foe. With this impression on their minds, Clark saw that proper management would cause them to submit at once from fear, if surprised, and then from gratitude would become friendly if treated with unexpected leniency.

The march to Kaskaskia was accomplished through a hot July sun, and the town reached on the evening of July 4. He captured the fort near the village, and soon after the village itself by surprise, and without the loss of a single man or by killing any of the enemy. After sufficiently working upon the fears of the natives, Clark told them they were at perfect liberty to worship as they pleased, and to take whichever side of the great conflict they would, also he would protect them from any barbarity from British or Indian foe. This had the desired effect, and the inhabitants, so unexpectedly and so gratefully surprised by the unlooked for turn of affairs, at once swore allegiance to the American arms, and when Clark desired to go to Cahokia on the 6th of July, they accompanied him, and through their influence the inhabitants of the place surrendered, and gladly placed themselves under his protection. Thus

the two important posts in Illinois passed from the hands of the English into the possession of Virginia.

In the person of the priest at Kaskaskia, M. Gibault, Clark found a powerful ally and generous friend. Clark saw that, to retain possession of the Northwest and treat successfully with the Indians within its boundaries, he must establish a government for the colonies he had taken. St. Vincent, the next important post to Detroit, remained yet to be taken before the Mississippi Valley was conquered. M. Gibault told him that he would alone, by persuasion, lead Vincennes to throw off its connection with England. Clark gladly accepted his offer, and on the 14th of July, in company with a fellow-townsman, M. Gibault started on his mission of peace, and on the 1st of August returned with the cheerful intelligence that the post on the "Oubache" had taken the oath of allegiance to the Old Dominion. During this interval, Clark established his courts, placed garrisons at Kaskaskia and Cahokia, successfully re-enlisted his men, sent word to have a fort, which proved the germ of Louisville, erected at the Falls of the Ohio, and dispatched Mr. Rocheblave, who had been commander at Kaskaskia, as a prisoner of war to Richmond. In October the County of Illinois was established by the Legislature of Virginia, John Todd appointed Lieutenant Colonel and Civil Governor, and in November General Clark and his men received the thanks of the Old Dominion through their Legislature.

In a speech a few days afterward, Clark made known fully to the natives his plans, and at its close all came forward and swore allegiance to the Long Knives. While he was doing this Governor Hamilton, having made his various arrangements, had left Detroit and moved down the Wabash to Vincennes intending to operate from that point in reducing the Illinois posts, and then proceed on down to Kentucky and drive the rebels from the West. Gen. Clark had, on the return of M. Gibault, dispatched Captain Helm, of Fauquier County, Virginia, with an attendant named Henry, across the Illinois prairies to command the fort. Hamilton knew nothing of the capitulation of the post, and was greatly surprised on his arrival to be confronted by Capt. Helm, who, standing at the entrance of the fort by a loaded cannon ready to fire upon his assailants, demanded upon what terms Hamilton demanded possession of the fort. Being granted the rights of a prisoner of war, he surrendered to the British General, who could scarcely believe his eyes when he saw the force in the garrison.

Hamilton, not realizing the character of the men with whom he was contending, gave up his intended campaign for the Winter, sent his four hundred Indian warriors to prevent troops from coming down the Ohio,

and to annoy the Americans in all ways, and sat quietly down to pass the Winter. Information of all these proceedings having reached Clark, he saw that immediate and decisive action was necessary, and that unless he captured Hamilton, Hamilton would capture him. Clark received the news on the 29th of January, 1779, and on February 4th, having sufficiently garrisoned Kaskaskia and Cahokia, he sent down the Mississippi a "battoe," as Major Bowman writes it, in order to ascend the Ohio and Wabash, and operate with the land forces gathering for the fray.

On the next day, Clark, with his little force of one hundred and twenty men, set out for the post, and after incredible hard marching through much mud, the ground being thawed by the incessant spring rains, on the 22d reached the fort, and being joined by his "battoe," at once commenced the attack on the post. The aim of the American backwoodsman was unerring, and on the 24th the garrison surrendered to the intrepid boldness of Clark. The French were treated with great kindness, and gladly renewed their allegiance to Virginia. Hamilton was sent as a prisoner to Virginia, where he was kept in close confinement. During his command of the British frontier posts, he had offered prizes to the Indians for all the scalps of Americans they would bring to him, and had earned in consequence thereof the title "Hair-buyer General," by which he was ever afterward known.

Detroit was now without doubt within easy reach of the enterprising Virginian, could be but raise the necessary force. Governor Henry being apprised of this, promised him the needed reinforcement, and Clark concluded to wait until be could capture and sufficiently garrison the posts. Had Clark failed in this bold undertaking, and Hamilton succeeded in uniting the western Indians for the next Spring's campaign, the West would indeed have been swept from the Mississippi to the Allegheny Mountains, and the great blow struck, which had been contemplated from the commencement, by the British.

"But for this small army of dripping, but fearless Virginians, the union of all the tribes from Georgia to Maine against the colonies might have been effected, and the whole current of our history changed."

At this time some fears were entertained by the Colonial Governments that the Indians in the North and Northwest were inclining to the British, and under the instructions of Washington, now Commander-in-Chief of the Colonial army, and so bravely fighting for American independence, armed forces were sent against the Six Nations, and upon the Ohio frontier, Col. Bowman, acting under the same general's orders, marched against Indians within the present limits of that State. These expeditions were in the main successful, and the Indians were compelled to sue for peace.

During this same year (1779) the famous "Land Laws" of Virginia were passed. The passage of these laws was of more consequence to the pioneers of Kentucky and the Northwest than the gaining of a few Indian conflicts. These laws confirmed in main all grants made, and guaranteed to all actual settlers their rights and privileges. After providing for the settlers, the laws provided for selling the balance of the public lands at forty cents per acre. To carry the Land Laws into effect, the Legislature sent four Virginians westward to attend to the various claims, over many of which great confusion prevailed concerning their validity. These gentlemen opened their court on October 13, 1779, at St. Asaphs, and continued until April 26, 1780, when they adjourned, having decided three thousand claims. They were succeeded by the surveyor, who came in the person of Mr. George May, and assumed his duties on the 10th day of the month whose name he bore. With the opening of the next year (1780) the troubles concerning the navigation of the Mississippi commenced. The Spanish Government exacted such measures in relation to its trade as to cause the overtures made to the United States to be rejected. The American Government considered they had a right to navigate its channel. To enforce their claims, a fort was erected below the mouth of the Ohio on the Kentucky side of the river. The settlements in Kentucky were being rapidly filled by emigrants. It was during this year that the first seminary of learning was established in the West in this young and enterprising Commonwealth.

The settlers here did not look upon the building of this fort in a friendly manner, as it aroused the hostility of the Indians. Spain had been friendly to the Colonies during their struggle for independence, and though for a while this friendship appeared in danger from the refusal of the free navigation of the river, yet it was finally settled to the satisfaction of both nations.

The Winter of 1779-80 was one of the most unusually severe ones ever experienced in the West. The Indians always referred to it as the "Great Cold." Numbers of wild animals perished, and not a few pioneers lost their lives. The following Summer a party of Canadians and Indians attacked St. Louis, and attempted to take possession of it in consequence of the friendly disposition of Spain to the revolting colonies. They met with such a determined resistance on the part of the inhabitants, even the women taking part in the battle, that they were compelled to abandon the contest. They also made an attack on the settlements in Kentucky, but, becoming alarmed in some unaccountable manner, they fled the country in great haste.

About this time arose the question in the Colonial Congress concerning the western lands claimed by Virginia, New York, Massachusetts and Connecticut. The agitation concerning this subject finally led New York, on the 19th of February, 1780, to pass a law giving to the delegates of that State in Congress the power to cede her western lands for the benefit of the United States. This law was laid before Congress during the next month, but no steps were taken concerning it until September 6th, when a resolution passed that body calling upon the States claiming western lands to release their claims in favor of the whole body. This basis formed the union, and was the first after all of those legislative measures which resulted in the creation of the States of Ohio, Indiana, Illinois, Michigan, Wisconsin and Minnesota. In December of the same year, the plan of conquering Detroit again arose. The conquest might have easily been effected by Clark had the necessary aid been furnished him. Nothing decisive was done, yet the heads of the Government knew that the safety of the Northwest from British invasion lay in the capture and retention of that important post, the only unconquered one in the territory.

Before the close of the year, Kentucky was divided into the Counties of Lincoln, Fayette and Jefferson, and the act establishing the Town of Louisville was passed. This same year is also noted in the annals of American history as the year in which occurred Arnold's treason to the United States.

Virginia, in accordance with the resolution of Congress, on the 2d day of January, 1781, agreed to yield her western lands to the United States upon certain conditions, which Congress would not accede to, and the Act of Cession, on the part of the Old Dominion, failed, nor was anything farther done until 1783. During all that time the Colonies were busily engaged in the struggle with the mother country, and in consequence thereof but little heed was given to the western settlements. Upon the 16th of April, 1781, the first birth north of the Ohio River of American parentage occurred, being that of Mary Heckewelder, daughter of the widely known Moravian missionary, whose band of Christian Indians suffered in after years a horrible massacre by the hands of the frontier settlers, who had been exasperated by the murder of several of their neighbors, and in their rage committed, without regard to humanity, a deed which forever afterwards cast a shade of shame upon their lives. For this and kindred outrages on the part of the whites, the Indians committed many deeds of cruelty which darken the years of 1771 and 1772 in the history of the Northwest.

During the year 1782 a number of battles among the Indians and frontiersmen occurred, and between the Moravian Indians and the Wyandots. In these, horrible acts of cruelty were practised on the captives, many of such dark deeds transpiring under the leadership of the notorious

frontier outlaw, Simon Girty, whose name, as well as those of his brothers, was a terror to women and children. These occurred chiefly in the Ohio valleys. Cotemporary with them were several engagements in Kentucky, in which the famous Daniel Boone engaged, and who, often by his skill and knowledge of Indian warfare, saved the outposts from cruel destruc-



INDIANS ATTACKING FRONTIERSMEN.

tion. By the close of the year victory had perched upon the American banner, and on the 30th of November, provisional articles of peace had been arranged between the Commissioners of England and her unconquerable colonies. Cornwallis had been defeated on the 19th of October preceding, and the liberty of America was assured. On the 19th of April following, the anniversary of the battle of Lexington, peace was

proclaimed to the army of the United States, and on the 2d of the next September, the definite treaty which ended our revolutionary struggle was concluded. By the terms of that treaty, the boundaries of the West were as follows: On the north the line was to extend along the center of the Great Lakes; from the western point of Lake Superior to Long Lake; thence to the Lake of the Woods; thence to the head of the Mississippi River; down its center to the 31st parallel of latitude, then on that line east to the head of the Appalachicola River; down its center to its junction with the Flint; thence straight to the head of St. Mary's River, and thence down along its center to the Atlantic Ocean.

Following the cessation of hostilities with England, several posts were still occupied by the British in the North and West. Among these was Detroit, still in the hands of the enemy. Numerous engagements with the Indians throughout Ohio and Indiana occurred, upon whose lands adventurous whites would settle ere the title had been acquired by the proper treaty.

To remedy this latter evil, Congress appointed commissioners to treat with the natives and purchase their lands, and prohibited the settlement of the territory until this could be done. Before the close of the year another attempt was made to capture Detroit, which was, however, not pushed, and Virginia, no longer feeling the interest in the Northwest she had formerly done, withdrew her troops, having on the 20th of December preceding authorized the whole of her possessions to be deeded to the United States. This was done on the 1st of March following, and the Northwest Territory passed from the control of the Old Dominion. To Gen. Clark and his soldiers, however, she gave a tract of one hundred and fifty thousand acres of land, to be situated any where north of the Ohio wherever they chose to locate them. They selected the region opposite the falls of the Ohio, where is now the dilapidated village of Clarksville, about midway between the Cities of New Albany and Jeffersonville, Indiana.

While the frontier remained thus, and Gen. Haldimand at Detroit refused to evacuate alleging that he had no orders from his King to do so, settlers were rapidly gathering about the inland forts. In the Spring of 1784, Pittsburgh was regularly laid out, and from the journal of Arthur Lee, who passed through the town soon after on his way to the Indian council at Fort McIntosh, we suppose it was not very prepossessing in appearance. He says:

"Pittsburgh is inhabited almost entirely by Scots and Irish, who live in paltry log houses, and are as dirty as if in the north of Ireland or even Scotland. There is a great deal of trade carried on, the goods being bought at the vast expense of forty-five shillings per pound from Phila-

delphia and Baltimore. They take in the shops flour, wheat, skins and money. There are in the town four attorneys, two doctors, and not a priest of any persuasion, nor church nor chapel."

Kentucky at this time contained thirty thousand inhabitants, and was beginning to discuss measures for a separation from Virginia. A land office was opened at Louisville, and measures were adopted to take defensive precaution against the Indians who were yet, in some instances, incited to deeds of violence by the British. Before the close of this year, 1784, the military claimants of land began to occupy them, although no entries were recorded until 1787.

The Indian title to the Northwest was not yet extinguished. They held large tracts of lands, and in order to prevent bloodshed Congress adopted means for treaties with the original owners and provided for the surveys of the lands gained thereby, as well as for those north of the Ohio, now in its possession. On January 31, 1786, a treaty was made with the Wabash Indians. The treaty of Fort Stanwix had been made in 1784. That at Fort McIntosh in 1785, and through these much land was gained. The Wabash Indians, however, afterward refused to comply with the provisions of the treaty made with them, and in order to compel their adherence to its provisions, force was used. During the year 1786, the free navigation of the Mississippi came up in Congress, and caused various discussions, which resulted in no definite action, only serving to excite speculation in regard to the western lands. Congress had promised bounties of land to the soldiers of the Revolution, but owing to the unsettled condition of affairs along the Mississippi respecting its navigation, and the trade of the Northwest, that body had, in 1783, declared its inability to fulfill these promises until a treaty could be concluded between the two Governments. Before the close of the year 1786, however, it was able, through the treaties with the Indians, to allow some grants and the settlement thereon, and on the 14th of September Connecticut ceded to the General Government the tract of land known as the "Connecticut Reserve," and before the close of the following year a large tract of land north of the Ohio was sold to a company, who at once took measures to settle it. By the provisions of this grant, the company were to pay the United States one dollar per acre, subject to a deduction of one-third for bad lands and other contingencies. They received 750,000 acres, bounded on the south by the Ohio, on the east by the seventh range of townships, on the west by the sixteenth range, and on the north by a line so drawn as to make the grant complete without the reservations. In addition to this, Congress afterward granted 100,000 acres to actual settlers, and 214,285 acres as army bounties under the resolutions of 1789 and 1790.

While Dr. Cutler, one of the agents of the company, was pressing its claims before Congress, that body was bringing into form an ordinance for the political and social organization of this Territory. When the cession was made by Virginia, in 1784, a plan was offered, but rejected. A motion had been made to strike from the proposed plan the prohibition of slavery, which prevailed. The plan was then discussed and altered, and finally passed unanimously, with the exception of South Carolina. By this proposition, the Territory was to have been divided into states



A PRAIRIE STORM.

by parallels and meridian lines. This, it was thought, would make ten states, which were to have been named as follows - beginning at the northwest corner and going southwardly: Sylvania, Michigania, Chersonesus, Assenisipia, Metropotamia, Illenoia, Saratoga, Washington, Polypotamia and Pelisipia.

There was a more serious objection to this plan than its category of names,—the boundaries. The root of the difficulty was in the resolution of Congress passed in October, 1780, which fixed the boundaries of the ceded lands to be from one hundred to one hundred and fifty miles square. These resolutions being presented to the Legislatures of Virginia and Massachusetts, they desired a change, and in July, 1786, the subject was taken up in Congress, and changed to favor a division into not more than five states, and not less than three. This was approved by the State Legislature of Virginia. The subject of the Government was again taken up by Congress in 1786, and discussed throughout that year and until July, 1787, when the famous "Compact of 1787" was passed, and the foundation of the government of the Northwest laid. This compact is fully discussed and explained in the history of Illinois in this book, and to it the reader is referred.


The passage of this act and the grant to the New England Company was soon followed by an application to the Government by John Cleves Symmes, of New Jersey, for a grant of the land between the Miamis. This gentleman had visited these lands soon after the treaty of 1786, and, being greatly pleased with them, offered similar terms to those given to the New England Company. The petition was referred to the Treasury Board with power to act, and a contract was concluded the following year. During the Autumn the directors of the New England Company were preparing to occupy their grant the following Spring, and upon the 23d of November made arrangements for a party of forty-seven men, under the superintendency of Gen. Rufus Putnam, to set forward. Six boat-builders were to leave at once, and on the first of January the surveyors and their assistants, twenty-six in number, were to meet at Hartford and proceed on their journey westward; the remainder to follow as soon as possible. Congress, in the meantime, upon the 3d of October, had ordered seven hundred troops for defense of the western settlers, and to prevent unauthorized intrusions; and two days later appointed Arthur St. Clair Governor of the Territory of the Northwest.

## AMERICAN SETTLEMENTS.

The civil organization of the Northwest Territory was now complete, and notwithstanding the uncertainty of Indian affairs, settlers from the East began to come into the country rapidly. The New England Company sent their men during the Winter of 1787–8 pressing on over the Alleghenies by the old Indian path which had been opened into Braddock's road, and which has since been made a national turnpike from Cumberland westward. Through the weary winter days they toiled on, and by April were all gathered on the Yohiogany, where boats had been built, and at once started for the Muskingum. Here they arrived on the 7th of that month, and unless the Moravian missionaries be regarded as the pioneers of Ohio, this little band can justly claim that honor.

Gen. St. Clair, the appointed Governor of the Northwest, not having yet arrived, a set of laws were passed, written out, and published by being nailed to a tree in the embryo town, and Jonathan Meigs appointed to administer them.

Washington in writing of this, the first American settlement in the Northwest, said: "No colony in America was ever settled under such favorable auspices as that which has just commenced at Muskingum. Information, property and strength will be its characteristics. I know many of its settlers personally, and there never were men better calculated to promote the welfare of such a community."



A PIONEER DWELLING.

On the 2d of July a meeting of the directors and agents was held on the banks of the Muskingum, "for the purpose of naming the newborn city and its squares." As yet the settlement was known as the "Muskingum," but that was now changed to the name Marietta, in honor of Marie Antoinette. The square upon which the block-houses stood was called "Campus Martius;" square number 19, "Capitolium;" square number 61, "Cecilia;" and the great road through the covert way, "Sacra Via." Two days after, an oration was delivered by James M. Varnum, who with S. H. Parsons and John Armstrong had been appointed to the judicial bench of the territory on the 16th of October, 1787. On July 9, Gov. St. Clair arrived, and the colony began to assume form. The act of 1787 provided two district grades of government for the Northwest,

under the first of which the whole power was invested in the hands of a governor and three district judges. This was immediately formed upon the Governor's arrival, and the first laws of the colony passed on the 25th of July. These provided for the organization of the militia, and on the next day appeared the Governor's proclamation, erecting all that country that had been ceded by the Indians east of the Scioto River into the County of Washington. From that time forward, notwithstanding the doubts yet existing as to the Indians, all Marietta prospered, and on the 2d of September the first court of the territory was held with imposing ceremonies.

The emigration westward at this time was very great. The commander at Fort Harmer, at the mouth of the Muskingum, reported four thousand five hundred persons as having passed that post between February and June, 1788—many of whom would have purchased of the "Associates," as the New England Company was called, had they been ready to receive them.

On the 26th of November, 1787, Symmes issued a pamphlet stating the terms of his contract and the plan of sale he intended to adopt. In January, 1788, Matthias Denman, of New Jersey, took an active interest in Symmes' purchase, and located among other tracts the sections upon which Cincinnati has been built. Retaining one-third of this locality, he sold the other two-thirds to Robert Patterson and John Filson, and the three, about August, commenced to lay out a town on the spot, which was designated as being opposite Licking River, to the mouth of which they proposed to have a road cut from Lexington. The naming of the town is thus narrated in the "Western Annals":—"Mr. Filson, who had been a schoolmaster, was appointed to name the town, and, in respect to its situation, and as if with a prophetic perception of the mixed race that were to inhabit it in after days, he named it Losantiville, which, being interpreted, means: ville, the town; anti, against or opposite to; os, the mouth; L. of Licking."

Meanwhile, in July, Symmes got thirty persons and eight four-horse teams under way for the West. These reached Limestone (now Maysville) in September, where were several persons from Redstone. Here Mr. Symmes tried to found a settlement, but the great freshet of 1789 caused the "Point," as it was and is yet called, to be fifteen feet under water, and the settlement to be abandoned. The little band of settlers removed to the mouth of the Miami. Before Symmes and his colony left the "Point," two settlements had been made on his purchase. The first was by Mr. Stiltes, the original projector of the whole plan, who, with a colony of Redstone people, had located at the mouth of the Miami, whither Symmes went with his Maysville colony. Here a clearing had

been made by the Indians owing to the great fertility of the soil. Mr. Stiltes with his colony came to this place on the 18th of November, 1788, with twenty-six persons, and, building a block-house, prepared to remain through the Winter. They named the settlement Columbia. Here they were kindly treated by the Indians, but suffered greatly from the flood of 1789.

On the 4th of March, 1789, the Constitution of the United States went into operation, and on April 30, George Washington was inaugurated President of the American people, and during the next Summer, an Indian war was commenced by the tribes north of the Ohio. The President at first used pacific means; but these failing, he sent General Harmer against the hostile tribes. He destroyed several villages, but



BREAKING PRAIRIE.

was defeated in two battles, near the present City of Fort Wayne, Indiana. From this time till the close of 1795, the principal events were the wars with the various Indian tribes. In 1796, General St. Clair was appointed in command, and marched against the Indians; but while he was encamped on a stream, the St. Mary, a branch of the Maumee, he was attacked and defeated with the loss of six hundred men.

General Wayne was now sent against the savages. In August, 1794, he met them near the rapids of the Maumee, and gained a complete victory. This success, followed by vigorous measures, compelled the Indians to sue for peace, and on the 30th of July, the following year, the treaty of Greenville was signed by the principal chiefs, by which a large tract of country was eeded to the United States.

Before proceeding in our narrative, we will pause to notice Fort Washington, erected in the early part of this war on the site of Cincinnati. Nearly all of the great cities of the Northwest, and indeed of the whole country, have had their nuclei in those rude pioneer structures, known as forts or stockades. Thus Forts Dearborn, Washington, Ponchartrain; mark the original sites of the now proud Cities of Chicago, Cincinnati and Detroit. So of most of the flourishing cities east and west of the Mississippi. Fort Washington, erected by Doughty in 1790, was a rude but highly interesting structure. It was composed of a number of strongly-built hewed log cabins. Those designed for soldiers' barracks were a story and a half high, while those composing the officers quarters were more imposing and more conveniently arranged and furnished. The whole were so placed as to form a hollow square, enclosing about an acre of ground, with a block house at each of the four angles.

The logs for the construction of this fort were cut from the ground upon which it was erected. It stood between Third and Fourth Streets of the present city (Cincinnati) extending east of Eastern Row, now Broadway, which was then a narrow alley, and the eastern boundary of of the town as it was originally laid out. On the bank of the river, immediately in front of the fort, was an appendage of the fort, called the Artificer's Yard. It contained about two acres of ground, enclosed by small contiguous buildings, occupied by workshops and quarters of laborers. Within this enclosure there was a large two-story frame house, familiarly called the "Yellow House," built for the accommodation of the Quartermaster General. For many years this was the best finished and most commodious edifice in the Queen City. Fort Washington was for some time the headquarters of both the civil and military governments of the Northwestern Territory.

Following the consummation of the treaty various gigantic land speculations were entered into by different persons, who hoped to obtain from the Indians in Michigan and northern Indiana, large tracts of lands. These were generally discovered in time to prevent the outrageous schemes from being carried out, and from involving the settlers in war. On October 27, 1795, the treaty between the United States and Spain was signed, whereby the free navigation of the Mississippi was secured.

No sooner had the treaty of 1795 been ratified than settlements began to pour rapidly into the West. The great event of the year 1796 was the occupation of that part of the Northwest including Michigan, which was this year, under the provisions of the treaty, evacuated by the British forces. The United States, owing to certain conditions, did not feel justified in addressing the authorities in Canada in relation to Detroit and other frontier posts. When at last the British authorities were called to give them up, they at once complied, and General Wayne, who had done so much to preserve the frontier settlements, and who, before the year's close, sickened and died near Erie, transferred his head-

quarters to the neighborhood of the lakes, where a county named after him was formed, which included the northwest of Ohio, all of Michigan, and the northeast of Indiana. During this same year settlements were formed at the present City of Chillicothe, along the Miami from Middletown to Piqua, while in the more distant West, settlers and speculators began to appear in great numbers. In September, the City of Cleveland was laid out, and during the Summer and Autumn, Samuel Jackson and Jonathan Sharpless erected the first manufactory of paper—the "Redstone Paper Mill"—in the West. St. Louis contained some seventy houses, and Detroit over three hundred, and along the river, contiguous to it, were more than three thousand inhabitants, mostly French Canadians, Indians and half-breeds, scarcely any Americans venturing yet into that part of the Northwest.

The election of representatives for the territory had taken place, and on the 4th of February, 1799, they convened at Losantiville—now known as Cincinnati, having been named so by Gov. St. Clair, and considered the capital of the Territory—to nominate persons from whom the members of the Legislature were to be chosen in accordance with a previous ordinance. This nomination being made, the Assembly adjourned until the 16th of the following September. From those named the President selected as members of the council, Henry Vandenburg, of Vincennes, Robert Oliver, of Marietta, James Findlay and Jacob Burnett, of Cincinnati, and David Vance, of Vanceville. On the 16th of September the Territorial Legislature met, and on the 24th the two houses were duly organized, Henry Vandenburg being elected President of the Council.

The message of Gov. St. Clair was addressed to the Legislature September 20th, and on October 13th that body elected as a delegate to Congress Gen. Wm. Henry Harrison, who received eleven of the votes cast, being a majority of one over his opponent, Arthur St. Clair, son of Gen. St. Clair.

The whole number of acts passed at this session, and approved by the Governor, were thirty-seven—eleven others were passed, but received his veto. The most important of those passed related to the militia, to the administration, and to taxation. On the 19th of December this protracted session of the first Legislature in the West was closed, and on the 30th of December the President nominated Charles Willing Bryd to the office of Secretary of the Territory vice Wm. Henry Harrison, elected to Congress. The Senate confirmed his nomination the next day.

## DIVISION OF THE NORTHWEST TERRITORY.

The increased emigration to the Northwest, the extent of the domain, and the inconvenient modes of travel, made it very difficult to conduct the ordinary operations of government, and rendered the efficient action of courts almost impossible. To remedy this, it was deemed advisable to divide the territory for civil purposes. Congress, in 1800, appointed a committee to examine the question and report some means for its solution. This committee, on the 3d of March, reported that:

"In the three western countries there has been but one court having cognizance of crimes, in five years, and the immunity which offenders experience attracts, as to an asylum, the most vile and abandoned criminals, and at the same time deters useful citizens from making settlements in such society. The extreme necessity of judiciary attention and assistance is experienced in civil as well as in criminal cases. \* \* \* \* To minister a remedy to these and other evils, it occurs to this committee that it is expedient that a division of said territory into two distinct and separate governments should be made; and that such division be made by a line beginning at the mouth of the Great Miami River, running directly north until it intersects the boundary between the United States and Canada."

The report was accepted by Congress, and, in accordance with its suggestions, that body passed an Act extinguishing the Northwest Territory, which Act was approved May 7. Among its provisions were these:

"That from and after July 4 next, all that part of the Territory of the United States northwest of the Ohio River, which lies to the westward of a line beginning at a point on the Ohio, opposite to the mouth of the Kentucky River, and running thence to Fort Recovery, and thence north until it shall intersect the territorial line between the United States and Canada, shall, for the purpose of temporary government, constitute a separate territory, and be called the Indiana Territory."

After providing for the exercise of the civil and criminal powers of the territories, and other provisions, the Act further provides:

"That until it shall otherwise be ordered by the Legislatures of the said Territories, respectively, Chillicothe on the Scioto River shall be the seat of government of the Territory of the United States northwest of the Ohio River; and that St. Vincennes on the Wabash River shall be the seat of government for the Indiana Territory."

Gen. Wm. Henry Harrison was appointed Governor of the Indiana Territory, and entered upon his duties about a year later. Connecticut also about this time released her claims to the reserve, and in March a law was passed accepting this cession. Settlements had been made upon thirty-five of the townships in the reserve, mills had been built, and seven hundred miles of road cut in various directions. On the 3d of November the General Assembly met at Chillicothe. Near the close of the year, the first missionary of the Connecticut Reserve came, who found no township containing more than eleven families. It was upon the first of October that the secret treaty had been made between Napoleon and the King of Spain, whereby the latter agreed to cede to France the province of Louisiana.

In January, 1802, the Assembly of the Northwestern Territory chartered the college at Athens. From the earliest dawn of the western colonies, education was promptly provided for, and as early as 1787, newspapers were issued from Pittsburgh and Kentucky, and largely read throughout the frontier settlements. Before the close of this year, the Congress of the United States granted to the citizens of the Northwestern territory the formation of a State government. One of the provisions of the "compact of 1787" provided that whenever the number of inhabitants within prescribed limits exceeded 45,000, they should be entitled to a separate government. The prescribed limits of Ohio contained, from a census taken to ascertain the legality of the act, more than that number, and on the 30th of April, 1802, Congress passed the act defining its limits, and on the 29th of November the Constitution of the new State of Ohio, so named from the beautiful river forming its southern boundary, came into existence. The exact limits of Lake Michigan were not then known, but the territory now included within the State of Michigan was wholly within the territory of Indiana.

Gen. Harrison, while residing at Vincennes, made several treaties with the Indians, thereby gaining large tracts of lands. The next year is memorable in the history of the West for the purchase of Louisiana from France by the United States for \$15,000,000. Thus by a peaceful mode, the domain of the United States was extended over a large tract of country west of the Mississippi, and was for a time under the jurisdiction of the Northwest government, and, as has been mentioned in the early part of this narrative, was called the "New Northwest." The limits of this history will not allow a description of its territory. The same year large grants of land were obtained from the Indians, and the House of Representatives of the new State of Ohio signed a bill respecting the College Township in the district of Cincinnati.

Before the close of the year, Gen. Harrison obtained additional grants of lands from the various Indian nations in Indiana and the present limits of Illinois, and on the 18th of August, 1804, completed a treaty at St. Louis, whereby over 51,000,000 acres of lands were obtained from the

aborigines. Measures were also taken to learn the condition of affairs in and about Detroit.

C. Jouett, the Indian agent in Michigan, still a part of Indiana Territory, reported as follows upon the condition of matters at that post:

"The Town of Detroit.—The charter, which is for fifteen miles square, was granted in the time of Louis XIV. of France, and is now, from the best information I have been able to get, at Quebec. Of those two hundred and twenty-five acres, only four are occupied by the town and Fort Lenault. The remainder is a common, except twenty-four acres, which were added twenty years ago to a farm belonging to Wm. Macomb. \* \* \* A stockade incloses the town, fort and citadel. The pickets, as well as the public houses, are in a state of gradual decay. The streets are narrow, straight and regular, and intersect each other at right angles. The houses are, for the most part, low and inelegant."

During this year, Congress granted a township of land for the support of a college, and began to offer inducements for settlers in these wilds, and the country now comprising the State of Michigan began to fill rapidly with settlers along its southern borders. This same year, also, a law was passed organizing the Southwest Territory, dividing it into two portions, the Territory of New Orleans, which city was made the seat of government, and the District of Louisiana, which was annexed to the domain of Gen. Harrison.

On the 11th of January, 1805, the Territory of Michigan was formed, Wm. Hull was appointed governor, with headquarters at Detroit, the change to take effect on June 30. On the 11th of that month, a fire occurred at Detroit, which destroyed almost every building in the place. When the officers of the new territory reached the post, they found it in ruins, and the inhabitants scattered throughout the country. Rebuilding, however, soon commenced, and ere long the town contained more houses than before the fire, and many of them much better built.

While this was being done, Indiana had passed to the second grade of government, and through her General Assembly had obtained large tracts of land from the Indian tribes. To all this the celebrated Indian, Tecumthe or Tecumseh, vigorously protested, and it was the main cause of his attempts to unite the various Indian tribes in a conflict with the settlers. To obtain a full account of these attempts, the workings of the British, and the signal failure, culminating in the death of Tecumseh at the battle of the Thames, and the close of the war of 1812 in the Northwest, we will step aside in our story, and relate the principal events of his life, and his connection with this conflict.



TECUMSEH, THE SHAWANOE CHIEFTAIN.

## TECUMSEH, AND THE WAR OF 1812.

This famous Indian chief was born about the year 1768, not far from the site of the present City of Piqua, Ohio. His father, Puckeshinwa, was a member of the Kisopok tribe of the Swanoese nation, and his mother, Methontaske, was a member of the Turtle tribe of the same people. They removed from Florida about the middle of the last century to the birthplace of Tecumseh. In 1774, his father, who had risen to be chief, was slain at the battle of Point Pleasant, and not long after Tecumseh, by his bravery, became the leader of his tribe. In 1795 he was declared chief, and then lived at Deer Creek, near the site of the present City of Urbana. He remained here about one year, when he returned to Piqua, and in 1798, he went to White River, Indiana. In 1805, he and his brother, Laulewasikan (Open Door), who had announced himself as a prophet, went to a tract of land on the Wabash River, given them by the Pottawatomies and Kickapoos. From this date the chief comes into prominence. He was now about thirty-seven years of age, was five feet and ten inches in height, was stoutly built, and possessed of enormous powers of endurance. His countenance was naturally pleasing, and he was, in general, devoid of those savage attributes possessed by most Indians. It is stated he could read and write, and had a confidential secretary and adviser, named Billy Caldwell, a half-breed, who afterward became chief of the Pottawatomies. He occupied the first house built on the site of Chicago. At this time, Tecumseh entered upon the great work of his life. He had long objected to the grants of land made by the Indians to the whites, and determined to unite all the Indian tribes into a league, in order that no treaties or grants of land could be made save by the consent of this confederation.

He traveled constantly, going from north to south; from the south to the north, everywhere urging the Indians to this step. He was a matchless orator, and his burning words had their effect.

Gen. Harrison, then Governor of Indiana, by watching the movements of the Indians, became convinced that a grand conspiracy was forming, and made preparations to defend the settlements. Tecumseh's plan was similar to Pontiac's, elsewhere described, and to the cunning artifice of that chieftain was added his own sagacity.

During the year 1809, Tecumseh and the prophet were actively preparing for the work. In that year, Gen. Harrison entered into a treaty with the Delawares, Kickapoos, Pottawatomies, Miamis, Eel River Indians and Weas, in which these tribes ceded to the whites certain lands upon the Wabash, to all of which Tecumseh entered a bitter protest, averring

as one principal reason that he did not want the Indians to give up any lands north and west of the Ohio River.

Tecumseh, in August, 1810, visited the General at Vincennes and held a council relating to the grievances of the Indians. Becoming unduly angry at this conference he was dismissed from the village, and soon after departed to incite the southern Indian tribes to the conflict.

Gen. Harrison determined to move upon the chief's headquarters at Tippecanoe, and for this purpose went about sixty-five miles up the Wabash, where he built Fort Harrison. From this place he went to the prophet's town, where he informed the Indians he had no hostile intentions, provided they were true to the existing treaties. He encamped near the village early in October, and on the morning of November 7, he was attacked by a large force of the Indians, and the famous battle of Tippecanoe occurred. The Indians were routed and their town broken up. Tecumseh returning not long after, was greatly exasperated at his brother, the prophet, even threatening to kill him for rashly precipitating the war, and foiling his (Tecumseh's) plans.


Tecumseh sent word to Gen. Harrison that he was now returned from the South, and was ready to visit the President as had at one time previously been proposed. Gen. Harrison informed him he could not go as a chief, which method Tecumseh desired, and the visit was never made.

In June of the following year, he visited the Indian agent at Fort Wayne. Here he disavowed any intention to make a war against the United States, and reproached Gen. Harrison for marching against his people. The agent replied to this; Tecumseh listened with a cold indifference, and after making a few general remarks, with a haughty air drew his blanket about him, left the council house, and departed for Fort Malden, in Upper Canada, where he joined the British standard.

He remained under this Government, doing effective work for the Crown while engaged in the war of 1812 which now opened. He was, however, always humane in his treatment of the prisoners, never allowing his warriors to ruthlessly mutilate the bodies of those slain, or wantonly murder the captive.

In the Summer of 1813, Perry's victory on Lake Erie occurred, and shortly after active preparations were made to capture Malden. On the 27th of September, the American army, under Gen. Harrison, set sail for the shores of Canada, and in a few hours stood around the ruins of Malden, from which the British army, under Proctor, had retreated to Sandwich, intending to make its way to the heart of Canada by the Valley of the Thames. On the 29th Gen. Harrison was at Sandwich, and Gen. McArthur took possession of Detroit and the territory of Michigan.

On the 2d of October, the Americans began their pursuit of Proctor, whom they overtook on the 5th, and the battle of the Thames followed. Early in the engagement, Tecumseh who was at the head of the column of Indians was slain, and they, no longer hearing the voice of their chieftain, fled. The victory was decisive, and practically closed the war in the Northwest.



INDIANS ATTACKING A STOCKADE.

Just who killed the great chief has been a matter of much dispute; but the weight of opinion awards the act to Col. Richard M. Johnson, who fired at him with a pistol, the shot proving fatal.

In 1805 occurred Burr's Insurrection. He took possession of a beautiful island in the Ohio, after the killing of Hamilton, and is charged by many with attempting to set up an independent government. His plans were frustrated by the general government, his property confiscated and he was compelled to flee the country for safety.

In January, 1807, Governor Hull, of Michigan Territory, made a treaty with the Indians, whereby all that peninsula was ceded to the United States. Before the close of the year, a stockade was built about Detroit. It was also during this year that Indiana and Illinois endeavored to obtain the repeal of that section of the compact of 1787, whereby slavery was excluded from the Northwest Territory. These attempts, however, all signally failed.

In 1809 it was deemed advisable to divide the Indiana Territory. This was done, and the Territory of Illinois was formed from the western part, the seat of government being fixed at Kaskaskia. The next year, the intentions of Tecumseh manifested themselves in open hostilities, and then began the events already narrated.

While this war was in progress, emigration to the West went on with surprising rapidity. In 1811, under Mr. Roosevelt of New York, the first steamboat trip was made on the Ohio, much to the astonishment of the natives, many of whom fled in terror at the appearance of the "monster." It arrived at Louisville on the 10th day of October. At the close of the first week of January, 1812, it arrived at Natchez, after being nearly overwhelmed in the great earthquake which occurred while on its downward trip.

The battle of the Thames was fought on October 6, 1813. It effectually closed hostilities in the Northwest, although peace was not fully restored until July 22, 1814, when a treaty was formed at Greenville, under the direction of General Harrison, between the United States and the Indian tribes, in which it was stipulated that the Indians should cease hostilities against the Americans if the war were continued. Such, happily, was not the case, and on the 24th of December the treaty of Ghent was signed by the representatives of England and the United States. This treaty was followed the next year by treaties with various Indian tribes throughout the West and Northwest, and quiet was again restored in this part of the new world.

On the 18th of March, 1816, Pittsburgh was incorporated as a city. It then had a population of 8,000 people, and was already noted for its manufacturing interests. On April 19, Indiana Territory was allowed to form a state government. At that time there were thirteen counties organized, containing about sixty-three thousand inhabitants. The first election of state officers was held in August, when Jonathan Jennings was chosen Governor. The officers were sworn in on November 7, and on December 11, the State was formally admitted into the Union. For some time the seat of government was at Corydon, but a more central location being desirable, the present capital, Indianapolis (City of Indiana), was laid out January 1, 1825.

On the 28th of December the Bank of Illinois, at Shawneetown, was chartered, with a capital of \$300,000. At this period all banks were under the control of the States, and were allowed to establish branches at different convenient points.

Until this time Chillicothe and Cincinnati had in turn enjoyed the privileges of being the capital of Ohio. But the rapid settlement of the northern and eastern portions of the State demanded, as in Indiana, a more central location, and before the close of the year, the site of Columbus was selected and surveyed as the future capital of the State. Banking had begun in Ohio as early as 1808, when the first bank was chartered at Marietta, but here as elsewhere it did not bring to the state the hoped-for assistance. It and other banks were subsequently unable to redeem their currency, and were obliged to suspend.

In 1818, Illinois was made a state, and all the territory north of her northern limits was erected into a separate territory and joined to Michigan for judicial purposes. By the following year, navigation of the lakes was increasing with great rapidity and affording an immense source of revenue to the dwellers in the Northwest, but it was not until 1826 that the trade was extended to Lake Michigan, or that steamships began to navigate the bosom of that inland sea.

Until the year 1832, the commencement of the Black Hawk War, but few hostilities were experienced with the Indians. Roads were opened, canals were dug, cities were built, common schools were established, universities were founded, many of which, especially the Michigan University, have achieved a world wide-reputation. The people were becoming wealthy. The domains of the United States had been extended, and had the sons of the forest been treated with honesty and justice, the record of many years would have been that of peace and continuous prosperity.

## BLACK HAWK AND THE BLACK HAWK WAR.

This conflict, though confined to Illinois, is an important epoch in the Northwestern history, being the last war with the Indians in this part' of the United States.

Ma-ka-tai-me-she-kia-kiah, or Black Hawk, was born in the principal Sac village, about three miles from the junction of Rock River with the Mississippi, in the year 1767. His father's name was Py-e-sa or Pahaes; his grandfather's, Na-na-ma-kee, or the Thunderer. Black Hawk early distinguished himself as a warrior, and at the age of fifteen was permitted to paint and was ranked among the braves. About the year 1783, he went on an expedition against the enemies of his nation, the Osages, one



BLACK HAWK, THE SAC CHIEFTAIN.

of whom he killed and scalped, and for this deed of Indian bravery he was permitted to join in the scalp dance. Three or four years after he, at the head of two hundred braves, went on another expedition against the Osages, to avenge the murder of some women and children belonging to his own tribe. Meeting an equal number of Osage warriors, a fierce battle ensued, in which the latter tribe lost one-half their number. The Sacs lost only about nineteen warriors. He next attacked the Cherokees for a similar cause. In a severe battle with them, near the present City of St. Louis, his father was slain, and Black Hawk, taking possession of the "Medicine Bag," at once announced himself chief of the Sac nation. He had now conquered the Cherokees, and about the year 1800, at the head of five hundred Sacs and Foxes, and a hundred Iowas, he waged war against the Osage nation and subdued it. For two years he battled successfully with other Indian tribes, all of whom he conquered.

Black Hawk does not at any time seem to have been friendly to the Americans. When on a visit to St. Louis to see his "Spanish Father," he declined to see any of the Americans, alleging, as a reason, he did not want two fathers.

The treaty at St. Louis was consummated in 1804. The next year the United States Government erected a fort near the head of the Des Moines Rapids, called Fort Edwards. This seemed to enrage Black Hawk, who at once determined to capture Fort Madison, standing on the west side of the Mississippi above the mouth of the Des Moines River. The fort was garrisoned by about fifty men. Here he was defeated. The difficulties with the British Government arose about this time, and the War of 1812 followed. That government, extending aid to the Western Indians, by giving them arms and ammunition, induced them to remain hostile to the Americans. In August, 1812, Black Hawk, at the head of about five hundred braves, started to join the British forces at Detroit, passing on his way the site of Chicago, where the famous Fort Dearborn Massacre had a few days before occurred. Of his connection with the British Government but little is known. In 1813 he with his little band descended the Mississippi, and attacking some United States troops at Fort Howard was defeated.

In the early part of 1815, the Indian tribes west of the Mississippi were notified that peace had been declared between the United States and England, and nearly all hostilities had ceased. Black Hawk did not sign any treaty, however, until May of the following year. He then recognized the validity of the treaty at St. Louis in 1804. From the time of signing this treaty in 1816, until the breaking out of the war in 1832, he and his band passed their time in the common pursuits of Indian life.

Ten years before the commencement of this war, the Sac and Fox

Indians were urged to join the Iowas on the west bank of the Father of Waters. All were agreed, save the band known as the British Band, of which Black Hawk was leader. He strenuously objected to the removal, and was induced to comply only after being threatened with the power of the Government. This and various actions on the part of the white settlers provoked Black Hawk and his band to attempt the capture of his native village now occupied by the whites. The war followed. He and his actions were undoubtedly misunderstood, and had his wishes been acquiesced in at the beginning of the struggle, much bloodshed would have been prevented.

Black Hawk was chief now of the Sac and Fox nations, and a noted warrior. He and his tribe inhabited a village on Rock River, nearly three miles above its confluence with the Mississippi, where the tribe had lived many generations. When that portion of Illinois was reserved to them, they remained in peaceable possession of their reservation, spending their time in the enjoyment of Indian life. The fine situation of their village and the quality of their lands incited the more lawless white settlers, who from time to time began to encroach upon the red men's domain. From one pretext to another, and from one step to another, the crafty white men gained a foothold, until through whisky and artifice they obtained deeds from many of the Indians for their possessions. The Indians were finally induced to cross over the Father of Waters and locate among the Iowas. Black Hawk was strenuously opposed to all this, but as the authorities of Illinois and the United States thought this the best move, he was forced to comply. Moreover other tribes joined the whites and urged the removal. Black Hawk would not agree to the terms of the treaty made with his nation for their lands, and as soon as the military, called to enforce his removal, had retired, he returned to the Illinois side of the river. A large force was at once raised and marched against him. On the evening of May 14, 1832, the first engagement occurred between a band from this army and Black Hawk's band, in which the former were defeated.

This attack and its result aroused the whites. A large force of men was raised, and Gen. Scott hastened from the seaboard, by way of the lakes, with United States troops and artillery to aid in the subjugation of the Indians. On the 24th of June, Black Hawk, with 200 warriors, was repulsed by Major Demont between Rock River and Galena. The American army continued to move up Rock River toward the main body of the Indians, and on the 21st of July came upon Black Hawk and his band, and defeated them near the Blue Mounds.

Before this action, Gen. Henry, in command, sent word to the main army by whom he was immediately rejoined, and the whole crossed the

Wisconsin in pursuit of Black Hawk and his band who were fleeing to the Mississippi. They were overtaken on the 2d of August, and in the battle which followed the power of the Indian chief was completely broken. He fled, but was seized by the Winnebagoes and delivered to the whites.

On the 21st of September, 1832, Gen. Scott and Gov. Reynolds concluded a treaty with the Winnebagoes, Saes and Foxes by which they ceded to the United States a vast tract of country, and agreed to remain peaceable with the whites. For the faithful performance of the provisions of this treaty on the part of the Indians, it was stipulated that Black Hawk, his two sons, the prophet Wabokieshiek, and six other chiefs of the hostile bands should be retained as hostages during the pleasure of the President. They were confined at Fort Barraeks and put in irons.

The next Spring, by order of the Secretary of War, they were taken to Washington. From there they were removed to Fortress Monroe, "there to remain until the conduct of their nation was such as to justify their being set at liberty." They were retained here until the 4th of June, when the authorities directed them to be taken to the principal cities so that they might see the folly of contending against the white people. Everywhere they were observed by thousands, the name of the old chief being extensively known. By the middle of August they reached Fort Armstrong on Rock Island, where Black Hawk was soon after released to go to his countrymen. As he passed the site of his birthplace, now the home of the white man, he was deeply moved. His village where he was born, where he had so happily lived, and where he had hoped to die, was now another's dwelling place, and he was a wanderer.

On the next day after his release, he went at once to his tribe and his lodge. His wife was yet living, and with her he passed the remainder of his days. To his credit it may be said that Black Hawk always remained true to his wife, and served her with a devotion uncommon among the Indians, living with her upward of forty years.

Black Hawk now passed his time hunting and fishing. A deep melancholy had settled over him from which he could not be freed. At all times when he visited the whites he was received with marked attention. He was an honored guest at the old settlers' reunion in Lee County, Illinois, at some of their meetings, and received many tokens of esteem. In September, 1838, while on his way to Rock Island to receive his annuity from the Government, he contracted a severe cold which resulted in a fatal attack of bilious fever which terminated his life on October 3. His faithful wife, who was devotedly attached to him, mourned deeply during his sickness. After his death he was dressed in the uniform presented to him by the President while in Washington. He was buried in a grave six feet in depth, situated upon a beautiful eminence. "The

body was placed in the middle of the grave, in a sitting posture, upon a seat constructed for the purpose. On his left side, the cane, given him by Henry Clay, was placed upright, with his right hand resting upon it. Many of the old warrior's trophies were placed in the grave, and some Indian garments, together with his favorite weapons."

No sooner was the Black Hawk war concluded than settlers began rapidly to pour into the northern parts of Illinois, and into Wisconsin, now free from Indian depredations. Chicago, from a trading post, had grown to a commercial center, and was rapidly coming into prominence. In 1835, the formation of a State Government in Michigan was discussed, but did not take active form until two years later, when the State became a part of the Federal Union.

The main attraction to that portion of the Northwest lying west of Lake Michigan, now included in the State of Wisconsin, was its alluvial wealth. Copper ore was found about Lake Superior. For some time this region was attached to Michigan for judiciary purposes, but in 1836 was made a territory, then including Minnesota and Iowa. The latter State was detached two years later. In 1848, Wisconsin was admitted as a State, Madison being made the capital. We have now traced the various divisions of the Northwest Territory (save a little in Minnesota) from the time it was a unit comprising this vast territory, until circumstances compelled its present division.

# OTHER INDIAN TROUBLES.

Before leaving this part of the narrative, we will narrate briefly the Indian troubles in Minnesota and elsewhere by the Sioux Indians.

In August, 1862, the Sioux Indians living on the western borders of Minnesota fell upon the unsuspecting settlers, and in a few hours massacred ten or twelve hundred persons. A distressful panie was the immediate result, fully thirty thousand persons fleeing from their homes to districts supposed to be better protected. The military authorities at once took active measures to punish the savages, and a large number were killed and captured. About a year after, Little Crow, the chief, was killed by a Mr. Lampson near Scattered Lake. Of those captured, thirty were hung at Mankato, and the remainder, through fears of mob violence, were removed to Camp McClellan, on the outskirts of the City of Davenport. It was here that Big Eagle came into prominence and secured his release by the following order:



BIG EAGLE.

"Special Order, No. 430. "WAR DEPARTMENT,

- "ADJUTANT GENERAL'S OFFICE, WASHINGTON, Dec. 3, 1864.
- "Big Eagle, an Indian now in confinement at Davenport, Iowa, will, upon the receipt of this order, be immediately released from confinement and set at liberty.
- "By order of the President of the United States.
  "Official: "E. D. Townsend, Ass't Adj't Gen.
  - "CAPT. JAMES VANDERVENTER, Com'y Sub. Vols.
  - "Through Com'g Gen'l, Washington, D. C."

Another Indian who figures more prominently than Big Eagle, and who was more cowardly in his nature, with his band of Modoe Indians, is noted in the annals of the New Northwest: we refer to Captain Jack. This distinguished Indian, noted for his cowardly murder of Gen. Canby, was a chief of a Modoc tribe of Indians inhabiting the border lands between California and Oregon. This region of country comprises what is known as the "Lava, Beds," a tract of land described as utterly impenetrable, save by those savages who had made it their home.

The Modocs are known as an exceedingly fierce and treacherous race. They had, according to their own traditions, resided here for many generations, and at one time were exceedingly numerous and powerful. A famine carried off nearly half their numbers, and disease, indolence and the vices of the white man have reduced them to a poor, weak and insignificant tribe.

Soon after the settlement of California and Oregon, complaints began to be heard of massacres of emigrant trains passing through the Modoc country. In 1847, an emigrant train, comprising eighteen souls, was entirely destroyed at a place since known as "Bloody Point." These occurrences caused the United States Government to appoint a peace commission, who, after repeated attempts, in 1864, made a treaty with the Modocs, Snakes and Klamaths, in which it was agreed on their part to remove to a reservation set apart for them in the southern part of Oregon.

With the exception of Captain Jack and a band of his followers, who remained at Clear Lake, about six miles from Klamath, all the Indians complied. The Modocs who went to the reservation were under chief Schonchin. Captain Jack remained at the lake without disturbance until 1869, when he was also induced to remove to the reservation. The Modocs and the Klamaths soon became involved in a quarrel, and Captain Jack and his band returned to the Lava Beds.

Several attempts were made by the Indian Commissioners to induce them to return to the reservation, and finally becoming involved in a difficulty with the commissioner and his military escort, a fight ensued, in which the chief and his band were routed. They were greatly enraged, and on their retreat, before the day closed, killed eleven inoffensive whites.

The nation was aroused and immediate action demanded. A commission was at once appointed by the Government to see what could be done. It comprised the following persons: Gen. E. R. S. Canby, Rev. Dr. E. Thomas, a leading Methodist divine of California; Mr. A. B. Meacham, Judge Rosborough, of California, and a Mr. Dyer, of Oregon. After several interviews, in which the savages were always aggressive, often appearing with scalps in their belts, Bogus Charley came to the commission on the evening of April 10, 1873, and informed them that Capt. Jack and his band would have a "talk" to-morrow at a place near Clear Lake, about three miles distant. Here the Commissioners, accompanied by Charley, Riddle, the interpreter, and Boston Charley repaired. After the usual greeting the council proceedings commenced. On behalf of the Indians there were present: Capt. Jack, Black Jim, Schnac Nasty Jim, Ellen's Man, and Hooker Jim. They had no guns, but carried pistols. After short speeches by Mr. Meacham, Gen. Canby and Dr. Thomas, Chief Schonchin arose to speak. He had scarcely proceeded when, as if by a preconcerted arrangement, Capt. Jack drew his pistol and shot Gen. Canby dead. In less than a minute a dozen shots were fired by the savages, and the massacre completed. Mr. Meacham was shot by Schonchin, and Dr. Thomas by Boston Charley. Mr. Dyer barely escaped, being fired at twice. Riddle, the interpreter, and his squaw escaped. The troops rushed to the spot where they found Gen. Canby and Dr. Thomas dead, and Mr. Meacham badly wounded. The savages had escaped to their impenetrable fastnesses and could not be pursued.

The whole country was aroused by this brutal massacre; but it was not until the following May that the murderers were brought to justice. At that time Boston Charley gave himself up, and offered to guide the troops to Capt. Jack's stronghold. This led to the capture of his entire gang, a number of whom were murdered by Oregon volunteers while on their way to trial. The remaining Indians were held as prisoners until July when their trial occurred, which led to the conviction of Capt. Jack, Schonchin, Boston Charley, Hooker Jim, Broncho, alias One-Eyed Jim, and Slotuck, who were sentenced to be hanged. These sentences were approved by the President, save in the case of Slotuck and Broncho whose sentences were commuted to imprisonment for life. The others were executed at Fort Klamath, October 3, 1873.

These closed the Indian troubles for a time in the Northwest, and for several years the borders of civilization remained in peace. They were again involved in a conflict with the savages about the country of the



CAPTAIN JACK, THE MODOC CHIEFTAIN.

Black Hills, in which war the gallant Gen. Custer lost his life. Just now the borders of Oregon and California are again in fear of hostilities; but as the Government has learned how to deal with the Indians, they will be of short duration. The red man is fast passing away before the march of the white man, and a few more generations will read of the Indians as one of the nations of the past.

The Northwest abounds in memorable places. We have generally noticed them in the narrative, but our space forbids their description in detail, save of the most important places. Detroit, Cincinnati, Vincennes, Kaskaskia and their kindred towns have all been described. But ere we leave the narrative we will present our readers with an account of the Kinzie house, the old landmark of Chicago, and the discovery of the source of the Mississippi River, each of which may well find a place in the annals of the Northwest.

Mr. John Kinzie, of the Kinzie house, represented in the illustration, established a trading house at Fort Dearborn in 1804. The stockade had been erected the year previous, and named Fort Dearborn in honor of the Secretary of War. It had a block house at each of the two angles, on the southern side a sallyport, a covered way on the north side, that led down to the river, for the double purpose of providing means of escape, and of procuring water in the event of a siege.


Fort Dearborn stood on the south bank of the Chicago River, about half a mile from its mouth. When Major Whistler built it, his soldiers hauled all the timber, for he had no oxen, and so economically did he work that the fort cost the Government only fifty dollars. For a while the garrison could get no grain, and Whistler and his men subsisted on acorns. Now Chicago is the greatest grain center in the world.

Mr. Kinzie bought the hut of the first settler, Jean Baptiste Point au Sable, on the site of which he erected his mansion. Within an inclosure in front he planted some Lombardy poplars, seen in the engraving, and in the rear he soon had a fine garden and growing orehard.

In 1812 the Kinzie house and its surroundings became the theater of stirring events. The garrison of Fort Dearborn consisted of fifty-four men, under the charge of Capt. Nathan Heald, assisted by Lieutenant Lenai T. Helm (son-in-law to Mrs. Kinzie), and Ensign Ronan. The surgeon was Dr. Voorhees. The only residents at the post at that time were the wives of Capt. Heald and Lieutenant Helm and a few of the soldiers, Mr. Kinzie and his family, and a few Canadian voyagers with their wives and children. The soldiers and Mr. Kinzie were on the most friendly terms with the Pottawatomies and the Winnebagoes, the principal tribes around them, but they could not win them from their attachment to the British.

After the battle of Tippecanoe it was observed that some of the leading chiefs became sullen, for some of their people had perished in that conflict with American troops.


One evening in April, 1812, Mr. Kinzie sat playing his violin and his children were dancing to the music, when Mrs. Kinzie came rushing into the house pale with terror, and exclaiming, "The Indians! the Indians!" "What? Where?" eagerly inquired Mr. Kinzie. "Up at Lee's, killing and scalping," answered the frightened mother, who, when the alarm was given, was attending Mrs. Burns, a newly-made mother, living not far off.



KINZIE HOUSE.

Mr. Kinzie and his family crossed the river in boats, and took refuge in the fort, to which place Mrs. Burns and her infant, not a day old, were conveyed in safety to the shelter of the guns of Fort Dearborn, and the rest of the white inhabitants fled. The Indians were a scalping party of Winnebagoes, who hovered around the fort some days, when they disappeared, and for several weeks the inhabitants were not disturbed by alarms.

Chicago was then so deep in the wilderness, that the news of the declaration of war against Great Britain, made on the 19th of June, 1812, did not reach the commander of the garrison at Fort Dearborn till the 7th of August. Now the fast mail train will carry a man from New York to Chicago in twenty-seven hours, and such a declaration might be sent, every word, by the telegraph in less than the same number of minutes.



VILLAGE RESIDENCE.

# PRESENT CONDITION OF THE NORTHWEST.

Preceding chapters have brought us to the close of the Black Hawk war, and we now turn to the contemplation of the growth and prosperity of the Northwest under the smile of peace and the blessings of our civilization. The pioneers of this region date events back to the deep snow



A REPRESENTATIVE PIONEER.

of 1831, no one arriving here since that date taking first honors. The inciting cause of the immigration which overflowed the prairies early in the '30s was the reports of the marvelous beauty and fertility of the region distributed through the East by those who had participated in the Black Hawk campaign with Gen. Scott. Chicago and Milwaukee then had a few hundred inhabitants, and Gurdon S. Hubbard's trail from the former city to Kaskaskia led almost through a wilderness. Vegetables and clothing were largely distributed through the regions adjoining the

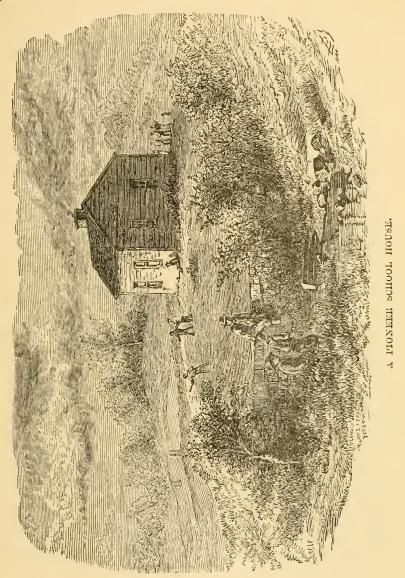
lakes by steamers from the Ohio towns. There are men now living in Illinois who came to the state when barely an acre was in cultivation, and a man now prominent in the business circles of Chicago looked over the swampy, cheerless site of that metropolis in 1818 and went southward into civilization. Emigrants from Pennsylvania in 1830 left behind



LINCOLN MONUMENT, SPRINGFIELD, ILLINOIS.

them but one small railway in the coal regions, thirty miles in length, and made their way to the Northwest mostly with ox teams, finding in Northern Illinois petty settlements scores of miles apart, although the southern portion of the state was fairly dotted with farms. The water courses of the lakes and rivers furnished transportation to the second great army of immigrants, and about 1850 railroads were pushed to that extent that the crisis of 1837 was precipitated upon us,

from the effects of which the Western country had not fully recovered at the outbreak of the war. Hostilities found the colonists of the prairies fully alive to the demands of the occasion, and the honor of recruiting



the vast armies of the Union fell largely to Gov. Yates, of Illinois, and Gov. Morton, of Indiana. To recount the share of the glories of the campaign won by our Western troops is a needless task, except to mention the fact that Illinois gave to the nation the President who saved

it, and sent out at the head of one of its regiments the general who led its armies to the final victory at Appomattox. The struggle, on the



FARM VIEW IN WINTER.

whole, had a marked effect for the better on the new Northwest, giving it an impetus which twenty years of peace would not have produced. In a large degree this prosperity was an inflated one, and with the rest of the Union we have since been compelled to atone therefor by four



SPRING SCENE.

PIONEERS' FIRST WINTER.

years of depression of values, of scarcity of employment, and loss of fortune. To a less degree, however, than the manufacturing or mining regions has the West suffered during the prolonged panic now so near its end. Agriculture, still the leading feature in our industries, has been quite prosperous through all these dark years, and the farmers have cleared away many incumbrances resting over them from the period of fictitious values. The population has steadily increased, the arts and sciences are gaining a stronger foothold, the trade area of the region is becoming daily more extended, and we have been largely exempt from the financial calamities which have nearly wrecked communities on the seaboard dependent wholly on foreign commerce or domestic manufacture.


At the present period there are no great schemes broached for the Northwest, no propositions for government subsidies or national works of improvement, but the capital of the world is attracted hither for the purchase of our products or the expansion of our capacity for serving the nation at large. A new era is dawning as to transportation, and we bid fair to deal almost exclusively with the increasing and expanding lines of steel rail running through every few miles of territory on the prairies. The lake marine will no doubt continue to be useful in the warmer season, and to serve as a regulator of freight rates; but experienced navigators forecast the decay of the system in moving to the seaboard the enormous crops of the West. Within the past five years it has become quite common to see direct shipments to Europe and the West Indies going through from the second-class towns along the Mississippi and Missouri.

As to popular education, the standard has of late risen very greatly, and our schools would be creditable to any section of the Union.

More and more as the events of the war pass into obscurity will the fate of the Northwest be linked with that of the Southwest, and the next Congressional apportionment will give the valley of the Mississippi absolute control of the legislation of the nation, and do much toward securing the removal of the Federal capitol to some more central location.

Our public men continue to wield the full share of influence pertaining to their rank in the national autonomy, and seem not to forget that for the past sixteen years they and their constituents have dictated the principles which should govern the country.

In a work like this, destined to lie on the shelves of the library for generations, and not doomed to daily destruction like a newspaper, one can not indulge in the same glowing predictions, the sanguine statements of actualities that fill the columns of ephemeral publications. Time may bring grief to the pet projects of a writer, and explode castles erected on a pedestal of facts. Yet there are unmistakable indications before us of



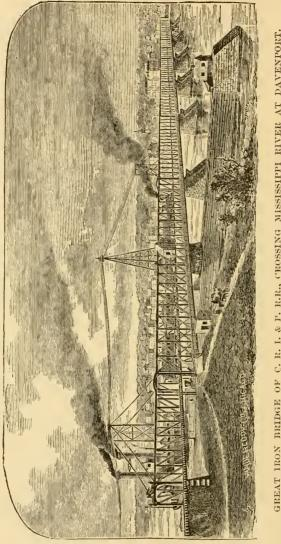
the same radical change in our great Northwest which characterizes its history for the past thirty years. Our domain has a sort of natural geographical border, save where it melts away to the southward in the cattle raising districts of the southwest.

Our prime interest will for some years doubtless be the growth of the food of the world, in which branch it has already outstripped all competitors, and our great rival in this duty will naturally be the fertile plains of Kansas, Nebraska and Colorado, to say nothing of the new empire so rapidly growing up in Texas. Over these regions there is a continued progress in agriculture and in railway building, and we must look to our laurels. Intelligent observers of events are fully aware of the strides made in the way of shipments of fresh meats to Europe, many of these ocean cargoes being actually slaughtered in the West and transported on ice to the wharves of the seaboard cities. That this new enterprise will continue there is no reason to doubt. There are in Chicago several factories for the canning of prepared meats for European consumption, and the orders for this class of goods are already immense. English capital is becoming daily more and more dissatisfied with railway loans and investments, and is gradually seeking mammoth outlays in lands and live stock. The stock yards in Chicago, Indianapolis and East St. Louis are yearly increasing their facilities, and their plant steadily grows more valuable. Importations of blooded animals from the progressive countries of Europe are destined to greatly improve the quality of our beef and mutton. Nowhere is there to be seen a more enticing display in this line than at our state and county fairs, and the interest in the matter is on the increase.

To attempt to give statistics of our grain production for 1877 would be useless, so far have we surpassed ourselves in the quantity and quality of our product. We are too liable to forget that we are giving the world its first article of necessity—its food supply. An opportunity to learn this fact so it never can be forgotten was afforded at Chicago at the outbreak of the great panic of 1873, when Canadian purchasers, fearing the prostration of business might bring about an anarchical condition of affairs, went to that city with coin in bulk and foreign drafts to secure their supplies in their own currency at first hands. It may be justly claimed by the agricultural community that their combined efforts gave the nation its first impetus toward a restoration of its crippled industries, and their labor brought the gold premium to a lower depth than the government was able to reach by its most intense efforts of legislation and compulsion. The hundreds of millions about to be disbursed for farm products have already, by the anticipation common to all commercial

nations, set the wheels in motion, and will relieve us from the perils so long shadowing our efforts to return to a healthy tone.

Manufacturing has attained in the chief cities a foothold which bids fair to render the Northwest independent of the outside world. Nearly



BREAT IRON BRIDGE OF C. R. I. & P. R.R., CROSSING MISSISSIPPI RIVER AT DAVENPORT

our whole region has a distribution of coal measures which will in time support the manufactures necessary to our comfort and prosperity. to transportation, the chief factor in the production of all articles except food, no section is so magnificently endowed, and our facilities are yearly increasing beyond those of any other region.

The period from a central point of the war to the outbreak of the panic was marked by a tremendous growth in our railway lines, but the depression of the times caused almost a total suspension of operations. Now that prosperity is returning to our stricken country we witness its anticipation by the railroad interest in a series of projects, extensions, and leases which bid fair to largely increase our transportation facilities. The process of foreclosure and sale of incumbered lines is another matter to be considered. In the case of the Illinois Central road, which formerly transferred to other lines at Cairo the vast burden of freight destined for the Gulf region, we now see the incorporation of the tracks connecting through to New Orleans, every mile co-operating in turning toward the northwestern metropolis the weight of the inter-state commerce of a thousand miles or more of fertile plantations. Three competing routes to Texas have established in Chicago their general freight and passenger agencies. Four or five lines compete for all Pacific freights to a point as as far as the interior of Nebraska. Half a dozen or more splendid bridge structures have been thrown across the Missouri and Mississippi Rivers by the railways. The Chicago and Northwestern line has become an aggregation of over two thousand miles of rail, and the Chicago, Milwaukee and St. Paul is its close rival in extent and importance. The three lines running to Cairo via Vincennes form a through route for all traffic with the states to the southward. The chief projects now under discussion are the Chicago and Atlantic, which is to unite with lines now built to Charleston, and the Chicago and Canada Southern, which line will connect with all the various branches of that Canadian enterprise. Our latest new road is the Chicago and Lake Huron, formed of three lines, and entering the city from Valparaiso on the Pittsburgh, Fort Wayne and Chicago track. The trunk lines being mainly in operation, the progress made in the way of shortening tracks, making air-line branches, and running extensions does not show to the advantage it deserves, as this process is constantly adding new facilities to the established order of things. The panic reduced the price of steel to a point where the railways could hardly afford to use iron rails, and all our northwestern lines report large relays of Bessemer track. The immense crops now being moved have given a great rise to the value of railway stocks, and their transportation must result in heavy pecuniary advantages.

Few are aware of the importance of the wholesale and jobbing trade of Chicago. One leading firm has since the panic sold \$24,000,000 of dry goods in one year, and they now expect most confidently to add seventy per cent. to the figures of their last year's business. In boots and shoes and in clothing, twenty or more great firms from the east have placed here their distributing agents or their factories; and in groceries

Chicago supplies the entire Northwest at rates presenting advantages over New York.

Chicago has stepped in between New York and the rural banks as a financial center, and scarcely a banking institution in the grain or cattle regions but keeps its reserve funds in the vaults of our commercial institutions. Accumulating here throughout the spring and summer months, they are summoned home at pleasure to move the products of the prairies. This process greatly strengthens the northwest in its financial operations, leaving home capital to supplement local operations on behalf of home interests.

It is impossible to forecast the destiny of this grand and growing section of the Union. Figures and predictions made at this date might seem ten years hence so ludicrously small as to excite only derision.



### ILLINOIS.

Length, 380 miles, mean width about 156 miles. Area, 55,410 square miles, or 35,462,400 acres. Illinois, as regards its surface, constitutes a table-land at a varying elevation ranging between 350 and 800 feet above the sea level; composed of extensive and highly fertile prairies and plains. Much of the south division of the State, especially the river-bottoms, are thickly wooded. The prairies, too, have oasis-like clumps of trees scattered here and there at intervals. The chief rivers irrigating the State are the Mississippi—dividing it from Iowa and Missouri—the Ohio (forming its south barrier), the Illinois, Wabash, Kaskaskia, and Sangamon, with their numerous affluents. The total extent of navigable streams is calculated at 4,000 miles. Small lakes are seattered over various parts of the State. Illinois is extremely prolific in minerals, chiefly eoal, iron, copper, and zinc ores, sulphur and limestone. The coal-field alone is estimated to absorb a full third of the entire coal-deposit of North America. Climate tolerably equable and healthy; the mean temperature standing at about 51° Fahrenheit As an agricultural region, Illinois takes a competitive rank with neighboring States, the cereals, fruits, and rooterops vielding plentiful returns; in fact, as a grain-growing State, Illinois may be deemed, in proportion to her size, to possess a greater area of lands suitable for its production than any other State in the Union. Stockraising is also largely carried on, while her manufacturing interests in regard of woolen fabrics, etc., are on a very extensive and yearly expanding scale. The lines of railroad in the State are among the most extensive of the Union. Inland water-carriage is facilitated by a canal connecting the Illinois River with Lake Michigan, and thence with the St. Lawrence and Atlantic. Illinois is divided into 102 counties; the ehief towns being Chicago, Springfield (capital), Alton, Quiney, Peoria, Galena, Bloomington, Rock Island, Vandalia, etc. By the new Constitution, established in 1870, the State Legislature consists of 51 Senators, elected for four years, and 153 Representatives, for two years; which numbers were to be decennially increased thereafter to the number of six per every additional half-million of inhabitants. Religious and educational institutions are largely diffused throughout, and are in a very flourishing condition. Illinois has a State Lunatic and a Deaf and Dumb Asylum at Jacksonville; a State Penitentiary at Joliet; and a Home for

Soldiers' Orphans at Normal. On November 30, 1870, the public debt of the State was returned at \$4,870,937, with a balance of \$1,808,833 unprovided for. At the same period the value of assessed and equalized property presented the following totals: assessed, \$840,031,703; equalized \$480,664,058. The name of Illinois, through nearly the whole of the eighteenth century, embraced most of the known regions north and west of Ohio. French colonists established themselves in 1673, at Cahokia and Kaskaskia, and the territory of which these settlements formed the nucleus was, in 1763, ceded to Great Britain in conjunction with Canada, and ultimately resigned to the United States in 1787. Illinois entered the Union as a State, December 3, 1818; and now sends 19 Representatives to Congress. Population, 2,539,891, in 1870.



A WESTERN DWELLING.

#### INDIANA.

The profile of Indiana forms a nearly exact parallelogram, occupying one of the most fertile portions of the great Mississippi Valley. The greater extent of the surface embraced within its limits consists of gentle undulations rising into hilly tracts toward the Ohio bottom. The chief rivers of the State are the Ohio and Wabash, with their numerous affluents. The soil is highly productive of the cereals and grasses—most particularly so in the valleys of the Ohio, Wabash, Whitewater, and White Rivers. The northeast and central portions are well timbered with virgin forests, and the west section is notably rich in coal, constituting an offshoot of the great Illinois carboniferous field. Iron, copper, marble, slate, gypsum, and various clays are also abundant. From an agricultural point of view, the staple products are maize and wheat, with the other cereals in lesser yields; and besides these, flax, hemp, sorghum, hops, etc., are extensively raised. Indiana is divided into 92 counties, and counts among her principal cities and towns, those of Indianapolis (the capital), Fort Wayne, Evansville, Terre Haute, Madison, Jeffersonville, Columbus, Vincennes, South Bend, etc. The public institutions of the State are many and various, and on a scale of magnitude and efficiency commensurate with her important political and industrial status. Upward of two thousand miles of railroads permeate the State in all directions, and greatly conduce to the development of her expanding manufacturing interests. Statistics for the fiscal year terminating October 31, 1870, exhibited a total of receipts, \$3,896,541 as against disbursements, \$3,532,406, leaving a balance, \$364,135 in favor of the State Treasury. The entire public debt, January 5, 1871, \$3,971,000. This State was first settled by Canadian voyageurs in 1702, who erected a fort at Vincennes; in 1763 it passed into the hands of the English, and was by the latter ceded to the United States in 1783. From 1788 till 1791, an Indian warefare prevailed. In 1800, all the region west and north of Ohio (then formed into a distinct territory) became merged in Indiana. In 1809, the present limits of the State were defined, Michigan and Illinois having previously been withdrawn. In 1811, Indiana was the theater of the Indian War of Tecumseh, ending with the decisive battle of Tippecanoe. In 1816 (December 11), Indiana became enrolled among the States of the American Union. In 1834, the State passed through a monetary crisis owing to its having become mixed up with railroad, caual, and other speculations on a gigantic scale, which ended, for the time being, in a general collapse of public credit, and consequent bankruptcy. Since that time, however, the greater number of the public

works which had brought about that imbroglio — especially the great Wabash and Erie Canal — have been completed, to the great benefit of the State, whose subsequent progress has year by year been marked by rapid strides in the paths of wealth, commerce, and general social and political prosperity. The constitution now in force was adopted in 1851. Population, 1,680,637.

# IOWA.

In shape, Iowa presents an almost perfect parallelogram; has a length, north to south, of about 300 miles, by a pretty even width of 208 miles, and embraces an area of 55,045 square miles, or 35,228,800 acres. The surface of the State is generally undulating, rising toward the middle into an elevated plateau which forms the "divide" of the Missouri and Mississippi basins. Rolling prairies, especially in the south section, constitute a regnant feature, and the river bottoms, belted with woodlands, present a soil of the richest alluvion. Iowa is well watered; the principal rivers being the Mississippi and Missouri, which form respectively its east and west limits, and the Cedar, Iowa, and Des Moines, affluents of the first named. Mineralogically, Iowa is important as occupying a section of the great Northwest coal field, to the extent of an area estimated at 25,000 square miles. Lead, copper, zinc, and iron, are also mined in considerable quantities. The soil is well adapted to the production of wheat, maize, and the other cereals; fruits, vegetables, and esculent roots; maize, wheat, and oats forming the chief staples. Wine, tobacco, hops, and wax, are other noticeable items of the agricultural yield. Cattle-raising, too, is a branch of rural industry largely engaged in. The climate is healthy, although liable to extremes of heat and cold. The annual gross product of the various manufactures carried on in this State approximate, in round numbers, a sum of \$20,000,000. Iowa has an immense railroad system, besides over 500 miles of watercommunication by means of its navigable rivers. The State is politically divided into 99 counties, with the following centers of population: Des Moines (capital), Iowa City (former capital), Dubuque, Davenport, Burlington, Council Bluffs, Keokuk, Muscatine, and Cedar Rapids. The State institutions of Iowa—religious, scholastic, and philanthropic—are on a par, as regards number and perfection of organization and operation, with those of her Northwest sister States, and education is especially well cared for, and largely diffused. Iowa formed a portion of the American territorial acquisitions from France, by the so-called Louisiana purchase in 1803, and was politically identified with Louisiana till 1812, when it merged into the Missouri Territory; in 1834 it came under the Michigan organization, and, in 1836, under that of Wisconsin. Finally, after being constituted an independent Territory, it became a State of the Union, December 28, 1846. Population in 1860, 674,913; in 1870, 1,191,792, and in 1875, 1,353,118.

# MICHIGAN.

United area, 56,243 square miles, or 35,995,520 acres. Extent of the Upper and smaller Peninsula — length, 316 miles; breadth, fluctuating between 36 and 120 miles. The south division is 416 miles long, by from 50 to 300 miles wide. Aggregate lake-shore line, 1,400 miles. The Upper, or North, Peninsula consists chiefly of an elevated plateau, expanding into the Porcupine mountain-system, attaining a maximum height of some 2,000 feet. Its shores along Lake Superior are eminently bold and picturesque, and its area is rich in minerals, its product of copper constituting an important source of industry. Both divisions are heavily wooded, and the South one, in addition, boasts of a deep, rich, loamy soil, throwing up excellent crops of cereals and other agricultural produce. The climate is generally mild and humid, though the Winter colds are severe. The chief staples of farm husbandry include the cereals, grasses, maple sugar, sorghum, tobacco, fruits, and dairy-stuffs. In 1870, the acres of land in farms were: improved, 5,096,939; unimproved woodland, 4,080,146; other unimproved land, 842,057. The eash value of land was \$398,240,578; of farming implements and machinery, \$13,711,979. In 1869, there were shipped from the Lake Superior ports, 874,582 tons of iron ore, and 45,762 of smelted pig, along with 14.188 tons of copper (ore and ingot). Coal is another article largely mined. Inland communication is provided for by an admirably organized railroad system, and by the St. Mary's Ship Canal, connecting Lakes Huron and Superior. Michigan is politically divided into 78 counties; its chief urban centers are Detroit, Lansing (capital), Ann Arbor, Marquette, Bay City, Niles, Ypsilanti, Grand Haven, etc. The Governor of the State is elected biennially. On November 30, 1870, the aggregate bonded debt of Michigan amounted to \$2,385,028, and the assessed valuation of land to \$266,929,278, representing an estimated cash value of \$800,000,000. Education is largely diffused and most excellently conducted and provided for. The State University at Ann Arbor, the colleges of Detroit and Kalamazoo, the Albion Female College, the State Normal School at Ypsilanti, and the State Agricultural College at Lansing, are chief among the academic institutions. Michigan (a term of Chippeway origin, and

signifying "Great Lake), was discovered and first settled by French Canadians, who, in 1670, founded Detroit, the pioneer of a series of trading-posts on the Indian frontier. During the "Conspiracy of Pontiac," following the French loss of Canada, Michigan became the scene of a sanguinary struggle between the whites and aborigines. In 1796, it became annexed to the United States, which incorporated this region with the Northwest Territory, and then with Indiana Territory, till 1803, when it became territorially independent. Michigan was the theater of warlike operations during the war of 1812 with Great Britain, and in 1819 was authorized to be represented by one delegate in Congress; in 1837 she was admitted into the Union as a State, and in 1869 ratified the 15th Amendment to the Federal Constitution. Population, 1,184,059.

# WISCONSIN.

It has a mean length of 260 miles, and a maximum breadth of 215. Land area, 53,924 square miles, or 34,511,360 acres. Wisconsin lies at a considerable altitude above sea-level, and consists for the most part of an upland plateau, the surface of which is undulating and very generally diversified. Numerous local eminences called mounds are interspersed over the State, and the Lake Michigan coast-line is in many parts characterized by lofty escarped cliffs, even as on the west side the banks of the Mississippi form a series of high and picturesque bluffs. A group of islands known as The Apostles lie off the extreme north point of the State in Lake Superior, and the great estuary of Green Bay, running far inland, gives formation to a long, narrow peninsula between its waters and those of Lake Michigan. The river-system of Wisconsin has three outlets - those of Lake Superior, Green Bay, and the Mississippi, which latter stream forms the entire southwest frontier, widening at one point into the large watery expanse called Lake Pepin. Lake Superior receives the St. Louis, Burnt Wood, and Montreal Rivers; Green Bay, the Menomonee, Peshtigo, Oconto, and Fox; while into the Mississippi empty the St. Croix, Chippewa, Black, Wisconsin, and Rock Rivers. The chief interior lakes are those of Winnebago, Horicon, and Court Oreilles, and smaller sheets of water stud a great part of the surface. The climate is healthful, with cold Winters and brief but very warm Summers. Mean annual rainfall 31 inches. The geological system represented by the State, embraces those rocks included between the primary and the Devonian series, the former containing extensive deposits of copper and iron ore. Besides these minerals, lead and zinc are found in great quantities, together with kaolin, plumbago, gypsum,

and various clays. Mining, consequently, forms a prominent industry, and one of yearly increasing dimensions. The soil of Wisconsin is of varying quality, but fertile on the whole, and in the north parts of the State heavily timbered. The agricultural yield comprises the cereals, together with flax, hemp, tobacco, pulse, sorgum, and all kinds of vegetables, and of the hardier fruits. In 1870, the State had a total number of 102,904 farms, occupying 11,715,321 acres, of which 5,899,343 consisted of improved land, and 3,437,442 were timbered. Cash value of farms, \$300,414,064; of farm implements and machinery, \$14,239,364. Total estimated value of all farm products, including betterments and additions to stock, \$78,027,032; of orchard and dairy stuffs, \$1,045,933; of lumber, \$1,327,618; of home manufactures, \$338,423; of all live-stock, \$45,310,882. Number of manufacturing establishments, 7,136, employing 39,055 hands, and turning out productions valued at \$85,624,966. The political divisions of the State form 61 counties, and the chief places of wealth, trade, and population, are Madison (the capital), Milwaukee, Fond du Lac, Oshkosh, Prairie du Chien, Janesville, Portage City, Racine, Kenosha, and La Crosse. In 1870, the total assessed valuation reached \$333,209,838, as against a true valuation of both real and personal estate aggregating \$602,207,329. Treasury receipts during 1870, \$886,-696; disbursements, \$906,329. Value of church property, \$4,149,983. Education is amply provided for. Independently of the State University at Madison, and those of Galesville and of Lawrence at Appleton, and the colleges of Beloit, Racine, and Milton, there are Normal Schools at Platteville and Whitewater. The State is divided into 4,802 common school districts, maintained at a cost, in 1870, of \$2,094,160. The charitable institutions of Wisconsin include a Deaf and Dumb Asylum, an Institute for the Education of the Blind, and a Soldiers' Orphans' School. In January, 1870, the railroad system ramified throughout the State totalized 2,779 miles of track, including several lines far advanced toward completion. Immigration is successfully encouraged by the State authorities, the larger number of yearly new-comers being of Scandinavian and German origin. The territory now occupied within the limits of the State of Wisconsin was explored by French missionaries and traders in 1639, and it remained under French jurisdiction until 1703, when it became annexed to the British North American possessions. In 1796, it reverted to the United States, the government of which latter admitted it within the limits of the Northwest Territory, and in 1809, attached it to that of Illinois, and to Michigan in 1818. Wisconsin became independently territorially organized in 1836, and became a State of the Union, March 3, 1847. Population in 1870, 1,064,985, of which 2,113 were of the colored race, and 11,521 Indians, 1,206 of the latter being out of tribal relations.

# MINNESOTA.


Its length, north to south, embraces an extent of 380 miles; its breadth one of 250 miles at a maximum. Area, 84,000 square miles, or 54,760,000 acres. The surface of Minnesota, generally speaking, consists of a succession of gently undulating plains and prairies, drained by an admirable water-system, and with here and there heavily-timbered bottoms and belts of virgin forest. The soil, corresponding with such a superfices, is exceptionally rich, consisting for the most part of a dark, calcareous sandy drift intermixed with loam. A distinguishing physical feature of this State is its riverine ramifications, expanding in nearly every part of it into almost innumerable lakes—the whole presenting an aggregate of water-power having hardly a rival in the Union. Besides the Mississippi — which here has its rise, and drains a basin of 800 miles of country — the principal streams are the Minnesota (334 miles long), the Red River of the North, the St. Croix, St. Louis, and many others of lesser importance; the chief lakes are those called Red, Cass, Leech, Mille Lacs, Vermillion, and Winibigosh. Quite a concatenation of sheets of water fringe the frontier line where Minnesota joins British America, culminating in the Lake of the Woods. It has been estimated, that of an area of 1,200,000 acres of surface between the St. Croix and Mississippi Rivers, not less than 73,000 acres are of lacustrine formation. In point of minerals, the resources of Minnesota have as yet been very imperfectly developed; iron, copper, coal, lead - all these are known to exist in considerable deposits; together with salt, limestone, and potter's clay. The agricultural outlook of the State is in a high degree satisfactory; wheat constitutes the leading cereal in cultivation, with Indian corn and oats in next order. Fruits and vegetables are grown in great plenty and of excellent quality. The lumber resources of Minnesota are important; the pine forests in the north region alone occupying an area of some 21,000 square miles, which in 1870 produced a return of scaled logs amounting to 313,116,416 feet. The natural industrial advantages possessed by Minnesota are largely improved upon by a railroad system. The political divisions of this State number 78 counties; of which the chief cities and towns are: St. Paul (the capital), Stillwater, Red Wing, St. Anthony, Fort Snelling, Minneapolis, and Mankato. Minnesota has already assumed an attitude of high importance as a manufacturing State; this is mainly due to the wonderful command of water-power she possesses, as before spoken of. Besides her timber-trade, the milling of flour, the distillation of whisky, and the tanning of leather, are prominent interests, which, in 1869, gave returns to the amount of \$14,831,043.

Education is notably provided for on a broad and catholic scale, the entire amount expended scholastically during the year 1870 being \$857,-816; while on November 30 of the preceding year the permanent school fund stood at \$2,476,222. Besides a University and Agricultural College, Normal and Reform Schools flourish, and with these may be mentioned such various philanthropic and religious institutions as befit the needs of an intelligent and prosperous community. The finances of the State for the fiscal year terminating December 1, 1870, exhibited a balance on the right side to the amount of \$136,164, being a gain of \$44,000 over the previous year's figures. The earliest exploration of Minnesota by the whites was made in 1680 by a French Franciscan, Father Hennepin, who gave the name of St. Antony to the Great Falls on the Upper Missisippi. In 1763, the Treaty of Versailles ceded this region to England. Twenty years later, Minnesota formed part of the Northwest Territory transferred to the United States, and became herself territorialized independently in 1849. Indian cessions in 1851 enlarged her boundaries, and, May 11, 1857, Minnesota became a unit of the great American federation of States. Population, 439,706.

### NEBRASKA.

Maximum length, 412 miles; extreme breadth, 208 miles. Area, 75,905 square miles, or 48,636,800 acres. The surface of this State is almost entirely undulating prairie, and forms part of the west slope of the great central basin of the North American Continent. In its west division, near the base of the Rocky Mountains, is a sandy belt of country, irregularly defined. In this part, too, are the "dunes," resembling a wavy sea of sandy billows, as well as the Mauvaises Terres, a tract of singular formation, produced by eccentric disintegrations and denudations of the land. The chief rivers are the Missouri, constituting its entire east line of demarcation; the Nebraska or Platte, the Niobrara, the Republican Fork of the Kansas, the Elkhorn, and the Loup Fork of the Platte. The soil is very various, but consisting chiefly of rich, bottomy loam, admirably adapted to the raising of heavy crops of cereals. All the vegetables and fruits of the temperate zone are produced in great size and plenty. For grazing purposes Nebraska is a State exceptionally well fitted, a region of not less than 23,000,000 acres being adaptable to this branch of husbandry. It is believed that the, as yet, comparatively infertile tracts of land found in various parts of the State are susceptible of productivity by means of a properly conducted system of irrigation. Few minerals of moment have so far been found within the limits of

Nebraska, if we may except important saline deposits at the head of Salt Creek in its southeast section. The State is divided into 57 counties, independent of the Pawnee and Winnebago Indians, and of unorganized territory in the northwest part. The principal towns are Omaha, Lincoln (State capital), Nebraska City, Columbus, Grand Island, etc. In 1870, the total assessed value of property amounted to \$53,000,000, being an increase of \$11,000,000 over the previous year's returns. The total amount received from the school-fund during the year 1869-70 was \$77,999. Education is making great onward strides, the State University and an Agricultural College being far advanced toward completion. In the matter of railroad communication, Nebraska bids fair to soon place herself on a par with her neighbors to the east. Besides being intersected by the Union Pacific line, with its off-shoot, the Fremont and Blair, other tracks are in course of rapid construction. Organized by Congressional Act into a Territory, May 30, 1854, Nebraska entered the Union as a full State, March 1, 1867. Population, 122,993.



HUNTING PRAIRIE WOLVES IN AN EARLY DAY.

# EARLY HISTORY OF ILLINOIS.

The name of this beautiful Prairie State is derived from *Illim*, a Delaware word signifying Superior Men. It has a French termination, and is a symbol of how the two races—the French and the Indians—were intermixed during the early history of the country.

The appellation was no doubt well applied to the primitive inhabitants of the soil whose prowess in savage warfare long withstood the combined attacks of the fierce Iroquois on the one side, and the no less savage and relentless Sacs and Foxes on the other. The Illinois were once a powerful confederacy, occupying the most beautiful and fertile region in the great Valley of the Mississippi, which their enemies coveted and struggled long and hard to wrest from them. By the fortunes of war they were diminished in numbers, and finally destroyed. "Starved Rock," on the Illinois River, according to tradition, commemorates their last tragedy, where, it is said, the entire tribe starved rather than surrender.

# EARLY DISCOVERIES.

The first European discoveries in Illinois date back over two hundred years. They are a part of that movement which, from the beginning to the middle of the seventeenth century, brought the French Canadian missionaries and fur traders into the Valley of the Mississippi, and which, at a later period, established the civil and ecclesiastical authority of France from the Gulf of St. Lawrence to the Gulf of Mexico, and from the foot-hills of the Alleghanies to the Rocky Mountains.

The great river of the West had been discovered by DeSoto, the Spanish conqueror of Florida, three quarters of a century before the French founded Quebec in 1608, but the Spanish left the country a wilderness, without further exploration or settlement within its borders, in which condition it remained until the Mississippi was discovered by the agents of the French Canadian government, Joliet and Marquette, in 1673. These renowned explorers were not the first white visitors to Illinois. In 1671—two years in advance of them—came Nicholas Perrot to Chicago. He had been sent by Talon as an agent of the Canadian government to



call a great peace convention of Western Indians at Green Bay, preparatory to the movement for the discovery of the Mississippi. It was deemed a good stroke of policy to secure, as far as possible, the friendship and co-operation of the Indians, far and near, before venturing upon an enterprise which their hostility might render disastrous, and which their friendship and assistance would do so much to make successful; and to this end Perrot was sent to call together in council the tribes throughout the Northwest, and to promise them the commerce and protection of the French government. He accordingly arrived at Green Bay in 1671, and procuring an escort of Pottawattamies, proceeded in a bark canoe upon a visit to the Miamis, at Chicago. Perrot was therefore the first European to set foot upon the soil of Illinois.

Still there were others before Marquette. In 1672, the Jesuit missionaries, Fathers Claude Allouez and Claude Dablon, bore the standard of the Cross from their mission at Green Bay through western Wisconsin and northern Illinois, visiting the Foxes on Fox River, and the Masquotines and Kickapoos at the mouth of the Milwaukee. These missionaries penetrated on the route afterwards followed by Marquette as far as the Kickapoo village at the head of Lake Winnebago, where Marquette, in his journey, secured guides across the portage to the Wisconsin.

The oft-repeated story of Marquette and Joliet is well known. They were the agents employed by the Canadian government to discover the Mississippi. Marquette was a native of France, born in 1637, a Jesuit priest by education, and a man of simple faith and of great zeal and devotion in extending the Roman Catholic religion among the Indians. Arriving in Canada in 1666, he was sent as a missionary to the far Northwest, and, in 1668, founded a mission at Sault Ste. Marie. The following year he moved to La Pointe, in Lake Superior, where he instructed a branch of the Hurons till 1670, when he removed south, and founded the mission at St. Ignace, on the Straits of Mackinaw. Here he remained, devoting a portion of his time to the study of the Illinois language under a native teacher who had accompanied him to the mission from La Pointe, till he was joined by Joliet in the Spring of 1673. the way of Green Bay and the Fox and Wisconsin Rivers, they entered the Mississippi, which they explored to the mouth of the Arkansas, and returned by the way of the Illinois and Chicago Rivers to Lake Michigan.

On his way up the Illinois, Marquette visited the great village of the Kaskaskias, near what is now Utica, in the county of LaSalle. The following year he returned and established among them the mission of the Immaculate Virgin Mary, which was the first Jesuit mission founded in Illinois and in the Mississippi Valley. The intervening winter he had spent in a hut which his companions erected on the Chicago River, a few leagues from its mouth. The founding of this mission was the last

aet of Marquette's life. He died in Michigan, on his way back to Green Bay, May 18, 1675.

## FIRST FRENCH OCCUPATION.

The first French occupation of the territory now embraced in Illinois was effected by LaSalle in 1680, seven years after the time of Marquette and Joliet. LaSalle, having constructed a vessel, the "Griffin," above the falls of Niagara, which he sailed to Green Bay, and having passed thence in canoes to the mouth of the St. Joseph River, by which and the Kankakee he reached the Illinois, in January, 1680, erected Fort Creveceur, at the lower end of Peoria Lake, where the city of Peoria is now situated. The place where this ancient fort stood may still be seen just below the outlet of Peoria Lake. It was destined, however, to a temporary existence. From this point, LaSalle determined to descend the Mississippi to its mouth, but did not accomplish this purpose till two years later-in 1682. Returning to Fort Frontenae for the purpose of getting materials with which to rig his vessel, he left the fort in charge of Touti, his lieutenant, who during his absence was driven off by the Iroquois Indians. These savages had made a raid upon the settlement of the Illinois, and had left nothing in their track but ruin and desolation. Mr. Davidson, in his History of Illinois, gives the following graphic account of the picture that met the eyes of LaSalle and his companions on their return:

"At the great town of the Illinois they were appalled at the scene which opened to their view. No hunter appeared to break its death-like silence with a salutatory whoop of welcome. The plain on which the town had stood was now strewn with charred fragments of lodges, which had so recently swarmed with savage life and hilarity. To render more hideous the picture of desolation, large numbers of skulls had been placed on the upper extremities of lodge-poles which had escaped the devouring flames. In the midst of these horrors was the rude fort of the spoilers, rendered frightful by the same ghastly relies. A near approach showed that the graves had been robbed of their bodies, and swarms of buzzards were discovered glutting their loathsome stomachs on the reeking corruption. To complete the work of destruction, the growing eorn of the village had been cut down and burned, while the pits containing the products of previous years, had been rifled and their contents scattered with wanton waste. It was evident the suspected blow of the Iroquois had fallen with relentless fury."

Tonti had escaped LaSalle knew not whither. Passing down the lake in search of him and his men, LaSalle discovered that the fort had been destroyed, but the vessel which he had partly constructed was still

on the stocks, and but slightly injured. After further fruitless search, failing to find Tonti, he fastened to a tree a painting representing himself and party sitting in a canoe and bearing a pipe of peace, and to the painting attached a letter addressed to Tonti.

Tonti had escaped, and, after untold privations, taken shelter among the Pottawattamies near Green Bay. These were friendly to the French. One of their old chiefs used to say, "There were but three great captains in the world, himself, Tonti and LaSalle."

### GENIUS OF LASALLE.

We must now return to LaSalle, whose exploits stand out in such bold relief. He was born in Rouen, France, in 1643. His father was wealthy, but he renounced his patrimony on entering a college of the Jesuits, from which he separated and came to Canada a poor man in 1666. The priests of St. Sulpice, among whom he had a brother, were then the proprietors of Montreal, the nucleus of which was a seminary or convent founded by that order. The Superior granted to LaSalle a large tract of land at LaChine, where he established himself in the fur trade. He was a man of daring genius, and outstripped all his competitors in exploits of travel and commerce with the Indians. In 1669, he visited the headquarters of the great Iroquois Confederacy, at Onondaga, in the heart of New York, and, obtaining guides, explored the Ohio River to the falls at Louisville.

In order to understand the genius of LaSalle, it must be remembered that for many years prior to his time the missionaries and traders were obliged to make their way to the Northwest by the Ottawa River (of Canada) on account of the fierce hostility of the Iroquois along the lower lakes and Niagara River, which entirely closed this latter route to the Upper Lakes. They carried on their commerce chiefly by canoes, paddling them through the Ottawa to Lake Nipissing, carrying them across the portage to French River, and descending that to Lake Huron. This being the route by which they reached the Northwest, accounts for the fact that all the earliest Jesuit missions were established in the neighborhood of the Upper Lakes. LaSalle conceived the grand idea of opening the route by Niagara River and the Lower Lakes to Canadian commerce by sail vessels, connecting it with the navigation of the Mississippi, and thus opening a magnificent water communication from the Gulf of St. Lawrence to the Gulf of Mexico. This truly grand and comprehensive purpose seems to have animated him in all his wonderful achievements and the matchless difficulties and hardships he surmounted. As the first step in the accomplishment of this object he established himself on Lake Ontario, and built and garrisoned Fort Frontenac, the site of the present

city of Kingston, Canada. Here he obtained a grant of land from the French crown and a body of troops by which he beat back the invading Iroquois and cleared the passage to Niagara Falls. Having by this masterly stroke made it safe to attempt a hitherto untried expedition, his next step, as we have seen, was to advance to the Falls with all his outfit for building a ship with which to sail the lakes. He was successful in this undertaking, though his ultimate purpose was defeated by a strange combination of untoward circumstances. The Jesuits evidently hated LaSalle and plotted against him, because he had abandoned them and co-operated with a rival order. The fur traders were also jealous of his superior success in opening new channels of commerce. At LaChine he had taken the trade of Lake Ontario, which but for his presence there would have gone to Quebec. While they were plodding with their bark canoes through the Ottawa he was constructing sailing vessels to command the trade of the lakes and the Mississippi. These great plans excited the jealousy and envy of the small traders, introduced treason and revolt into the ranks of his own companions, and finally led to the foul assassination by which his great achievements were prematurely ended.

In 1682, LaSalle, having completed his vessel at Peoria, descended the Mississippi to its confluence with the Gulf of Mexico. Erecting a standard on which he inscribed the arms of France, he took formal possession of the whole valley of the mighty river, in the name of Louis XIV., then reigning, in honor of whom he named the country LOUISIANA.

LaSalle then went to France, was appointed Governor, and returned with a fleet and immigrants, for the purpose of planting a colony in Illinois. They arrived in due time in the Gulf of Mexico, but failing to find the mouth of the Mississippi, up which LaSalle intended to sail, his supply ship, with the immigrants, was driven ashore and wrecked on Matagorda Bay. With the fragments of the vessel he constructed a stockade and rude huts on the shore for the protection of the immigrants, ealling the post Fort St. Louis. He then made a trip into New Mexico, in search of silver mines, but, meeting with disappointment, returned to find his little colony reduced to forty souls. He then resolved to travel on foot to Illinois, and, starting with his companions, had reached the valley of the Colorado, near the mouth of Trinity river, when he was shot by one of his men. This occurred on the 19th of March, 1687.


Dr. J. W. Foster remarks of him: "Thus fell, not far from the banks of the Trinity, Robert Cavalier de la Salle, one of the grandest characters that ever figured in American history—a man capable of originating the vastest schemes, and endowed with a will and a judgment capable of carrying them to successful results. 'Had ample facilities been placed by the King of France at his disposal, the result of the colonization of this continent might have been far different from what we now behold."

#### EARLY SETTLEMENTS.

A temporary settlement was made at Fort St. Louis, or the old Kaskaskia village, on the Illinois River, in what is now LaSalle County, in 1682. In 1690, this was removed, with the mission connected with it, to Kaskaskia, on the river of that name, emptying into the lower Mississippi in St. Clair County. Cahokia was settled about the same time, or at least, both of these settlements began in the year 1690, though it is now pretty well settled that Cahokia is the older place, and ranks as the oldest permanent settlement in Illinois, as well as in the Mississippi Valley. The reason for the removal of the old Kaskaskia settlement and mission, was probably because the dangerous and difficult route by Lake Michigan and the Chicago portage had been almost abandoned, and travelers and traders passed down and up the Mississippi by the Fox and Wisconsin River route. They removed to the vicinity of the Mississippi in order to be in the line of travel from Canada to Louisiana, that is, the lower part of it, for it was all Louisiana then south of the lakes.

During the period of French rule in Louisiana, the population probably never exceeded ten thousand, including whites and blacks. Within that portion of it now included in Indiana, trading posts were established at the principal Miami villages which stood on the head waters of the Maumee, the Wea villages situated at Ouiatenon, on the Wabash, and the Piankeshaw villages at Post Vincennes; all of which were probably visited by French traders and missionaries before the close of the seventeenth century.

In the vast territory claimed by the French, many settlements of considerable importance had sprung up. Biloxi, on Mobile Bay, had been founded by D'Iberville, in 1699; Antoine de Lamotte Cadillac had founded Detroit in 1701; and New Orleans had been founded by Bienville, under the auspices of the Mississippi Company, in 1718. In Illinois also, considerable settlements had been made, so that in 1730 they embraced one hundred and forty French families, about six hundred "converted Indians," and many traders and voyageurs. In that portion of the country, on the east side of the Mississippi, there were five distinct settlements, with their respective villages, viz.: Cahokia, near the mouth of Cahokia Creek and about five miles below the present city of St. Louis; St. Philip, about forty-five miles below Cahokia, and four miles above Fort Chartres; Fort Chartres, twelve miles above Kaskaskia; Kaskaskia, situated on the Kaskaskia River, five miles above its confluence with the Mississippi; and Prairie du Rocher, near Fort Chartres. To these must be added St. Genevieve and St. Louis, on the west side of the Mississippi. These, with the exception of St. Louis, are among



the oldest French towns in the Mississippi Valley. Kaskaskia, in its best days, was a town of some two or three thousand inhabitants. After it passed from the erown of France its population for many years did not exceed fifteen hundred. Under British rule, in 1773, the population had decreased to four hundred and fifty. As early as 1721, the Jesuits had established a college and a monastery in Kaskaskia.

Fort Chartres was first built under the direction of the Mississippi Company, in 1718, by M. de Boisbraint, a military officer, under command of Bienville. It stood on the east bank of the Mississippi, about eighteen miles below Kaskaskia, and was for some time the headquarters of the military commandants of the district of Illinois.

In the Centennial Oration of Dr. Fowler, delivered at Philadelphia, by appointment of Gov. Beveridge, we find some interesting facts with regard to the State of Illinois, which we appropriate in this history:

In 1682 Illinois became a possession of the French crown, a dependency of Canada, and a part of Louisiana. In 1765 the English flag was run up on old Fort Chartres, and Illinois was counted among the treasures of Great Britain.

In 1779 it was taken from the English by Col. George Rogers Clark. This man was resolute in nature, wise in council, prudent in policy, bold in action, and heroic in danger. Few men who have figured in the history of America are more deserving than this colonel. Nothing short of first-class ability could have rescued Vincens and all Illinois from the English. And it is not possible to over-estimate the influence of this achievement upon the republic. In 1779 Illinois became a part of Virginia. It was soon known as Illinois County. In 1784 Virginia ceded all this territory to the general government, to be cut into States, to be republican in form, with "the same right of sovereignty, freedom, and independence as the other States."

In 1787 it was the object of the wisest and ablest legislation found in any merely human records. No man can study the secret history of

# THE "COMPACT OF 1787,"

and not feel that Providence was guiding with sleepless eye these unborn States. The ordinance that on July 13, 1787, finally became the incorporating act, has a most marvelous history. Jefferson had vainly tried to secure a system of government for the northwestern territory. He was an emancipationist of that day, and favored the exclusion of slavery from the territory Virginia had ceded to the general government; but the South voted him down as often as it came up. In 1787, as late as July 10, an organizing act without the anti-slavery clause was pending. This concession to the South was expected to carry it. Congress was in

session in New York City. On July 5, Rev. Dr. Manasseh Cutler, of Massachusetts, came into New York to lobby on the northwestern territory. Everything seemed to fall into his hands. Events were ripe.

The state of the public credit, the growing of Southern prejudice, the basis of his mission, his personal character, all combined to complete one of those sudden and marvelous revolutions of public sentiment that once in five or ten centuries are seen to sweep over a country like the breath of the Almighty. Cutler was a graduate of Yale—received his A.M. from Harvard, and his D.D. from Yale. He had studied and taken degrees in the three learned professions, medicine, law, and divinity. He had thus America's best indorsement. He had published a scientific examination of the plants of New England. His name stood second only to that of Franklin as a scientist in America. He was a courtly gentleman of the old style, a man of commanding presence, and of inviting face. The Southern members said they had never seen such a gentleman in the North. He came representing a company that desired to purchase a tract of land now included in Ohio, for the purpose of planting a colony. It was a speculation. Government money was worth eighteen cents on the dollar. This Massachusetts company had collected enough to purchase 1,500,000 acres of land. Other speculators in New York made Dr. Cutler their agent (lobbyist). On the 12th he represented a demand for 5.500,000 acres. This would reduce the national debt. Jefferson and Virginia were regarded as authority concerning the land Virginia had just ceded. Jefferson's policy wanted to provide for the public credit, and this was a good opportunity to do something.

Massachusetts then owned the territory of Maine, which she was crowding on the market. She was opposed to opening the northwestern region. This fired the zeal of Virginia. The South caught the inspiration, and all exalted Dr. Cutler. The English minister invited him to dine with some of the Southern gentlemen. He was the center of interest.

The entire South rallied round him. Massachusetts could not vote against him, because many of the constituents of her members were interested personally in the western speculation. Thus Cutler, making friends with the South, and, doubtless, using all the arts of the lobby, was enabled to command the situation. True to deeper convictions, he dictated one of the most compact and finished documents of wise statesmanship that has ever adorned any human law book. He borrowed from Jefferson the term "Articles of Compact," which, preceding the federal constitution, rose into the most sacred character. He then followed very closely the constitution of Massachusetts, adopted three years before. Its most marked points were:

- 1. The exclusion of slavery from the territory forever.
- 2. Provision for public schools, giving one township for a seminary,

and every section numbered 16 in each township; that is, one-thirty-sixth of all the land, for public schools.

3. A provision prohibiting the adoption of any constitution or the enactment of any law that should nullify pre-existing contracts.

Be it forever remembered that this compact declared that "Religion, morality, and knowledge being necessary to good government and the happiness of mankind, schools and the means of education shall always be encouraged."

Dr. Cutler planted himself on this platform and would not yield. Giving his unqualified declaration that it was that or nothing—that unless they could make the land desirable they did not want it—he took his horse and buggy, and started for the constitutional convention in Philadelphia. On July 13, 1787, the bill was put upon its passage, and was unanimously adopted, every Southern member voting for it, and only one man, Mr. Yates, of New York, voting against it. But as the States voted as States, Yates lost his vote, and the compact was put beyond repeal.

Thus the great States of Ohio, Indiana, Illinois, Michigan and Wisconsin—a vast empire, the heart of the great valley—were consecrated to freedom, intelligence, and honesty. Thus the great heart of the nation was prepared for a year and a day and an hour. In the light of these eightynine years I affirm that this act was the salvation of the republic and the destruction of slavery. Soon the South saw their great blunder, and tried to repeal the compact. In 1803 Congress referred it to a committee of which John Randolph was chairman. He reported that this ordinance was a compact, and opposed repeal. Thus it stood a rock, in the way of the on-rushing sea of slavery.

With all this timely aid it was, after all, a most desperate and protracted struggle to keep the soil of Illinois sacred to freedom. It was the natural battle-field for the irrepressible conflict. In the southern end of the State slavery preceded the compact. It existed among the old French settlers, and was hard to eradicate. The southern part of the State was settled from the slave States, and this population brought their laws, customs, and institutions with them. A stream of population from the North poured into the northern part of the State. These sections misunderstood and hated each other perfectly. The Southerners regarded the Yankees as a skinning, tricky, penurious race of peddlers, filling the country with tinware, brass clocks, and wooden nutmegs. The Northerner thought of the Southerner as a lean, lank, lazy creature, burrowing in a hut, and rioting in whisky, dirt and ignorance. These causes aided in making the struggle long and bitter. So strong was the sympathy with slavery that, in spite of the ordinance of 1787, and in spite of the deed of cession, it was determined to allow the old French settlers to retain their slaves. Planters from the slave States might bring their slaves, if they would give them a chance to choose freedom or years of service and bondage for their children till they should become thirty years of age. If they chose freedom they must leave the State in sixty days or be sold as fugitives. Servants were whipped for offenses for which white men are fined. Each lash paid forty cents of the fine. A negro ten miles from home without a pass was whipped. These famous laws were imported from the slave States just as they imported laws for the inspection of flax and wool when there was neither in the State.

These Black Laws are now wiped out. A vigorous effort was made to protect slavery in the State Constitution of 1817. It barely failed. It was renewed in 1825, when a convention was asked to make a new constitution. After a hard fight the convention was defeated. But slaves did not disappear from the census of the State until 1850. There were mobs and murders in the interest of slavery. Lovejoy was added to the list of martyrs—a sort of first-fruits of that long life of immortal heroes who saw freedom as the one supreme desire of their souls, and were so enamored of her that they preferred to die rather than survive her.

The population of 12,282 that occupied the territory in A.D. 1800, increased to 45,000 in A.D. 1818, when the State Constitution was adopted, and Illinois took her place in the Union, with a star on the flag and two votes in the Senate.

Shadrach Bond was the first Governor, and in his first message he recommended the construction of the Illinois and Michigan Canal.

The simple economy in those days is seen in the fact that the entire bill for stationery for the first Legislature was only \$13.50. Yet this simple body actually enacted a very superior code.

There was no money in the territory before the war of 1812. Deer skins and coon skins were the circulating medium. In 1821, the Legislature ordained a State Bank on the credit of the State. It issued notes in the likeness of bank bills. These notes were made a legal tender for every thing, and the bank was ordered to loan to the people \$100 on personal security, and more on mortgages. They actually passed a resolution requesting the Secretary of the Treasury of the United States to receive these notes for land. The old French Lieutenant Governor, Col. Menard, put the resolution as follows: "Gentlemen of the Senate: It is moved and seconded dat de notes of dis bank be made land-office money. All in favor of dat motion say aye; all against it say no. It is decided in de affirmative. Now, gentlemen, I bet you one hundred dollar he never be land-office money!" Hard sense, like hard money, is always above par.

This old Frenchman presents a fine figure up against the dark background of most of his nation. They made no progress. They clung to their earliest and simplest implements. They never wore hats or caps

They pulled their blankets over their heads in the winter like the Indians, with whom they freely intermingled.

Demagogism had an early development. One John Grammar (only in name), elected to the Territorial and State Legislatures of 1816 and 1836, invented the policy of opposing every new thing, saying, "If it succeeds, no one will ask who voted against it. If it proves a failure, he could quote its record." In sharp contrast with Grammar was the character of D. P. Cook, after whom the county containing Chicago was named. Such was his transparent integrity and remarkable ability that his will was almost the law of the State. In Congress, a young man, and from a poor State, he was made Chairman of the Ways and Means Committee. He was pre-eminent for standing by his committee, regardless of consequences. It was his integrity that elected John Quincy Adams to the Presidency. There were four candidates in 1824, Jackson, Clay, Crawford, and John Quiney Adams. There being no choice by the people, the election was thrown into the House. It was so balanced that it turned on his vote, and that he cast for Adams, electing him; then went home to face the wrath of the Jackson party in Illinois. It cost him all but character and greatness. It is a suggestive comment on the times, that there was no legal interest till 1830. It often reached 150 per cent., usually 50 per cent. Then it was reduced to 12, and now to 10 per cent.

## PHYSICAL FEATURES OF THE PRAIRIE STATE.

In area the State has 55,410 square miles of territory. It is about 150 miles wide and 400 miles long, stretching in latitude from Maine to North Carolina. It embraces wide variety of climate. It is tempered on the north by the great inland, saltless, tideless sea, which keeps the thermometer from either extreme. Being a table land, from 600 to 1,600 feet above the level of the sea, one is prepared to find on the health maps, prepared by the general government, an almost clean and perfect record. In freedom from fever and malarial diseases and consumptions, the three deadly enemies of the American Saxon, Illinois, as a State, stands without a superior. She furnishes one of the essential conditions of a great people—sound bodies. I suspect that this fact lies back of that old Delaware word, Illini, superior men.

The great battles of history that have been determinative of dynasties and destinies have been strategical battles, chiefly the question of position. Thermopylæ has been the war-cry of freemen for twenty-four centuries. It only tells how much there may be in position. All this advantage belongs to Illinois. It is in the heart of the greatest valley in the world, the vast region between the mountains—a valley that could

feed mankind for one thousand years. It is well on toward the center of the continent. It is in the great temperate belt, in which have been found nearly all the aggressive civilizations of history. It has sixty-five miles of frontage on the head of the lake. With the Mississippi forming the western and southern boundary, with the Ohio running along the southeastern line, with the Illinois River and Canal dividing the State diagonally from the lake to the Lower Mississippi, and with the Rock and Wabash Rivers furnishing altogether 2,000 miles of water-front, connecting with, and running through, in all about 12,000 miles of navigable water.

But this is not all. These waters are made most available by the fact that the lake and the State lie on the ridge running into the great valley from the east. Within cannon-shot of the lake the water runs away from the lake to the Gulf. The lake now empties at both ends, one into the Atlantic and one into the Gulf of Mexico. The lake thus seems to hang over the land. This makes the dockage most serviceable; there are no steep banks to damage it. Both lake and river are made for use.

The climate varies from Portland to Richmond; it favors every product of the continent, including the tropics, with less than half a dozen exceptions. It produces every great nutriment of the world except bananas and rice. It is hardly too much to say that it is the most productive spot known to civilization. With the soil full of bread and the earth full of minerals; with an upper surface of food and an under layer of fuel; with perfect natural drainage, and abundant springs and streams and navigable rivers; half way between the forests of the North and the fruits of the South; within a day's ride of the great deposits of iron, coal, copper, lead, and zinc; containing and controlling the great grain, cattle, pork, and lumber markets of the world, it is not strange that Illinois has the advantage of position.

This advantage has been supplemented by the character of the population. In the early days when Illinois was first admitted to the Union, her population were chiefly from Kentucky and Virginia. But, in the conflict of ideas concerning slavery, a strong tide of emigration came in from the East, and soon changed this composition. In 1870 her nonnative population were from colder soils. New York furnished 133,290; Ohio gave 162,623; Pennsylvania sent on 98,352; the entire South gave us only 206,734. In all her cities, and in all her German and Scandinavian and other foreign colonies, Illinois has only about one-fifth of her people of foreign birth.

### PROGRESS OF DEVELOPMENT.

One of the greatest elements in the early development of Illinois is the Illinois and Michigan Canal, connecting the Illinois and Mississippi Rivers with the lakes. It was of the utmost importance to the State. It was recommended by Gov. Bond, the first governor, in his first message. In 1821, the Legislature appropriated \$10,000 for surveying the route. Two bright young engineers surveyed it, and estimated the cost at \$600,000 or \$700,000. It finally cost \$8,000,000. In 1825, a law was passed to incorporate the Canal Company, but no stock was sold. In 1826, upon the solicitation of Cook, Congress gave 800,000 acres of land on the line of the work. In 1828, another law—commissioners appointed, and work commenced with new survey and new estimates. In 1834-35, George Farquhar made an able report on the whole matter. This was, doubtless, the ablest report ever made to a western legislature, and it became the model for subsequent reports and action. From this the work went on till it was finished in 1848. It cost the State a large amount of money; but it gave to the industries of the State an impetus that pushed it up into the first rank of greatness. It was not built as a speculation any more than a doctor is employed on a speculation. But it has paid into the Treasury of the State an average annual net sum of over \$111,000.

Pending the construction of the canal, the land and town-lot fever broke out in the State, in 1834–35. It took on the malignant type in Chicago, lifting the town up into a city. The disease spread over the entire State and adjoining States. It was epidemic. It cut up men's farms without regard to locality, and cut up the purses of the purchasers without regard to consequences. It is estimated that building lots enough were sold in Indiana alone to accommodate every citizen then in the United States.

Towns and cities were exported to the Eastern market by the shipload. There was no lack of buyers. Every up-ship came freighted with speculators and their money.

This distemper seized upon the Legislature in 1836-37, and left not one to tell the tale. They enacted a system of internal improvement without a parallel in the grandeur of its conception. They ordered the construction of 1,300 miles of railroad, crossing the State in all directions. This was surpassed by the river and canal improvements. There were a few counties not touched by either railroad or river or canal, and those were to be comforted and compensated by the free distribution of \$200,000 among them. To inflate this balloon beyond credence it was ordered that work should be commenced on both ends of

each of these railroads and rivers, and at each river-crossing, all at the same time. The appropriations for these vast improvements were over \$12,000,000, and commissioners were appointed to borrow the money on the credit of the State. Remember that all this was in the early days of railroading, when railroads were luxuries; that the State had whole counties with scarcely a cabin; and that the population of the State was less than 400,000, and you can form some idea of the vigor with which these brave men undertook the work of making a great State. In the light of history I am compelled to say that this was only a premature throb of the power that actually slumbered in the soil of the State. It was Hercules in the cradle.

At this juncture the State Bank loaned its funds largely to Godfrey Gilman & Co., and to other leading houses, for the purpose of drawing trade from St. Louis to Alton. Soon they failed, and took down the bank with them.

In 1840, all hope seemed gone. A population of 480,000 were loaded with a debt of \$14,000,000. It had only six small cities, really only towns, namely: Chicago, Alton, Springfield, Quincy, Galena, Nauvoo. This debt was to be cared for when there was not a dollar in the treasury, and when the State had borrowed itself out of all credit, and when there was not good money enough in the hands of all the people to pay the interest of the debt for a single year. Yet, in the presence of all these difficulties, the young State steadily refused to repudiate. Gov. Ford took hold of the problem and solved it, bringing the State through in triumph.

Having touched lightly upon some of the more distinctive points in the history of the development of Illinois, let us next briefly consider the

### MATERIAL RESOURCES OF THE STATE.

It is a garden four hundred miles long and one hundred and fifty miles wide. Its soil is chiefly a black sandy loam, from six inches to sixty feet thick. On the American bottoms it has been cultivated for one hundred and fifty years without renewal. About the old French towns it has yielded corn for a century and a half without rest or help. It produces nearly everything green in the temperate and tropical zones. She leads all other States in the number of acres actually under plow. Her products from 25,000,000 of acres are incalculable. Her mineral wealth is scarcely second to her agricultural power. She has coal, iron, lead, copper, zinc, many varieties of building stone, fire clay, cuma clay, common brick clay, sand of all kinds, gravel, mineral paint—every thing needed for a high civilization. Left to herself, she has the elements of all greatness. The single item of coal is too vast for an appreciative

handling in figures. We can handle it in general terms like algebraical signs, but long before we get up into the millions and billions the human mind drops down from comprehension to mere symbolic apprehension.

When I tell you that nearly four-fifths of the entire State is underlaid with a deposit of coal more than forty feet thick on the average (now estimated, by recent surveys, at seventy feet thick), you can get some idea of its amount, as you do of the amount of the national debt. There it is! 41,000 square miles—one vast mine into which you could put any of the States; in which you could bury scores of European and ancient empires, and have room enough all round to work without knowing that they had been sepulchered there.

Put this vast coal-bed down by the other great coal deposits of the world, and its importance becomes manifest. Great Britain has 12,000 square miles of coal; Spain, 3,000; France, 1,719; Belgium, 578; Illinois about twice as many square miles as all combined. Virginia has 20,000 square miles; Pennsylvania, 16,000; Ohio, 12,000. Illinois has 41,000 square miles. One-seventh of all the known coal on this continent is in Illinois.

Could we sell the coal in this single State for one-seventh of one cent a ton it would pay the national debt. Converted into power, even with the wastage in our common engines, it would do more work than could be done by the entire race, beginning at Adam's wedding and working ten hours a day through all the centuries till the present time, and right on into the future at the same rate for the next 600,000 years.

Great Britain uses enough mechanical power to-day to give to each man, woman, and child in the kingdom the help and service of nineteen untiring servants. No wonder she has leisure and luxuries. No wonder the home of the common artisan has in it more luxuries than could be found in the palace of good old King Arthur. Think, if you can conceive of it, of the vast army of servants that slumber in the soil of Illinois, impatiently awaiting the call of Genius to come forth to minister to our comfort.

At the present rate of consumption England's coal supply will be exhausted in 250 years. When this is gone she must transfer her dominion either to the Indies, or to British America, which I would not resist; or to some other people, which I would regret as a loss to civilization.

### COAL IS KING.

At the same rate of consumption (which far exceeds our own) the deposit of coal in Illinois will last 120,000 years. And her kingdom shall be an everlasting kingdom.

Let us turn now from this reserve power to the annual products of

the State. We shall not be humiliated in this field. Here we strike the secret of our national credit. Nature provides a market in the constant appetite of the race. Men must eat, and if we can furnish the provisions we can command the treasure. All that a man hath will be give for his life.

According to the last census Illinois produced 30,000,000 of bushels of wheat. That is more wheat than was raised by any other State in the Union. She raised In 1875, 130,000,000 of bushels of corn—twice as much as any other State, and one-sixth of all the corn raised in the United States. She harvested 2,747,000 tons of hay, nearly one-tenth of all the hay in the Republic. It is not generally appreciated, but it is true, that the hay crop of the country is worth more than the cotton crop. The hay of Illinois equals the cotton of Louisiana. Go to Charleston, S. C., and see them peddling handfuls of hay or grass, almost as a curiosity, as we regard Chinese gods or the cryolite of Greenland; drink your coffee and condensed milk; and walk back from the coast for many a league through the sand and burs till you get up into the better atmosphere of the mountains, without seeing a waving meadow or a grazing herd; then you will begin to appreciate the meadows of the Prairie State, where the grass often grows sixteen feet high.

The value of her farm implements is \$211,000,000, and the value of her live stock is only second to the great State of New York. in 1875 she had 25,000,000 hogs, and packed 2,113,845, about one-half of all that were packed in the United States. This is no insignificant item. Pork is a growing demand of the old world. Since the laborers of Europe have gotten a taste of our bacon, and we have learned how to pack it dry in boxes, like dry goods, the world has become the market.

The hog is on the march into the future. His nose is ordained to uncover the secrets of dominion, and his feet shall be guided by the star of empire.

Illinois marketed \$57,000,000 worth of slaughtered animals—more than any other State, and a seventh of all the States.

Be patient with me, and pardon my pride, and I will give you a list of some of the things in which Illinois excels all other States.

Depth and richness of soil; per cent. of good ground; acres of improved land; large farms—some farms contain from 40,000 to 60,000 acres of cultivated land, 40,000 acres of corn on a single farm; number of farmers; amount of wheat, corn, oats and honey produced; value of animals for slaughter; number of hogs; amount of pork; number of horses—three times as many as Kentucky, the horse State.

Illinois excels all other States in miles of railroads and in miles of postal service, and in money orders sold per annum, and in the amount of lumber sold in her markets.

Illinois is only second in many important matters. This sample list comprises a few of the more important: Permanent school fund (good for a young state); total income for educational purposes; number of publishers of books, maps, papers, etc.; value of farm products and implements, and of live stock; in tons of coal mined.

The shipping of Illinois is only second to New York. Out of one port during the business hours of the season of navigation she sends forth a vessel every ten minutes. This does not include canal boats, which go one every five minutes. No wonder she is only second in number of bankers and brokers or in physicians and surgeons.

She is third in colleges, teachers and schools; cattle, lead, hay, flax, sorghum and beeswax.

She is fourth in population, in children enrolled in public schools, in law schools, in butter, potatoes and carriages.

She is fifth in value of real and personal property, in theological seminaries and colleges exclusively for women, in milk sold, and in boots and shoes manufactured, and in book-binding.

She is only seventh in the production of wood, while she is the twelfth in area. Surely that is well done for the Prairie State. She now has much more wood and growing timber than she had thirty years ago.

A few leading industries will justify emphasis. She manufactures \$205,000,000 worth of goods, which places her well up toward New York and Pennsylvania. The number of her manufacturing establishments increased from 1860 to 1870, 300 per cent.; capital employed increased 350 per cent., and the amount of product increased 400 per cent. She issued 5,500,000 copies of commercial and financial newspapers—only second to New York. She has 6,759 miles of railroad, thus leading all other States, worth \$636,458,000, using 3,245 engines, and 67,712 cars, making a train long enough to cover one-tenth of the entire roads of the State. Her stations are only five miles apart. She carried last year 15,795,000 passengers, an average of 36½ miles, or equal to taking her entire population twice across the State. More than two-thirds of her land is within five miles of a railroad, and less than two per cent. is more than fifteen miles away.

The State has a large financial interest in the Illinois Central railroad. The road was incorporated in 1850, and the State gave each alternate section for six miles on each side, and doubled the price of the remaining land, so keeping herself good. The road received 2,595,000 acres of land, and pays to the State one-seventh of the gross receipts. The State receives this year \$350,000, and has received in all about \$7,000,000. It is practically the people's road, and it has a most able and gentlemanly management. Add to this the annual receipts from the canal, \$111,000, and a large per cent. of the State tax is provided for.

# THE RELIGION AND MORALS

of the State keep step with her productions and growth. She was born of the missionary spirit. It was a minister who secured for her the ordinance of 1787, by which she has been saved from slavery, ignorance, and dishonesty. Rev. Mr. Wiley, pastor of a Scotch congregation in Randolph County, petitioned the Constitutional Convention of 1818 to recognize Jesus Christ as king, and the Scriptures as the only necessary guide and book of law. The convention did not act in the case, and the old Covenanters refused to accept citizenship. They never voted until 1824, when the slavery question was submitted to the people; then they all voted against it and cast the determining votes. Conscience has predominated whenever a great moral question has been submitted to the people.

But little mob violence has ever been felt in the State. In 1817 regulators disposed of a band of horse-thieves that infested the territory. The Mormon indignities finally awoke the same spirit. Alton was also the scene of a pro-slavery mob, in which Lovejoy was added to the list of martyrs. The moral sense of the people makes the law supreme, and gives to the State unruffled peace.

With \$22,300,000 in church property, and 4,298 church organizations, the State has that divine police, the sleepless patrol of moral ideas, that alone is able to secure perfect safety. Conscience takes the knife from the assassin's hand and the bludgeon from the grasp of the highwayman. We sleep in safety, not because we are behind bolts and bars—these only fence against the innocent; not because a lone officer drowses on a distant corner of a street; not because a sheriff may call his posse from a remote part of the county; but because conscience guards the very portals of the air and stirs in the deepest recesses of the public mind. This spirit issues within the State 9,500,000 copies of religious papers annually, and receives still more from without. Thus the crime of the State is only one-fourth that of New York and one-half that of Pennsylvania.

Illinois never had but one duel between her own citizens. In Belleville, in 1820, Alphonso Stewart and William Bennett arranged to vindicate injured honor. The seconds agreed to make it a sham, and make them shoot blanks. Stewart was in the secret. Bennett mistrusted something, and, unobserved, slipped a bullet into his gun and killed Stewart. He then fled the State. After two years he was caught, tried, convicted, and, in spite of friends and political aid, was hung. This fixed the code of honor on a Christian basis, and terminated its use in Illinois.

The early preachers were ignorant men, who were accounted eloquent according to the strength of their voices. But they set the style for all public speakers. Lawyers and political speakers followed this rule. Gov.

Ford says: "Nevertheless, these first preachers were of incalculable benefit to the country. They inculcated justice and morality. To them are we indebted for the first Christian character of the Protestant portion of the people."

In education Illinois surpasses her material resources. The ordinance of 1787 consecrated one thirty-sixth of her soil to common schools, and the law of 1818, the first law that went upon her statutes, gave three per cent. of all the rest to

## EDUCATION.

The old compact secures this interest forever, and by its yoking morality and intelligence it precludes the legal interference with the Bible in the public schools. With such a start it is natural that we should have 11,050 schools, and that our illiteracy should be less than New York or Pennsylvania, and only about one-half of Massachusetts. We are not to blame for not having more than one-half as many idiots as the great States. These public schools soon made colleges inevitable. The first college, still flourishing, was started in Lebanon in 1828, by the M. E. church, and named after Bishop McKendree. Illinois College, at Jackson-ville, supported by the Presbyterians, followed in 1830. In 1832 the Baptists built Shurtleff College, at Alton. Then the Presbyterians built Knox College, at Galesburg, in 1838, and the Episcopalians built Jubilee College, at Peoria, in 1847. After these early years colleges have rained down. A settler could hardly encamp on the prairie but a college would spring up by his wagon. The State now has one very well endowed and equipped university, namely, the Northwestern University, at Evanston, with six colleges, ninety instructors, over 1,000 students, and \$1,500,000 endowment.

Rev. J. M. Peck was the first educated Protestant minister in the State. He settled at Rock Spring, in St. Clair County, 1820, and left his impress on the State. Before 1837 only party papers were published, but Mr. Peck published a Gazetteer of Illinois. Soon after John Russell, of Bluffdale, published essays and tales showing genius. Judge James Hall published The Illinois Monthly Magazine with great ability, and an annual called The Western Souvenir, which gave him an enviable fame all over the United States. From these beginnings Illinois has gone on till she has more volumes in public libraries even than Massachusetts, and of the 44,500,000 volumes in all the public libraries of the United States, she has one-thirteenth. In newspapers she stands fourth. Her increase is marvelous. In 1850 she issued 5,000,000 copies; in 1860, 27,590,000; in 1870, 113,140,000. In 1860 she had eighteen colleges and seminaries; in 1870 she had eighty. That is a grand advance for the war decade.

This brings us to a record unsurpassed in the history of any age,

# THE WAR RECORD OF ILLINOIS.

I hardly know where to begin, or how to advance, or what to say. I can at best give you only a broken synopsis of her deeds, and you must put them in the order of glory for yourself. Her sons have always been foremost on fields of danger. In 1832-33, at the eall of Gov. Reynolds, her sons drove Blackhawk over the Mississippi.

When the Mexican war eame, in May, 1846, 8,370 men offered themselves when only 3,720 could be accepted. The fields of Buena Vista and Vera Cruz, and the storming of Cerro Gordo, will carry the glory of Illinois soldiers along after the infamy of the cause they served has been forgotten. But it was reserved till our day for her sons to find a field and eause and foemen that could fitly illustrate their spirit and heroism. Illinois put into her own regiments for the United States government 256,000 men. and into the army through other States enough to swell the number to 290,000. This far exceeds all the soldiers of the federal government in all the war of the revolution. Her total years of service were over 600,000. She enrolled men from eighteen to forty-five years of age when the law of Congress in 1864—the test time—only asked for those from twenty to forty-five. Her enrollment was otherwise excessive. Her people wanted to go, and did not take the pains to correct the enrollment. Thus the basis of fixing the quota was too great, and then the quota itself, at least in the trying time, was far above any other State.

Thus the demand on some counties, as Monroe, for example, took every able-bodied man in the county, and then did not have enough to fill the quota. Moreover, Illinois sent 20,844 men for ninety or one hundred days, for whom no eredit was asked. When Mr. Lincoln's attention was called to the inequality of the quota compared with other States, he replied, "The country needs the sacrifice. We must put the whip on the free horse." In spite of all these disadvantages Illinois gave to the country 73,000 years of service above all calls. With one-thirteenth of the population of the loyal States, she sent regularly one-tenth of all the soldiers, and in the peril of the closing calls, when patriots were few and weary, she then sent one-eighth of all that were ealled for by her loved and honored son in the white house. Her mothers and daughters went into the fields to raise the grain and keep the children together, while the fathers and older sons went to the harvest fields of the world. I knew a father and four sons who agreed that one of them must stay at home; and they pulled straws from a stack to see who might go. The father was left. The next day he came into the camp, saying: "Mother says she can get the crops in, and I am going, too." I know large Methodist churches from which every male member went to the army. Do you want to know

what these heroes from Illinois did in the field? Ask any soldier with a good record of his own, who is thus able to judge, and he will tell you that the Illinois men went in to win. It is common history that the greater victories were won in the West. When everything else looked dark Illinois was gaining victories all down the river, and dividing the confederacy. Sherman took with him on his great march forty-five regiments of Illinois infantry, three companies of artillery, and one company of cavalry. He could not avoid

# GOING TO THE SEA.

If he had been killed, I doubt not the men would have gone right on. Lincoln answered all rumors of Sherman's defeat with, "It is impossible; there is a mighty sight of fight in 100,000 Western men." Illinois soldiers brought home 300 battle-flags. The first United States flag that floated over Richmond was an Illinois flag. She sent messengers and nurses to every field and hospital, to care for her sick and wounded sons. She said, "These suffering ones are my sons, and I will care for them."

When individuals had given all, then cities and towns came forward with their credit to the extent of many millions, to aid these men and their families.

Illinois gave the country the great general of the war—Ulysses S. Grant—since honored with two terms of the Presidency of the United States.

One other name from Illinois comes up in all minds, embalmed in all hearts, that must have the supreme place in this story of our glory and of our nation's honor; that name is Abraham Lincoln, of Illinois.

The analysis of Mr. Lincoln's character is difficult on account of its symmetry.

In this age we look with admiration at his uncompromising honesty. And well we may, for this saved us. Thousands throughout the length and breadth of our country who knew him only as "Honest Old Abe," voted for him on that account; and wisely did they choose, for no other man could have carried us through the fearful night of the war. When his plans were too vast for our comprehension, and his faith in the cause too sublime for our participation; when it was all night about us, and all dread before us, and all sad and desolate behind us; when not one ray shone upon our cause; when traitors were haughty and exultant at the South, and fierce and blasphemous at the North; when the loyal men here seemed almost in the minority; when the stoutest heart quailed, the bravest cheek paled; when generals were defeating each other for place, and contractors were leeching out the very heart's blood of the prostrate republic: when every thing else had failed us, we looked at this calm patient man standing like a rock in the storm, and said: "Mr. Lincoin

is honest, and we can trust him still." Holding to this single point with the energy of faith and despair we held together, and, under God, he brought us through to victory.

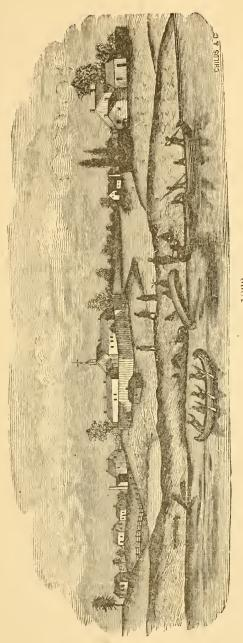
His practical wisdom made him the wonder of all lands. With such certainty did Mr. Lincoln follow causes to their ultimate effects, that his foresight of contingencies seemed almost prophetic.

He is radiant with all the great virtues, and his memory shall shed a glory upon this age that shall fill the eyes of men as they look into history. Other men have excelled him in some point, but, taken at all points, all in all, he stands head and shoulders above every other man of 6,000 years. An administrator, he saved the nation in the perils of unparalleled civil war. A statesman, he justified his measures by their success. A philanthropist, he gave liberty to one race and salvation to another. A moralist, he bowed from the summit of human power to the foot of the Cross, and became a Christian. A mediator, he exercised mercy under the most absolute abeyance to law. A leader, he was no partisan. A commander, he was untainted with blood. A ruler in desperate times, he was unsulfied with crime. A man, he has left no word of passion, no thought of malice, no trick of craft, no act of jealousy, no purpose of selfish ambition. Thus perfected, without a model, and without a peer, he was dropped into these troubled years to adorn and embellish all that is good and all that is great in our humanity, and to present to all coming time the representative of the divine idea of free government.

It is not too much to say that away down in the future, when the republic has fallen from its niche in the wall of time; when the great war itself shall have faded out in the distance like a mist on the horizon; when the Anglo-Saxon language shall be spoken only by the tongue of the stranger; then the generations looking this way shall see the great president as the supreme figure in this vortex of history

# CHICAGO.

It is impossible in our brief space to give more than a meager sketch of such a city as Chicago, which is in itself the greatest marvel of the Prairie State. This mysterious, majestic, mighty city, born first of water, and next of fire; sown in weakness, and raised in power; planted among the willows of the marsh, and crowned with the glory of the mountains; sleeping on the bosom of the prairie, and rocked on the bosom of the sea; the youngest city of the world, and still the eye of the prairie, as Damascus, the oldest city of the world, is the eye of the desert. With a commerce far exceeding that of Corinth on her isthmus, in the highway to the East; with the defenses of a continent piled around her by the thousand miles, making her far safer than Rome on the banks of the Tiber;



CHICAGO IN 1833.

with schools eclipsing Alexandria and Athens: with liberties more conspicuous than those of the old republics; with a heroism equal to the first Carthage, and with a sanctity scarcely second to that of Jerusalem—set your thoughts on all this, lifted into the eyes of all men by the miracle of its growth, illuminated by the flame of its fall, and transfigured by the divinity of its resurrection, and you will feel, as I do, the utter impossibility of compassing this subject as it deserves. Some impression of her importance is received from the shock her burning gave to the civilized world.

When the doubt of her calamity was removed, and the horrid fact was accepted, there went a shudder over all cities, and a quiver over all lands. There was scarcely a town in the civilized world that did not shake on the brink of this opening chasm. The flames of our homes reddened all skies. The city was set upon a hill, and could not be hid. All eyes were turned upon it. To have struggled and suffered amid the scenes of its fall is as distinguishing as to have fought at Thermopylæ, or Salamis, or Hastings, or Waterloo, or Bunker Hill.

Its calamity amazed the world, because it was felt to be the common

property of mankind.

The early history of the city is full of interest, just as the early history of such a man as Washington or Lincoln becomes public property, and is cherished by every patriot.

Starting with 560 acres in 1833, it embraced and occupied 23,000 acres in 1869, and, having now a population of more than 500,000, it com-

mands general attention.

The first settler—Jean Baptiste Pointe au Sable, a mulatto from the West Indies—came and began trade with the Indians in 1796. John Kinzie became his successor in 1804, in which year Fort Dearborn was erected.

A mere trading-post was kept here from that time till about the time of the Blackhawk war, in 1832. It was not the city. It was merely a cock crowing at midnight. The morning was not yet. In 1833 the settlement about the fort was incorporated as a town. The voters were divided on the propriety of such corporation, twelve voting for it and one against it. Four years later it was incorporated as a city, and embraced 560 acres.

The produce handled in this city is an indication of its power. Grain and flour were imported from the East till as late as 1837. The first exportation by way of experiment was in 1839. Exports exceeded imports first in 1842. The Board of Trade was organized in 1848, but it was so weak that it needed nursing till 1855. Grain was purchased by the wagon-load in the street.


I remember sitting with my father on a load of wheat, in the long

line of wagons along Lake street, while the buyers came and untied the bags, and examined the grain, and made their bids. That manner of business had to cease with the day of small things. Now our elevators will hold 15,000,000 bushels of grain. The cash value of the produce handled in a year is \$215,000,000, and the produce weighs 7,000,000 tons or 700,000 car loads. This handles thirteen and a half ton each minute, all the year round. One tenth of all the wheat in the United States is handled in Chicago. Even as long ago as 1853 the receipts of grain in Chicago exceeded those of the goodly city of St. Louis, and in 1854 the exports of grain from Chicago exceeded those of New York and doubled those of St. Petersburg, Archangel, or Odessa, the largest grain markets in Europe.


The manufacturing interests of the city are not contemptible. In 1873 manufactories employed 45,000 operatives; in 1876, 60,000. The manufactured product in 1875 was worth \$177,000,000.

No estimate of the size and power of Chicago would be adequate that did not put large emphasis on the railroads. Before they came thundering along our streets canals were the hope of our country. But who ever thinks now of traveling by canal packets? In June, 1852, there were only forty miles of railroad connected with the city. The old Galena division of the Northwestern ran out to Elgin. But now, who can count the trains and measure the roads that seek a terminus or connection in this city? The lake stretches away to the north, gathering in to this center all the harvests that might otherwise pass to the north of us. If you will take a map and look at the adjustment of railroads, you will see, first, that Chicago is the great railroad center of the world, as New York is the commercial city of this continent; and, second, that the railroad lines form the iron spokes of a great wheel whose hub is this city. The lake furnishes the only break in the spokes, and this seems simply to have pushed a few spokes together on each shore. See the eighteen trunk lines, exclusive of eastern connections.

Pass round the circle, and view their numbers and extent. There is the great Northwestern, with all its branches, one branch creeping along the lake shore, and so reaching to the north, into the Lake Superior regions, away to the right, and on to the Northern Pacific on the left, swinging around Green Bay for iron and copper and silver, twelve months in the year, and reaching out for the wealth of the great agricultural belt and isothermal line traversed by the Northern Pacific. Another branch, not so far north, feeling for the heart of the Badger State. Another pushing lower down the Mississippi—all these make many connections, and tapping all the vast wheat regions of Minnesota, Wisconsin, Iowa, and all the regions this side of sunset. There is that elegant road, the Chicago, Burlington & Quincy, running out a goodly number of



OLD FORT DEARBORN, 1830.



PRESENT SITE OF LAKE STREET BRIDGE, CHICAGO, IN 1833.

branches, and reaping the great fields this side of the Missouri River. I can only mention the Chicago, Alton & St. Louis, our Illinois Central, described elsewhere, and the Chicago & Rock Island. Further around we come to the lines connecting us with all the eastern cities. The Chicago, Indianapolis & St. Louis, the Pittsburgh, Fort Wayne & Chicago, the Lake Shore & Michigan Southern, and the Michigan Central and Great Western, give us many highways to the seaboard. Thus we reach the Mississippi at five points, from St. Paul to Cairo and the Gulf itself by two routes. We also reach Cincinnati and Baltimore, and Pittsburgh and Philadelphia, and New York. North and south run the water courses of the lakes and the rivers, broken just enough at this point to make a pass. Through this, from east to west, run the long lines that stretch from ocean to ocean.

This is the neck of the glass, and the golden sands of commerce must pass into our hands. Altogether we have more than 10,000 miles of railroad, directly tributary to this city, seeking to unload their wealth in our coffers. All these roads have come themselves by the infallible instinct of capital. Not a dollar was ever given by the city to secure one of them, and only a small per cent. of stock taken originally by her citizens, and that taken simply as an investment. Coming in the natural order of events, they will not be easily diverted.

There is still another showing to all this. The connection between New York and San Francisco is by the middle route. This passes inevitably through Chicago. St. Louis wants the Southern Pacific or Kausas Pacific, and pushes it out through Denver, and so on up to Cheyenne. But before the road is fairly under way, the Chicago roads shove out to Kansas City, making even the Kansas Pacific a feeder, and actually leaving St. Louis out in the cold. It is not too much to expect that Dakota, Montana, and Washington Territory will find their great market in Chicago.

But these are not all. Perhaps I had better notice here the ten or fifteen new roads that have just entered, or are just entering, our city. Their names are all that is necessary to give. Chicago & St. Paul, looking up the Red River country to the British possessions; the Chicago, Atlantic & Pacific; the Chicago, Decatur & State Line; the Baltimore & Ohio; the Chicago, Danville & Vincennes; the Chicago & LaSalle Railroad; the Chicago, Pittsburgh & Cincinnati; the Chicago and Canada Southern; the Chicago and Illinois River Railroad. These, with their connections, and with the new connections of the old roads, already in process of erection, give to Chicago not less than 10,000 miles of new tributaries from the richest land on the continent. Thus there will be added to the reserve power, to the capital within reach of this city, not less than \$1,000,000,000.

Add to all this transporting power the ships that sail one every nine minutes of the business hours of the season of navigation; add, also, the canal boats that leave one every five minutes during the same time—and you will see something of the business of the city.

# THE COMMERCE OF THIS CITY

has been leaping along to keep pace with the growth of the country around us. In 1852, our commerce reached the hopeful sum of \$20,000,000. In 1870 it reached \$400,000,000. In 1871 it was pushed up above \$450,000,000. And in 1875 it touchéd nearly double that.

One-half of our imported goods come directly to Chicago. Grain enough is exported directly from our docks to the old world to employ a semi-weekly line of steamers of 3,000 tons capacity. This branch is not likely to be greatly developed. Even after the great Welland Canal is completed we shall have only fourteen feet of water. The great ocean vessels will continue to control the trade.

The banking capital of Chicago is \$24,431,000. Total exchange in 1875, \$659,000,000. Her wholesale business in 1875 was \$294,000,000. The rate of taxes is less than in any other great city.

The schools of Chicago are unsurpassed in America. Out of a population of 300,000 there were only 186 persons between the ages of six and twenty-one unable to read. This is the best known record.

In 1831 the mail system was condensed into a half-breed, who went on foot to Niles, Mich., once in two weeks, and brought back what papers and news he could find. As late as 1846 there was often only one mail a week. A post-office was established in Chicago in 1833, and the post-master nailed up old boot-legs on one side of his shop to serve as boxes for the nabobs and literary men.

It is an interesting fact in the growth of the young city that in the active life of the business men of that day the mail matter has grown to a daily average of over 6,500 pounds. It speaks equally well for the intelligence of the people and the commercial importance of the place, that the mail matter distributed to the territory immediately tributary to Chicago is seven times greater than that distributed to the territory immediately tributary to St. Louis.

The improvements that have characterized the city are as startling as the city itself. In 1831, Mark Beaubien established a ferry over the river, and put himself under bonds to carry all the citizens free for the privilege of charging strangers. Now there are twenty-four large bridges and two tunnels.

In 1833 the government expended \$30,000 on the harbor. Then commenced that series of manœuvers with the river that has made it one

of the world's curiosities. It used to wind around in the lower end of the town, and make its way rippling over the sand into the lake at the foot of Madison street. They took it up and put it down where it now is. It was a narrow stream, so narrow that even moderately small crafts had to go up through the willows and cat's tails to the point near Lake street bridge, and back up one of the branches to get room enough in which to turn around.

In 1844 the quagmires in the streets were first pontooned by plank roads, which acted in wet weather as public squirt-guns. Keeping you out of the mud, they compromised by squirting the mud over you. The wooden-block pavements came to Chicago in 1857. In 1840 water was delivered by peddlers in earts or by hand. Then a twenty-five horsepower engine pushed it through hollow or bored logs along the streets till 1854, when it was introduced into the houses by new works. The first fire-engine was used in 1835, and the first steam fire-engine in 1859. Gas was utilized for lighting the city in 1850. The Young Men's Christian Association was organized in 1858, and horse railroads earried them to their work in 1859. The museum was opened in 1863. The alarm telegraph adopted in 1864. The opera-house built in 1865. The city grew from 560 acres in 1833 to 23,000 in 1869. In 1834, the taxes amounted to \$48.90, and the trustees of the town borrowed \$60 more for opening and improving streets. In 1835, the legislature authorized a loan of \$2,000, and the treasurer and street commissioners resigned rather than plunge the town into such a gulf.

Now the city embraces 36 square miles of territory, and has 30 miles of water front, besides the outside harbor of refuge, of 400 acres, inclosed by a crib sea-wall. One-third of the city has been raised up an average of eight feet, giving good pitch to the 263 miles of sewerage. The water of the city is above all competition. It is received through two tunnels extending to a crib in the lake two miles from shore. The closest analysis fails to detect any impurities, and, received 35 feet below the surface, it is always clear and cold. The first tunnel is five feet two inches in diameter and two miles long, and can deliver 50,000,000 of gallons per day. The second tunnel is seven feet in diameter and six miles long, running four miles under the city, and can deliver 100,000,000 of gallons per day. This water is distributed through 410 miles of water-mains.

The three grand engineering exploits of the city are: First, lifting the city up on jack-screws, whole squares at a time, without interrupting the business, thus giving us good drainage; second, running the tunnels under the lake, giving us the best water in the world; and third, the turning the current of the river in its own channel, delivering us from the old abominations, and making deceney possible. They redound about

equally to the credit of the engineering, to the energy of the people, and to the health of the city.

That which really constitutes the city, its indescribable spirit, its soul, the way it lights up in every feature in the hour of action, has not been touched. In meeting strangers, one is often surprised how some homely women marry so well. Their forms are bad, their gait uneven and awkward, their complexion is dull, their features are misshapen and mismatched, and when we see them there is no beauty that we should desire them. But when once they are aroused on some subject, they put on new proportions. They light up into great power. The real person comes out from its unseemly ambush, and captures us at will. They have power. They have ability to cause things to come to pass. We no longer wonder why they are in such high demand. So it is with our city.

There is no grand scenery except the two seas, one of water, the other of prairie. Nevertheless, there is a spirit about it, a push, a breadth, a power, that soon makes it a place never to be forsaken. One soon ceases to believe in impossibilities. Balaams are the only prophets that are disappointed. The bottom that has been on the point of falling out has been there so long that it has grown fast. It can not fall out. It has all the capital of the world itching to get inside the corporation.

The two great laws that govern the growth and size of cities are, first, the amount of territory for which they are the distributing and receiving points; second, the number of medium or moderate dealers that do this distributing. Monopolists build up themselves, not the cities. They neither eat, wear, nor live in proportion to their business. Both these laws help Chicago.

The tide of trade is eastward—not up or down the map, but across the map. The lake runs up a wingdam for 500 miles to gather in the business. Commerce can not ferry up there for seven months in the year, and the facilities for seven months can do the work for twelve. Then the great region west of us is nearly all good, productive land. Dropping south into the trail of St. Louis, you fall into vast deserts and rocky districts, useful in holding the world together. St. Louis and Cincinnati, instead of rivaling and hurting Chicago, are her greatest sureties of dominion. They are far enough away to give sea-room,—farther off than Paris is from London,—and yet they are near enough to prevent the springing up of any other great city between them.

St. Louis will be helped by the opening of the Mississippi, but also hurt. That will put New Orleans on her feet, and with a railroad running over into Texas and so West, she will tap the streams that now crawl up the Texas and Missouri road. The current is East, not North, and a seaport at New Orleans can not permanently help St. Louis.

Chicago is in the field almost alone, to handle the wealth of one-

fourth of the territory of this great republic. This strip of seacoast divides its margins between Portland, Boston, New York, Philadelphia, Baltimore and Savannah, or some other great port to be created for the South in the next decade. But Chicago has a dozen empires casting their treasures into her lap. On a bed of coal that can run all the machinery of the world for 500 centuries; in a garden that can feed the race by the thousand years; at the head of the lakes that give her a temperature as a summer resort equaled by no great city in the land; with a climate that insures the health of her citizens; surrounded by all the great deposits of natural wealth in mines and forests and herds, Chicago is the wonder of to-day, and will be the city of the future.

# MASSACRE AT FORT DEARBORN.

During the war of 1812, Fort Dearborn became the theater of stirring events. The garrison consisted of fifty-four men under command of Captain Nathan Heald, assisted by Lieutenant Helm (son-in-law of Mrs. Kinzie) and Ensign Ronan. Dr. Voorhees was surgeon. The only residents at the post at that time were the wives of Captain Heald and Lieutenant Helm, and a few of the soldiers, Mr. Kinzie and his family, and a few Canadian voyageurs, with their wives and children. The soldiers and Mr. Kinzie were on most friendly terms with the Pottawattamies and Winnebagos, the principal tribes around them, but they could not win them from their attachment to the British.

One evening in April, 1812, Mr. Kinzie sat playing on his violin and his children were dancing to the music, when Mrs. Kinzie came rushing into the house, pale with terror, and exclaiming: "The Indians! the Indians!" "What? Where?" eagerly inquired Mr. Kinzie. "Up at Lee's, killing and scalping," answered the frightened mother, who, when the alarm was given, was attending Mrs. Barnes (just confined) living not far off. Mr. Kinzie and his family crossed the river and took refuge in the fort, to which place Mrs. Barnes and her infant not a day old were safely conveyed. The rest of the inhabitants took shelter in the fort. This alarm was caused by a scalping party of Winnebagos, who hovered about the fort several days, when they disappeared, and for several weeks the inhabitants were undisturbed.

On the 7th of August, 1812, General Hull, at Detroit, sent orders to Captain Heald to evacuate Fort Dearborn, and to distribute all the United States property to the Indians in the neighborhood—a most insane order. The Pottawattamie chief, who brought the dispatch, had more wisdom than the commanding general. He advised Captain Heald not to make the distribution. Said he: "Leave the fort and stores as they are, and let the Indians make distribution for themselves; and while they are engaged in the business, the white people may escape to Fort Wayne."

RUINS OF CHICAGO.

Captain Heald held a council with the Indians on the afternoon of the 12th, in which his officers refused to join, for they had been informed that treachery was designed—that the Indians intended to murder the white people in the council, and then destroy those in the fort. Captain Heald, however, took the precaution to open a port-hole displaying a cannon pointing directly upon the council, and by that means saved his life.

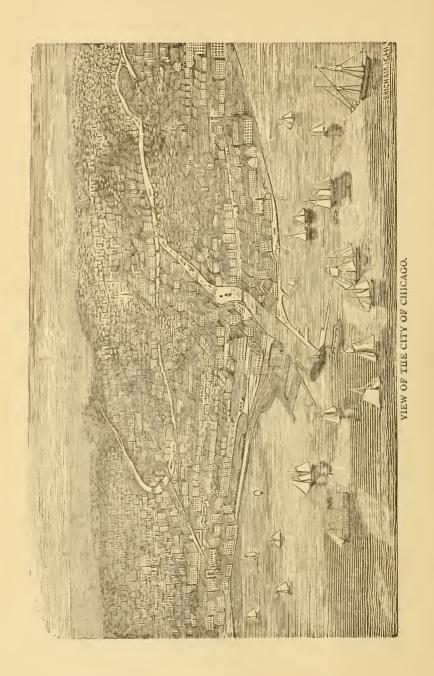
Mr. Kinzie, who knew the Indians well, begged Captain Heald not to confide in their promises, nor distribute the arms and munitions among them, for it would only put power into their hands to destroy the whites. Acting upon this advice, Heald resolved to withhold the munitions of war; and on the night of the 13th, after the distribution of the other property had been made, the powder, ball and liquors were thrown into the river, the muskets broken up and destroyed.

Black Partridge, a friendly chief, came to Captain Heald, and said: "Linden birds have been singing in my ears to-day: be careful on the march you are going to take." On that dark night vigilant Indians had crept near the fort and discovered the destruction of their promised booty going on within. The next morning the powder was seen floating on the surface of the river. The savages were exasperated and made loud complaints and threats.

On the following day when preparations were making to leave the fort, and all the inmates were deeply impressed with a sense of impending danger, Capt. Wells, an uncle of Mrs. Heald, was discovered upon the Indian trail among the sand-hills on the borders of the lake, not far distant, with a band of mounted Miamis, of whose tribe he was chief, having been adopted by the famous Miami warrior, Little Turtle. When news of Hull's surrender reached Fort Wayne, he had started with this force to assist Heald in defending Fort Dearborn. He was too late. Every means for its defense had been destroyed the night before, and arrangements were made for leaving the fort on the morning of the 15th.

It was a warm bright morning in the middle of August. Indications were positive that the savages intended to murder the white people; and when they moved out of the southern gate of the fort, the march was like a funeral procession. The band, feeling the solemnity of the occasion, struck up the Dead March in Saul.

Capt. Wells, who had blackened his face with gun-powder in token of his fate, took the lead with his band of Miamis, followed by Capt. Heald, with his wife by his side on horseback. Mr. Kinzie hoped by his personal influence to avert the impending blow, and therefore accompanied them, leaving his family in a boat in charge of a friendly Indian, to be taken to his trading station at the site of Niles, Michigan, in the event of his death.



The procession moved slowly along the lake shore till they reached the sand-hills between the prairie and the beach, when the Pottawattamie escort, under the leadership of Blackbird, filed to the right, placing those hills between them and the white people. Wells, with his Miamis, had kept in the advance. They suddenly came rushing back, Wells exclaiming, "They are about to attack us; form instantly." These words were quickly followed by a storm of bullets, which came whistling over the little hills which the treacherous savages had made the covert for their murderous attack. The white troops charged upon the Indians, drove them back to the prairie, and then the battle was waged between fiftyfour soldiers, twelve civilians and three or four women (the cowardly Miamis having fled at the outset) against five hundred Indian warriors. The white people, hopeless, resolved to sell their lives as dearly as possible. Ensign Ronan wielded his weapon vigorously, even after falling upon his knees weak from the loss of blood. Capt. Wells, who was by the side of his niece, Mrs. Heald, when the conflict began, behaved with the greatest coolness and courage. He said to her, "We have not the slightest chance for life. We must part to meet no more in this world. God bless you." And then he dashed forward. Seeing a young warrior, painted like a demon, elimb into a wagon in which were twelve ehildren, and tomahawk them all, he cried out, unmindful of his personal danger, "If that is your game, butchering women and children, I will kill too." He spurred his horse towards the Indian camp, where they had left their squaws and papooses, hotly pursued by swift-footed young warriors, who sent bullets whistling after him. One of these killed his horse and wounded him severely in the leg. With a yell the young braves rushed to make him their prisoner and reserve him for torture. He resolved not to be made a captive, and by the use of the most provoking epithets tried to induce them to kill him instantly. He called a fiery young chief a squaw, when the enraged warrior killed Wells instantly with his tomahawk, jumped upon his body, cut out his heart, and ate a portion of the warm morsel with savage delight!

In this fearful combat women bore a conspicuous part. Mrs. Heald was an excellent equestrian and an expert in the use of the rifle. She fought the savages bravely, receiving several severe wounds. Though faint from the loss of blood, she managed to keep her saddle. A savage raised his tomahawk to kill her, when she looked him full in the face, and with a sweet smile and in a gentle voice said, in his own language, "Surely you will not kill a squaw!" The arm of the savage fell, and the life of the heroic woman was saved.


Mrs. Helm, the step-daughter of Mr. Kinzie, had an encounter with a stout Indian, who attempted to tomahawk her. Springing to one side, she received the glancing blow on her shoulder, and at the same instant

seized the savage round the neck with her arms and endeavored to get hold of his scalping knife, which hung in a sheath at his breast. While she was thus struggling she was dragged from her antagonist by another powerful Indian, who bore her, in spite of her struggles, to the margin of the lake and plunged her in. To her astonishment she was held by him so that she would not drown, and she soon perceived that she was in the hands of the friendly Black Partridge, who had saved her life.

The wife of Sergeant Holt, a large and powerful woman, behaved as bravely as an Amazon. She rode a fine, high-spirited horse, which the Indians coveted, and several of them attacked her with the butts of their guns, for the purpose of dismounting her; but she used the sword which she had snatched from her disabled husband so skillfully that she foiled them; and, suddenly wheeling her horse, she dashed over the prairie, followed by the savages shouting. "The brave woman! the brave woman! Don't hurt her!" They finally overtook her, and while she was fighting them in front, a powerful savage came up behind her, seized her by the neck and dragged her to the ground. Horse and woman were made captives. Mrs. Holt was a long time a captive among the Indians, but was afterwards ransomed.

In this sharp conflict two-thirds of the white people were slain and wounded, and all their horses, baggage and provision were lost. Only twenty-eight straggling men now remained to fight five hundred Indians rendered furious by the sight of blood. They succeeded in breaking through the ranks of the murderers and gaining a slight eminence on the prairie near the Oak Woods. The Indians did not pursue, but gathered on their flanks, while the chiefs held a consultation on the sand-hills, and showed signs of willingness to parley. It would have been madness on the part of the whites to renew the fight; and so Capt. Heald went forward and met Blackbird on the open prairie, where terms of surrender were soon agreed upon. It was arranged that the white people should give up their arms to Blackbird, and that the survivors should become prisoners of war, to be exchanged for ransoms as soon as practicable, With this understanding captives and captors started for the Indian camp near the fort, to which Mrs. Helm had been taken bleeding and suffering by Black Partridge, and had met her step-father and learned that her husband was safe.

A new scene of horror was now opened at the Indian camp. The wounded, not being included in the terms of surrender, as it was interpreted by the Indians, and the British general, Proctor, having offered a liberal bounty for American scalps, delivered at Malden, nearly all the wounded men were killed and scalped, and the price of the trophies was afterwards paid by the British government.



James Shaw.
MT CARROLL
HOUSE OF REPRESENT

SPEAKER ILLINOIS HOUSE OF REPRESENTATIVES 30 GENERAL ASSEMBLY





SHABBONA.

This celebrated Indian chief, whose portrait appears in this work, deserves more than a passing notice. Although Shabbona was not so conspicuous as Tecumseh or Black Hawk, yet in point of merit he was superior to either of them.

Shabbona was born at an Indian village on the Kankakee River, now in Will County, about the year 1775. While young he was made chief of the band, and went to Shabbona Grove, now DeKalb County, where they were found in the early settlement of the county.

In the war of 1812 Shabbens with his warriors joined Tecumseh

aid to that great chief, and stood by his side when he fell at the battle of the Thames. At the time of the Winnebago war, in 1827, he visited almost every village among the Pottawatomies, and by his persuasive arguments prevented them from taking part in the war. By request of the citizens of Chicago, Shabbona, accompanied by Billy Caldwell (Sauganash), visited Big Foot's village at Geneva Lake, in order to pacify the warriors, as fears were entertained that they were about to raise the tomahawk against the whites. Here Shabbona was taken prisoner by Big Foot, and his life threatened, but on the following day was set at liberty. From that time the Indians (through reproach) styled him "the white man's friend," and many times his life was endangered.

Before the Black Hawk war, Shabbona met in council at two different times, and by his influence prevented his people from taking part with the Sacs and Foxes. After the death of Black Partridge and Senachwine, no chief among the Pottawatomies exerted so much influence as Shabbona. Black Hawk, aware of this influence, visited him at two different times, in order to enlist him in his cause, but was unsuccessful. While Black Hawk was a prisoner at Jefferson Barracks, he said, had it not been for Shabbona the whole Pottawatomie nation would have joined his standard, and he could have continued the war for years.

To Shabbona many of the early settlers of Illinois owe the preservation of their lives, for it is a well-known fact, had he not notified the people of their danger, a large portion of them would have fallen victims to the tomahawk of savages. By saving the lives of whites he endangered his own, for the Sacs and Foxes threatened to kill him, and made two attempts to execute their threats. They killed Pypeogee, his son, and Pyps, his nephew, and hunted him down as though he was a wild beast.

Shabbona had a reservation of two sections of land at his Grove, but by leaving it and going west for a short time, the Government declared the reservation forfeited, and sold it the same as other vacant land. On Shabbona's return, and finding his possessions gone, he was very sad and broken down in spirit, and left the Grove for ever. The citizens of Ottawa raised money and bought him a tract of land on the Illinois River, above Seneca, in Grundy County, on which they built a house, and supplied him with means to live on. He lived here until his death, which occurred on the 17th of July, 1859, in the eighty-fourth year of his age, and was buried with great pomp in the cemetery at Morris. His squaw, Pokanoka, was drowned in Mazen Creek, Grundy County, on the 30th of November, 1864, and was buried by his side.

In 1861 subscriptions were taken up in many of the river towns, to erect a monument over the remains of Shabbona, but the war breaking out, the enterprise was abandoned. Only a plain marble slab marks the resting-place of this friend of the white man.

# Abstract of Illinois State Laws.

### BILLS OF EXCHANGE AND PROMISSORY NOTES.

No promissory note, check, draft, bill of exchange, order, or note, negotiable instrument payable at sight, or on demand, or on presentment, shall be entitled to days of grace. All other bills of exchange, drafts or notes are entitled to three days of grace. All the above mentioned paper falling due on Sunday, New Years' Day, the Fourth of July, Christmas, or any day appointed or recommended by the President of the United States or the Governor of the State as a day of fast or thanksgiving, shall be deemed as due on the day previous, and should two or more of these days come together, then such instrument shall be treated as due on the day previous to the first of said days. No defense can be made against a negotiable instrument (assigned before due) in the hands of the assignee without notice, except fraud was used in obtaining the same. To hold an indorser, due diligence must be used by suit, in collecting of the maker, unless suit would have been unavailing. Notes payable to person named or to order, in order to absolutely transfer title, must be indorsed by the payee. Notes payable to bearer may be transferred by delivery, and when so payable every indorser thereon is held as a guaranter of payment unless otherwise expressed.

In computing interest or discount on negotiable instruments, a month shall be considered a calendar month or twelfth of a year, and for less than a month, a day shall be figured a thirtieth part of a month. Notes only bear interest when so expressed, but after due they draw the legal interest, even if not stated.

### INTEREST.

The legal rate of interest is six per cent. Parties may agree in writing on a rate not exceeding ten per cent. If a rate of interest greater than ten per cent. is contracted for, it works a forfeiture of the whole of said interest, and only the principal can be recovered.

#### DESCENT.

When no will is made, the property of a deceased person is distributed as follows:

First. To his or her children and their descendants in equal parts; the descendants of the deceased child or grandchild taking the share of their deceased parents in equal parts among them.

Second. Where there is no child, nor descendant of such child, and no widow or surviving husband, then to the parents, brothers and sisters of the deceased, and their descendants, in equal parts, the surviving parent, if either be dead, taking a double portion; and if there is no parent living, then to the brothers and sisters of the intestate and their descendants.

Third. When there is a widow or surviving husband, and no child or children, or descendants of the same, then one-half of the real estate and the whole of the personal estate shall descend to such widow or surviving husband, absolutely, and the other half of the real estate shall descend as in other cases where there is no child or children or descendants of the same.

Fourth. When there is a widow or surviving husband and also a child or children, or descendants of the latter, then one third of all the personal estate to the widow or surviving husband absolutely.

Fifth. If there is no child, parent, brother or sister, or descendants of either of them, and no widow or surviving husband, then in equal parts to the next of kin to the intestate in equal degree. Collaterals shall not be represented except with the descendants of brothers and sisters of the intestate, and there shall be no distinction between kindred of the whole and the half blood.

Sixth. If any intestate leaves a widow or surviving husband and no kindred, then to such widow or surviving husband; and if there is no such widow or surviving husband, it shall escheat to and vest in the county where the same, or the greater portion thereof, is situated.

# WILLS AND ESTATES OF DECEASED PERSONS.

No exact form of words are necessary in order to make a will good at law. Every male person of the age of twenty-one years, and every female of the age of eighteen years, of sound mind and memory, can make a valid will; it must be in writing, signed by the testator or by some one in his or her presence and by his or her direction, and attested by two or more credible witnesses. Care should be taken that the witnesses are not interested in the will. Persons knowing themselves to have been named in the will or appointed executor, must within thirty days of the death of deceased cause the will to be proved and recorded in the proper county, or present it, and refuse to accept; on failure to do so are liable to forfeit the sum of twenty dollars per month. Inventory to be made by executor or administrator within three months from date of letters testamentary or

of administration. Executors' and administrators' compensation not to exceed six per cent. on amount of personal estate, and three per cent. on money realized from real estate, with such additional allowance as shall be reasonable for extra services. Appraisers' compensation \$2 per day.

Notice requiring all claims to be presented against the estate shall be given by the executor or administrator within six months of being qualified. Any person having a claim and not presenting it at the time fixed by said notice is required to have summons issued notifying the executor or administrator of his having filed his claim in court; in such cases the costs have to be paid by the claimant. Claims should be filed within two years from the time administration is granted on an estate, as after that time they are forever barred, unless other estate is found that was not inventoried. Married women, infants, persons insane, imprisoned or without the United States, in the employment of the United States, or of this State, have two years after their disabilities are removed to file claims.

Claims are classified and paid out of the estate in the following manner: First. Funeral expenses.

Second. The widow's award, if there is a widow; or children if there are children, and no widow.

Third. Expenses attending the last illness, not including physician's bill.

Fourth. Debts due the common school or township fund.

Fifth. All expenses of proving the will and taking out letters testamentary or administration, and settlement of the estate, and the physician's bill in the last illness of deceased.

Sixth. Where the deceased has received money in trust for any purpose, his executor or administrator shall pay out of his estate the amount received and not accounted for.

Seventh. All other debts and demands of whatsoever kind, without regard to quality or dignity, which shall be exhibited to the court within two years from the granting of letters.

Award to Widow and Children, exclusive of debts and legacies or bequests, except funeral expenses:

First. The family pictures and wearing apparel, jewels and ornaments of herself and minor children.

Second. School books and the family library of the value of \$100.

Third. One sewing machine.

Fourth. Necessary beds, bedsteads and bedding for herself and family.

Fifth. The stoves and pipe used in the family, with the necessary cooking utensils, or in case they have none, \$50 in money.

Sixth. Household and kitchen furniture to the value of \$100.

Seventh. One milch cow and calf for every four members of her family.

Eighth. Two sheep for each member of her family, and the fleeces taken from the same, and one horse, saddle and bridle.

Ninth. Provisions for herself and family for one year.

Tenth. Food for the stock above specified for six months.

Eleventh. Fuel for herself and family for three months.

Twelfth. One hundred dollars worth of other property suited to her condition in life, to be selected by the widow.

The widow if she elects may have in lieu of the said award, the same personal property or money in place thereof as is or may be exempt from execution or attachment against the head of a family.

#### TAXES.

The owners of real and personal property, on the first day of May in each year, are liable for the taxes thereon.

Assessments should be completed before the fourth Monday in June, at which time the town board of review meets to examine assessments, hear objections, and make such changes as ought to be made. The county board have also power to correct or change assessments.

The tax books are placed in the hands of the town collector on or before the tenth day of December, who retains them until the tenth day of March following, when he is required to return them to the county treasurer, who then collects all delinquent taxes.

No costs accrue on real estate taxes till advertised, which takes place the first day of April, when three weeks' notice is required before judgment. Cost of advertising, twenty cents each tract of land, and ten cents each lot.

Judgment is usually obtained at May term of County Court. Costs six cents each tract of land, and five cents each lot. Sale takes place in June. Costs in addition to those before mentioned, twenty-eight cents each tract of land, and twenty-seven cents each town lot.

Real estate sold for taxes may be redeemed any time before the expiration of two years from the date of sale, by payment to the County Clerk of the amount for which it was sold and twenty-five per cent. thereon if redeemed within six months, fifty per cent. if between six and twelve months, if between twelve and eighteen months seventy-five per cent., and if between eighteen months and two years one hundred per cent., and in addition, all subsequent taxes paid by the purchaser, with ten per cent. interest thereon, also one dollar each tract if notice is given by the purchaser of the sale, and a fee of twenty-five cents to the clerk for his certificate.

#### JURISDICTION OF COURTS.

Justices have jurisdiction in all civil cases on contracts for the recovery of moneys for damages for injury to real property, or taking, detaining, or

injuring personal property; for rent; for all cases to recover damages done real or personal property by railroad companies, in actions of replevin, and in actions for damages for fraud in the sale, purchase, or exchange of personal property, when the amount claimed as due is not over \$200. They have also jurisdiction in all cases for violation of the ordinances of cities, towns or villages. A justice of the peace may orally order an officer or a private person to arrest any one committing or attempting to commit a criminal offense. He also upon complaint can issue his warrant for the arrest of any person accused of having committed a crime, and have him brought before him for examination.

#### COUNTY COURTS

Have jurisdiction in all matters of probate (except in counties having a population of one hundred thousand or over), settlement of estates of deceased persons, appointment of guardians and conservators, and settlement of their accounts; all matters relating to apprentices; proceedings for the collection of taxes and assessments, and in proceedings of executors, administrators, guardians and conservators for the sale of real estate. In law cases they have concurrent jurisdiction with Circuit Courts in all cases where justices of the peace now have, or hereafter may have, jurisdiction when the amount claimed shall not exceed \$1,000, and in all criminal offenses where the punishment is not imprisonment in the penitentiary, or death, and in all cases of appeals from justices of the peace and police magistrates; excepting when the county judge is sitting as a justice of the peace. Circuit Courts have unlimited jurisdiction.

# LIMITATION OF ACTION.

Accounts five years. Notes and written contracts ten years. Judgments twenty years. Partial payments or new promise in writing, within or after said period, will revive the debt. Absence from the State deducted, and when the cause of action is barred by the law of another State, it has the same effect here. Slander and libel, one year. Personal injuries, two years. To recover land or make entry thereon, twenty years. Action to foreclose mortgage or trust deed, or make a sale, within ten years.

All persons in possession of land, and paying taxes for seven consecutive years, with color of title, and all persons paying taxes for seven consecutive years, with color of title, on vacant land, shall be held to be the legal owners to the extent of their paper title.

# MARRIED WOMEN

May sue and be sued. Husband and wife not liable for each other's debts, either before or after marriage, but both are liable for expenses and education of the family.

She may contract the same as if unmarried, except that in a partner-ship business she can not, without consent of her husband, unless he has abandoned or deserted her, or is idiotic or insane, or confined in penitentiary; she is entitled and can recover her own earnings, but neither husband nor wife is entitled to compensation for any services rendered for the other. At the death of the husband, in addition to widow's award, a married woman has a dower interest (one-third) in all real estate owned by her husband after their marriage, and which has not been released by her, and the husband has the same interest in the real estate of the wife at her death.

# **EXEMPTIONS FROM FORCED SALE.**

Home worth \$1,000, and the following Personal Property: Lot of ground and buildings thereon, occupied as a residence by the debtor, being a householder and having a family, to the value of \$1,000. Exemption continues after the death of the householder for the benefit of widow and family, some one of them occupying the homestead until youngest child shall become twenty-one years of age, and until death of widow. There is no exemption from sale for taxes, assessments, debt or liability incurred for the purchase or improvement of said homestead. No release or waiver of exemption is valid, unless in writing, and subscribed by such householder and wife (if he have one), and acknowledged as conveyances of real estate are required to be acknowledged. The following articles of personal property owned by the debtor, are exempt from execution, writ of attachment, and distress for rent: The necessary wearing apparel, Bibles, school books and family pictures of every person; and, 2d, one hundred dollars worth of other property to be selected by the debtor, and, in addition, when the debtor is the head of a family and resides with the same, three hundred dollars worth of other property to be selected by the debtor; provided that such selection and exemption shall not be made by the debtor or allowed to him or her from any money, salary or wages due him or her from any person or persons or corporations whatever.

When the head of a family shall die, desert or not reside with the same, the family shall be entitled to and receive all the benefit and privileges which are by this act conferred upon the head of a family residing with the same. No personal property is exempt from execution when judgment is obtained for the wages of laborers or servants. Wages of a laborer who is the head of a family can not be garnisheed, except the sum due him be in excess of \$25.

#### DEEDS AND MORTGAGES.

To be valid there must be a valid consideration. Special care should be taken to have them signed, sealed, delivered, and properly acknowledged, with the proper seal attached. Witnesses are not required. The acknowledgement must be made in this state, before Master in Chancery, Notary Public, United States Commissioner, Circuit or County Clerk, Justice of Peace, or any Court of Record having a seal, or any Judge, Justice, or Clerk of any such Court. When taken before a Notary Public, or United States Commissioner, the same shall be attested by his official seal, when taken before a Court or the Clerk thereof, the same shall be attested by the seal of such Court, and when taken before a Justice of the Peace residing out of the county where the real estate to be conveyed lies, there shall be added a certificate of the County Clerk under his seal of office, that he was a Justice of the Peace in the county at the time of taking the same. A deed is good without such certificate attached, but can not be used in evidence unless such a certificate is produced or other competent evidence introduced. Acknowledgements made out of the state must either be executed according to the laws of this state, or there should be attached a certificate that it is in conformity with the laws of the state or country where executed. Where this is not done the same may be proved by any other legal way. Acknowledgments where the Homestead rights are to be waived must state as follows: "Including the release and waiver of the right of homestead."

Notaries Public can take acknowledgements any where in the state. Sheriffs, if authorized by the mortgagor of real or personal property in his mortgage, may sell the property mortgaged.

In the case of the death of grantor or holder of the equity of redemption of real estate mortgaged, or conveyed by deed of trust where equity of redemption is waived, and it contains power of sale, must be foreclosed in the same manner as a common mortgage in court.

### ESTRAYS.

Horses, mules, asses, neat cattle, swine, sheep, or goats found straying at any time during the year, in counties where such animals are not allowed to run at large, or between the last day of October and the 15th day of April in other counties, the owner thereof being unknown, may be taken up as estrays.

No person not a householder in the county where estray is found can lawfully take up an estray, and then only upon or about his farm or place of residence. Estrays should not be used before advertised, except animals giving milk, which may be milked for their benefit.

Notices must be posted up within five (5) days in three (3) of the most public places in the town or precinct in which estray was found, giving the residence of the taker up, and a particular description of the estray, its age, color, and marks natural and artificial, and stating before what justice of the peace in such town or precinct, and at what time, not less than ten (10) nor more than fifteen (15) days from the time of posting such notices, he will apply to have the estray appraised.

A copy of such notice should be filed by the taker up with the town clerk, whose duty it is to enter the same at large, in a book kept by him for that purpose.

If the owner of estray shall not have appeared and proved ownership, and taken the same away, first paying the taker up his reasonable charges for taking up, keeping, and advertising the same, the taker up shall appear before the justice of the peace mentioned in above mentioned notice, and make an affidavit as required by law.

As the affidavit has to be made before the justice, and all other steps as to appraisement, etc., are before him, who is familiar therewith, they are therefore omitted here.

Any person taking up an estray at any other place than about or upon his farm or residence, or without complying with the law, shall forfeit and pay a fine of ten dollars with costs.

Ordinary diligence is required in taking care of estrays, but in case they die or get away the taker is not liable for the same.

### GAME.

It is unlawful for any person to kill, or attempt to kill or destroy, in any manner, any prairie hen or chicken or woodcock between the 15th day of January and the 1st day of September; or any deer, fawn, wild-turkey, partridge or pheasant between the 1st day of February and the 1st day of October; or any quail between the 1st day of February and 1st day of November; or any wild goose, duck, snipe, brant or other water fowl between the 1st day of May and 15th day of August in each year. Penalty: Fine not less than \$5 nor more than \$25, for each bird or animal, and costs of suit, and stand committed to county jail until fine is paid, but not exceeding ten days. It is unlawful to hunt with gun, dog or net within the inclosed grounds or lands of another without permission. Penalty: Fine not less than \$3 nor more than \$100, to be paid into school fund.

# WEIGHTS AND MEASURES.

Whenever any of the following articles shall be contracted for, or sold or delivered, and no special contract or agreement shall be made to the contrary, the weight per bushel shall be as follows, to-wit:

Pounds.	Pounds.
Stone Coal, 80	Buckwheat, 52
Unslacked Lime, 80	Coarse Salt, 50
Corn in the ear, 70	Barley, 48
Wheat, 60	Corn Meal, 48
Irish Potatoes, 60	Castor Beans, 46
White Beans, 60	Timothy Seed, 45
Clover Seed, 60	Hemp Seed, 44
Onions, 57	Malt, 38
Shelled Corn, 56	Dried Peaches, 33
Rye, 56	Oats, 32
Flax Seed, 56	Dried Apples, 24
Sweet Potatoes, 55	Bran, 20
Turnips, 55	Blue Grass Seed, 14
Fine Salt, 55	Hair (plastering), 8
	1

Penalty for giving less than the above standard is double the amount of property wrongfully not given, and ten dollars addition thereto.

#### MILLERS.

The owner or occupant of every public grist mill in this state shall grind all grain brought to his mill in its turn. The toll for both steam and water mills, is, for grinding and bolting wheat, rye, or other grain, one eighth part; for grinding Indian corn, oats, barley and buckwheat not required to be bolted, one seventh part; for grinding malt, and chopping all kinds of grain, one eighth part. It is the duty of every miller when his mill is in repair, to aid and assist in loading and unloading all grain brought to him to be ground, and he is also required to keep an accurate half bushel measure, and an accurate set of toll dishes or scales for weighing the grain. The penalty for neglect or refusal to comply with the law is \$5, to the use of any person to sue for the same, to be recovered before any justice of the peace of the county where penalty is incurred. Millers are accountable for the safe keeping of all grain left in his mill for the purpose of being ground, with bags or casks containing same (except it results from unavoidable accidents), provided that such bags or casks are distinctly marked with the initial letters of the owner's name.

# MARKS AND BRANDS.

Owners of cattle, horses, hogs, sheep or goats may have one ear mark and one brand, but which shall be different from his neighbor's, and may be recorded by the county clerk of the county in which such property is kept. The fee for such record is fifteen cents. The record of such shall be open to examination free of charge. In cases of disputes as to marks or brands, such record is prima facie evidence. Owners of cattle, horses, 1985, 5000 Or goats that the record with the property of the primar owner,

may be re-branded in presence of one or more of his neighbors, who shall certify to the facts of the marking or branding being done, when done, and in what brand or mark they were re-branded or re-marked, which certificate may also be recorded as before stated.

#### ADOPTION OF CHILDREN.

Children may be adopted by any resident of this state, by filing a petition in the Circuit or County Court of the county in which he resides, asking leave to do so, and if desired may ask that the name of the child be changed. Such petition, if made by a person having a husband or wife, will not be granted, unless the husband or wife joins therein, as the adoption must be by them jointly.

The petition shall state name, sex, and age of the child, and the new name, if it is desired to change the name. Also the name and residence of the parents of the child, if known, and of the guardian, if any, and whether the parents or guardians consent to the adoption.

The court must find, before granting decree, that the parents of the child, or the survivors of them, have deserted his or her family or such child for one year next preceding the application, or if neither are living, the guardian; if no guardian, the next of kin in this state capable of giving consent, has had notice of the presentation of the petition and consents to such adoption. If the child is of the age of fourteen years or upwards, the adoption can not be made without its consent.

#### SURVEYORS AND SURVEYS.

There is in every county elected a surveyor known as county surveyor, who has power to appoint deputies, for whose official acts he is responsible. It is the *duty* of the *county surveyor*, either by himself or his deputy, to make *all surveys* that he may be called upon to make within his county as soon as may be after application is made. The necessary chainmen and other assistance must be employed by the person requiring the same to be done, and to be by him paid, unless otherwise agreed; but the chainmen must be disinterested persons and approved by the surveyor and sworn by him to measure justly and impartially.

The County Board in each county is required by law to provide a copy of the United States field notes and plats of their surveys of the lands in the county to be kept in the recorder's office subject to examination by the public, and the county surveyor is required to make his surveys in conformity to said notes, plats and the laws of the United States governing such matters. The surveyor is also required to keep a record of all surveys made by him, which shall be subject to inspection by any one interested, and shall be delivered up to his successor in office. A

certified copy of the said surveyor's record shall be prima facie evidence of its contents.

The fees of county surveyors are six dollars per day. The county surveyor is also ex officio inspector of mines, and as such, assisted by some practical miner selected by him, shall once each year inspect all the mines in the county, for which they shall each receive such compensation as may be fixed by the County Board, not exceeding \$5 a day, to be paid out of the county treasury.

### ROADS AND BRIDGES.

Where practicable from the nature of the ground, persons traveling in any kind of vehicle, must turn to the right of the center of the road, so as to permit each carriage to pass without interfering with each other. The penalty for a violation of this provision is \$5 for every offense, to be recovered by the party injured; but to recover, there must have occurred some injury to person or property resulting from the violation. The owners of any carriage traveling upon any road in this State for the conveyance of passengers who shall employ or continue in his employment as driver any person who is addicted to drunkenness, or the excessive use of spiritous liquors, after he has had notice of the same, shall forfeit, at the rate of \$5 per day, and if any driver while actually engaged in driving any such carriage, shall be guilty of intoxication to such a degree as to endanger the safety of passengers, it shall be the duty of the owner, on receiving written notice of the fact, signed by one of the passengers, and certified by him on oath, forthwith to discharge such driver. If such owner shall have such driver in his employ within three months after such notice, he is liable for \$5 per day for the time he shall keep said driver in his employment after receiving such notice.

Persons driving any carriage on any public highway are prohibited from running their horses upon any occasion under a penalty of a fine not exceeding \$10, or imprisonment not exceeding sixty days, at the discretion of the court. Horses attached to any carriage used to convey passengers for hire must be properly hitched or the lines placed in the hands of some other person before the driver leaves them for any purpose. For violation of this provision each driver shall forfeit twenty dollars, to be recovered by action, to be commenced within six months. It is understood by the term carriage herein to mean any carriage or vehicle used for the transportation of passengers or goods or either of them.

The commissioners of highways in the different towns have the care and superintendence of highways and bridges therein. They have all the powers necessary to lay out, vacate, regulate and repair all roads, build and repair bridges. In addition to the above, it is their duty to erect and keep in repair at the forks or crossing-place of the most

important roads post and guide boards with plain inscriptions, giving directions and distances to the most noted places to which such road may lead; also to make provisions to prevent thistles, burdock, and cockle burrs, mustard, yellow dock, Indian mallow and jimson weed from seeding, and to extirpate the same as far as practicable, and to prevent all rank growth of vegetation on the public highways so far as the same may obstruct public travel, and it is in their discretion to erect watering places for public use for watering teams at such points as may be deemed advisable.

The Commissioners, on or before the 1st day of May of each year, shall make out and deliver to their treasurer a list of all able-bodied men in their town, excepting paupers, idiots, lunatics, and such others as are exempt by law, and assess against each the sum of two dollars as a poll tax for highway purposes. Within thirty days after such list is delivered they shall cause a written or printed notice to be given to each person so assessed, notifying him of the time when and place where such tax must be paid, or its equivalent in labor performed; they may contract with persons owing such poll tax to perform a certain amount of labor on any road or bridge in payment of the same, and if such tax is not paid nor labor performed by the first Monday of July of such year, or within ten days after notice is given after that time, they shall bring suit therefor against such person before a justice of the peace, who shall hear and determine the case according to law for the offense complained of and shall forthwith issue an execution, directed to any constable of the county where the delinquent shall reside, who shall forthwith collect the moneys therein mentioned.

The Commissioners of Highways of each town shall annually ascertain, as near as practicable, how much money must be raised by tax on real and personal property for the making and repairing of roads, only, to any amount they may deem necessary, not exceeding forty cents on each one hundred dollars' worth, as valued on the assessment roll of the previous year. The tax so levied on property lying within an incorporated village, town or city, shall be paid over to the corporate authorities of such town, village or city. Commissioners shall receive \$1.50 for each day necessarily employed in the discharge of their duty.

Overseers. At the first meeting the Commissioners shall choose one of their number to act General Overseer of Highways in their township, whose duty it shall be to take charge of and safely keep all tools, implements and machinery belonging to said town, and shall, by the direction of the Board, have general supervision of all roads and bridges in their town.

As all township and county officers are familiar with their duties, it is only intended to give the points of the law that the public should be familiar with. The manner of laying out, altering or vacating roads, etc., will not be here stated, as it would require more space than is contemplated in a work of this kind. It is sufficient to state that, the first step is by petition, addressed to the Commissioners, setting out what is prayed for, giving the names of the owners of lands if known, if not known so state, over which the road is to pass, giving the general course, its place of beginning, and where it terminates. It requires not less than twelve freeholders residing within three miles of the road who shall sign the petition. Public roads must not be less than fifty feet wide, nor more than sixty feet wide. Roads not exceeding two miles in length, if petitioned for, may be laid out, not less than forty feet. Private roads for private and public use, may be laid out of the width of three rods, on petition of the person directly interested; the damage occasioned thereby shall be paid by the premises benefited thereby, and before the road is opened. If not opened in two years, the order shall be considered rescinded. Commissioners in their discretion may permit persons who live on or have private roads, to work out their road tax thereon. Public roads must be opened in five days from date of filing order of location, or be deemed vacated.

# DRAINAGE.

Whenever one or more owners or occupants of land desire to construct a drain or ditch across the land of others for agricultural, sanitary or mining purposes, the proceedings are as follows:

File a petition in the Circuit or County Court of the county in which the proposed ditch or drain is to be constructed, setting forth the necessity for the same, with a description of its proposed starting point, route and terminus, and if it shall be necessary for the drainage of the land or coal mines or for sanitary purposes, that a drain, ditch, levee or similar work be constructed, a description of the same. It shall also set forth the names of all persons owning the land over which such drain or ditch shall be constructed, or if unknown stating that fact.

No private property shall be taken or damaged for the purpose of constructing a ditch, drain or levee, without compensation, if claimed by the owner, the same to be ascertained by a jury; but if the construction of such ditch, drain or levee shall be a benefit to the owner, the same shall be a set off against such compensation.

If the proceedings seek to affect the property of a minor, lunatic or married woman, the guardian, conservator or husband of the same shall be made party defendant. The petition may be amended and parties made defendants at any time when it is necessary to a fair trial.

When the petition is presented to the judge, he shall note there, n when he will hear the same, and order the issuance of summonses and the publication of notice to each non-resident or unknown defendant.

The petition may be heard by such judge in vacation as well as in term time. Upon the trial, the jury shall ascertain the just compensation to each owner of the property sought to be damaged by the construction of such ditch, drain or levee, and truly report the same.

As it is only contemplated in a work of this kind to give an abstract of the laws, and as the parties who have in charge the execution of the further proceedings are likely to be familiar with the requirements of the statute, the necessary details are not here inserted.

#### WOLF SCALPS.

The County Board of any county in this State may hereafter allow such bounty on wolf scalps as the board may deem reasonable.

Any person claiming a bounty shall produce the scalp or scalps with the ears thereon, within sixty days after the wolf or wolves shall have been caught, to the Clerk of the County Board, who shall administer to said person the following oath or affirmation, to-wit: "You do solemnly swear (or affirm, as the case may be), that the scalp or scalps here produced by you was taken from a wolf or wolves killed and first captured by yourself within the limits of this county, and within the sixty days last past."

#### CONVEYANCES.

When the reversion expectant on a lease of any tenements or hereditaments of any tenure shall be surrendered or merged, the estate which shall for the time being confer as against the tenant under the same lease the next vested right to the same tenements or hereditaments, shall, to the extent and for the purpose of preserving such incidents to and obligations on the same reversion, as but for the surrender or merger thereof, would have subsisted, be deemed the reversion expectant on the same lease.


# PAUPERS.

Every poor person who shall be unable to earn a livelihood in consequence of any bodily infirmity, idiocy, lunacy or unavoidable cause, shall be supported by the father, grand-father, mother, grand-mother, children, grand-children, brothers or sisters of such poor person, if they or either of them be of sufficient ability; but if any of such dependent class shall have become so from intemperance or other bad conduct, they shall not be entitled to support from any relation except parent or child.



B. L. Valch

MT CARROLL



The children shall first be called on to support their parents, if they are able; but if not, the parents of such poor person shall then be called on, if of sufficient ability; and if there be no parents or children able, then the brothers and sisters of such dependent person shall be called upon; and if there be no brothers or sisters of sufficient ability, the grand-children of such person shall next be called on; and if they are not able, then the grand-parents. Married females, while their husbands live, shall not be liable to contribute for the support of their poor relations except out of their separate property. It is the duty of the state's (county) attorney, to make complaint to the County Court of his county against all the relatives of such paupers in this state liable to his support and prosecute the same. In ease the state's attorney neglects, or refuses, to complain in such cases, then it is the duty of the overseer of the poor to do so. The person called upon to contribute shall have at least ten days' notice of such application by summons. The court has the power to determine the kind of support, depending upon the circumstances of the parties, and may also order two or more of the different degrees to maintain such poor person, and prescribe the proportion of each, according to their ability. The court may specify the time for which the relative shall contribute—in fact has control over the entire subject matter, with power to enforce its orders. Every county (except those in which the poor are supported by the towns, and in such cases the towns are liable) is required to relieve and support all poor and indigent persons lawfully resident therein. Residence means the actual residence of the party, or the place where he was employed; or in case he was in no employment, then it shall be the place where he made his home. When any person becomes chargeable as a pauper in any county or town who did not reside at the commencement of six months immediately preceding his becoming so, but did at that time reside in some other county or town in this state, then the county or town, as the case may be, becomes liable for the expense of taking care of such person until removed, and it is the duty of the overseer to notify the proper authorities of the fact. If any person shall bring and leave any pauper in any county in this state where such pauper had no legal residence, knowing him to be such, he is liable to a fine of \$100. In counties under township organization, the supervisors in each town are ex-officio overseers of the poor. The overseers of the poor act under the directions of the County Board in taking care of the poor and granting of temporary relief; also, providing for non-resident persons not paupers who may be taken sick and not able to pay their way, and in case of death cause such person to be decently buried.

The residence of the inmates of poorhouses and other charitable institutions for voting purposes is their former place of abode.

#### FENCES.

In counties under township organization, the town assessor and commissioner of highways are the fence-viewers in their respective towns. In other counties the County Board appoints three in each precinct annually. A lawful fence is four and one-half feet high, in good repair, consisting of rails, timber, boards, stone, hedges, or whatever the fenceviewers of the town or precinct where the same shall lie, shall consider equivalent thereto, but in counties under township organization the annual town meeting may establish any other kind of fence as such, or the County Board in other counties may do the same. Division fences shall be made and maintained in just proportion by the adjoining owners, except when the owner shall choose to let his land lie open, but after a division fence is built by agreement or otherwise, neither party can remove his part of such fence so long as he may crop or use such land for farm purposes, or without giving the other party one year's notice in writing of his intention to remove his portion. When any person shall enclose his land upon the enclosure of another, he shall refund the owner of the adjoining lands a just proportion of the value at that time of such fence. The value of fence and the just proportion to be paid or built and maintained by each is to be ascertained by two fence-viewers in the town or precinct. Such fenceviewers have power to settle all disputes between different owners as to fences built or to be built, as well as to repairs to be made. Each party chooses one of the viewers, but if the other party neglects, after eight days' notice in writing, to make his choice, then the other party may select both. It is sufficient to notify the tenant or party in possession, when the owner is not a resident of the town or precinct. The two fence-viewers chosen, after viewing the premises, shall hear the statements of the parties, in case they can't agree, they shall select another fence-viewer to act with them, and the decision of any two of them is final. The decision must be reduced to writing, and should plainly set out description of fence and all matters settled by them, and must be filed in the office of the town clerk in counties under township organization, and in other counties with the county clerk.

Where any person is liable to contribute to the erection or the repairing of a division fence, neglects or refuses so to do, the party injured, after giving sixty days notice in writing when a fence is to be erected, or ten days when it is only repairs, may proceed to have the work done at the expense of the party whose duty it is to do it, to be recovered from him with costs of suit, and the party so neglecting shall also be liable to the party injured for all damages accruing from such neglect or refusal, to be determined by any two fence-viewers selected as before provided, the appraisement to be reduced to writing and signed.

Where a person shall conclude to remove his part of a division fence, and let his land lie open, and having given the year's notice required, the adjoining owner may cause the value of said fence to be ascertained by fence-viewers as before provided, and on payment or tender of the amount of such valuation to the owner, it shall prevent the removal. A party removing a division fence without notice is liable for the damages accruing thereby.

Where a fence has been built on the land of another through mistake, the owner may enter upon such premises and remove his fence and material within six months after the division line has been ascertained. Where the material to build such a fence has been taken from the land on which it was built, then before it can be removed, the person claiming must first pay for such material to the owner of the land from which it was taken, nor shall such a fence be removed at a time when the removal will throw open or expose the crops of the other party; a reasonable time must be given beyond the six months to remove crops.

The compensation of fence-viewers is one dollar and fifty cents a day each, to be paid in the first instance by the party calling them, but in the end all expenses, including amount charged by the fence-viewers, must be paid equally by the parties, except in cases where a party neglects or refuses to make or maintain a just proportion of a division fence, when the party in default shall pay them.

#### DAMAGES FROM TRESPASS.

Where stock of any kind breaks into any person's enclosure, the fence being good and sufficient, the owner is liable for the damage done; but where the damage is done by stock running at large, contrary to law, the owner is liable where there is not such a fence. Where stock is found trespassing on the enclosure of another as aforesaid, the owner or occupier of the premises may take possession of such stock and keep the same until damages, with reasonable charges for keeping and feeding and all costs of suit, are paid. Any person taking or rescuing such stock so held without his consent, shall be liable to a fine of not less than three nor more than five dollars for each animal rescued, to be recovered by suit before a justice of the peace for the use of the school fund. Within twenty-four hours after taking such animal into his possession, the person taking it up must give notice of the fact to the owner, if known, or if unknown, notices must be posted in some public place near the premises.

#### LANDLORD AND TENANT.

The owner of lands, or his legal representatives, can sue for and recover rent therefor, in any of the following cases:

First. When rent is due and in arrears on a lease for life or lives.

Second. When lands are held and occupied by any person without any special agreement for rent.

Third. When possession is obtained under an agreement, written or verbal, for the purchase of the premises and before deed given, the right to possession is terminated by forfeiture on con-compliance with the agreement, and possession is wrongfully refused or neglected to be given upon demand made in writing by the party entitled thereto. Provided that all payments made by the vendee or his representatives or assigns, may be set off against the rent.

Fourth. When land has been sold upon a judgment or a decree of court, when the party to such judgment or decree, or person holding under him, wrongfully refuses, or neglects, to surrender possession of the same, after demand in writing by the person entitled to the possession.

Fifth. When the lands have been sold upon a mortgage or trust deed, and the mortgagor or grantor or person holding under him, wrongfully refuses or neglects to surrender possession of the same, after demand in writing by the person entitled to the possession.

If any tenant, or any person who shall come into possession from or under or by collusion with such tenant, shall willfully hold over any lands, etc., after the expiration the term of their lease, and after demand made in writing for the possession thereof, is liable to pay double rent. A tenancy from year to year requires sixty days notice in writing, to terminate the same at the end of the year; such notice can be given at any time within four months preceding the last sixty days of the year.

A tenancy by the month, or less than a year, where the tenant holds over without any special agreement, the landlord may terminate the tenancy, by thirty days notice in writing.

When rent is due, the landlord may serve a notice upon the tenant, stating that unless the rent is paid within not less than five days, his lease will be terminated; if the rent is not paid, the landlord may consider the lease ended. When default is made in any of the terms of a lease, it shall not be necessary to give more than ten days notice to quit or of the termination of such tenancy; and the same may be terminated on giving such notice to quit, at any time after such default in any of the terms of such lease; which notice may be substantially in the following form, viz:

To ——, You are hereby notified that, in consequence of your default in (here insert the character of the default), of the premises now occupied by you, being etc. (here describe the premises), I have elected to determine your lease, and you are hereby notified to quit and deliver up possession of the same to me within ten days of this date (dated, etc.)

The above to be signed by the lessor or his agent, and no other notice or demand of possession or termination of such tenancy is necessary.

Demand may be made, or notice served, by delivering a written or

prented, or partly either, copy thereof to the tenant, or leaving the same with some person above the age of twelve years residing on or in possession of the premises; and in case no one is in the actual possession of the said premises, then by posting the same on the premises. When the tenancy is for a certain time, and the term expires by the terms of the lease, the tenant is then bound to surrender possession, and no notice to quit or demand of possession is necessary.

Distress for rent.—In all cases of distress for rent, the landlord, by himself, his agent or attorney, may seize for rent any personal property of his tenant that may be found in the county where the tenant resides; the property of any other person, even if found on the premises, is not liable.

An inventory of the property levied upon, with a statement of the amount of rent claimed, should be at once filed with some justice of the peace, if not over \$200; and if above that sum, with the clerk of a court of record of competent jurisdiction. Property may be released, by the party executing a satisfactory bond for double the amount.

The landlord may distrain for rent, any time within six months after the expiration of the term of the lease, or when terminated.

In all cases where the premises rented shall be sub-let, or the lease assigned, the landlord shall have the same right to enforce lien against such lessee or assignee, that he has against the tenant to whom the premises were rented.

When a tenant abandons or removes from the premises or any part thereof, the landlord, or his agent or attorney, may seize upon any grain or other crops grown or growing upon the premises, or part thereof so abandoned, whether the rent is due or not. If such grain, or other crops, or any part thereof, is not fully grown or matured, the landlord, or his agent or attorney, shall cause the same to be properly cultivated, harvested or gathered, and may sell the same, and from the proceeds pay all his labor, expenses and rent. The tenant may, before the sale of such property, redeem the same by tendering the rent and reasonable compensation for work done, or he may replevy the same.

Exemption.—The same articles of personal property which are by law exempt from execution, except the crops as above stated, is also exempt from distress for rent.

If any tenant is about to or shall permit or attempt to sell and remove from the premises, without the consent of his landlord, such portion of the crops raised thereon as will endanger the lien of the landlord upon such crops, for the rent, it shall be lawful for the landlord to distress before rent is due.

#### LIENS.

Any person who shall by contract, express or implied, or partly both. with the owner of any lot or tract of land, furnish labor or material, or services as an architect or superintendent, in building, altering, repairing or ornamenting any house or other building or appurtenance thereto on such lot, or upon any street or alley, and connected with such improvements, shall have a lien upon the whole of such lot or tract of land, and upon such house or building and appurtenances, for the amount due to him for such labor, material or services. If the contract is expressed, and the time for the completion of the work is beyond three years from the commencement thereof; or, if the time of payment is beyond one year from the time stipulated for the completion of the work, then no lien exists. If the contract is implied, then no lien exists, unless the work be done or material is furnished within one year from the commencement of the work or delivery of the materials. As between different creditors having liens, no preference is given to the one whose contract was first made; but each shares pro-rata. Incumbrances existing on the lot or tract of the land at the time the contract is made, do not operate on the improvements, and are only preferred to the extent of the value of the land at the time of making the contract. The above lien can not be enforced unless suit is commenced within six months after the last payment for labor or materials shall have become due and payable. Sub-contractors, mechanics, workmen and other persons furnishing any material, or performing any labor for a contractor as before specified, have a lien to the extent of the amount due the contractor at the time the following notice is served upon the owner of the land who made the contract:

To —, You are hereby notified, that I have been employed by—(here state whether to labor or furnish material, and substantially the nature of the demand) upon your (here state in general terms description and situation of building), and that I shall hold the (building, or as the case may be), and your interest in the ground, liable for the amount that may (is or may become) due me on account thereof. Signature, ——Date, ——

If there is a contract in writing between contractor and sub-contractor, a copy of it should be served with above notice, and said notice must be served within forty days from the completion of such sub-contract, if there is one; if not, then from the time payment should have been made to the person performing the labor or furnishing the material. If the owner is not a resident of the county, or can not be found therein, then the above notice must be filed with the clerk of the Circuit Court, with his fee, fifty cents, and a copy of said notice must be published in a newspaper published in the county, for four successive weeks.

When the owner or agent is notified as above, he can retain any money due the contractor sufficient to pay such claim; if more than one claim, and not enough to pay all, they are to be paid pro rata.

The owner has the right to demand in writing, a statement of the contractor, of what he owes for labor, etc., from time to time as the work progresses, and on his failure to comply, forfeits to the owner \$50 for every offense.

The liens referred to cover any and all estates, whether in fee for life, for years, or any other interest which the owner may have.

To enforce the lien of *sub-contractors*, suit must be commenced within *three months* from the time of the performance of the sub-contract, or during the work or furnishing materials.

Hotel, inn and boarding-house keepers, have a lien upon the baggage and other valuables of their guests or boarders, brought into such hotel, inn or boarding-house, by their guests or boarders, for the proper charges due from such guests or boarders for their accommodation, board and lodgings, and such extras as are furnished at their request.

Stable-keepers and other persons have a lien upon the horses, carriages and harness kept by them, for the proper charges due for the keeping thereof and expenses bestowed thereon at the request of the owner or the person having the possession of the same.

Agisters (persons who take care of cattle belonging to others), and persons keeping, yarding, feeding or pasturing domestic animals, shall have a lien upon the animals agistered, kept, yarded or fed, for the proper charges due for such service.

All persons who may furnish any railroad corporation in this state with fuel, ties, material, supplies or any other article or thing necessary for the construction, maintenance, operation or repair of its road by contract, or may perform work or labor on the same, is entitled to be paid as part of the current expenses of the road, and have a lien upon all its property. Sub-contractors or laborers have also a lien. The conditions and limitations both as to contractors and sub-contractors, are about the same as herein stated as to general liens.

# DEFINITION OF COMMERCIAL TERMS.

\$—— means dollars, being a contraction of U.S., which was formerly placed before any denomination of money, and meant, as it means now, United States Currency.

£ means pounds, English money.

@ stands for at or to. It for pound, and bbl. for barrel; \$\pi\$ for per or by the. Thus, Butter sells at 20@30c \$\pi\$ tb, and Flour at \$8@12 \$\pi\$ bbl.

% for per cent and # for number.

May 1.—Wheat sells at \$1.20@1.25, "seller June." Seller June

means that the person who sells the wheat has the privilege of delivering it at any time during the month of June.

Selling *short*, is contracting to deliver a certain amount of grain or stock, at a fixed price, within a certain length of time, when the seller has not the stock on hand. It is for the interest of the person selling "short," to depress the market as much as possible, in order that he may buy and fill his contract at a profit. Hence the "shorts" are termed "bears."

Buying *long*, is to contract to purchase a certain amount of grain or shares of stock at a fixed price, deliverable within a stipulated time, expecting to make a profit by the rise of prices. The "longs" are termed "bulls," as it is for their interest to "operate" so as to "toss" the prices upward as much as possible.

#### NOTES.

Form of note is legal, worded in the simplest way, so that the amount and time of payment are mentioned.

\$100. Chicago, Ill., Sept. 15, 1876.
Sixty days from date I promise to pay to E. F. Brown, or order, One Hundred dollars, for value received.

L. D. Lowry.

A note to be payable in any thing else than money needs only the facts substituted for money in the above form.

#### ORDERS.

Orders should be worded simply, thus:

Mr. F. H. Coats: Chicago, Sept. 15, 1876.
Please pay to H. Birdsall, Twenty-five dollars, and charge to
F. D. Silva.

### RECEIPTS.

Receipts should always state when received and what for, thus: \$100. Chicago, Sept. 15, 1876.

Received of J. W. Davis, One Hundred dollars, for services rendered in grading his lot in Fort Madison, on account.

THOMAS BRADY.

If receipt is in full it should be so stated.

# BILLS OF PURCHASE. .

W. N. Mason, Salem, Illinois, Sept. 15, 1876.

Bought of A. A. Graham.

4 Bushels of Seed Wheat, at \$1.50 - - - \$6.00

2 Seamless Sacks " .30 - - .60

Received payment, \$6.60

A. A. GRAHAM.

#### ARTICLES OF AGREEMENT.

An agreement is where one party promises to another to do a certain thing in a certain time for a stipulated sum. Good business men always reduce an agreement to writing, which nearly always saves misunderstandings and trouble. No particular form is necessary, but the facts must be clearly and explicitly stated, and there must, to make it valid, be a reasonable consideration.

#### GENERAL FORM OF AGREEMENT.

THIS AGREEMENT, made the Second day of October, 1876, between John Jones, of Aurora, County of Kane, State of Illinois, of the first part, and Thomas Whiteside, of the same place, of the second part—

WITNESSETH, that the said John Jones, in consideration of the agreement of the party of the second part, hereinafter contained, contracts and agrees to and with the said Thomas Whiteside, that he will deliver, in good and marketable condition, at the Village of Batavia, Ill., during the month of November, of this year, One Hundred Tons of Prairie Hay, in the following lots, and at the following specified times; namely, twenty-five tons by the seventh of November, twenty-five tons additional by the fourteenth of the month, twenty-five tons more by the twenty-first, and the entire one hundred tons to be all delivered by the thirtieth of November.

And the said Thomas Whiteside, in consideration of the prompt fulfillment of this contract, on the part of the party of the first part, contracts to and agrees with the said John Jones, to pay for said hay five dollars per ton, for each ton as soon as delivered.

In case of failure of agreement by either of the parties hereto, it is hereby stipulated and agreed that the party so failing shall pay to the other, One Hundred Dollars, as fixed and settled damages.

In witness whereof, we have hereunto set our hands the day and year first above written.

John Jones,

THOMAS WHITESIDE.

#### AGREEMENT WITH CLERK FOR SERVICES.

THIS AGREEMENT, made the first day of May, one thousand eight hundred and seventy-six, between Reuben Stone, of Chicago, County of Cook, State of Illinois, party of the first part, and George Barclay, of Englewood, County of Cook, State of Illinois, party of the second part—

WITNESSETH, that said George Barclay agrees faithfully and diligently to work as clerk and salesman for the said Reuben Stone, for and during the space of one year from the date hereof, should both live such length of time, without absenting himself from his occupation;

during which time he, the said Barclay, in the store of said Stone, of Chicago, will carefully and honestly attend, doing and performing all duties as clerk and salesman aforesaid, in accordance and in all respects as directed and desired by the said Stone.

In consideration of which services, so to be rendered by the said Barclay, the said Stone agrees to pay to said Barclay the annual sum of one thousand dollars, payable in twelve equal monthly payments, each upon the last day of each month; provided that all dues for days of absence from business by said Barclay, shall be deducted from the sum otherwise by the agreement due and payable by the said Stone to the said Barclay.

Witness our hands.

REUBEN STONE.
GEORGE BARCLAY.

### BILLS OF SALE.

A bill of sale is a written agreement to another party, for a consideration to convey his right and interest in the personal property. The purchaser must take actual possession of the property. Juries have power to determine upon the fairness or unfairness of a bill of sale.

#### COMMON FORM OF BILL OF SALE.

Know all Men by this instrument, that I, Louis Clay, of Princeton, Illinois, of the first part, for and in consideration of Five Hundred and Ten dollars, to me paid by John Floyd, of the same place, of the second part, the receipt whereof is hereby acknowledged, have sold, and by this instrument do convey unto the said Floyd, party of the second part, his executors, administrators, and assigns, my undivided half of ten acres of corn, now growing on the farm of Thomas Tyrrell, in the town above mentioned; one pair of horses, sixteen sheep, and five cows, belonging to me, and in my possession at the farm aforesaid; to have and to hold the same unto the party of the second part, his executors and assigns, forever. And I do, for myself and legal representatives, agree with the said party of the second part, and his legal representatives, to warrant and defend the sale of the afore-mentioned property and chattels unto the said party of the second part, and his legal representatives, against all and every person whatsoever.

In witness whereof, I have hereunto affixed my hand, this tenth day of October, one thousand eight hundred and seventy-six.

Louis Clay.

#### BONDS.

A bond is a written admission on the part of the maker in which he pledges a certain sum to another, at a certain time.

#### COMMON FORM OF BOND.

Know all Men by this instrument, that I, George Edgerton, of Watseka, Iroquois County, State of Illinois, am firmly bound unto Peter Kirchoff, of the place aforesaid, in the sum of five hundred dollars, to be paid to the said Peter Kirchoff, or his legal representatives; to which payment, to be made, I bind myself, or my legal representatives, by this instrument.

Sealed with my seal, and dated this second day of November, one thousand eight hundred and sixty-four.

The condition of this bond is such that if I, George Edgerton, my heirs, administrators, or executors, shall promptly pay the sum of two hundred and fifty dollars in three equal annual payments from the date hereof, with annual interest, then the above obligation to be of no effect; otherwise to be in full force and valid.

Sealed and delivered in

presence of

GEORGE EDGERTON. [L.S.]

WILLIAM TURNER.

### CHATTEL MORTGAGES.

A chattel mortgage is a mortgage on personal property for payment of a certain sum of money, to hold the property against debts of other creditors. The mortgage must describe the property, and must be acknowledged before a justice of the peace in the township or precinct where the mortgagee resides, and entered upon his docket, and must be recorded in the recorder's office of the county.

#### GENERAL FORM OF CHATTEL MORTGAGE.

THIS INDENTURE, made and entered into this first day of January, in the year of our Lord one thousand eight hundred and seventy-five, between Theodore Lottinville, of the town of Geneseo in the County of Henry, and State of Illinois, party of the first part, and Paul Henshaw, of the same town, county, and State, party of the second part.

Witnesseth, that the said party of the first part, for and in consideration of the sum of one thousand dollars, in hand paid, the receipt whereof is hereby acknowledged, does hereby grant, sell, convey, and confirm unto the said party of the second part, his heirs and assigns forever, all and singular the following described goods and chattels, to wit:

Two three-year old roan-colored horses, one Burdett organ, No. 987, one Brussels carpet, 15x20 feet in size, one marble-top center table, one Home Comfort cooking stove, No. 8, one black walnut bureau with mirror attached, one set of parlor chairs (six in number), upholstered in green rep, with lounge corresponding with same in style and color of upholstery, now in possession of said Lottinville, at No. 4 Prairie Ave., Geneseo, Ill.;

Together with all and singular, the appurtenances thereunto belonging, or in any wise appertaining; to have and to hold the above described goods and chattels, unto the said party of the second part, his heirs and assigns, forever.

Provided, always, and these presents are upon this express condition, that if the said Theodore Lottinville, his heirs, executors, administrators, or assigns, shall, on or before the first day of January, A.D., one thousand eight hundred and seventy-six, pay, or cause to be paid, to the said Paul Ranslow, or his lawful attorney or attorneys, heirs, executors, administrators, or assigns, the sum of One Thousand dollars, together with the interest that may accrue thereon, at the rate of ten per cent. per annum, from the first day of January, A.D. one thousand eight hundred and seventy-five, until paid, according to the tenor of one promissory note bearing even date herewith for the payment of said sum of money, that then and from thenceforth, these presents, and everything herein contained, shall cease, and be null and void, anything herein contained to the contrary notwithstanding.

Provided, also, that the said Theodore Lottinville may retain the possession of and have the use of said goods and chattels until the day of payment aforesaid; and also at his own expense, shall keep said goods and chattels; and also at the expiration of said time of payment, if said sum of money, together with the interest as aforesaid, shall not be paid, shall deliver up said goods and chattels, in good condition, to said Paul Ranslow, or his heirs, executors, administrators, or assigns.

And provided, also, that if default in payment as aforesaid, by said party of the first part, shall be made, or if said party of the second part shall at any time before said promissory note becomes due, feel himself unsafe or insecure, that then the said party of the second part, or his attorney, agent, assigns, or heirs, executors, or administrators, shall have the right to take possession of said goods and chattels, wherever they may or can be found, and sell the same at public or private sale, to the highest bidder for cash in hand, after giving ten days' notice of the time and place of said sale, together with a description of the goods and chattels to be sold, by at least four advertisements, posted up in public places in the vicinity where said sale is to take place, and proceed to make the sum of money and interest promised as aforesaid, together with all reasonable costs, charges, and expenses in so doing; and if there shall be any overplus, shall pay the same without delay to the said party of the first part, or his legal representatives.

In testimony whereof, the said party of the first part has hereunto set his hand and affixed his seal, the day and year first above written. Signed, sealed and delivered in

presence of Samuel J. Tilden.

THEODORE LOTTINVILLE. [L.S.]

### LEASE OF FARM AND BUILDINGS THEREON.

This Indenture, made this second day of June, 1875, between David Patton of the Town of Bisbee, State of Illinois, of the first part, and John Doyle of the same place, of the second part,

Witnesseth, that the said David Patton, for and in consideration of the covenants hereinafter mentioned and reserved, on the part of the said John Doyle, his executors, administrators, and assigns, to be paid, kept, and performed, hath let, and by these presents doth grant, demise, and let, unto the said John Doyle, his executors, administrators, and assigns, all that parcel of land situate in Bisbee aforesaid, bounded and described as follows, to wit:

# [Here describe the land.]

Together with all the appurtenances appertaining thereto. To have and to hold the said premises, with appurtenances thereto belonging, unto the said Doyle, his executors, administrators, and assigns, for the term of five years, from the first day of October next following, at a yearly rent of Six Hundred dollars, to be paid in equal payments, semi-annually, as long as said buildings are in good tenantable condition.

And the said Doyle, by these presents, covenants and agrees to pay all taxes and assessments, and keep in repair all hedges, ditches, rail, and other fences; (the said David Patton, his heirs, assigns and administrators, to furnish all timber, brick, tile, and other materials necessary for such repairs.)

Said Doyle further covenants and agrees to apply to said land, in a farmer-like manner, all manure and compost accumulating upon said farm, and cultivate all the arable land in a husbandlike manner, according to the usual custom among farmers in the neighborhood; he also agrees to trim the hedges at a seasonable time, preventing injury from cattle to such hedges, and to all fruit and other trees on the said premises. That he will seed down with clover and timothy seed twenty acres yearly of arable land, ploughing the same number of acres each Spring of land now in grass, and hitherto unbroken.

It is further agreed, that if the said Doyle shall fail to perform the whole or any one of the above mentioned covenants, then and in that case the said David Patton may declare this lease terminated, by giving three months' notice of the same, prior to the first of October of any year, and may distrain any part of the stock, goods, or chattels, or other property in possession of said Doyle, for sufficient to compensate for the non-performance of the above written covenants, the same to be determined, and amounts so to be paid to be determined, by three arbitrators, chosen as follows: Each of the parties to this instrument to choose one,

and the two so chosen to select a third; the decision of said arbitrators to be final.

In witness whereof, we have hereto set our hands and seals. Signed, sealed, and delivered

in presence of James Waldron.

DAVID PATTON. [L.S.]
JOHN DOYLE. [L.S.]

#### FORM OF LEASE OF A HOUSE.

This Instrument, made the first day of October, 1875, witnesseth that Amos Griest of Yorkville, County of Kendall, State of Illinois, hath rented from Aaron Young of Logansport aforesaid, the dwelling and lot No. 13 Ohio Street, situated in said City of Yorkville, for five years from the above date, at the yearly rental of Three Hundred dollars, payable monthly, on the first day of each month, in advance, at the residence of said Aaron Young.

At the expiration of said above mentioned term, the said Griest agrees to give the said Young peaceable possession of the said dwelling, in as good condition as when taken, ordinary wear and casualties excepted.

In witness whereof, we place our hands and seals the day and year aforesaid.

Signed, sealed and delivered

Amos Griest. [L.s.]

in presence of Nickolas Schutz,

AARON YOUNG. [L.S.]

Notary Public.

# LANDLORD'S AGREEMENT.

This certifies that I have let and rented, this first day of January, 1876, unto Jacob Schmidt, my house and lot, No. 15 Erie Street, in the City of Chicago, State of Illinois, and its appurtenances; he to have the free and uninterrupted occupation thereof for one year from this date, at the yearly rental of Two Hundred dollars, to be paid monthly in advance; rent to cease if destroyed by fire, or otherwise made untenantable.

PETER FUNK.

# TENANT'S AGREEMENT.

This certifies that I have hired and taken from Peter Funk, his house and lot, No. 15 Erie Street, in the City of Chicago, State of Illinois, with appurtenances thereto belonging, for one year, to commence this day, at a yearly rental of Two Hundred dollars, to be paid monthly in advance; unless said house becomes untenantable from fire or other causes, in which case rent ceases; and I further agree to give and yield said premises one year from this first day of January 1876, in as good condition as now, ordinary wear and damage by the elements excepted.

Given under my hand this day.

JACOB SCHMIDT.

#### NOTICE TO QUIT.

To F. W. ARLEN,

Sir: Please observe that the term of one year, for which the house and land, situated at No. 6 Indiana Street, and now occupied by you, were rented to you, expired on the first day of October, 1875, and as I desire to repossess said premises, you are hereby requested and required to vacate the same.

Respectfully Yours,

P. T. BARNUM.

LINCOLN, NEB., October 4, 1875.

# TENANT'S NOTICE OF LEAVING.

DEAR SIR:

The premises I now occupy as your tenant, at No. 6 Indiana Street, I shall vacate on the first day of November, 1875. You will please take notice accordingly.

Dated this tenth day of October, 1875. F. W. ARLEN. To P. T. BARNUM, Esq.

# REAL ESTATE MORTGAGE TO SECURE PAYMENT OF MONEY.

THIS INDENTURE, made this sixteenth day of May, in the year of our Lord, one thousand eight hundred and seventy-two, between William Stocker, of Peoria, County of Peoria, and State of Illinois, and Olla, his wife, party of the first part, and Edward Singer, party of the second part.

Whereas, the said party of the first part is justly indebted to the said party of the second part, in the sum of Two Thousand dollars, secured to be paid by two certain promissory notes (bearing even date herewith) the one due and payable at the Second National Bank in Peoria, Illinois, with interest, on the sixteenth day of May, in the year one thousand eight hundred and seventy-three; the other due and payable at the Second National Bank at Peoria, Ill., with interest, on the sixteenth day of May, in the year one thousand eight hundred and seventy-four.

Now, therefore, this indenture witnesseth, that the said party of the first part, for the better securing the payment of the money aforesaid, with interest thereon, according to the tenor and effect of the said two promissory notes above mentioned; and, also in consideration of the further sum of one dollar to them in hand paid by the said party of the second part, at the delivery of these presents, the receipt whereof is hereby acknowledged, have granted, bargained, sold, and conveyed, and by these presents do grant, bargain, sell, and convey, unto the said party of the second part, his heirs and assigns, forever, all that certain parcel of land, situate, etc.

[Describing the promises.]

To have and to hold the same, together with all and singular the Tenements, Hereditaments, Privileges and Appurtenances thereunto belonging or in any wise appertaining. And also, all the estate, interest, and claim whatsoever, in law as well as in equity which the party of the first part have in and to the premises hereby conveyed unto the said party of the second part, his heirs and assigns, and to their only proper use, benefit and behoof. And the said William Stocker, and Olla, his wife, party of the first part, hereby expressly waive, relinquish, release, and convey unto the said party of the second part, his heirs, executors, administrators, and assigns, all right, title, claim, interest, and benefit whatever, in and to the above described premises, and each and every part thereof, which is given by or results from all laws of this state pertaining to the exemption of homesteads.

Provided always, and these presents are upon this express condition, that if the said party of the first part, their heirs, executors, or administrators, shall well and truly pay, or cause to be paid, to the said party of the second part, his heirs, executors, administrators, or assigns, the aforesaid sums of money, with such interest thereon, at the time and in the manner specified in the above mentioned promissory notes, according to the true intent and meaning thereof, then in that case, these presents and every thing herein expressed, shall be absolutely null and void.

In witness whereof, the said party of the first part hereunto set their hands and seals the day and year first above written.

Signed, sealed and delivered in presence of

JAMES WHITEHEAD, FRED, SAMUELS, WILLIAM STOCKER. [L.S.]
OLLA STOCKER. [L.S.]

# WARRANTY DEED WITH COVENANTS.

THIS INDENTURE, made this sixth day of April, in the year of our Lord one thousand eight hundred and seventy-two, between Henry Best of Lawrence, County of Lawrence, State of Illinois, and Belle, his wife, of the first part, and Charles Pearson of the same place, of the second part,

Witnesseth, that the said party of the first part, for and in consideration of the sum of Six Thousand dollars in hand paid by the said party of the second part, the receipt whereof is hereby acknowledged, have granted, bargained, and sold, and by these presents do grant, bargain, and sell, unto the said party of the second part, his heirs and assigns, all the following described lot, piece, or parcel of land, situated in the City of Lawrence, in the County of Lawrence, and State of Illinois, to wit:

[Here describe the property.]

Together with all and singular the hereditaments and appurtenances thereunto belonging or in any wise appertaining, and the reversion and reversions, remainder and remainders, rents, issues, and profits thereof; and all the estate, right, title, interest, claim, and demand whatsoever, of the said party of the first part, either in law or equity, of, in, and to the



DWDame LANARK



above bargained premises, with the hereditaments and appurtenances. To have and to hold the said premises above bargained and described, with the appurtenances, unto the said party of the second part, his heirs and assigns, forever. And the said Henry Best, and Belle, his wife, parties of the first part, hereby expressly waive, release, and relinquish unto the said party of the second part, his heirs, executors, administrators, and assigns, all right, title, claim, interest, and benefit whatever, in and to the above described premises, and each and every part thereof, which is given by or results from all laws of this state pertaining to the exemption of homesteads.

And the said Henry Best, and Belle, his wife, party of the first part, for themselves and their heirs, executors, and administrators, do covenant, grant, bargain, and agree, to and with the said party of the second part, his heirs and assigns, that at the time of the ensealing and delivery of these presents they were well seized of the premises above conveyed, as of a good, sure, perfect, absolute, and indefeasible estate of inheritance in law, and in fee simple, and have good right, full power, and lawful authority to grant, bargain, sell, and convey the same, in manner and form aforesaid, and that the same are free and clear from all former and other grants, bargains, sales, liens, taxes, assessments, and encumbrances of what kind or nature soever; and the above bargained premises in the quiet and peaceable possession of the said party of the second part, his heirs and assigns, against all and every person or persons lawfully claiming or to claim the whole or any part thereof, the said party of the first part shall and will warrant and forever defend.

In testimony whereof, the said parties of the first part have hereunto set their hands and seals the day and year first above written.

Signed, sealed and delivered

in presence of Jerry Linklater.

HENRY BEST, [L.S.]
BELLE BEST. [L.S.]

#### QUIT-CLAIM DEED.

THIS INDENTURE, made the eighth day of June, in the year of our Lord one thousand eight hundred and seventy-four, between David Tour, of Plano, County of Kendall, State of Illinois, party of the first part, and Larry O'Brien, of the same place, party of the second part,

Witnesseth, that the said party of the first part, for and in consideration of Nine Hundred dollars in hand paid by the said party of the second part, the receipt whereof is hereby acknowledged, and the said party of the second part forever released and discharged therefrom, has remised, released, sold, conveyed, and quit-claimed, and by these presents does remise, release, sell, convey, and quit-claim, unto the said party of the second part, his heirs and assigns, forever, all the right, title, interest,

claim, and demand, which the said party of the first part has in and to the following described lot, piece, or parcel of land, to wit:

## [Here describe the land.]

To have and to hold the same, together with all and singular the appurtenances and privileges thereunto belonging, or in any wise thereunto appertaining, and all the estate, right, title, interest, and claim whatever, of the said party of the first part, either in law or equity, to the only proper use, benefit, and behoof of the said party of the second part, his heirs and assigns forever.

In witness whereof the said party of the first part hereunto set his hand and seal the day and year above written.

Signed, sealed and delivered

DAVID TOUR. [L.S.]

in presence of THOMAS ASHLEY.

The above forms of Deeds and Mortgage are such as have heretofore been generally used, but the following are much shorter, and are made equally valid by the laws of this state.

#### WARRANTY DEED.

The grantor (here insert name or names and place of residence), for and in consideration of (here insert consideration) in hand paid, conveys and warrants to (here insert the grantee's name or names) the following described real estate (here insert description), situated in the County of — in the State of Illinois.

Dated this —— day of —— A. D. 18——.

#### QUIT CLAIM DEED.

The grantor (here insert grantor's name or names and place of residence). for the consideration of (here insert consideration) convey and quit-claim to (here insert grantee's name or names) all interest in the following described real estate (here insert description), situated in the County of — in the State of Illinois.

Dated this —— day of —— A. D. 18——.

#### MORTGAGE.

The mortgagor (here insert name or names) mortgages and warrants to (here insert name or names of mortgagee or mortgagees), to secure the payment of (here recite the nature and amount of indebtedness, showing when due and the rate of interest, and whether secured by note or otherwise), the following described real estate (here insert description thereof), situated in the County of —— in the State of Illinois. Dated this —— day of —— A. D. 18——.

#### RELEASE.

KNOW ALL MEN by these presents, that I, Peter Ahlund, of Chicago, of the County of Cook, and State of Illinois, for and in consideration of One dollar, to me in hand paid, and for other good and valuable considerations, the receipt whereof is hereby confessed, do hereby grant, bargain, remise, convey, release, and quit-claim unto Joseph Carlin of Chicago, of the County of Cook, and State of Illinois, all the right, title, interest, claim, or demand whatsoever, I may have acquired in, through, or by a certain Indenture or Mortgage Deed, bearing date the second day of January, A. D. 1871, and recorded in the Recorder's office of said county, in book A of Deeds, page 46, to the premises therein described, and which said Deed was made to secure one certain promissory note, bearing even date with said deed, for the sum of Three Hundred dollars.

Witness my hand and seal, this second day of November, A. D. 1874.

Peter Ahlund. [L.s.]

State of Illinois, Cook County.

ss. I, George Saxton, a Notary Public in and for said county, in the state aforesaid, do hereby certify that Peter Ahlund, personally known to me as the same person whose name is subscribed to the foregoing Release, appeared before me this day in person, and acknowledged that he signed, sealed, and delivered the said instrument of writing as his free and voluntary act, for the uses and purposes therein set forth.

NOTARIAL SEAL.

Given under my hand and seal, this second day of November, A. D. 1874.

GEORGE SAXTON, N. P.

## GENERAL FORM OF WILL FOR REAL AND PERSONAL PROPERTY.

I, Charles Mansfield, of the Town of Salem, County of Jackson, State of Illinois, being aware of the uncertainty of life, and in failing health, but of sound mind and memory, do make and declare this to be my last will and testament, in manner following, to wit:

First. I give, devise and bequeath unto my oldest son, Sidney H. Mansfield, the sum of Two Thousand Dollars, of bank stock, now in the Third National Bank of Cincinnati, Ohio, and the farm owned by myself in the Town of Buskirk, consisting of one hundred and sixty acres, with all the houses, tenements, and improvements thereunto belonging; to have and to hold unto my said son, his heirs and assigns, forever.

Second. I give devise and bequeath to each of my daughters, Anna Louise Mansfield and Ida Clara Mansfield, each Two Thousand dollars in bank stock, in the Third National Bank of Cincinnati, Ohio, and also each one quarter section of land, owned by myself, situated in the Town of Lake, Illinois, and recorded in my name in the Recorder's office in the county where such land is located. The north one hundred and sixty acres of said half section is devised to my eldest daughter, Anna Louise.

Third. I give, devise and bequeath to my son, Frank Alfred Mansfield, Five shares of Railroad stock in the Baltimore and Ohio Railroad, and my one hundred and sixty acres of land and saw mill thereon, situated in Manistee, Michigan, with all the improvements and appurtenances thereunto belonging, which said real estate is recorded in my name in the county where situated.

Fourth. I give to my wife, Victoria Elizabeth Mansfield, all my household furniture, goods, chattels, and personal property, about my home, not hitherto disposed of, including Eight Thousand dollars of bank stock in the Third National Bank of Cincinnati, Ohio, Fifteen shares in the Baltimore and Ohio Railroad, and the free and unrestricted use, possession, and benefit of the home farm, so long as she may live, in lieu of dower, to which she is entitled by law; said farm being my present place of residence.

Fifth. I bequeath to my invalid father, Elijah H. Mansfield, the income from rents of my store building at 145 Jackson Street, Chicago, Illinois, during the term of his natural life. Said building and land therewith to revert to my said sons and daughters in equal proportion, upon the demise of my said father.

Sixth. It is also my will and desire that, at the death of my wife, Victoria Elizabeth Mansfield, or at any time when she may arrange to relinquish her life interest in the above mentioned homestead, the same may revert to my above named children, or to the lawful heirs of each.

And lastly. I nominate and appoint as executors of this my last will and testament, my wife, Victoria Elizabeth Mansfield, and my eldest son, Sidney H. Mansfield.

I further direct that my debts and necessary funeral expenses shall be paid from moneys now on deposit in the Savings Bank of Salem, the residue of such moneys to revert to my wife, Victoria Elizabeth Mansfield, for her use forever.

In witness whereof, I, Charles Mansfield, to this my last will and testament, have hereunto set my hand and seal, this fourth day of April, eighteen hundred and seventy-two.

Signed, sealed, and declared by Charles Mansfield, as and for his last will and testament, in the presence of us, who, at his request, and in his presence, and in the presence of each other, have subscribed our names hereunto as witnesses thereof.

PETER A. SCHENCK, Sycamore, Ills. Frank E. Dent, Salem, Ills.

CHARLES MANSFIELD. [L.S.]

#### CODICIL.

Whereas I, Charles Mansfield, did, on the fourth day of April, one thousand eight hundred and seventy-two, make my last will and testament, I do now, by this writing, add this codicil to my said will, to be taken as a part thereof.

Whereas, by the dispensation of Providence, my daughter, Anna Louise, has deceased November fifth, eighteen hundred and seventy-three, and whereas, a son has been born to me, which son is now christened Richard Albert Mansfield, I give and bequeath unto him my gold watch, and all right, interest, and title in lands and bank stock and chattels bequeathed to my deceased daughter, Anna Louise, in the body of this will.

In witness whereof, I hereunto place my hand and seal, this tenth day of March, eighteen hundred and seventy-five.

Signed, sealed, published, and declared to us by the testator, Charles Mansfield, as and for a codicil to be annexed to his last will and testament. And we, at his request, and in his presence, and in the presence of each other, have subscribed our names as witnesses thereto, at the date hereof.

FRANK E. DENT, Salem, Ills. JOHN C. SHAY, Salem, Ills.

CHARLES MANSFIELD. [L.S.]

#### CHURCH ORGANIZATIONS

May be legally made by electing or appointing, according to the usages or enstoms of the body of which it is a part, at any meeting held for that purpose, two or more of its members as trustees, wardens or vestrymen, and may adopt a corporate name. The chairman or secretary of such meeting shall, as soon as possible, make and file in the office of the recorder of deeds of the county, an affidavit substantially in the following form:

STATE OF ILLINOIS, Ss. County.

I, —, do solemnly swear (or affirm, as the case may be), that at a meeting of the members of the (here insert the name of the church, society or congregation as known before organization), held at (here insert place of meeting), in the County of —, and State of Illinois, on the — day of —, A.D. 18—, for that purpose, the following persons were elected (or appointed) [here insert their names] trustees, wardens, vestrymen, (or officers by whatever name they may choose to adopt, with powers similar to trustees) according to the rules and usages of such (church, society or congregation), and said ——

adopted as its corporate name (here insert name), and at said meeting this affiant acted as (chairman or secretary, as the case may be).

Subscribed and sworn to before me, this — day of — , A.D.

Name of Affiant — — —

which affidavit must be recorded by the recorder, and shall be, or a certified copy made by the recorder, received as evidence of such an incorporation.

No certificate of election after the first need be filed for record.

The term of office of the trustees and the general government of the society can be determined by the rules or by-laws adopted. Failure to elect trustees at the time provided does not work a dissolution, but the old trustees hold over. A trustee or trustees may be removed, in the same manner by the society as elections are held by a meeting called for that purpose. The property of the society vests in the corporation. The corporation may hold, or acquire by purchase or otherwise, land not exceeding ten acres, for the purpose of the society. The trustees have the care, custody and control of the property of the corporation, and can, when directed by the society, erect houses or improvements, and repair and alter the same, and may also when so directed by the society, mortgage, encumber, sell and convey any real or personal estate belonging to the corporation, and make all proper contracts in the name of such corporation. But they are prohibited by law from encumbering or interfering with any property so as to destroy the effect of any gift, grant, devise or bequest to the corporation; but such gifts, grants, devises or bequests, must in all cases be used so as to carry out the object intended by the persons making the same. Existing societies may organize in the manner herein set forth, and have all the advantages thereof.

## SUGGESTIONS TO THOSE PURCHASING BOOKS BY SUBSCRIPTION.

The business of publishing books by subscription having so often been brought into disrepute by agents making representations and declarations not authorized by the publisher; in order to prevent that as much as possible, and that there may be more general knowledge of the relation such agents bear to their principal, and the law governing such cases, the following statement is made:

A subscription is in the nature of a contract of mutual promises, by which the subscriber agrees to pay a certain sum for the work described; the consideration is concurrent that the publisher shall publish the book named, and deliver the same, for which the subscriber is to pay the price named. The nature and character of the work is described in the prospectus and by the sample shown. These should be carefully examined before subscribing, as they are the basis and consideration of the promise to pay, and not the too often exaggerated statements of the agent, who is merely employed to solicit subscriptions, for which he is usually paid a commission for each subscriber, and has no authority to change or alter the conditions upon which the subscriptions are authorized to be made by the publisher. Should the agent assume to agree to make the subscription conditional or modify or change the agreement of the publisher, as set out by prospectus and sample, in order to bind the principal, the subscriber should see that such conditions or changes are stated over or in connection with his signature, so that the publisher may have notice of the same.

All persons making contracts in reference to matters of this kind, or any other business, should remember that the law as to written contracts is, that they can not be varied, altered or rescinded verbally, but if done at all, must be done in writing. It is therefore important that all persons contemplating subscribing should distinctly understand that all talk before or after the subscription is made, is not admissible as evidence, and is no part of the contract.

Persons employed to solicit subscriptions are known to the trade as canvassers. They are agents appointed to do a particular business in a prescribed mode, and have no authority to do it in any other way to the prejudice of their principal, nor can they bind their principal in any other matter. They can not collect money, or agree that payment may be made in anything else but money. They can not extend the time of payment beyond the time of delivery, nor bind their principal for the payment of expenses incurred in their buisness.

It would save a great deal of trouble, and often serious loss, if persons, before signing their names to any subscription book, or any written instrument, would examine earefully what it is; if they can not read themselves, should call on some one disinterested who can.

# CONSTITUTION OF THE UNITED STATES OF AMERICA AND ITS AMENDMENTS.

We, the people of the United States, in order to form a more perfect union, establish justice, insure domestic tranquillity, provide for the common defense, promote the general welfare, and secure the blessings of liberty to ourselves and our posterity, do ordain and establish this Constitution for the United States of America.

#### ARTICLE I.

Section 1. All legislative powers herein granted shall be vested in a Congress of the United States, which shall consist of a Senate and

House of Representatives.

SEC. 2. The House of Representatives shall be composed of members chosen every second year by the people of the several states, and the electors in each state shall have the qualifications requisite for electors of the most numerous branch of the State Legislature.

No person shall be a representative who shall not have attained to the age of twenty-five years, and been seven years a citizen of the United States, and who shall not, when elected, be an inhabitant of that state in

which he shall be chosen.

Representatives and direct taxes shall be apportioned among the several states which may be included within this Union, according to their respective numbers, which shall be determined by adding to the whole number of free persons, including those bound to service for a term of years, and excluding Indians not taxed, three-fifths of all other persons. The actual enumeration shall be made within three years after the first meeting of the Congress of the United States, and within every subsequent term of ten years, in such manner as they shall by law direct. The number of Representatives shall not exceed one for every thirty thousand, but each state shall have at least one Representative; and until such enumeration shall be made the State of New Hampshire shall be entitled to choose three, Massachusetts eight, Rhode Island and Providence Plantations one, Connecticut five, New York six, New Jersey four, Pennsylvania eight, Delaware one, Maryland six, Virginia ten, North Carolina five, and Georgia three.

When vacancies happen in the representation from any state, the Executive authority thereof shall issue writs of election to fill such

vacancies.

The House of Representatives shall choose their Speaker and other

officers, and shall have the sole power of impeachment.

SEC. 3. The Senate of the United States shall be composed of two Senators from each state, chosen by the Legislature thereof for six years; and each Senator shall have one vote.

Immediately after they shall be assembled in consequence of the first election, they shall be divided as equally as may be into three classes. The seats of the Senators of the first class shall be vacated at the expira-

tion of the second year, of the second class at the expiration of the fourth year, and of the third class at the expiration of the sixth year, so that one-third may be chosen every second year; and if vacancies happen by resignation or otherwise, during the recess of the Legislature of any state, the Executive thereof may make temporary appointments until the next meeting of the Legislature, which shall then fill such vacancies.

No person shall be a Senator who shall not have attained to the age of thirty years and been nine years a citizen of the United States, and who shall not, when elected, be an inhabitant of that state for which he

shall be chosen.

The Vice-President of the United States shall be President of the

Senate, but shall have no vote unless they be equally divided.

The Senate shall choose their other officers, and also a President *protempore*, in the absence of the Vice-President, or when he shall exercise the office of President of the United States.

The Senate shall have the sole power to try all impeachments. When sitting for that purpose they shall be on oath or affirmation. When the President of the United States is tried the Chief Justice shall preside. And no person shall be convicted without the concurrence of two-thirds

of the members present.

Judgment, in cases of impeachment, shall not extend further than to removal from office, and disqualification to hold and enjoy any office of honor, trust, or profit under the United States; but the party convicted shall nevertheless be liable and subject to indictment, trial, judgment, and punishment according to law.

Sec. 4. The times, places and manner of holding elections for Senators and Representatives shall be prescribed in each state by the Legislature thereof; but the Congress may at any time by law make or alter

such regulations, except as to the places of choosing Senators.

The Congress shall assemble at least once in every year, and such meeting shall be on the first Monday in December, unless they shall by

law appoint a different day.

Sec. 5. Each house shall be the judge of the election, returns, and qualifications of its own members, and a majority of each shall constitute a quorum to do business; but a smaller number may adjourn from day to day, and may be authorized to compel the attendance of absent members in such manner and under such penalties as each house may provide.

Each house may determine the rules of its proceedings, punish its members for disorderly behavior, and, with the concurrence of two-thirds,

expel a member.

Each house shall keep a journal of its proceedings, and from time to time publish the same, excepting such parts as may, in their judgment, require secrecy; and the yeas and nays of the members of either house on any question shall, at the desire of one-fifth of those present, be entered on the journal.

Neither house, during the session of Congress, shall, without the consent of the other, adjourn for more than three days, nor to any other

place than that in which the two houses shall be sitting.

Sec. 6. The Senators and Representatives shall receive a compensation for their services, to be ascertained by law, and paid out of the treasury of the United States. They shall in all cases, except treason,

felony, and breach of the peace, be privileged from arrest during their attendance at the session of their respective houses, and in going to and returning from the same; and for any speech or debate in either house

they shall not be questioned in any other place.

No Senator or Representative shall, during the time for which he was elected, be appointed to any civil office under the authority of the United States, which shall have been created, or the emoluments whereof shall have been increased during such time; and no person holding any office under the United States, shall be a member of either house during his continuance in office.

SEC. 7. All bills for raising revenue shall originate in the House of Representatives; but the Senate may propose or concur with amendments

as on other bills.

Every bill which shall have passed the House of Representatives and the Senate, shall, before it becomes a law, be presented to the President the United States; if he approve he shall sign it; but if not he shall return it, with his objections, to that house in which it shall have originated, who shall enter the objections at large on their journal, and proceed to reconsider it. If, after such reconsideration two-thirds of that house shall agree to pass the bill, it shall be sent, together with the objections, to the other house, by which it shall likewise be reconsidered, and if approved by two-thirds of that house, it shall become a law. But in all such cases the votes of both houses shall be determined by yeas and nays, and the names of the persons voting for and against the bill shall be entered on the journal of each house respectively. If any bill shall not be returned by the President within ten days (Sundays excepted), after it shall have been presented to him, the same shall be a law, in like manner as if he had signed it, unless the Congress, by their adjournment, prevent its return, in which ease it shall not be a law.

Every order, resolution, or vote to which the concurrence of the Senate and House of Representatives may be necessary (except on a question of adjournment), shall be presented to the President of the United States, and before the same shall take effect shall be approved by him, or, being disapproved by him, shall be re-passed by two-thirds of the Senate and House of Representatives, according to the rules and lim-

itations prescribed in the ease of a bill.

Sec. 8. The Congress shall have power—

To lay and collect taxes, duties, imposts and excises, to pay the debts, and provide for the common defense and general welfare of the United States; but all duties, imposts, and excises shall be uniform throughout the United States;

To borrow money on the credit of the United States;

To regulate commerce with foreign nations, and among the several States, and with the Indian tribes;

To establish a uniform rule of naturalization, and uniform laws on

the subject of bankruptcies throughout the United States;

To coin money, regulate the value thereof, and of foreign coin, and fix the standard of weights and measures;

To provide for the punishment of counterfeiting the securities and current coin of the United States;

To establish post offices and post roads;

To promote the progress of sciences and useful arts, by securing, for limited times, to authors and inventors, the exclusive right to their respective writings and discoveries;

To constitute tribunals inferior to the Supreme Court;

To define and punish piracies and felonies committed on the high seas, and offenses against the law of nations;

To declare war, grant letters of marque and reprisal, and make rules

concerning captures on land and water;

To raise and support armies, but no appropriation of money to that use shall be for a longer term than two years;

To provide and maintain a navy;

To make rules for the government and regulation of the land and naval forces;

To provide for calling forth the militia to execute the laws of the

Union, suppress insurrections, and repel invasions;

To provide for organizing, arming and disciplining the militia, and for governing such part of them as may be employed in the service of the United States, reserving to the states respectively the appointment of the officers, and the authority of training the militia according to the disci-

pline prescribed by Congress;

To exercise legislation in all cases whatsoever over such district (not exceeding ten miles square) as may, by cession of particular states, and the acceptance of Congress, become the seat of the government of the United States, and to exercise like authority over all places purchased by the consent of the Legislature of the state in which the same shall be, for the erection of forts, magazines, arsenals, dock yards, and other needful buildings; and

To make all laws which shall be necessary and proper for carrying into execution the foregoing powers, and all other powers vested by this Constitution in the government of the United States, or in any depart-

ment or officer thereof.

SEC. 9. The migration or importation of such persons as any of the states now existing shall think proper to admit, shall not be prohibited by the Congress prior to the year one thousand eight hundred and eight, but a tax or duty may be imposed on such importation, not exceeding ten dollars for each person.

The privilege of the writ of habeas corpus shall not be suspended, unless when in cases of rebellion or invasion the public safety may

require it.

No bill of attainder or ex post facto law shall be passed.

No capitation or other direct tax, shall be laid, unless in proportion to the census or enumeration hereinbefore directed to be taken.

No tax or duty shall be laid on articles exported from any state.

No preference shall be given by any regulation of commerce or revenue to the ports of one state over those of another; nor shall vessels bound to or from one state be obliged to enter, clear, or pay duties in another.

No money shall be drawn from the Treasury, but in consequence of appropriations made by law; and a regular statement and account of the receipts and expeditures of all public money shall be published from time to time.

No title of nobility shall be granted by the United States: and no person holding any office of profit or trust under them, shall, without the consent of the Congress, accept of any present, emolument, office, or title

of any kind whatever, from any king, prince, or foreign state.

Sec. 10. No state shall enter into any treaty, alliance, or confederation; grant letters of marque and reprisal; coin money; emit bills of credit; make anything but gold and silver coin a tender in payment of debts; pass any bill of attainder, ex post facto law, or law impairing the obligation of contracts, or grant any title of nobility.

No state shall, without the consent of the Congress, lay any imposts or duties on imports or exports, except what may be absolutely necessary for executing its inspection laws, and the net produce of all duties and imposts laid by any state on imports or exports, shall be for the use of the Treasury of the United States; and all such laws shall be subject to the

revision and control of the Congress.

No state shall, without the consent of Congress, lay any duty on tonnage, keep troops or ships of war in time of peace, enter into any agreement or compact with another state, or with a foreign power, or engage in war, unless actually invaded, or in such imminent danger as will not admit of delay.

#### ARTICLE II.

SECTION 1. The Executive power shall be vested in a President of the United States of America. He shall hold his office during the term of four years, and, together with the Vice-President chosen for the same term, be elected as follows:

Each state shall appoint, in such manner as the Legislature thereof may direct, a number of Electors, equal to the whole number of Senators and Representatives to which the state may be entitled in the Congress; but no Senator or Representative, or person holding an office of trust or

profit under the United States, shall be appointed an Elector.

[\*The Electors shall meet in their respective states, and vote by ballot for two persons, of whom one at least shall not be an inhabitant of the same state with themselves. And they shall make a list of all the persons voted for, and of the number of votes for each; which list they shall sign and certify, and transmit, sealed, to the seat of the government of the United States, directed to the President of the Senate. The President of the Senate shall, in the presence of the Senate and House of Representatives, open all the certificates, and the votes shall then be counted. The person having the greatest number of votes shall be the President, if such number be a majority of the whole number of Electors appointed; and if there be more than one who have such majority, and have an equal number of votes, then the House of Representatives shall immediately choose by ballot one of them for President; and if no person have a majority, then from the five highest on the list the said House shall in like manner choose the President. But in choosing the President, the vote shall be taken by states, the representation from each state having one vote; a quorum for this purpose shall consist of a member or members from two-thirds of the states, and a majority of all the states shall be necessary to a choice. In every case, after the choice of the President,

<sup>\*</sup>This clause between, brackets has been superseded and annulled by the Twelfth amendment.

the person having the greatest number of votes of the Electors shall be the Vice-President. But if there should remain two or more who have equal votes, the Senate shall choose from them by ballot the Vice-President.

The Congress may determine the time of choosing the Electors, and the day on which they shall give their votes; which day shall be the same

throughout the United States.

No person except a natural born citizen, or a citizen of the United States at the time of the adoption of this Constitution, shall be eligible to the office of President; neither shall any person be eligible to that office who shall not have attained the age of thirty-five years, and been

fourteen years a resident within the United States.

In ease of the removal of the President from office, or of his death, resignation, or inability to discharge the powers and duties of the said office, the same shall devolve on the Vice-President, and the Congress may by law provide for the case of removal, death, resignation, or inability, both of the President and Vice-President, declaring what officer shall then act as President, and such officer shall act accordingly, until the disability be removed, or a President shall be elected.

The President shall, at stated times, receive for his services a compensation which shall neither be increased nor diminished during the period for which he shall have been elected, and he shall not receive within that period any other emolument from the United States or any of

them.

Before he enters on the execution of his office, he shall take the fol-

lowing oath or affirmation:

"I do solemnly swear (or affirm) that I will faithfully execute the office of President of the United States, and will, to the best of my ability, preserve, protect, and defend the Constitution of the United States."

SEC. 2. The President shall be commander in chief of the army and navy of the United States, and of the militia of the several states, when called into the actual service of the United States; he may require the opinion, in writing, of the principal officer in each of the executive departments, upon any subject relating to the duties of their respective offices, and he shall have power to grant reprieves and pardon for offenses

against the United States, except in cases of impeachment.

He shall have power, by and with the advice and consent of the Senate, to make treaties, provided two-thirds of the Senators present concur; and he shall nominate, and by and with the advice of the Senate, shall appoint ambassadors, other public ministers and consuls, judges of the Supreme Court, and all other officers of the United States whose appointments are not herein otherwise provided for, and which shall be established by law; but the Congress may by law vest the appointment of such inferior officers as they think proper in the President alone, in the courts of law, or in the heads of departments.

The President shall have power to fill up all vacancies that may happen during the recess of the Senate, by granting commissions which

shall expire at the end of their next session.

Sec. 3. He shall from time to time give to the Congress information of the state of the Union, and recommend to their consideration such measures as he shall judge necessary and expedient; he may on extraordinary

occasions convene both houses, or either of them, and in case of disagreement between them, with respect to the time of adjournment, he may adjourn them to such time as he shall think proper; he shall receive ambassadors and other public ministers; he shall take care that the laws be faithfully executed, and shall commission all the officers of the United States.

SEC. 4. The President, Vice-President, and all civil officers of the United States, shall be removed from office on impeachment for, and conviction of, treason, bribery, or other high crimes and misdemeanors.

#### ARTICLE III.

SECTION I. The judicial power of the United States shall be vested in one Supreme Court, and such inferior courts as the Congress may from time to time ordain and establish. The Judges, both of the Supreme and inferior courts, shall hold their offices during good behavior, and shall, at stated times, receive for their services a compensation, which shall not be

diminished during their continuance in office.

SEC. 2. The judicial power shall extend to all cases, in law and equity, arising under this Constitution, the laws of the United States, and treaties made, or which shall be made, under their authority; to all cases affecting ambassadors, other public ministers, and consuls; to all cases of admiralty and maritime jurisdiction; to controversies to which the United States shall be a party; to controversies between two or more states; between a state and citizens of another state; between citizens of different states; between citizens of the same state claiming lands under grants of different states, and between a state or the citizens thereof, and foreign states, citizens, or subjects.

In all cases affecting ambassadors, other public ministers, and consuls, and those in which a state shall be a party, the Supreme Court shall have

original jurisdiction.

In all the other cases before mentioned, the Supreme Court shall have appellate jurisdiction, both as to law and fact, with such exceptions

and under such regulations as the Congress shall make.

The trial of all crimes, except in cases of impeachment, shall be by jury; and such trial shall be held in the state where the said crimes shall have been committed; but when not committed within any state, the trial shall be at such place or places as the Congress may by law have directed.

SEC. 3. Treason against the United States shall consist only in levying war against them, or in adhering to their enemies, giving them aid and comfort. No person shall be convicted of treason unless on the testimony of two witnesses to the same overtact, or on confession in open court.

The Congress shall have power to declare the punishment of treason, but no attainder of treason shall work corruption of blood, or forfeiture, except during the life of the person attainted.

#### ARTICLE IV.

Section 1. Full faith and credit shall be given in each state to the public acts, records, and judicial proceedings of every other state. And

the Congress may, by general laws, prescribe the manner in which such acts, records, and proceedings shall be proved, and the effect thereof.

SEC. 2. The citizens of each state shall be entitled to all privileges

and immunities of citizens in the several states.

A person charged in any state with treason, felony, or other crime, who shall flee from justice and be found in another state, shall, on demand of the executive authority of the state from which he fled, be delivered up, to be removed to the state having jurisdiction of the crime.

No person held to service or labor in one state, under the laws thereof escaping into another, shall, in consequence of any law or regulation therein, be discharged from such service or labor, but shall be delivered up on the claim of the party to whom such service or labor may be due.

SEC. 3. New states may be admitted by the Congress into this Union; but no new state shall be formed or erected within the jurisdiction of any other state; nor any state be formed by the junction of two or more states, or parts of states, without the consent of the Legislatures of the states concerned, as well as of the Congress.

The Congress shall have power to dispose of and make all needful rules and regulations respecting the territory or other property belonging to the United States; and nothing in this Constitution shall be so construed as to prejudice any claims of the United States or of any particular state.

SEC. 4. The United States shall guarantee to every state in this Union a republican form of government, and shall protect each of them against invasion, and on application of the Legislature, or of the Executive (when the Legislature can not be convened), against domestic violence.

#### ARTICLE V.

The Congress, whenever two-thirds of both houses shall deem it necessary, shall propose amendments to this Constitution, or, on the application of the Legislatures of two-thirds of the several states, shall call a convention for proposing amendments, which, in either ease, shall be valid to all intents and purposes as part of this Constitution, when ratified by the Legislatures of three fourths of the several states, or by conventions in three-fourths thereof, as the one or the other mode of ratification may be proposed by the Congress. Provided that no amendment which may be made prior to the year one thousand eight hundred and eight shall in any manner affect the first and fourth clauses in the ninth section of the first article; and that no state, without its consent, shall be deprived of its equal suffrage in the Senate.

#### ARTICLE VI.

All debts contracted and engagements entered into before the adoption of this Constitution shall be as valid against the United States under this Constitution as under the Confederation.

This Constitution, and the laws of the United States which shall be made in pursuance thereof, and all treaties made, or which shall be made, under the authority of the United States, shall be the supreme law of the land; and the Judges in every state shall be bound thereby, anything in the Constitution or laws of any state to the contrary notwithstanding.

The Senators and Representatives before mentioned, and the mem-

bers of the several state Legislatures, and all executive and judicial officers, both of the United States and of the several states, shall be bound by oath or affirmation to support this Constitution; but no religious test shall ever be required as a qualification to any office or public trust under the United States.

#### ARTICLE VII.

The ratification of the Conventions of nine states shall be sufficient for the establishment of this Constitution between the states so ratifying the same.

Don'e in convention by the unanimous consent of the states present, the seventeenth day of September, in the year of our Lord one thousand seven hundred and eighty-seven, and of the independence of the United States of America the twelfth. In witness whereof we have hereunto subscribed our names.

GEO. WASHINGTON,
President and Deputy from Virginia.

New Hampshire.
John Langdon,
Nicholas Gilman.

Massachusetts.
NATHANIEL GORHAM,
RUFUS KING.

Connecticut. Wm. Sam'l Johnson, Roger Sherman.

New York.
ALEXANDER HAMILTON.

New Jersey.
WIL. LIVINGSTON,
WM. PATERSON,
DAVID BREARLEY,
JONA. DAYTON.

Pennsylvania.
B. Franklin,
Robt. Morris,
Thos. Fitzsimons,
James Wilson,
Thos. Mifflin,
Geo. Clymer,
Jared Ingersoll,
Gouv. Morris.

Delaware.
Geo. Read,
John Dickinson,
Jaco. Broom,
Gunning Bedford, Jr.,
Richard Bassett.

Maryland.

JAMES M'HENRY,

DANL. CARROLL,

DAN. OF ST. THOS. JENIFER.

Virginia. John Blair, James Madison, Jr.

North Carolina. Wm. Blount, Hu. Williamson, Rich'd Dobbs Spaight.

South Carolina.
J. RUTLEDGE,
CHARLES PINCKNEY,
CHAS. COTESWORTH PINCKNEY,
PIERCE BUTLER.

Georgia. William Few, Abr. Baldwin.

WILLIAM JACKSON, Secretary.



Mr. CARROLL



# ARTICLES IN ADDITION TO AND AMENDATORY OF THE CONSTITUTION OF THE UNITED STATES OF AMERICA.

Proposed by Congress and ratified by the Legislatures of the several states, pursuant to the fifth article of the original Constitution.

#### ARTICLE I.

Congress shall make no law respecting an establishment of religion, or prohibiting the free exercise thereof; or abridging the freedom of speech, or of the press; or the right of the people peaceably to assemble, and to petition the Government for a redress of grievances.

#### ARTICLE II.

A well regulated militia being necessary to the security of a free state, the right of the people to keep and bear arms shall not be infringed.

#### ARTICLE III.

No soldier shall, in time of peace, be quartered in any house without the consent of the owner, nor in time of war but in a manner to be prescribed by law.

#### ARTICLE IV.

The right of the people to be secure in their persons, houses, papers, and effects against unreasonable searches and seizures, shall not be violated; and no warrants shall issue but upon probable cause, supported by oath or affirmation, and particularly describing the place to be searched and the persons or things to be seized.

#### ARTICLE V.

No person shall be held to answer for a capital or otherwise infamous crime, unless on a presentment or indictment of a Grand Jury, except in cases arising in the land or naval forces, or in the militia when in actual service in time of war or public danger; nor shall any person be subject for the same offense to be twice put in jeopardy of life or limb; nor shall be compelled in any criminal case to be a witness against himself, nor be deprived of life, liberty, or property, without due process of law; nor shall private property be taken for public use, without just compensation.

#### ARTICLE VI.

In all criminal prosecutions, the accused shall enjoy the right to a speedy and public trial, by an impartial jury of the state and district wherein the crime shall have been committed, which district shall have been previously ascertained by law, and to be informed of the nature and cause of the accusation; to be confronted with the witnesses against him; to have compulsory process for obtaining witnesses in his favor; and to have the assistance of counsel for his defense.

#### ARTICLE VII.

In suits at common law, where the value in controversy shall exceed twenty dollars, the right of trial by jury shall be preserved, and no fact tried by a jury shall be otherwise re-examined in any court of the United States than according to the rules of the common law.

#### ARTICLE VIII.

Excessive bail shall not be required, nor excessive fines imposed, nor cruel and unusual punishments inflicted.

#### ARTICLE IX.

The enumeration, in the Constitution, of certain rights, shall not be construed to deny or disparage others retained by the people.

#### ARTICLE X.

The powers not delegated to the United States by the Constitution, nor prohibited by it to the states, are reserved to the states respectively, or to the people.

ARTICLE XI.

The judicial power of the United States shall not be construed to extend to any suit in law or equity commenced or prosecuted against one of the United States by citizens of another state, or by citizens or subjects of any foreign state.

#### ARTICLE XII.

The Electors shall meet in their respective states and vote by ballot for President and Vice-President, one of whom, at least, shall not be an inhabitant of the same state with themselves; they shall name in their ballots the person to be voted for as president, and in distinct ballots the person voted for as Vice-President, and they shall make distinct lists of all persons voted for as President, and of all persons voted for as Vice-President, and of the number of votes for each, which list they shall sign and certify, and transmit sealed to the seat of the government of the United States, directed to the President of the Senate. The President of the Senate shall, in presence of the Senate and House of Representatives, open all the certificates, and the votes shall then be counted. The person having the greatest number of votes for President shall be the President, if such number be a majority of the whole number of Electors appointed; and if no person have such majority, then from the persons having the highest number not exceeding three on the list of those voted for as President, the House of Representatives shall choose immediately, by ballot, the President. But in choosing the President, the votes shall be taken by States, the representation from each state having one vote; a quorum for this purpose shall consist of a member or members from twothirds of the states, and a majority of all the states shall be necessary to a choice. And if the House of Representatives shall not choose a President whenever the right of choice shall devolve upon them, before the fourth day of March next following, then the Vice-President shall act as President, as in the case of the death or other constitutional disability of the President. The person having the greatest number of votes as Vice-President, shall be the Vice-President, if such number be the majority of the whole number of electors appointed, and if no person have a majority then from the two highest numbers on the list, the Senate shall choose the Vice-President; a quorum for the purpose shall consist of two-thirds of the whole number of Senators, and a majority of the whole number shall be necessary to a choice. But no person constitutionally ineligible to the office of President shall be eligible to that of Vice-President of the United States.

#### ARTICLE XIII.

SECTION 1. Neither slavery nor involuntary servitude, except as a punishment for crime, whereof the party shall have been duly convicted, shall exist within the United States, or any place subject to their jurisdiction.

SEC. 2. Congress shall have power to enforce this article by appropriate legislation.

#### ARTICLE XIV.

SECTION 1. All persons born or naturalized in the United States and subject to the jurisdiction thereof, are citizens of the United States, and of the state wherein they reside. No state shall make or enforce any law which shall abridge the privileges or immunities of citizens of the United States; nor shall any state deprive any person of life, liberty, or property, without due process of law, nor deny to any person within its jurisdiction

the equal protection of the laws.

SEC. 2. Representatives shall be appointed among the several states according to their respective numbers, counting the whole number of persons in each state, excluding Indians not taxed; but when the right to vote at any election for the choice of Electors for President and Vice-President of the United States, Representatives in Congress, the executive and judicial officers of a state, or the members of the Legislature thereof, is denied to any of the male inhabitants of such state, being twenty-one years of age and citizens of the United States, or in any way abridged except for participation in rebellion or other crimes, the basis of representation therein shall be reduced in the proportion which the number of such male citizens shall bear to the whole number of male citizens twenty-one years of age in such state.

SEC. 3. No person shall be a Senator or Representative in Congress, or Elector of President and Vice-President, or hold any office, civil or military, under the United States, or under any state, who, having previously taken an oath as a Member of Congress, or as an officer of the United States, or as a member of any state Legislature, or as an executive-or judicial officer of any state to support the Constitution of the United States, shall have engaged in insurrection or rebellion against the same, or given aid or comfort to the enemies thereof. But Congress may,

by a vote of two-thirds of each house, remove such disability.

SEC. 4. The validity of the public debt of the United States authorized by law, including debts incurred for payment of pensions and bounties for services in suppressing insurrection or rebellion, shall not be questioned. But neither the United States nor any state shall pay any debt or obligation incurred in the aid of insurrection or rebellion against the United States, or any loss or emancipation of any slave, but such debts. obligations, and claims shall be held illegal and void.

SEC. 5. The Congress shall have power to enforce, by appropriate legislation, the provisions of this act.

#### ARTICLE XV.

SECTION 1. The right of citizens of the United States to vote shall not be denied or abridged by the United States, or by any state, on account of race, color, or previous condition of servitude.

SEC. 2. Congress shall have power to enforce this article by appro-

priate legislation.

#### ELECTORS OF PRESIDENT AND VICE-PRESIDENT.

NOVEMBER 7, 1876.

COUNTIES.	Hayes and Wheeler, Republican.	Tilden and Hendricks, Democrat.	Greenback, Smith, Prohibition	Ann-Secret Societies.	COUNTIES.	Hayes and Wheeler, Republican.	Tilden and Hendricks, Democrat.		Prohibition, Anti-Secret Societies,
Adams	49531	63081	41  17 .	1	Livingston	3550	2134	11701.	3
Alexander	1219	1280			Logan	2788	2595	37 .	16
Bond	1520	1142	17		Macon	3120	2782	268	16
Boone	1965	363			Macoupin Madison	3567 4554	4076 4730	114 39	
Burean	944 3719	$\frac{1495}{2218}$		ïi	Marion	2009	2444		1
Calhoun	441	900	140 2		Marshall	1553	1430	135	i
Carroll	2231	918	111 1	3	Mason	1566	1939	86 20 .	3
Cass	1209	1618	74 7.		Massac	1231	793	20 .	
Champaign	4530	3103	604	1	McDonough	2952	2811	347 .	
Christian	2501	3287 2197	$\begin{bmatrix} 207 & 1 \\ 236 & \dots \end{bmatrix}$	6 9	McHenry	3465 6363	1874 4410	34.	8 7
Clark	1814 1416	1541			Menard	1115	1657	518	0 1
Clinton	1329	1989			Mercer	2209	1428	901.	3
Coles	2957	2822	102		Monroe	845	1651	71.	
Cook	36548	39240	277		Montgomery	2486	3013	201	
Crawford	1355 1145	1643 1407	38 129	•••	Morgan	$\begin{array}{r} 3069 \\ 1245 \end{array}$	3174 1672	$\begin{vmatrix} 109 \\ 28 \end{vmatrix}$ .	3
De Kalb	3679	1413	65		Ogle	3833	1921	104	8
De Witt	1928	1174	746 10	3	Peoria	4665	5443		
Douglas	1631	1357	94		Pope	1319	800	5 .	
DuPage	2129	1276	25	8	Perry	1541	1383	48	
Edgar Edwards	$\frac{2715}{970}$	2883 466		• • •	Piatt Pike	1807 3055	$\frac{1316}{4040}$	117 35	i 4
Effingham	1145	2265	61	•••	Pulaski	1043	772		
Fayete	1881	2421	57		Putnam	646	459	141.	
Fora	1601	742	204		Randolph	2357	2589	2 55	
Franklin	966	1302	391		Richland Rock Island	$\begin{vmatrix} 1410 \\ 3912 \end{vmatrix}$	1552 2838	27.	• • • • • • • • • • • • • • • • • • • •
FultonGallatin	4187	4669 1140	89	1	Saline	980	1081	641	
Greene	1695	3160	282 2	9	Sangamon	4851	5847	29 .	
Grundy	1996	1142	1081		Schuyler	1522	1804	115	
Hamilton	627	1433	770	4	Scott	910 2069	1269	182	
Hancock	3496	4207 611	134	• • • •	Shelby	1140	3553 786	341 . 96 .	• • • • • • • • • • • • • • • • • • • •
HardinHenderson	330 1315	1015	134	***	St. Clair	4708	5891		i
Henry	4177	1928	340 4	6	Stephenson	3198	2758	26 .	3
Iroquois	3768	2578	249 14	1	Tazewell	2850	3171	44	2 2
Jackson	2040	2071			Union	978	2155	3.	
Jasper	1040	1000	CAC	•••	Vermilion Wabash	4372 650	3031 936	288 207	
Jefferson	$\frac{1346}{1345}$	1667 2166			Warren	2795	1984	138	::: i
Jo Daviess	2907	2276	140 2	3	Washington	1911	1671	39 .	
Johnson	1367	893	61		Wayne	1570	1751	482 .	
Kane	5398	2850	172	5	White	1297	2066	469 . 133	4
Kankakee	2627	1363	$\frac{26}{309}$	2	Whiteside	$\frac{3851}{4770}$	2131 3999	CHM	8 1
Kendall	$\frac{1869}{5235}$	$\frac{524}{2632}$	309	1	Williamson	1672	1644	411.	
Lake	2619	1647	55	1	Winnebago	4505	1568	70	13 2
La Salle	6277	6001	514	15	Woodford	1733	2105	237	1 4
Lawrence	1198	1329	100 2	6	Total	045050	050000	10051 1	20 157
Lee	3087	2080	100 2	0 1	Total	275958	2570991	10991 1	30/13/

## PRACTICAL RULES FOR EVERY DAY USE.

How to find the gain or loss per cent. when the cost and selling price are given.

RULE.—Find the difference between the cost and selling price, which will be the gain or loss.

Annex two ciphers to the gain or loss, and divide it by the cost price; the result will be the gain or loss per cent.

How to change gold into currency.

RULE.—Multiply the given sum of gold by the price of gold.

How to change currency into gold.

Divide the amount in currency by the price of gold.

How to find each partner's share of the gain or loss in a copartnership business.

RULE.—Divide the whole gain or loss by the entire stock, the quotient will be the gain or loss per cent.

Multiply each partner's stock by this per cent., the result will be each one's share of the gain or loss.

How to find gross and not weight and price of hogs.

A short and simple method for finding the net weight, or price of hogs, when the gross weight or price is given, and vice versa.

NOTE.—It is generally assumed that the gross weight of Hogs diminished by I-5 or 20 per cent, of itself gives the net weight, and the net weight increased by ½ or 25 per cent, of itself equals the gross weight.

To find the net weight or gross price.

Multiply the given number by .8 (tenths.)

To find the gross weight or net price.

Divide the given number by .8 (tenths.)

How to find the capacity of a granary, bin, or wagon-bed.

RULE.—Multiply (by short method) the number of cubic feet by 6308, and point off one decimal place—the result will be the correct answer in bushels and tenths of a bushel.

For only an approximate answer, multiply the cubic feet by 8, and point off one decimal place.

How to find the contents of a corn-crib.

Rule.—Multiply the number of cubic feet by 54, short method, or

by  $4\frac{1}{2}$  ordinary method, and point off one decimal place—the result will be the answer in bushels.

Note.—In estimating corn in the ear, the quality and the time it has been cribbed must be taken into consideration, since corn will shrink considerably during the Winter and Spring. This rule generally holds good for corn measured at the time it is cribbed, provided it is sound and clean.

How to find the contents of a cistern or tank.

RULE.—Multiply the square of the mean diameter by the depth (all in feet) and this product by 5681 (short method), and point off ONE decimal place—the result will be the contents in barrels of 31½ gallons.

How to find the contents of a barrel or cask.

RULE.—Under the square of the mean diameter, write the length (all in inches) in REVERSED order, so that its UNITS will fall under the TENS; multiply by short method, and this product again by 430; point off one decimal place, and the result will be the answer in wine gallons.

How to measure boards.

RULE.—Multiply the length (in feet) by the width (in inches) and divide the product by 12—the result will be the contents in square feet.

How to measure scantlings, joists, planks, sills, etc.

RULE.—Multiply the width, the thickness, and the length together (the width and thickness in inches, and the length in feet), and divide the product by 12—the result will be square feet.

How to find the number of acres in a body of land.

Rule.—Multiply the length by the width (in rods), and divide the product by 160 (carrying the division to 2 decimal places if there is a remainder); the result will be the answer in acres and hundredths.

When the opposite sides of a piece of land are of unequal length, add them together and take one-half for the mean length or width.

How to find the number of square yards in a floor or wall.

RULE.—Multiply the length by the width or height (in feet), and divide the product by 9, the result will be square yards.

How to find the number of bricks required in a building.

Rule.—Multiply the number of cubic feet by 22½.

The number of cubic feet is found by multiplying the length, height and thickness (in feet) together.

Bricks are usually made 8 inches long, 4 inches wide, and two inches thick; hence, it requires 27 bricks to make a cubic foot without mortar, but it is generally assumed that the mortar fills 1-6 of the space.

How to find the number of shingles required in a roof.

Rule.—Multiply the number of square feet in the roof by 8, if the shingles are exposed  $4\frac{1}{2}$  inches, or by 7 1-5 if exposed 5 inches.

To find the number of square feet, multiply the length of the roof by twice the length of the rafters.

To find the length of the rafters, at ONE-FOURTH pitch, multiply the width of the building by .56 (hundredths); at ONE-THIRD pitch, by .6 (tenths); at TWO-FIFTHS pitch, by .64 (hundredths); at ONE-HALF pitch, by .71 (hundredths). This gives the length of the rafters from the apex to the end of the wall, and whatever they are to project must be taken into consideration.

Note.—By  $\frac{1}{2}$  or  $\frac{1}{2}$  pitch is meant that the apex or comb of the roof is to be  $\frac{1}{2}$  or  $\frac{1}{2}$  the width of the building higher than the walls or base of the rafters.

How to reckon the cost of hay.

RULE.—Multiply the number of pounds by half the price per ton, and remove the decimal point three places to the left.

How to measure grain.

RULE.—Level the grain; ascertain the space it occupies in cubic feet; multiply the number of cubic feet by 8, and point off one place to the left.

Note.—Exactness requires the addition to every three hundred bushels of one extra bushel.

The foregoing rule may be used for finding the number of gallons, by multiplying the number of bushels by 8.

If the corn in the box is in the ear, divide the answer by 2, to find the number of bushels of shelled corn, because it requires 2 bushels of ear corn to make 1 of shelled corn.

Rapid rules for measuring land without instruments.

In measuring land, the first thing to ascertain is the contents of any given plot in square yards; then, given the number of yards, find out the number of rods and acres.

The most ancient and simplest measure of distance is a step. Now, an ordinary-sized man can train himself to cover one yard at a stride, on the average, with sufficient accuracy for ordinary purposes.

To make use of this means of measuring distances, it is essential to walk in a straight line; to do this, fix the eye on two objects in a line straight ahead, one comparatively near, the other remote; and, in walking, keep these objects constantly in line.

Farmers and others by adopting the following simple and ingenious contrivance, may always carry with them the scale to construct a correct yard measure.

Take a foot rule, and commencing at the base of the little finger of the left hand, mark the quarters of the foot on the outer borders of the left arm, pricking in the marks with indelible ink.

To find how many rods in length will make an acre, the width being given. Rule.—Divide 160 by the width, and the quotient will be the answer.

How to find the number of acres in any plot of land, the number of rods being given.

RULE.—Divide the number of rods by 8, multiply the quotient by 5, and remove the decimal point two places to the left.

The diameter being given, to find the circumference.

RULE.—Multiply the diameter by 3 1-7.

How to find the diameter, when the circumference is given.

Rule.—Divide the circumference by 3 1-7.

To find how many solid feet a round stick of timber of the same thickness throughout will contain when squared.

RULE.—Square half the diameter in inches, multiply by 2, multiply by the length in feet, and divide the product by 144.

General rule for measuring timber, to find the solid contents in feet.

Rule.—Multiply the depth in inches by the breadth in inches, and then multiply by the length in feet, and divide by 144.

To find the number of feet of timber in trees with the bark on.

RULE.—Multiply the square of one-fifth of the circumference in inches, by twice the length, in feet, and divide by 144. Deduct 1-10 to 1-15 according to the thickness of the bark.

Howard's new rule for computing interest.

RULE.—The reciprocal of the rate is the time for which the interest on any sum of money will be shown by simply removing the decimal point two places to the left; for ten times that time, remove the point one place to the left; for 1-10 of the same time, remove the point three places to the left.

Increase or diminish the results to suit the time given.

Note.—The reciprocal of the rate is found by inverting the rate; thus 3 per cent. per month, inverted, becomes  $\frac{1}{2}$  of a month, or 10 days.

When the rate is expressed by one figure, always write it thus: 3-1, three ones.

Rule for converting English into American currency.

Multiply the pounds, with the shillings and pence stated in decimals, by 400 plus the premium in fourths, and divide the product by 90.

#### U. S. GOVERNMENT LAND MEASURE.

A township—36 sections each a mile square.

A section—640 acres.

A quarter section, half a mile square—160 acres.

An eighth section, half a mile long, north and south, and a quarter of a mile wide—80 acres.

A sixteenth section, a quarter of a mile square—40 acres.

The sections are all numbered 1 to 36, commencing at the north-east corner.

The sections are divided into quarters, which are named by the cardinal points. The quarters are divided in the same way. The description of a forty acre lot would read: The south half of the west half of the south-west quarter of section 1 in township 24, north of range 7 west, or as the case might be; and sometimes will fall short and sometimes overrun the number of acres it is supposed to contain.

The nautical mile is 795 4-5 feet longer than the common mile.

#### SURVEYORS' MEASURE.

7 92-100 inches	nak	e 1 link.
25 links	66	1 rod.
4 rods	46	1 chain.
80 chains.	66	1 mile.

Note.—A chain is 100 links, equal to 4 rods or 66 feet.

Shoemakers formerly used a subdivision of the inch called a barley-corn; three of which made an inch.

Horses are measured directly over the fore feet, and the standard of measure is four inches—called a hand.

In Biblical and other old measurements, the term span is sometimes used, which is a length of nine inches.

The sacred cubit of the Jews was 24.024 inches in length.

The common cubit of the Jews was 21.704 inches in length.

A pace is equal to a yard or 36 inches.

A fathom is equal to 6 feet.

A league is three miles, but its length is variable, for it is strictly speaking a nautical term, and should be three geographical miles, equal to 3.45 statute miles, but when used on land, three statute miles are said to be a league.

In cloth measure an aune is equal to 1½ yards, or 45 inches.

An Amsterdam ell is equal to 26.796 inches.

A Trieste ell is equal to 25.284 inches.

A Brabant ell is equal to 27.116 inches.

#### HOW TO KEEP ACCOUNTS.

Every farmer and mechanic, whether he does much or little business, should keep a record of his transactions in a clear and systematic manner. For the benefit of those who have not had the opportunity of acquiring a primary knowledge of the principles of book-keeping, we here present a simple form of keeping accounts which is easily comprehended, and well adapted to record the business transactions of farmers, mechanics and laborers.

1875	A. H. JACKSON.	Dr.	Cr.
	0 To 7 bushels Wheatat \$1.25 7 By shoeing span of Horses 4 To 14 bushels Oatsat \$ .45 4 To 5 lbs. Butterat .25	6 30	\$2 50
" ]	8 By new Harrow 8 By sharpening 2 Plows 3 By new Double-Tree		18 00 40 2 25
April May	7 To Cow and Calf 9 To half ton of Hay 9 By Cash 6 By repairing Corn-Planter	6 25	25 00 4 75
July	To one Sow with Pigs.  4 By Cash, to balance account.	-17 50	35 15 \$88 05
187	5. CASSA MASON.	Dr.	Cr.
" %	1 By 3 days' labor	$\begin{vmatrix} 86 & 00 \\ 8 & 10 \end{vmatrix}$	
May	1 By 1 month's Labor		25 00
June 1	1 To Cash 9 By 8 days' Mowingat \$1.50	10 00	12 00
June July July Aug.	1	2 7 5 2 7 6	12 00 18 00 9 00

#### INTEREST TABLE.

A SIMPLE RULE FOR ACCURATELY COMPUTING INTEREST AT ANY GIVEN PER CENT. FOR ANY LENGTH OF TIME,

Multiply the principal (amount of money at interest) by the time reduced to days; then divide this product by the quotient obtained by dividing 360 (the number of days in the interest year) by the per cent. of interest, and the quotient thus obtained will be the required interest.

ILLUSTRATION.

Require the interest of \$462.50 for one month and eighteen days at 6 per cent. An interest month is \$0 days; one month and eighteen days equal 48 days. \$462.50 multiplied by .48 gives \$222.0000; 360 divided by 6 (the per cent, of interest) gives 60, and \$222.0000 divided by 60 w.ll give you the exact interest, which is \$3.70. If the rate of interest in the above example were 12 per cent., we would divide the \$222.0000 by 30 6)360 (because \$60 divided by 12 gives 30); if 4 per cent., we would divide by 90; if 8 per cent., by 45; and in like manner for any other per cent.

Solution. \$462.50 .48

 $\frac{360}{60} \right) \underbrace{\frac{370000}{185000}}_{\substack{3222.0000(\$3.70)\\180}}$ 

 $\frac{420}{420}$ 

#### MISCELLANEOUS TABLE.

12 units, or things, 1 Dozen. 196 pounds, 1 Barrel of Flour. 24 sheets of paper. 1 Quire. 200 pounds, 1 Barrel of Pott. 20 quires paper I Ream. 20 things, 1 Score. 56 pounds, 1 Firkin of Butter. 4 ft. wide, 4 ft. high, and 8 ft. long, 1 Cord Wood.

## NAMES OF THE STATES OF THE UNION, AND THEIR SIGNIFICATIONS.

Virginia.—The oldest of the States, was so called in honor of Queen Elizabeth, the "Virgin Queen," in whose reign Sir Walter Raleigh made his first attempt to colonize that region.

Florida.—Ponce de Leon landed on the coast of Florida on Easter Sunday, and called the country in commemoration of the day, which was the Pasqua Florida of the Spaniards, or "Feast of Flowers."

Louisiana was called after Louis the Fourteenth, who at one time owned that section of the country.

Alabama was so named by the Indians, and signifies "Here we Rest."

Mississippi is likewise an Indian name, meaning "Long River."

Arkansas, from Kansas, the Indian word for "smoky water." Its prefix was really are, the French word for "bow."

The Carolinas were originally one tract, and were called "Carolana," after Charles the Ninth of France.

Georgia owes its name to George the Second of England, who first established a colony there in 1732.

Tennessee is the Indian name for the "River of the Bend," i.e., the Mississippi which forms its western boundary.

Kentucky is the Indian name for "at the head of the river."

Ohio means "beautiful;" Iowa, "drowsy ones;" Minnesota, "cloudy water," and Wisconsin, "wild-rushing channel."

Illinois is derived from the Indian word illini, men, and the French suffix ois, together signifying "tribe of men."

Michigan was called by the name given the lake, fish-weir, which was so styled from its fancied resemblance to a fish trap.

Missouri is from the Indian word "muddy," which more properly applies to the river that flows through it.

Oregon owes its Indian name also to its principal river.

Cortes named California.

Massachusetts is the Indian for "The country around the great hills."

Connecticut, from the Indian Quon-ch-ta-Cut, signifying "Long River."

Maryland, after Henrietta Maria, Queen of Charles the First, of England.

New York was named by the Duke of York.

Pennsylvania means "Penn's woods," and was so called after William. Penn, its orignal owner.

Delaware after Lord De La Ware.

New Jersey, so called in honor of Sir George Carteret, who was Governor of the Island of Jersey, in the British Channel.

Maine was called after the province of Maine in France, in compliment of Queen Henrietta of England, who owned that province.

Vermont, from the French word Vert Mont, signifying Green Mountain.

New Hampshire, from Hampshire county in England. It was formerly called Laconia.

The little State of *Rhode Island* owes its name to the Island of Rhodes in the Mediterranean, which domain it is said to greatly resemble.

Texas is the American word for the Mexican name by which all that section of the country was called before it was ceded to the United States.

## POPULATION OF THE UNITED STATES.

UNITED STATES	
STATES AND TERRITORIES.	Total Population.
STATES AND TERRITORIES.  Alabama. Arkansas. California Connecticut Delaware. Florida. Georgia. Illinois. Indiana. lowa. Kansas. Kentucky. Louislana Malne. Maryland Massaschusetts. Michigan. Michigan. Minesota. Mississippi. Mississippi. Missouri Nebraska. Nevala. New Hampshire. New Hersey. North Carolina Ohlo. Oregon. Pennsylvania Rhode Island South Carolina Ohlo. Oregon. Pexas. Vermont. Virginia. West Virginia. Wisconsii	996, 992 434, 471 560,247 560,247 587,454 125,015 187,748 1,184,109 2,539,891 1,184,109 2,539,891 1,20,915 626,915 780,894 1,457,351 1,184,059 42,491 3,183,000 906,096 42,491 3,183,000 906,096 4382,759 1,711,361 2,665,260 906,096 1,255,520 1,713,61 1,73,53 1,74,73,74 1,74 1
Utah Washington Wyoming	86,786 23,955 9,118
Wyoming Total Territories	442,730
Total United States	38,555,983

## POPULATION OF FIFTY PRINCIPAL CITIES.

I KINOH KE OTTE	
CITIES.	Aggregate Population.
New York, N. Y. Philadelphia, Pa. Brooklyn, N. Y. St. Louis, Mo. Chicago, Ill	942,292 674,022 396,099 310,864
Chicago, Ill Baltimore, Md Boston, Mass Chicannati, Ohio New Orleans, La.	298.977 $267,354$ $250,526$ $216,239$ $191,418$
San Francisco, Cal. Bulfalo, X Y. Washington, D. C. Newark, N. J. Louisville, Ky.	$ \begin{array}{c} 149,473 \\ 117,714 \\ 109,199 \\ 105,059 \\ 100,753 \end{array} $
Cieveland, Onio. Pittsburg, Pa Jersey City, N. J Detroit, Mich. Milwankea Wis	$92.829 \\ 86.076 \\ 82.546 \\ 79.577 \\ 71.440$
Albany, N. Y. Providence, R. I. Rochester, N. Y. Allegheny, Pa. Richmond, Va. Vew Hayer, Conn	69,422 68,904 62,386 53,180 51,038 50,840
New Haven, Conn Chrifeston, S.C. Indianapolis, Ind. Troy, N. Y. Syracuse, N. Y. Worcester, Mass.	48,956 48,244 46,465 43,051 41,105 40,928
Lowell, Mass.  Memphis, Tenn Cambridge, Mass.  Hartford, Conn. Scranton, Pa.  Reading, Pa.	40,226 39,634 37,180 35,092
Reading, Pa. Paterson, N. J. Kansas City, Mo. Mobile, Ala. Toledo, Ohio Portland, Me.	31,384
Columbus, Ohio. Wilmington, Del. Dayton, Ohio. Lawrence, Mass. Utica, N. Y. Charlestown, Mass.	28,921 28,804 28,323
Savannah, Ga. Lynn. Mass. Fall River, Mass.	28,235 28,233 26,766

## POPULATION OF THE UNITED STATES.

				-					
	Area in	Popul	ATION	Miles		Area in	Popul	ATION.	Miles
STATES AND	square			R. R.	STATES AND	square			R. R.
TERRITORIES.	Miles.	1870.	1875.	1872.	TERRITORIES.	Miles.	1870.	1875.	1872.
Stales.				1	States.				
Alabama	50,722	996,992			Pennsylvania	46,000	3,521,791		5,113
Arkansas	52,198	484,471		25	Rhode Island	1,306	217,353	258,239	136
California	188.981	560,247			South Carolina	29,385	705,606	925,145	1.201
Connecticut	4 674	537,454		820	Tennessee	45,600	1.258,520		1.520
Delaware	2,120	125,015		227	Texas	237,504	818,579		865
Florida	5 1,268	187,748		466	Vermont	10,212	330.551		675
Georgia	58,000	1,184,109		2,108	Virginia	40,904	1,225,163		1.490
Illinois	55,410	2,539,891		5,904	West Virginia	23,000	-142.014		485
Indiana	33,809	1.680.637		3.529	Wisconsin	53,924	1.054.670		1,725
Iowa	55.045	1.191.792	1,350,544	3.160			-,,,,,,,,,,,,,,,,,,,,,,,,,,,,,,,,,,,,,,	-110.3011.00	
Kansas	81.318	364.399	528,349		Total States	1.950.171	38.113.253	1	59,587
Kentucky	37,600	1.321.011		1.123		-,,,,,,,,,,,,,,,,,,,,,,,,,,,,,,,,,,,,,,	30,210,200		00,00.
Louisiana	41,346	726,915			Territories.				
Maine	31,776	626,915			Arizona	113,916	9.658		
Maryland	11,184	780,894		820	Colorado	104,500			
Massachusetts		1,457,351	1 651 919		Dakota	147,490	1.1 181		900
Michigan*		1.184.059			Dist, of Columbia.	60	191 700		*
Minnesota	83,531	439.706	598.429		Idaho,	90.932	1.1 000		
Mississippi	47,156		000,400	990	Montana	143.776	90.505		
Missouri	65 350	1,721,295		2,580	New Mexico	121.201	01.974		
Nebraska	75.995	123,993	246.280		Utah	80.056	06 800		375
Nevada	112.090	42.491	52,540	593	Washington				919
New Hampshire.		318 300	52,540	790			25,955		498
New Jersey			1 000 500		Wyoming	95,107	9,118		490
New York		1 900,090	1,026,502	1,200	Total Territories.	005 000	449 700		1.005
North Carolina.	47,000	4.382,759	4,705,208		1 otal Lerritories.	965,032	442,730		1,265
	90,704	1,071,361							
Ohio	99,964	2,665,260			I	0.011 000	00 000		00.000
Oregon			١		Aggregate of U.S				
* Last Censu	is of Mic	chigan tak	en in 187-	1.	* Included in t	he Railro	ad Mileage	of Marylan	nd.

## PRINCIPAL COUNTRIES OF THE WORLD;

## POPULATION AND AREA.

COUNTRIES.	Population.	Date of Census.	Area in Square Miles.	Inhabitants to Square Mile,	CAPITALS.	Population.
China . British Empire . Russia . United States with Alaska . France . Austria and Hungary . Japan . Great Britain and Ireland . German Empire . Italy . Spain . Brazil . Turkey . Mexico . Sweden and Norway . Persia . Belgium . Bavaria . Portugal . Holland . eew Grenada . Chii . Switzerland .	446,500 000 226,817,108 81,925,490 38,925,600 35,904,400 31,817,100 29,906,092 27,438,921 16,642,000 10,000,000 11,648,000 9,173,000 9,173,000 5,921,500 5,9	1871 1871 1870 1866 1869 1871 1871 1871 1871 1871 1870 1870 1870	3.741.846 4.677.432 8.003.778 2.003.884 2.04.091 240.348 124.348 124.315 160.207 118.847 195.775 3.253.029 672.621 11.373 29.292 34.494 12.680 357.157 13.6860 15.992 471.838	119.3 48.6 10.2 7.78 178.7 178.7 149.4 232.8 262.3 187. 230.9 85. 24.4 20. 7.8 441.5 155.9 115.8 290.9 8.4 151.1 166.9 151.1	Pekin. London. St. Petersburg. Washington Paris. Vienna Yeddo. London Berlin Rome. Madrid Rio Janeiro. Constantinople Mexico Stockholm Teheran Brussels. Munich Lisbon. Hague. Bogota. Santiago. Berne.	314,100 169,500 224,063 90,100 45,000 115,400 36,000 160,100
Bolivia. Argentine Republic. Wurtemburg Denmark. Venezuela Baden. Greece Gnatemala Ecuador Paragnay. Hesse Liberia. San Salvador. Hayti. Nicaragna Uruguay. Houduras San Domingo Costa Rica. Hawaii.	136,000	1869 1871 1870 1871 1871 1871 1871 1871 1871	497.321 871.848 7.543 14.753 368.228 5,912 19,353 40,879 218,928 63.787 2,969 9,576 7,335 10,205 58,171 66,722 47,092 17,827 21,505 7,633	4.1.241.4 241.4 120.9 4.2 247. 75.3 28.9 15.6 277. 74.9 81.8 56. 6.5 7.46 7.7	Chuquisaca. Buenos Ayres. Stuttgart Copenhagen. Copenhagen. Carlaruhe Athens. Guatemala Quito Asuncion. Darmstadt Monrovia Sal Salvador Port an Prince. Managua. Moufe V deo. Comayagua San Domingo. San Jose. Honolulu	30.000 3,000 15,000 20,000 10,000 44,500 12,000 20,000 2,000

## POPULATION OF ILLINOIS,

### By Counties.

	AGOREGATE.							
COUNTIES.	1870.	1860.	1850.	1840.	1830.	1820.		
	0							
Adams	56362	41323	26508	14476	2186			
Alexander	10564	4707	2484	3313	1390	626		
Bond	13152	9815	6144	5060	3124	2931		
Boone	12942	11678	7624	1705				
Brown	12205	9938	7198	4183				
Bureau	32415	26426	1488	3067				
Calhoun	6562	5144	3231	1741	1090			
Carroll	16705	11733	4586	1023				
Cass	11580	11325	7253	2981				
Champaign	-32737	14629	2649	1475				
Christian	20363	10492	3203	1878				
Clark	18719	14987	9532	7453	3940			
Clay	15875	9336	4289	3228	755			
Clinton	16285	10941	5139	3718				
Coles	25235	14203	9335	9616				
Cook	349966	144954	43385	10201				
						*23		
Crawford	13889	11551	7135	4422		2999		
Cumberland	12223 23265	19086	3718	760				
De Kalb	14768	10820	7540					
De Witt	13484	7140	5002	3247				
Douglas	16685	14701	9290	3535				
Du Page	21450	16925	10692	8225	4071			
EdgarEdwards	7565	5454	3524	3070				
Effingham	15653	7816	3799	1675		3444		
Fayette	19638	11189	8075	6328				
Ford	9103	1979	00/3		2,04			
Franklin	12652	9393	5681	3682	4083	1763		
Fulton	38291	33338	22508	13142				
Gallatin	11134	8055	5448	10760	7405	3155		
Greene	20277	16093	12429	11951				
Grundy	14938	10379	3023					
Hamilton	13014	9915	6362	3945	2616			
Hancock	35935	29061	14652	9946				
Hardin	5113	3759	2887	1378				
Henderson	12582	9501	4612					
Henry	35506	20660	3807	1260				
Iroquois	25782	12325	4149	1695				
Jackson	19634	9589		3566		1542		
Jasper	11234	8364	3220			60.		
Jefferson	17864	12965	8109			691		
Jersey	15054 27820	12051	7354 18604	4535 6180				
Jo Daviess Johnson	11248	27325 9342	4114	1		843		
Kane	39091	30062	16703	6501	1590	043		
Kankakee.	24352	15412	20/03	0501				
Kendall	12399	13074	7730					
Knox	39522	28663	13279	7060				
Lake	21014	18257	14226					
La Salle	60792	48332	17815	9348				
Lawrence	12533	9214	6121	7092				
Lee	27171	17651	5:292	2035				
Livingston	31471	11637	1553	759	<b></b> -			
Logan	23053			2333				
-	1		1	1		1		

## POPULATION OF ILLINOIS—CONCLUDED.

	AGGREGATE.					
COUNTIES.	1870.	1860.	1850.	1840.	1830.	1820.
Macon	26481	13738	3988	3039	1122	
Macoupin	32726	24602	12355	7926	1990	
Madison	44131	31251	20441	14433	6221	13550
Marion	20622	12739	6720	4742	2125	
Marshall	16950	13437	5180	1849		
Mason	16184	10931	5921			
Massac	9581	6213	4002			
McDonough	26500	20060	7616	5308	(b)	
McHenry	23762	22089	14978	2578		
McLean	53988	28772	10163	6565		
Menard	11735	9584	6349	4431		
Mercer	18769	15042	5246	2352	26	
	,-,		, ,			*21
Monroe	12982	12832	7679	4481	2000	1516
Montgomery	25314	13979	6277	4490	2953	
Morgan	28463	22112	16064	19547		
Moultrie	10385	6385	3234			
Ogle	27492	22888	10020	3479		
Peoria	47540	36601	17547	6153	(c)	
Perry	13723	9552	5278	3222	1215	
Piatt	10953	6127	1606			
Pike	30768	27249	18819	11728	2396	
Pope	11437	6742	3975	4094	3316	2610
Pulaski	8752	3943	2265			
Putnam	6280	5587	3924	2131	c1310	
Randolph	20859	17205	11079	7944	4429	3492
Richland	12803	9711	4012			
Rock Island	29783	21005	6937	2610		
Saline	12714	9331	5588			
Sangamon	46352	32274	19228	14716	12960	
Schuyler	17419	14684	10573	6972	<i>b</i> 2959	
Scott	10530	9069	7914			
Shelby	25476	14613	7807	6659		
Stark	10751	9004	3710	1573		
						*5
St. Clair	51068	37694	20180	13631	7078	5248
Stephenson	30608	25112	11666	2800		
Tazewell	27903	21470	12052	7221	4716	
Union	16518	11181	7615	5524	3239	2362
Vermilion	30388	19800	11492	9303	5836	
Wabash	8841	7313	4690	4240		
Warren	23174	18336	8176	6739		
Washington	17599	13731	6953	4810	1675	1517
Wayne	19758	12223	6825	5133	2553	1114
White	16846	12403	8925	7919	6091	
Whitesides	27503	18737	5361	2514		
Will	43013	29321	16703	10167		
Williamson	17329	12205	7216	4457		
Winnebago	29301	24491	11773	4609		
Woodford	18956	13282	4415			
						4
TP-4 1			0	6-0-	~~~	*49
Total	2539891	1711951	851470	476183	157415	55162

### PRODUCTIONS OF AGRICULTURE, STATE OF ILLINOIS, BY COUNTIES.—1870.

	Improved Land.	WoodPud	Other un- improved	Spring Wheat.	Winter Wheat,	Dvo	Indian	Oats.
JOUNTIES.				Thurshot.		Rye.	Corn.	
Total	19 329 952	5.061.578	1 491 331	10 133 207	Bushels.  19 995 198	2 456 578	129.921.395	42.780.851
Adams	1 007 004	110 506	19,370	16,191	947.616	20,989	1,452,905	759.074
Adams Alexander Bond Boone	13.836 145.045 137,307 57,062 398.611 37,684	17.761 42,613			42,658	30	244,220 1,064.052	21,627 $461,097$
Bond	145,045	42,613 29,886	1,915	241.042 113.062	368.525	6,240 35,871 4,742	1,064.052	461,097
Boone Brown Bureau Calhoun Carroll Cass Champaign Christian	137,307 57,069	29,850 35,491	25 608	241,042 13,276 465,236 75 418,073 12,165 102,577 18,360	117 502	4.742	466,985 337,769	579,127 70,853
Bureau	398,611	41,866 63,443	15.803 2,754 33,302	465,236	117.505 724 221,298		337,769 3,030.404	987,426
Calhoun	37.684	63.443	2,754	419 073	221,298 260	186	234,041 1,367 965	26,234 775,100
Carroll	186,864 92,902	33 463	6 604	12.165	127.054	2.772	1.146.980	168.784
Champaign	419.368 241,472	16,789	58,502	102.577	$\begin{array}{c} 127.054 \\ 123.091 \end{array}$	43,811 186 25,721 2,772 45,752 10,722 7,308 3,221 1,619	1,146,980 3,924,720 1,883,336	168,784 721,375 383,821
Christian	241,472	19,803	19,173 5,420	18,360	504,041	7 308	614,582	212,628
Clay	118.594 146.922 150,177	80,612	5,225		85.737	3,221	-1.019.9941	269,945
Clinton	150,177	16,789 19,803 102,201 80,612 48,868	5,225 8,722 3,274 17,337 27,185	1,894 500	0.40,000	1,619	813.257	446,324 315.954
Coles	208,337 348,824	45,214 19,635	17.337	2,651 144,296	154.485	8,825 20,171	2,133,111 570,427 581,964	1.584.225
Crawford	105,505 75,342 334,502	78,350	27,185	60 550	4,904 212,924 84,697	15.4971	581,964	1,584,225 136,255
Cumberland	75,342	40,334	5,604	398,059	84,697 190	14,798	403.075 1,023,849	171,880
DeWitt	168.539	78,350 40,334 17,722 29,548	6,551 17,633	106,493!	11,695	21,018 $11.540$	1,311,635	171,880 1,087,074 216,756
Douglas	168,539 147,633 164,874	11,897	11010	7,683 106,096	65,461	11 540 9,017	1,311,635 $1,680,225$	225.074
DuPage	164,874	17,243 66,803	3.851 14,282	13 283	947 360	7,532 37,508	$\frac{331,981}{2107615}$	860,809
Edwards	265,458 58,912	57,585	830	10 200	122,703	528	2,107,615 352,371 620,247	290,679 129,152
Effingham	58,912 120,343	57,585 56,330	26,206	77	195,716	528 19.759	620, 247	386.073
Fayette	187,196			42.571	351,310	25.328 11,577	962,525 565,671	497,395 154,589
Franklin	141,228 80,749 228,132	2,996 3,994 123.823	63,976 86,710	42,571 365 193,669	247,360 122,703 195,716 351,310 1,008 111,324	9.195	565,671 653,209 1,508,763	222,426
Fulton	228,132 49,572	123.823	4,076 2,565	193,669	220,500	131,711	1,508,763 509,491	261,390 27,164
Garlann	175,408	93.242	29,653		83,093 577,400	415	1.051.313	64,029
Grundy	193,999	6,256	4,505	21,700	577,400 150	4.930	295,971 735,251	269.332
Hamilton	88,996	93,878	3,343 18,480	181.378	232.750	11.672 133,533		203,464 579,599
Clark Clay. Clay. Clay. Clay. Clay. Clinton Coles. Cook Crawford Comberfand DeKalb DeWitt. Douglas DuPage. Edgar. Edwards. Effingham Fayette Ford Franklin Fulton Gallatin Greene. Grundy. Hamilton. Hancock Hardin Henderson Henry Iroquois. Jackson Jackson Jackson Jackson Jares Jefferson Jersey JoDaviess Johnson Kane. Kankakee. Kendall Knox. Lake Lawrence Lee. Livingston Logan Macon Macon Marion Mario	311,517 28,117 140,951	123.823 68,750 93,242 6,256 93,878 43,385 44,771 34,705	107	21,700 129 181,378 161,112	92,347 232,750 32,306	8651	172.651 1,712.901	579,599 26,991
Henderson	140,954	34,705	14,243 31,459	161,112 462,379 57,160 890	69,062 445	96,430	1,712,901	229,286
Irognois	265,904 322,510	12,620 22,478 87,642 67,023	63,498	57,160	10,480	35,76t 23,259	2,541.682 799,810 611,951	668,367 430,746
Jackson	322,510 78,548 90,867	87,642	5,991	890	329.036 87.808	5241	611,951	149,931
Jasper	90,867	67,023 94,888	12,250		87.808 100.553	9,165 5,935	461,345 887 981	149,214 285,949
Jersey	118,951 94,147 156,517	51,427	1,363 45,779 79,141 399	282,758	558,367		461,345 887,981 519,120	71,770
JoDaviess	156.517	82,076	45,779	282,758	555	7.185	1,286,326 343,295	874,016
Kane	57,820 240,120	34,646	19,1399	188,826 103,466	92,191 325	2,465 23,618	674.33	785,608
Kankakee	312,182	10,978	10,598	103,466	480	12,930	674.33: 637.39	772,408
Kendall	164.004	10,978 14,244 41,566	2.283 25,155	90,681 267,764	1,249 7,654	5.167 113,547	681,267 2,708,319	787.952
Lake	207,779	21,079 48,117	24,399 2,356	108,914	221	5.87( 48,308	517.35 3.077.02	149,214 285,949 71,770 874,016 74,525 785,608 772,408 468,890 787,952 699,069
LaSalle	330,829 207,779 533,724 87,828 322,212 377,505 321,709 205,259	48,117	2,356 3,273	271,181	2,193	48,308	3,077,02 656,36	1.509,642
Lee	322.212	72,738 12,071	7,409	450,793 120,206	264,134 2,260 1,339 40,963	14.8291	1,656,978	903,197 659,300
Livingston	377,505	12,462 17,394	7,409 41,788 408	120,206	1,339	26,16: 37,23z 29,22: 2,404	1.182,690	659,300
Logan	321,709	18,153	1 9 1 1 5 1	198,056 55,239		37,232	4,221,640 2,214,468	490,226 454,648
Maeoupin	231.059 257.032 173.081	81,224	7,343 13,675 4,142	160	861,398 1,207,181 173,652	2.404	1.051,544 2.127,549 1.034,057	454,648 459,417
Madison	257,032		13,675	550	1,207,181	3.68: 14,517	2,127,549	475,252 389,446
Marshall	166,057	28,200	2,976	106,129		[-36,135]	1,182,90	362,604 272,660 22,097 280,717 910,397 911,127
Mason	209,453	31,739	31,013	73,261	125,628 72,316	49,18%	1,182,90: 2,648,72: 133,120	272,660
McDouough	25,151 261,635	52.547	14,035	273,871 401,790 211,801	36.146	544 52,401	1 369 496	280,717
McHenry	230.506	1 33.290	57.998 49.087	401,790	36,146 270	29,26	1,145,000 3,723,379 1,973,88	910,397
MeLean	494.978 134,173	40,366 34,931	49,087 13.952	36,152	10,955 45,793	39.824 4,28	3.723.375	235,091
Mercer	222.809		99 598	289,291	13,203	100 000	2.054.90%	452,889
Monroe	92.810	83,369	666		13.203 651,767 744.891 357,523	1.42 3.290 5.53	543,718 1,527,898	152,251
Montgowery	276,682 213,456	47,804	8,495 1,376	18.196	357 523	3,29t   5,531		668,424 198,724
Moultrie	144,220		13.112 14.913	18.196 17,128 497,038 92,361	196,436	6.676	1.753 141 1.787.066 969,224	263,992 141,540
Ogle	316.883	43,643		92 361	5,580 31,843	6,676 157,504 99,50%	1,787,066	141,540 334,892
Perry	316.883 170,729 93,754	48,666 68,470	2,516 220	32,001	350,446	1,010		338,760
Piatt	91,454		13.897	26,382 130	350,446 39,762 1 057,497 70,457 44,922	1,016 9,248 25,308	1,029.725 1,399,188	$\begin{array}{c} 130,610 \\ 161,419 \end{array}$
Pope	233 785 55,980	128,953 87,754 12,516	9,302		70,457	25,308	315,958	67,886
Pulaski	19,319	12,516			44,922	7,707 3,235	195.735	16,511
Putnam	19,319 37,271 140,764	160 974	4.174	28,137 450 243,541	796 1,031,022	7.707	334,259 510,080	86,519 $414,487$
Richland	75.079	50,618	2 025		150,268	3.401	482.59	
Rock Island.	155,214	31,239	20,755	243,541			1 459,658	276,575
Sangamon	421.745	70,393 51,085	19,932	89,304	247.658	23,078	4,388,763	397.718
Schuyler	75.079 155.214 72.309 421,748 96,195	51,085 62,477	01 204	00,001	83.011 247.658 165.724 266 105	20.841	410.975	119.359
Shelby	85,331	71 908		15,526 15,526	266 105 453,015	20.841 930 23.686	2.082.578	69,793 397,718 119,359 13,463 637,812
Stark.	310.179 138,129	44,638 74,908 12,375 76,591	2.783	124.630 2,550 527.394 132,417			1,119 878	316.726 476.851 960.620
St. Clair	231.117	76,591	2,016	527 304	1,562 621	1 008	1,423,121	960.620
Tazewell	251.857 229,126		14,846	132,417	1,562 621 2,118 72,410 180,231	59,027	2,062,053	505,841
Union	229,126 75,832	83 606	9,314 2,783 2,016 13,701 14,846 5,300	11 906	040 550		482,59,653 1459,653 531,51; 4,888,763 410,975 752,771 2,082,578 1,149,878 1,615,679 2,062,053 679,753 2,818,027	124,473
Wabash	360,251 54,063	37.558	31,122 509		249,558 202,201	52,476	421,361	110,793
Warren	266.187	27,294	14,583	186,290	5.712	72,212 2,576	2,982,853	601.054
Washington	177.592	55,853	1.931 10,486	266	1672,486	2,576 8,665	1 179 291	104,482
McLean Menard Menard Mereer Monroe Monlgouery Morgan Perry Piat Perry Piat Pike Pope Pope Pope Pullaski Punan Randolph R	266.187 177.592 117.352 92.398 289.809	53,078 53,078 37,558 27,294 55,858 146,794 78,167 21,883	37.310			418	870 521	960.030 505,841 124,451 436.051 110,793 601.054 533,398 404,482 119.652
Whitesides	. 239 809	21.823	37.310	$\begin{array}{r} 457,455 \\ 195,286 \\ 176 \end{array}$	264	31,658 8,030		
Will. Williamson Winnebago.	128.448	21,261 116,949	6,335 1,648	176	1,996 170,787 2,468 108,307	6.228	1.131.458 655,710 1.237.406	180,986
Winnebago	A = 241.373	116,949 37,238 25,217	1,648 15,237	-408,606	2,468	6.228 137.985	1,237,406	868,903 744,5 <b>81</b>
Woodford	225,504	25,217	23,135	178,139	108,507	20,426	2,154,185	144,001

# HISTORY OF CARROLL COUNTY.

In January, A.D. 1818, the territorial legislature of Illinois petitioned Congress for the admission of the territory into the Union as an independent state. At that time Nathaniel Pope was territorial representative (delegate) in Congress, and it was through him the petition was presented to Congress. By reason of a pressure of other business, the petition was allowed to remain in abeyance until the following April, when, with certain amendments prepared by Mr. Pope, it became a law, and Illinois was declared to be a sovereign and independent state of the American Union. The amendments proposed by Mr. Pope were, first, to extend the northern boundary of the new state to the parallel of 42 degrees, 30 minutes north latitude; and second, to apply the three per cent. fund, arising from the sales of the public lands, to the encouragement of leaving instead of to the making of roads leading to the state, as had been the practice on the admission of Ohio and Indiana.

"These important changes," says Ford's History of Illinois, "were proposed and carried through both houses of Congress, by Mr. Pope, upon his own responsibility. The territorial legislature had not petitioned for them—no one at that time having suggested or requested the making of them, but they met the unqualified approbation of the people of the state."

Under the ordinance of 1787, there were to be not less than three, nor more than five, states, erected out of the territory northwest of the Ohio River. The boundaries of these states were defined by that ordinance. The three states of Ohio, Indiana and Illinois, were to include the whole territory, and were to be bounded by the British possessions on the north. But Congress reserved the right, if they thereafter found it expedient, to form one or two states in that part of the territory which lies north of an east and west line drawn through the southern bend of Lake Michigan.

"That line, it was generally supposed," continues Mr. Ford, "was to be the north boundary of Illinois." Judge Pope, seeing that the port of Chicago was north of that line, and that it would be excluded by it from the state, was led to a critical examination of the ordinance which resulted in a clear and satisfactory conviction that it was competent for Congress to extend the boundaries of the new state as far north as they pleased, and he found no difficulty in convincing others of the correctness of his views.

The same ordinance vested Congress with the power, if they should find it expedient, to establish a state north of Illinois, in that part of the northwestern territory which lies north of the parallel running through the southern bend of the lake. "Under this provision, Wisconsin, at one time, laid claim to certain part of the northern section of Illinois, including," said Mr. Ford, at the date of his writing (1847), "fourteen counties, embracing the richest and most populous part of the State."

When Illinois was admitted into the Union in 1818, the whole people numbered only about forty-five thousand souls. Of these, some two thousand were the descendants of the old French settlers at Kaskaskia, Prairie du Rocher, Prairie du Pont, Cahokia, Peoria and Chicago. These people lived in the style of the French peasantry of more than two hundred years ago. They had made no improvements in anything, nor had they adopted any of the improvements made by others. The other forty-three thousand were made up by people from Kentucky, Tennessee, North Carolina, Virginia and Pennsylvania. In that year (1818) the settled part of the state extended a little north of Edwardsville and Alton; south, along the Mississippi to the month of the Ohio; east, in the direction of Carlysle, in Clinton county, to the Wabash, and down the Wabash and the Ohio to the confluence of the Ohio with the Mississippi, where Cairo has since been built. But the country included within these boundaries was not all occupied at that time. Between the Kaskaskia River and the Wabash, and between the Kaskaskia and the Ohio there was a large wilderness that could not be traversed in less than three days. The entire northern part of the state was a trackless prairie. But gradually the settlements extended northward. Year by year immigration increased, but, as a rule, the early settlers selected homes in the timbered districts, leaving the prairies as worthless for agricultural uses, because of the scarcity of timber for fencing and other purposes. Gradually, however, a change came over the minds of men in regard to these things, and the prairies were sought after and put under enlitivation; and as their easy subjection to farm tillage and rich returns came to be known, their fame spread abroad, and Illinois began to be regarded as a very Valparaiso.\* But with all their wealth and productiveness the prairies of Northern Illinois remained comparatively unknown. and almost entirely unoccupied by white men until after the close of the Black Hawk Indian troubles, in 1832.

The first part of Northern Illinois to be permanently occupied by white men, so far as any records can be found, seems to have been La Pointe (now Galena). As to who made the first settlement the authorities differ. Ford's history ascribes that honor to Colonel James Johnson and a party of miners, from Kentucky, who located there in 1824, and commenced mining operations about one mile above the present site of the city. Another authority gives the honor to Ira Barker, who went from Terre Haute, Indiana, with an exploring party in the Summer of 1824. This party made the entire journey across the state without seeing a single white man or sleeping in a house until they reached La Pointe, which, on their arrival, only boasted three or four log huts. The same authority from which this information is derived says that in the same Summer three other men, Smith, Meeker and Harris, also arrived at the same place, La Pointe. Whatever the differences of opinion as to who were the first settlers there, all agree as to the time—the Summer of 1824. These men, it is fair to presume, were all mining adventurers, and the extraordinary success that attended their ventures induced a great rush there in 1825; while in 1826 and 1827 fortune hunters poured in by thousands. In 1825 Galena was mapped out, and February 17, 1827, Jo Daviess County was organized. With the exception of the Galena miners of 1824, and a few scattered fur traders, there were no white settlers in all of Northern Illinois at that time.

The first settlements made in Carroll County were at Savanna, in 1828. In November of that year, George and Vance L. Davidson, Aaron Pierce and William Blundle, and their families, who had gone to the lead mines

<sup>\*</sup> Spanish for Vale of Paradise.

at Galena during the great excitement attending their early discovery and development by white men, removed from the mining district and settled at what was then known as the "Conneil Bluffs of the Upper Mississippi." This name was derived from the high, rocky bluffs that overlook the river at Savanna, and from the fact of an Indian council house having been built there. This house was built of poles and the bark of trees, and was two stories high, and sufficiently large to hold 1,000 persons. This old council house was still standing when the above named families came there, and was occupied by the Pierce family as a frontier hotel, and may be recognized as the first hotel or tavern opened in Carroll County. The Pierce family continued to occupy this old council house as a residence and house

of entertainment until a log cabin could be built.

Settlements in Western and Northwestern and Northern Illin is at that date were few and far between—the Galena mining district being by far the largest, as it was the nearest to the new settlement made at the "Conneil Bluffs of the Upper Mississippi" by the Davidson, Pierce and Blundle Westward across the Mississippi and far away towards the setting sun the country was unknown to white men, and uninhabited save by Indian tribes. It was one vast wild, the stillness of which had never been broken by the voice of civilization and the resounding strokes of industry as they fell upon river, forests and flowery prairies. Eastward to Dixon's ferry, the prairie was just as wild as that from which it was divided by the Father of Waters, and the nearest settlement on the south was at Albany. Thus situated the new settlement was an isolated one-almost entirely shut out from civilization and eivilizing influences, and to the hardy and resolute men and women who commenced it belongs the honor and the glory of being the advance guard of that large multitude of intelligent, refined and wealthy men and women who came after and swept on before them even to the golden slopes of the mighty Pacific ocean.

In a historical sketch of the county, prepared by Hon. James Shaw, of Mt. Carroll, and read by that gentleman at Lanark, July 4, 1876, there is the following reference to some of the surroundings of these pioneers, which

we transfer to these pages as a part of the county's Past:

"The Indians were numerous and friendly. Game and fish were abundant, and so were musquitoes, flies and raccoons, also blackbirds, crows and other birds of prey. In fact, the first corn fields had to be guarded from \*\*\* \* \* the depredations of the latter. River navigation was then done mostly by keel boats, by cordeling, poling, sailing and rowing, and the usual time from St. Louis to Galena was 30 days. Skiff voyages were often made to St. Louis. In July, 1828, Aaron Pierce and Marshal B. Pierce, his son, went to Bond County, this state, where they first made a temporary settlement on coming to the West, and drove their horses and cows to their new home at (now) Savanna." These, it is to be assumed, were the first domestic horses and cows known to the territory now embraced in the present County of Carroll.

The Winter of 1828-9 was spent in building eabins, making and hauling rails and preparing the ground for spring crops. These pioneer families had moved from the mines in wagons drawn by oxen, and, coming in November, when the season was too far advanced to make hay, the oxen were subsisted upon the green grass that was protected and sheltered from frosts and snows by the thick growth of wild rushes that grew abundantly

along the bottom lands.

From November, 1828, to the Spring of 1830-1, these families lived alone, but about the latter date John Bernard and three other men, named, respectively, Hays, Corbin and Robinson, joined the little colony, and set about making farms on claims they selected. Says Mr. Shaw in the paper already quoted: "John Bernard settled on the place now known as the 'Hatfield' place, and Hays and Robinson on the farm now owned by George Fish. Corbin took up the farm now owned by Noah McFarland. Corbin built his house or nest in a tree, eight feet from the ground, to keep away from the snakes that abounded there." These men were all bachelors when they first settled here, but all of them subsequently became convinced that it was not good for man to be alone, and took wives unto themselves.

Up to the breaking out of the Black Hawk War, in 1832, the families of George and Vance L. Davidson, Aaron Pierce and William Blundle, and the "old bachelors," Bernard, Hays, Robinson, Goss and Corbin, and a man named Upton, constituted the entire population of the lower river part of Jo Daviess County. When Black Hawk and his tribe of Pottawatomies declared war against the whites who had settled on various parts of their hunting grounds, the women and children of the settlers at the "Council Bluffs of the Upper Mississippi," were removed to Galena for safety, while the men remained to take care of their stock, cultivate their crops, etc. "To provide for their own safety, continues Mr. Shaw, "they built a small block-house fort of logs, near the point of the bluffs and not far from where the residence of Mr. M'Dupuis now stands. In this fort they withstood the fire of the Indians all of one afternoon without the loss of life, but their horses and cattle were not so fortunate. During that afternoon attack, Upton, who was a wild, daring, generous man, but of intemperate habits, and withal a kind of favorite with the settlers, had quite an adventure. When the attack commenced, he was out hunting, and not far from the site of the "Whitton farm" had shot a deer and was in the act of cutting its throat when he saw a band of Indians advancing in a circle towards him, with the evident intention of making him a prisoner. He didn't stop to finish the slaughter of the deer, but, re-loading his rifle, he struck out for the fort at a pace that has never since been equalled on the Upper Mississippi savannas.\* Bullets flew thick and fast from the Indian guns, but Upton ran so fast they did not reach him, or dodged so quick as to escape their range, and escaped unharmed, although it was said that one ball did cut off the strap of his powder horn. As he neared the fort he heard the firing, and, turning from his course, sought concealment and safety in a cave, about half a mile above the present village site, which has ever since been known as "Upton's eave." He remained in the cave until darkness came on. The besieged men remained in the fort until nightfall, when. under cover of darkness, they made their escape to the river and started for From his place of concealment Upton could hear the Galena in a skiff. plashing of the skiff's oars and the murmuring voices of the occupants, and hailed them and thus escaped with the rest. It was said that, as the little boat was rounding to take him on board, the occupants urged him to jump in before it had got within forty feet of the shore. During the afternoon, when the Indians were after him, Upton had done some pretty good jumping as he thought, but forty feet was a little more than he was willing to undertake, particularly as the night was dark and he didn't know the depth

<sup>\*</sup>An open, grassy plain of large extent, and destitute of trees.

of the water. He was particularly anxious to keep his powder dry. It was also said before leaving the fort the men drew lots to see who should first go out and reconnoitre the surroundings and hunt up their boat. The lot fell upon Aaron Pierce, who, though his hair almost lifted his hat from his head, did his duty like a brave man. Mr. Goss happened to be outside of the fort when the attack commenced and was shut off from the main entrance by the Indians, but climbed up on the top and let himself down

through the chimney.

The Black Hawk War was not of long duration, and in 1833 the influx of settlers to this part of the state was pretty large, and many accessions were made to the "Upper Mississippi Conneil Bluffs" colony, the first settlers having returned as soon as the danger had passed. In 1832 Luther H. Bowen, a surveyor, after assisting in establishing the boundary line between Illinois and Wisconsin, settled at Galena, where he engaged as a clerk in some of the heavy smelting works. In 1835 he came down to the "Council Bluffs of the Upper Mississippi," and bought the claim interests of George Davidson and Aaron Pierce, in sections four and nine, where the village of Savanna was founded. In 1836 he returned and laid off the town, and soon after commenced business by opening a store, and where he continued to live until his death, lamented by all, May 5, 1876—a period of forty years, during which time he was recognized as one of the most public-spirited men of the county, and in which he was called to fill several positions of trust and honor, in all of which he was approved by his fellowcitizens as a good and faithful servant.

When Mr. Bowen subdivided his land into town lots, he named the place Savanna, by which name it will hereafter be called in these pages. The name was suggested by the marshy plains lying south of and adjoining the town site, which were supposed to resemble the savannas that abounded

along the course of the lower Mississippi river.

The first post-office in this part of the Galena or Joe Daviess territory—for it was a territory then, embracing all the country north of the 41st parallel of latitude and west of Cook County—was established at

Savanna, in 1836, and Mr. Bowen was appointed postmaster.

Soon after Mr. Bowen opened his store, another was opened by Pierce & Davidson, and still others followed from time to time, for the Savanna settlement was the only one of importance between the villages of Galena and Rock Island, and a few years later became of almost as much importance as either of those places, a prominence it maintained until towns and trading places grew up with the settlement of the country east to Rock River and the Kishwaukees. Freeport then—although a prominent trade and railroad center now—was known as Winnisheik (Indian) village.

In August, 1837, Dr. Elias Woodruff came from Orange County, New York, and took up his residence here. John W. Fuller and David L. Bowen had also become Savannans, and, being men of spirit and enterprise, became prominently identified with the town and its subsequent history. Dr. Woodruff, John Fuller and David L. Bowen are still living, at the date of this writing. [November, 1877.] Dr. Woodruff in 1851 opened a drug store in a small frame building on the main street of the village, and in which he has continued business without interruption to the present. About the same time, Aaron Pierce, who had, in 1828, occupied the old council house as a residence and hotel, or tavern, built a frame hotel on the site now occupied by the home of John B. Rhodes, but it was afterwards

moved further down town, and is now known as the Chambers House. In 1837, Mr. L. H. Bowen also erected a hotel building, which was christened the Mississippi House, but the name was afterwards changed to the Woodruff House. This building of forty years ago is still standing and occupied as a hotel.

Miss Fuller, a sister of John W. Fuller, taught the first Savanna school in the Summer of 1837. In the Winter of 1837–8 Dr. Woodruff taught the village school in a log building that stood down toward the lower end of town. He was the first male teacher and likewise the first physician to prescribe and administer fever and ague remedies, then, as in all new countries, the prevailing diseases. And north of the 41st parallel of latitude he was the frontier physician. West to the Pacific Ocean, there was no other one, and no need of one, for that vast region of country, now so full of life and civilization, was a wild, uninhabited by white men. It is said to the credit of Dr. Woodruff that he never failed to respond promptly to all calls, whether rich or poor, and that no settler was ever allowed to suffer and languish for want of medical treatment and medicine, no matter how poor he might be; that fees did not concern him nearly as much as the health of those among whom he had cast his fortunes.

The first saw-mill was erected in 1833, by Captain Craig, at Bowen's mill site, on Plum River, about two and a half miles to the east of the main part of the village. A year later, the Bowen Brothers (Luther H. and John L., the last named having joined the settlement in 1835-6) came in possession of this property and continued to operate it for some years. A powder mill was built at the same place in the course of the early history of Savanna, but both it and the old saw-mill went down long ago. Perhaps it ought to be written that the powder mill went up, as, in 1845, two of these mill buildings blew up, killing a young man named Balcom, and seriously injuring Elinathan Jacobs and one or two others. The mill was immediately rebuilt, and the manufacture of blasting powder for the mines (for which they were originally built) continued. In time, they ceased to be sufficiently remunerative to justify their continued operation, and the enterprise was abandoned. Idle and untenanted, some fishermen encamped in them, and in attempting to light a pipe, another explosion of powder that had been embedded in the loose soil succeeded, instantly killing one of the party, named Hicks, terribly burning another one, named Smith, and badly injuring a third one. The mills were originally built by Porter Sargent in 1839, but a man named Bemis and some other eastern capitalists subsequently became interested in the enterprise, and at one time, when the Galena and other upper river lead mines were in the zenith of their success, proved a profitable investment. The site of these mills is now occupied by the large flouring mills of Messrs. Wood & Kitchen.

### ORGANIZATION OF THE COUNTY.

While Savanna was building up as a village, settlements had been making and extending back into the country, and the people found it inconvenient and expensive in time and money to go to Galena to attend to county business, the distance being about forty miles by river, and about the same distance across the country and the hills. As the settlements increased, this inconvenience began to be a subject of general complaint, and ways and means came to be considered by which these inconveniences might be obviated. After mature deliberation, the formation of a new

county was conceded to be the surest and quickest means of emancipating themselves from the inconveniences against which the settlers had just cause of complaint. The necessary measures were inaugmrated to carry out their purpose, and the eleventh session of the General Assembly of the State, which convened at Vandalia on the third day of December, 1838, passed the following act defining the boundaries of Carroll County, and providing

Section 1. Be it enacted by the people of the State of Illinois, represented in the General Assembly, That all that tract of country contained within the following boundaries, to-wit: Beginning at the northeast corner of town 25 north, range 2, east of the fourth principal meridian; thence east, on said township line, to the middle of range 7; thence south on the section line, to the north boundary of Whiteside County; thence west along the north boundary of Whiteside County to the middle of the channel of the Mississippi River; thence up the middle of the channel of the Mississippi River to a point opposite the place of beginning; thence east to the place of

beginning, shall constitute the County of Carroll.

also for the manner of choosing a seat of justice.

Sec. 2. That, for the purpose of fixing the permanent seat of justice of the said county, it shall be lawful for the legal voters within the above named boundaries to meet on the second Monday in April next, at the several places of holding elections, and vote for the place where the county seat shall be located, and the place receiving a majority of all the votes given shall be the permanent seat of justice of said county; and it no one place shall have received a majority of all the votes given, then it shall be lawful for the said legal voters to meet at the several places of holding elections on the second Monday of July, 1839, and then and there select and vote for one of the two places only heretofore voted for in April having the two highest number of votes, where the county seat shall be located; and that place having a majority of all the votes given, shall be the per-

manent seat of justice of said county.

SEC. 3. The county seat shall be located on lands belonging to the United States, if a site for said county seat on such lands can be found equally as eligible as upon lands owned by individuals. If such location shall be made upon lands claimed by any individual in said county, or any individual having pre-emption right or title to the same, the claimant or proprietor upon whose lands, elaim, or pre-emption right, the said seat of justice may be located, shall make a deed, in fee simple, to any number of acres of said tract, not less than twenty-five, to the said county; or, in lieu thereof, such claimant, owner or owners, shall donate to the said county at least three thousand five hundred dollars, to be applied to the building of county buildings, in six, twelve and eighteen months after locating said If the town of Savanna, in said county, should receive the majority of all the votes given, the proprietors or owner of said town are hereby required to donate to said new county, for the purpose of erecting public buildings, a sufficient number of lots, in the town of Savanna, for the accommodation of the necessary public buildings, and three thousand five hundred dollars in cash, payable in three equal instalments, say in six, twelve and eighteen months, from the time the location of said county seat is established.

Sec. 4. An election shall be held on the second Monday in April, next, at the different election precincts, for the purpose of electing county officers, who shall hold their offices until the next general election, and

until their successors are qualified; which said election shall be conducted, in all respects, agreeably to the provisions of the law regulating elections. Returns of said election shall be made by the judges and clerks to the justices of the peace within said county. Said justices of the peace shall meet at the town of Savanna within seven days after said election and proceed to open said returns, and in all things perform the duties required by law of the clerks of county commissioners' courts and justices of the peace in like cases.

Sec. 5. That the county commissioners shall meet at the town of Savanna, within ten days after their election, and being first duly sworn, shall proceed to lay off the county into justices districts, and shall order an election to be held for the purpose of electing additional justices of the peace and constables within said county; shall provide means for raising county revenue, lay off the county into road districts, appoint supervisors, assess the amount of road labor, and perform such other duties as are required by law; *Provided*, That nothing in this section shall be so construed as to repeal out of office any justice of the peace or constable now entitled and residing within the limits of said new county.

Sec. 6. The courts of said county shall be held at the town of Savanna until a suitable preparation can be made of the county seat; said county shall constitute a part of the sixth judicial circuit, and the circuit court shall be held for said county twice a year, at such time as may be fixed by

the judge of said district, until otherwise provided by law.

Sec. 7. The qualified voters of the County of Carroll, in all elections, except county elections, shall vote with the district to which they belong; and the elerk of the county commissioners' court of said county shall compare the election returns of said county with the clerk of the County of Jo Daviess, and shall make returns of elections to the Secretary of State, as is now required by law. The provisions of this section shall be observed until the next apportionment, or until otherwise provided by law.

Sec. 8. The east half of the seventh range lying north of Whiteside County and South of Stephenson County, in towns 23, 24 and 25 north,

shall be attached to and form a part of Ogle County.

Approved, February 22, 1839. [Laws 1838-9, pp. 160-1-2.]

In those days there was perhaps as much political figuring, according to the population, as there is now, and men who had county seat aspirations to gratify were no less wily and watchful than are the politicians of 1877. The founders of Savanna were naturally and creditably ambitious to have that point made the county seat of the new county, but there were some influences inimical to their interests to overcome. These influences, in the main, were confined to the three eastern townships. At Elkhorn Grove, a settlement almost as large as that at Savanna had grown up, which, united with the other influences opposed to Savanna, would overcome and defeat the last named place for the county seat. If that influence could be divided, the Savannans felt assured of success. These influences were fully considered, and plans matured for their division or removal. In preparing the bill for the erection of the county it was so drafted (as the reader will see by reference to the first section) as to split the eastern tier of townships in the centre from north to south. This legal maneuvering crippled Savanna's opposition and rendered the choice of that place as the county seat certain beyond doubt, and accounts for the three half townships of Lima, Elkhorn Grove and Shannon, on the east.

As will be seen by reference to section four of the law under which Carroll County was organized, it was made the duty of the voters to elect a full board of county officers at the same time they voted for the location of the seat of justice, and that the returns of the election should be certified to by the judges and clerks of the election in the several precincts, and transmitted to the justices of the peace within the county by virtue of their election under the jurisdiction of Jo Daviess County, who should open the poll books, count the ballots and declare the result. The law further provided that these justices should meet at the town of Savanna within seven days after the election, for the discharge of this duty, and on Thursday, the 11th day of April, they so met, and, after examining the returns, made the following certificate:

We, the undersigned, acting justices of the peace in and for the original county of Jo Daviess, now within the limits of Carroll County, do hereby certify that the town of Savanna received the greatest number of votes for the county seat of the said county of Carroll, being one hundred and twenty-six votes, at an election held in said county, on the 8th inst.

Given under our hands and seals this 11th day of April, A. D. 1839.

John Knox.	[Seal.]
Leonard Goss.	Seal.
ALVIN HUMPHREY.	Seal.
J. C. Owings.	[Seal.]
Benjamin Church.	[Seal.]

This certificate was returned to the County Commissioners' Court and ordered to be spread upon the record, and is to be seen on the 6th page of

the old journal.

Within the territory of the county there were only three precincts or voting places—Savanna, Plum River and Elkhorn Grove. Only two places for the county seat were voted for—Savanna, and Section 9 in township 24 north, range 5 east, about three miles to the southeast of Mount Carroll. The vote in the three precincts was as follows:

Precincts.	Savanna.	Section 9.
Savanna	108	19
Plum River	4	30
Elkhorn Grove.	14	37
Total for each place	126	86
Aggregate number of votes cast		212
Majority in favor of Savanna		50

Of the 212 votes cast (and this was a full county vote) only eighteen

were given for Savanna outside of that precinct.

Thus far we have traced the history of the settlement of the territory within the limits of Carroll County, from its first occupancy at Savanna by George and Vance L. Davidson, Aaron Pierce and William Blundle and their families, in November, 1828, to its organization as a separate and independent county and the location of the scat of justice, in 1839. Now, from the fact of its coming within the range of the Galena district, a brief synopsis of its Physical Geography and Geological Formations will not be without interest, after which the political, commercial and social history will be resumed.

## PHYSICAL GEOGRAPHY.

The following is taken from the Geological Survey of Illinois, and

written by Hon. James Shaw:

Carroll County is situated in the northwestern part of the State of Illinois, and is bounded north by Jo Daviess; east by Stevenson; south by Ogle, Lee and Whiteside, and west by the Mississippi River. It contains an area of about 450 square miles. By surveys of the Illinois Central Railroad, its elevation above Lake Michigan is about 400 feet, and above the mouth of the Ohio River at Cairo about 800 feet. About one third of the county, the northwestern, is somewhat rough, being mineral or "leadbearing" land. The surface of this is hilly and sparsely timbered, but in the valleys along the streams of this part of the county, many excellent farms have been opened. The usual alluvial bottom skirts the Mississippi, being from half a mile to four miles in width. Immediately adjoining the river there is a belt of heavy timber, but the rest of this bottom is composed of drifted sand banks, marshy swamps and rich tracts of the best pasture and farming lands. The southern and eastern parts of the county are composed of gently rolling prairies, with here and there an island-like grove, as if the fingers of the retiring ocean had stroked the soft surface into swelling undulations. The agricultural portions of the county are perfect garden spotsrich in their almost virgin soil and manifold resources of wealth. Nor is the county wanting in picturesque seenery. Carroll Creek flowing west through its center, and Plum River running through its mineral land, have each cut channels deep into the underlying rocks. These are piled about in massive graudeur—are erowned with evergreens; and are in many cases the abodes of wonderful echoes. Above Savanna, along the Mississippi River, the huge, towering Niagara rocks lift their heads like a Cyclopean

Geological Formation.—This country lies deep down in the Geological world, almost in the line of union between the upper and lower Silurian systems. Three distinctly marked groups of the rocks outerop in Carroll County. These are the Galena Limestone, Cincinnati Group and Niagara Group. Above these are the usual deposits belonging to the quaternary

system.

The Galena Limestone.—This is a massive gravish, yellowish or brownish drape colored Magnesian limestone—friable and coarse grained near its union with the clays, but very solid in its lower stratification. In Jo Daviess County it is estimated to be about 250 feet thick; in this county it has never been accurately measured, but is perhaps somewhat thinner, as we are on the edge of the lead basin. Its heaviest outerop commences near the geographical center of the county. Thence, westward, heavy ledges of it outerop along the banks of the Carroll Creek almost to Savanna. North of this little stream similar outcrops may be found, and the banks of Plum River. The former of these streams, especially, has cut its channel deep into this rock. Along this stream an anticlinal axis seems to run as the rocks dip slightly in both directions from the creek, and a slight upheaval must have once taken place here. Along the ridge of elevation thus formed, a fissure naturally would be left. The frost, the rains, and the tooth of old Father Time disintegrated, wore down and gnawed away the

rocks, until the fissure became partially filled. This, in process of time,

formed the little valley in which Carroll Creek now runs.

This is the famous "lead-bearing rock" of the Northwest. The ore occurs in fissures and caverns running through the rock in the form of what miners call "sheet" and "log," or crystalized mineral, the common sulphuret of lead. In the reddish clay overlying the rock and formed by the decomposition of its upper beds' "float," ore is found, never, however, in very large quantities. Mining operations have never been carried on, on a large seale or on scientific principles. The diggings extend for several miles north and west of the town of Mt. Carroll. The pick, spade, common windlass and bneket are the only machinery in use. Little more than a livelihood has ever been made by these primitive miners. For a long time it was thought a system of deep mining would reveal heavy deposits of the ore. In two instances companies were formed and a considerable amount of capital invested. In one instance, water compelled the abandonment of the mine, and in the other nothing was found to repay a tithe of the expenses of the company. This surface mining will still go on as a temporary employment for those whose other employments are not steady. But no one will probably be found willing to spend money enough to thoroughly test a system of deep mining. The deepest section of this rock measured by me is one hundred and fifty feet, but the bottom was not exposed and extended down indefinitely. The early writers have been treating the Galena limestone as a separate system. We believe it is now coming to be regarded as a member of the Trenton limestone, none of which latter rock outerops in this county, although it is reached in sinking deep wells in the southeastern part, and one quarry of the real blue Trenton limestone is now worked in Ogle County, two or three miles from the county line. Of the characteristic fossils, the Receptaculities sulcata, or "Sunflower coral," of the miners is the most usually observed, and very perfect specimens are sometimes found. The Murchisonia obtusa and Lingula quadrata also abound. Orthocera several feet long, several species of the Orthis, corals of a number of species also abound.  $\Lambda$  very interesting species of trilobite has left its remains in these rocks, and we firmly believe that many new fossils will be found when the quarries in this rock are carefully and scientifically examined. Of the economic value of this rock we will speak again. It is the underlying rock in perhaps two thirds of the county, embracing the central, northern and eastern parts, being our chief building stone.

The Cincinnati Group.—The gentle slopes from the Mississippi bottom lands up to where the bluffs are capped with the castellated erags of the Niagara Rocks, if exposed would reveal outerops of this group. Some of the small streams have cut down into this formation through the overlying Niagara. Johnson Creek, winding in a sinuous course from the central to the southwestern portion of the county, shows the same rocks, sometimes near the surface. One half of the southern part of the county has this as the immediate underlying formation. About one mile below Savanna, there is a fine outcrop, where the county road cuts the side of the hills. About one mile above Savanna, there are considerable quarries opened in this formation on the side of the bluffs. Here the formation, as near as we can measure, is 80 feet thick. This is the best place in the county to make a selection. At some large springs just at the level of the Mississippi, in a full stage of water, the group begins resting solidly on the Galena limestone as a foundation. Far up the hillside the overlying Niagara rocks are

just as distinctly marked. In the railroad cut on the Tomlinson farm, some four miles southwest of Mt. Carroll, may be found another and perhaps the finest exposure in the county. At Bluffville, also, it is exposed by quarries. There are, however, few natural exposures of this rock. It soon disintegrates and crumbles away. Gentle hills and slopes and graceful undulations

are characteristic of its physical geography.

Many springs burst out from the bases of these hills, and marshes and swampy places are not infrequent. Shales and shaley limestones compose a large part of the rocks of this group, but its lower beds are sometimes solid and massive enough for a building stone, and even contain lead in small quantities. These shales are of a bluish-white color, their particles are finely comminuted, as if deposited in deep, peaceful seas. A vast amount of carbon is contained in the black shales of this group. Specimens taken from near Savanna and from near the Beers Tomlinson farm, are almost as black as cannel coal and burn with an oily, bright flame for a considerable time. Misled by this, some capital has been expended at the latter place boring for coal, and nothing but experience will convince those engaged that such a search is useless. One of our citizens also succeeded in extracting some oil, which he pronounced petroleum, out of similar specimens. When the great oil excitement arose in this country, an oil company was formed here, and but for the advice of the geologists, this company would now be spending its money in a vain effort to strike oil. The geologist of Iowa, Prof. Whitney, estimates that the carbon of these rocks, if gathered into one strata, would form a bed twenty-five feet thick.

Whence comes this mass of combustible in these old silurian rocks? No geologist, to my knowledge, has undertaken to answer this question. Is it of organic origin—the remains of an ancient vegetation? Is it the result of animate life? The Coral Halls Iowa Report states that no trace of vegetation has as yet been observed in the widely distributed shales of this group, except a few traces of fucoids in the Utica slates of New York. This makes him doubt the vegetable origin of this bituminous matter. In this county, however, we have discovered fucoids woven all over the tops of some of the strata in this formation. May it not be that a condition of things similar to that of the Carboniferous eras existed over the broad basin in which these shales were deposited? The vegetation consisted of the lowest orders—such as would decay and leave few traces of their existence. The disorganized remains would alone remain in the form of carbon, or coaly shale. The day may come when this substance, whatever it is, will be of economic value for light, or even fuel. With this brief notice, we must

dismiss, for the present, this very interesting question.

This formation is prolific of fossils. Countless remains, with occasional perfect specimens of the splendid large trilobite, the Asaphus gigns are the most noticeable. Orthis occidentalis and O. lestudinaria abound. Some of these shales are covered with beautifully marked dendrites. Fuedis are also found. Orthoceratites and a large Lituites have been found

in it, together with numerous other fossils.

The Niagara Limestone.—This is Owens' "pentemerus beds" of the upper Magnesian limestone. It is next in order above the group just considered. The traveller on the Upper Mississippi must have been struck with its bold and picturesque appearance, as he passed between Fulton City and Dubuque. Now the bluffs sweep down to the water's edge, now they trend off in a semi-circular direction, as if for the site of a colossal amphi-

theatre. Their bases indicate the gentle slopes of the Cincinnati shales,

but their summits are capped with the Niagara rocks.

Like vast mural structures, they rise along the highest elevations, weather worn into all kinds of fantastic shapes, and displaying in their escarped eliffs resemblances to old forts and ruined cathedrals, time-worn, castellated battlements, or distant spires and minarets of some old town. Such is the appearance of these rocks along the river bluff's above Savanna, and towards the southern line of the county. The beholder, especially if he be a geologist, feels a strange spell stealing over him. Mighty visions of the old geologic ages enrapture his soul. A leaf from the old stone book is upturned before him, and he reads in the great Bible of Nature her sublime truths. He has discovered hard sense—common sense, in the rocks. But enough of dream and fancy sketching. Leaving the river, we do not find exposures of this limestone. Over the northern and northwestern portions of the county all the highest portions are covered with it, in broken, fragmentary masses. Once it doubtless covered a large part of the county, but it has been denuded and carried off, leaving chert beds, corals and fragments of the rock itself, as memorials of where it once existed as the surface rock. The frost, the ram and the atmosphere pulverize the Niagara rocks, and the chert beds in them, being harder, settle down like a crop of white flints, sown over farm, field and hill. These chert beds show that the water of the old Niagara seas contained much silica in solution.

The Niagara limestone abounds in fossils. The most common and characteristic is the beautiful *Pentamerus oblongus*, or "petrified hickory nut" of the miners. But the old Niagara seas were particularly the homes of the coral builders, and these minute animals swarmed in countless myriads everywhere, leaving their fossil monuments. Among the most characteristic are the Favosites favosa, F. Niagerensis, Stromatopora concentrica, Halysites calenulatus, and many other species and genera, contain-

ing, doubtless, new and undescribed corals.

This brings us through the Illinois rocks as developed in this county. Sometimes traces of the Trenton proper are found in the southern part, but they hardly deserve a place in the surface geology of Carroll County. rocks of all three of these formations possess value as building stone.

Galena ranks first and the Cincinnati group last in economic value.

The Quaternary System.—Alluvium. The Mississippi bottom, from Savanna to the south line of the county, in width averaging nearly five miles, is composed of this recent river deposit. The same deposit also exists north of Savanna on the Mississippi, and along some of the small streams in the interior. Some of it is a rich, deep black and rather wet soil, much of it consists of sandy deposits, while a portion forms our very The loess or bluff formation does not exist to a best agricultural lands. great extent in Carroll County, unless the soil and sub-soil of our productive prairies belongs to this deposit. Some of our bluffs, as, for instance, where Johnson Creek breaks through to the Mississippi bottom, are composed of the locss clays. The drift formation is also manifest in our county, to a considerable extent, although some seem to argue that it is undetected in the Galena lead basin. Deposits of drift in our county can be found resting All our little streams almost have cut immediately on the Galena rocks. down into deposits of boulders and gravel beds.

The following section, made in a well in the town of Mount Carroll, might be taken as a fair type of the superficial deposit resting upon our

rocks, beginning at the top and measuring downwards:

Black prairie mold	2	feet.
Yellow, fine-grained clay	. 13	46
Common blue clay	. 2	44
Reddish clay and gravel	. 15	66
Tough blue clay	. 2	6.6
Coarse, stratified gravel bed	. 3	44
Pure yellow sand bed	. 11	44
Black mucky clay		
	53	feet.

Another well, some three miles distant, passed through a second soil some fifteen feet below the surface, and immediately thereafter a deposit of timber or wood, two or three feet in thickness, many of the pieces having tenacity enough to hold together for months after exposure to the atmosphere. This well is on the farm of Felix O'Neal, and at the time of its opening was considered an object of much interest.

We can not leave this part of our subject without again adverting to the boulders. For us they have a peculiar charm and interest. These "nigger heads," "hard heads," or lost rocks, abound in many places where the streams and rains have carried the soils away. Oftentimes they are associated with gravel beds of the transported drift. Among them have been found several nuggets of copper, one of which was found lodged in a crevice of one of our Galena quarries. Some of these boulders are striated and furrowed by the glacier or the iceberg. Quartz, feldspar, granite, gneiss hornblende, porphyry syenite, and various combinations of these and other minerals make up these travelled rocks. Would that we could have the true history of one of these lost rocks—real old cosmopolitans in a primal world. What a wonderful interest would eling around its wanderings from the time when it left its home among the Plutonic rocks of Lake Superior until some iceberg dropped it into its present bed, through gently-moving currents towards the southwest! Ocean streams rolled these uncouth stones for ages at the bottom of the "vasty deep." Frozen into glaciers, they have been pushed along their snail-like pace. Adhering to icebergs and ice fields and ice floes, they floated hither and thither through Northern seas, until the ice dissolved in its genial warmth. Could we know their true history, the masquerade of the elements, the lost history of the world, would be made as plain as a well-conned lesson. The associated pieces of water-worn copper are "finger boards," telling from whence they both came, and the direction of the ocean currents which deposited our drift.

## HISTORICAL RESUME.

Monday, April 8, 1839, the county seat was established at an election ordered and held for that purpose. At the same election and under the same special law, the people voted for a full board of county officers. At that time politics did not cut much of a figure in the selection of candidates, although it is reasonable to suppose that the election was full of interest to the settlers, as from that day they were to be recognized in the management of the affairs of the state as a separate and independent county, and entitled to all the rights and privileges of the other and older counties. For judicial purposes, the county was made to form a part of the sixth district, of which Dan Stone, of Galena, was the presiding judge. Courts were to be held twice a year at such times as the judge should des-

ignate, and the early records show that Judge Stone appointed these terms

for May and September. The county officers elected were:

County Commissioners, Samples M. Journey, Garner Moffett, and Luther H. Bowen; County Clerk, William B. Goss; Sheriff, Hezekiah Francis; Probate Justice of the Peace, John C. Owings; Coroner, Mason C. Taylor; Recorder, Royal Cooper; Surveyor, Levi Warner.

On the 13th day of April, five days after their election, two of the county commissioners. Samples M. Journey and Luther II. Bowen, met and organized as a county commissioners' court. The first entry made on their journal of proceedings was the oath of office administered to William B.

Goss as county clerk, which is in these words, to-wit:

"State of Illinois, Carroll County.—I, the undersigned, being duly elected clerk of the county commissioners' court for said county, do hereby swear that I will support the constitution of the United States, and of this state, and that I will fulfil the duties of my office as clerk of said court truly and faithfully to the best of my knowledge and ability; so help me God.

"Subscribed and sworn before me this 13th day of April, 1839, at Savanna.

BENJ. CHURCH, J.P. [Seal.]"

The next entry was the oath of office administered to each of the two commissioners, and in the same words, except that "county commissioners" is substituted for "county clerk." The oath of office was administered by the same justice, Beniamin Church.

The court then proceeded to business, and

"Ordered, That Elijah Bellows and Alva Daines be appointed assessors for Carroll County, for the year 1839.

"Ordered, That Norman D. French be appointed for collector for the above county,

for the year 1839.

"Ordered, That there shall be four days' road work required of each man, if necessary."

This was the style of their orders. There was no waste or unnecessary use of words. "Short, quick and sharp" was their method—a rule of action that characterized Luther H. Bowen, the guiding and controling spirit of the board, in all his business transactions, and each order was signed by the commissioners, as they were written by the clerk. At this session the commissioners divided the county into ten road districts and appointed a supervisor for each district, etc. Having thus started the county machinery, the commissioners adjourned until the 3d day of June following.

At this session the first business appearing of record was the appointment of C. Grant and Jno. Ankeny, of Elkhorn Grove, and Herman Downing, of the Preston Settlement, to review the road from "Stoney Creek to the county line in the direction to Buffalo Grove, touching Elkhorn Grove," which appears to be the first road viewed in the county. There is no record of any petition having been presented "praying" for the establishment of this road, and hence there is a probability that the road was petitioned for before Carroll County was set off from Jo Daviess, or that

the commissioners ordered it without petition.

Two petitions follow this order—one for a road leading from "Savanna in said county to Knox mill on Elk Horn creek, and also a road diverging from the first named road at or near Johnson Creek to the county line, in a direction to Harrisburgh on Rock River." The viewers appointed for these roads were Vance L. Davidson, A. L. Knox and Thomas Francis.

The second petition "prayed" for the location of a road "from Savanna via Bowen's ferry to the south line of the county in the direction of Fulton

City, and that a road diverge from said road on or about two miles from Savanna and intersect the road leading from the Savanna Mill to Prophetstown, near the farm now occupied by Elijah Stearns." The viewers appointed for this road were Elijah Stearns, Asa Patrick and Andrew Dodds.

At this session of the Board of County Commissioners the regulation and formation of election precincts claimed attention, and it was "ordered that the Cherry Grove Precinct include all of Cherry Grove, the inhabitants within the limits of range 5, 6 and 7 in township 25, and that Garner Moffitt, G. W. Harris and John C. Owings be appointed judges of elections and the elections be held at the house of John C. Owings."

"Ordered. That the inhabitants within the limits of townships twenty-three and twenty-four, east of the center of range four and west of Little Rock River or creek, be recognized as the Preston Precinct, and that Samuel Preston, Heman Downing and Daniel Cristian be the judges of elections, and that the elections be held at the house of Samuel Preston."

Ordered. That the inhabitants of all that part of Carroll County laying west of the middle of range 4, in townships 23 and 24, and all west of range 5 in township 25, be included in the Savanna Precinct, and that N. D. French, Vance L. Davidson, and John A. Wakefield be appointed judges of elections, the election to be held at Wm. L. B. Jinks' tavern, in Savanna.

The following named settlers were selected as grand and petit jurors for the first term of the Circuit Court, which was expected to convene in September of that year:

Grand Jurors.—John Knox, A. Painter, Hiram McNemur, Daniel Stormer, Thos. I. Shaw, E. W. Todd, Francis Garner, John C. Owings, Geo. Swagert, Nathan Fisk, Samuel Preston, Sr., David Masters, B. Tomlinson, Aaron Pierce, Thos. Roof, John Eddowes, John Barnard, John Laswill, Stephen N. Arnold, Elijah Stearns, Wm. Dyson, Jr., Wm. Dyson, Sr., and Daniel Cristian—23.

Petit Jurors.—Wm. Ayers, Aaron Bobble, Wm. Jenkins, Israel Jones, John Isler, Sumner Downing, Nelson Swaggert, Irwin Kellogg, Vance L. Davidson, Alonzo Shannan, John Orr, David Ashby, Geo. W. Brice, Wm. Eaton, Levi Newman, John Johnson, Jonathan Cummings, Geo. Christian, P. D. Otis, Elias P. Williams, Royal Cooper, David L. Bowen, Wm. Blundle and John W. Fuller—24.

The term of court for which these jurors were selected was not held, and consequently the prescribed oath was not administered to them. A second selection was equally useless because of informality in the manner of selection, and when the court met, on the first Monday in June, 1840, they were dismissed by Judge Stone, in the words following, as entered of record:

It being made manifest to the court that no legal summons had been issued by the clerk of the County Commissioners' Court to the Sheriff' of the County of Carroll, commanding him to summon the persons selected by said Commissioners' Court, at their April term, in the year of our Lord one thousand eight hundred and forty, as grand and petit jurors, to appear before said Circuit Court on the first day of said term; and, it further appearing that the Sheriff' of said county had summoned, without any legal venise or summons, twenty-three persons as grand jurors, and twenty-four persons as petit jurors, to appear on the first day of said term, which said persons were in attendance as grand and petit jurors, not having been summoned according to law, it is ordered that they be discharged from further attendance on said court.

The County Commissioners, at this term of court, also

Ordered, That the sum of seven dollars be granted to Alva Daines for three and one half days' services as assessor, and the sum of seventeen dollars be granted to Elijah Bellows for eight and one half days' services as assessor. And that the above be paid out of any moneys in the treasury not otherwise appropriated.



DIMEUN MOURTUNE



## It was further

Ordered, That Messrs. Smith and Journey should have a license for the term of one year from this date to keep a grocery in Savanna, by paying twenty-five dollars into the county treasury and giving bonds according to law.

This last order concluded the second session of the Commissioners' Court, when they adjourned. *Ad interim*, County Clerk Goss made the following entry:

In pursuance of the law in regard to the County Commissioners drawing tickets for their term of service, the tickets were presented by the clerk of the said court at their June term, 1839, and Luther H. Bowen drew the ticket which had the word one year written upon it, and S. M. Journey drew the ticket which had the word three years written upon it, and the remaining ticket which had the word two years written upon it was left for Garner Moffit who was absent at the time.

WM. B. Goss, Clerk.

A special term of the court was held on the sixth day of July, when the following claims were audited and ordered to be paid out of the County Treasury:

To Benjamin Church, J.P., for swearing in Clerk and County Commissioners, 75 cents; to Vance L. Davidson, \$3.75, for three days' services as road viewer; to Thomas Francis, \$3.75, and to A. L. Knox, \$3.75, for same services. Six dollars were allowed to John Eaton and son for three days' services as chainmen in opening a road, etc. Nine dollars were ordered to be paid to L. H. Bowen, for three days' services of himself and team, in assisting to open a road. Eight dollars and seventy-five cents were allowed to Levi Warner for three and a half days' services as road surveyor, and \$8 were allowed to W. B. Goss for books and stationery furnished the county up to date.

The next session of the court was held in September. An election had been held on Monday, the 5th day of August, and Wm. B. Goss had been re-elected to the office of County Clerk, and had filed his bond in the penal sum of one thousand dollars, with Vance L. Davidson as his bondsman, for the faithful discharge of the duties of the office. John Eddowes had been chosen at the same election as County Commissioner, to succeed Luther H. Bowen (who, at the first term of the court, in April, had drawn the short-term ticket), and had qualified accordingly.

For a number of years the settlers whose names figure so conspicuously in the early affairs of the county continued to be prominent characters in the public interests. Some of them were repeatedly elected to places

of trust, and made faithful, honest servants of the people.

The first county order issued was in favor of James Craig (a captain in the Black Hawk War), for \$10.50, in payment for a copy of the law under which the county was organized. Craig was a member of the House of Representatives, from Jo Daviess County, and had introduced the bill

and secured its passage.

The first term of the Circuit Court commenced on the first Monday in May, 1840. The building used as a court house was a frame structure situated on block forty at the upper end of town. It was owned by a railroad or steamboat engineer, and was untenanted. Besides serving as a court house, it was used as a school house, church, and such other meetings as the times and occasions demanded.

When court was called, Leonard Goss presented his appointment from Judge Stone as clerk, together with his official bond in the sum of \$2,000 for a faithful discharge of the duties of the office. John Bernard and Aaron Pierce were his bondsmen. After subscribing to the oath of office,

he entered upon the discharge of its duties.

Hezekiah Francis filed his commission from Governor Carlin, as sheriff, and also his official bond in the sum of \$10,000, with John Bernard, William

R. Craig, Aaron Pierce, D. H. Whitney, John Laswell and V. L. Davidson as bondsmen. His bond was approved, the oath of office administered, and he entered upon the discharge of the duties of sheriff.

Mason C. Taylor, coroner elect, also presented his official bond in the sum of \$2,000, and took the oath of office. His bondsmen were Milus C.

Robinson and John Bernard.

After the dismissal of the grand and petit juries as already stated, the approval of the several bonds, and administering the oath of office to the clerk, sheriff and coroner, as above noted, the business of the court commenced.

The old docket shows that twelve eases had been entered for trial. Martin P. Sweet, Judge Drummond (now U. S. Circuit Judge), a Mr. Chase and a Mr. Hoge, were present as attorneys. Judge Drummond had two divorce cases—the first of the kind in the county. They were entitled Jeremiah Humphrey vs. Hannah Humphrey, and Dudley C. Humphrey vs. Lavina Humphrey. Of the other ten cases, two were slander suits, brought by the same man—Robert Ashby vs. Peter Bashaw and Oliver Bashaw. Both cases were dismissed from the docket without trial.

Among the lawyers who attended the early courts of Carroll County, quite a number attained prominent distinction in the judicial and other departments of public affairs. Among these, in addition to those already mentioned, were E. B. Washburne and Judge Heaton. The name of Washburne is as familiar as household words, not only here where he first came into notice as a young lawyer, but from one end of our common country to the other.

For jury rooms in those days, some of the rooms in Pierce's Hotel were brought into requisition, for which the county commissioners usually made an appropriation of fifteen dollars for putting the rooms in order for each term of the court.

Judge Dan Stone was succeeded by Judge Browne, also of Galena, since when the succession has been Wilkinson, Drury, Eustace and Heaton.

The third selection (and the first to serve) for grand and petit juries

was as follows:

Grand Jurors.—Alvah Dains, Henry Hunter, John Ankeny, Harry Smith, Tilson Aldrich, Israel Jones, Francis Garner, Joseph Taylor, Edward C. Cochran, John Knox, Samuel Preston, Sr., Joshua Bailey, Col. Beers Tomlinson, Amos Leonard, Elijah Stearns, William Dyson, Sr., James M. French, Royal Jacobs, Vance L. Davidson, Milus C. Robinson, James Kimball—21.

Petit Jurors.—Joshua McKillops, Stephen N. Arnold, David L. Bowen, W. L. B. Jenks, M. W. Hollingsworth, Jonathan Cummings, Samuel L. Bayless, John B. Christian, Rezin Everts, Squire Garner, Alfred Newman, Henry Jenkins, John Fuller, Richard Wright, William Blundell, M. B. Pierce, David Ashby, Benjamin Church, David Masters, Garner Moffett, Samuel Toutz, Joseph Hire, Daniel Stormer—23.

Early Resident Attorneys.—" When the first term of the Circuit Court was held," says Volney Armour, Esq., in 'A Glance at the Early History of Carroll County," "there was but one resident attorney—John A. Wake-

feld. John Wilson came about 1841."

In the same paper Mr. Armour says: "I wonder what our present race of hotel keepers would say to legislation such as the following, passed March 5, 1844, by Beers Tomlinson, Henry Smith and John C. Owings, county

commissioners, to-wit: 'Ordered, that the following be the tavern rates in the County of Carroll up to March, 1845: Each person, per meal, not exceeding 25 cents; horse to hay and grain per day, 50 cents; lodging, one person,  $12\frac{1}{2}$  cents; all kinds of liquor, per drink,  $6\frac{1}{4}$  cents.'"

### REMOVAL OF THE COUNTY SEAT-MOUNT CARROLL.

As settlements increased and spread out to different parts of the county, the question of removing the county seat from Savanna to a more convenient or central location began to be discussed, and finally took definite shape. The removal was hastened, perhaps, by the neglect or inability of the Savanna interests to comply with the provisions of Section 3 of the law under which the county was organized. These provisions were to the effect that the town of Savanna should "donate to said new county, for the purpose of erecting public buildings, a sufficient number of lots, in the town of Savanna, for the accommodation of the necessary public buildings, and three thousand five hundred dollars in cash, payable in three equal instalments, say in six, twelve and eighteen months from the time the location of said county seat is established." At the September term, 1840, of the County Commissioners Court, Porter Sargent, Esq., was appointed agent "to confer with the proprietors of the town of Savanna on the subject of the money donated by them for the purpose of erecting buildings for the county, and in conjunction with them to devise means for assessing the town property and making out a pro rata list and collecting the obligations or money accordingly, and return the same to the County Court by their next meeting in December, or sooner, the obligation, if taken, to be made payable in instalments, as called for by the commission." In December there was no meeting of the court, and consequently no report made by Mr. Sargent. Nor do we find any report, whatever, in regard to this matter, although the record of the Commissioners' Court has been carefully examined. But, on Monday, the 6th of December, 1841, at a regular session of the court, a special session of the court was ordered to be held on the first Monday in February, 1842, to receive proposals for building a jail. At that special session Messrs. L. H. Bowen and Vance L. Davidson were appointed a committee to confer with the property owners of the town of Savanna "to see what measures they would take in regard to the donation required by law of the proprietors of said town," etc. No proposals appear to have been received for building the jail, and the court adjourned until the next term in course. On the second day of the March term, 1842, the following entry was made: "On the report of L. H. Bowen and Vance L. Davidson \* \* \* it is hereby ordered that Beers Tomlinson and Norman D. French be appointed a committee to contract with the proprietors of the town of Savanna for a building for the use of the county, to be used as a court house and offices for county officers, to be donated as a part of the bonus," etc.

Several orders of this kind were entered, but they seem to have been without avail. No decided and decisive steps were taken, further than to get out some timber for a kind of block jail, but it was never used for the purpose for which it was intended.

Some time in 1836, Paul D. Otis, a driver, and Granville Mathews, superintendent of the Winter's stage line from Peoria, via Dixon's Ferry and Cherry Grove, to Galena, made a claim of the lands covering the mill site and lands at Mount Carroll. In 1837, Daniel Christian, Nathaniel

Swingley, Samuel L. Hitt and George Swaggert formed themselves into a mill company, and bought the Otis and Mathews claim, for which they paid \$1,400, but did not enter upon its improvement. In 1841, Nathaniel Halderman and David Emmert entered into an arrangement to build a mill somewhere in the county, and for a time had their attention called to the site now occupied by the mills of Messrs. Wood & Kitchen, on Plum River, then known as the Bowen mill site. Negotiations, however, were not completed, and they purchased the interest of Daniel Christian, Nathaniel Swingley, Samuel L. Hitt and George Swaggert in and to the Mt. Carroll property, for which they were to pay \$3,000. The original company had dissolved its partnership arrangement some time prior to this, and had made a division of the property. The new company was known by the firm name of Emmert, Halderman & Co., and soon after the purchase of the property was completed, they commenced operations—making excavations for the mill foundations, starting the dam, etc., etc. In the Spring of 1842, their enterprise was well under way and the centre of attraction to new comers. The removal of the county seat to a more central location was a general theme of conversation and interest among the settlers, and by reason of its nearness to the geographical centre of the county, the new mill came to be regarded as the legitimate and only rival of Savanna. And it is not unreasonable to suppose that the managers of the new enterprise availed themselves of every possible opportunity to keep the advantages of their site for county seat honors before the people.

In 1837, George W. Christian had come in possession of that tract of land now embraced in the farm of Sherman Cole, a tract of ten acres owned by Hon. J. M. Stowell, and extending north to the Baptist Church and east to Clay Street. Of this tract, Christian proposed to give thirteen acres to the county if the seat of justice should be located here. Emmert, Halderman & Co., the mill company, likewise proposed to donate forty acres on the east side of the present town site, on the same condition. Both parties—i. e., Christian, and Emmert, Halderman & Co.—kept their faith and did convey to the county commissioners and their successors in office, the lands

referred to.

Savanna had failed up to this time to comply with the requirements of the law under which the county had been organized, and during the session of the legislature of 1842-3, an act entitled "An act to re-locate the county seat of Carroll County" was passed, and "John Dixon, of Lee County, Moses Hallett, of Jo Daviess County, and Nathaniel Belcher, of Rock Island County, were appointed commissioners to select a site for the re-location of the county seat. \* \* \* And the said commissioners, or a majority of them, shall meet at Savanna, in the County of Carroll, on the first Monday in May next (1843), or within fifteen days thereafter, and after being duly sworn to the faithful discharge of their duties, shall proceed to examine such parts of said county as they may think proper to enable them to select such a site as in their opinion shall give the greatest amount of good to the greatest number of inhabitants of said county, as a county seat; and said commissioners, after having made such selection, shall report to the clerk of the County Commissioners' Court of said county a certificate thereof, which certificate of said selection shall be recorded by the clerk of said County Commissioners' Court; Provided, always, that such selection so made shall not be the town of Savanna."

Section 2, of the same act, provided as follows: "That an election shall

be held in the County of Carroll, on the first Monday in August next, at the usual place of holding elections in said county, for the removal of the seat of justice of said county; at which election the clerks thereof shall open two columns, one for Savanna, 'the present seat of justice, and one for the place which shall be designated by the commissioners hereinbefore appointed, and shall receive and record the votes of each qualified voter for one of the aforesaid places as the seat of justice thereafter for said county.

\* The clerk of the County Commissioners' Court shall immediately after the receipt by him of the returns of said election, in the presence of two justices of the peace, open said election returns, compare them, and certify the same to the County Commissioners' Court, and the place having the greatest number of votes shall be and remain the seat of justice in said

county."

Pursuant to their appointment under this law, two of the commissioners, John Dixon, of Lee County, and Moses Hallett, of Jo Daviess County, proceeded, within the time specified, to examine the ground, etc., and on the 17th day of May, 1843, made the following report:

The undersigned (who constitute a majority of the commissioners so appointed to select a site as a county seat for said county), who, after having examined said county with a view of the best interests of the greatest number of inhabitants of said county, and after taking into consideration the liberal donation to be secured to the county commissioners of said county for the use of the people thereof, do, by these presents, make known and declare that the site selected, as aforesaid, is the south half of the east half of the southeast quarter of section one (1), township twenty-four (24) north, range four (4) east of the fourth principal meridian, and that a substantial stake has been set in the place selected as a public square, to which site we have given the name of Mount Carroll.

As witness our hands and seals this seventeenth day of May, A.D. one thousand

eight hundred and forty-three.

John Dixon. Moses Hallett.

The returns of the August election show that 421 votes were polled on the county seat question, of which Mt. Carroll had 231, and Savanna 190. There were only four precincts, or voting places, at each of which votes were cast as follows:

Precincts.	Mt. Carroll.	Savanna.
Savannah		130
Cherry Grove	46	16 38
Elkhorn Grove		58 6
Majority for Mt. Carroll	231	190 41

The report of the commissioners to re-locate the county seat was entered upon the journal of the County Commissioners Court at their September session, 1843. In August the people had voted and the result was known, so that at this session the commissioners inaugurated measures looking to a removal of the county offices from Savanna. John Wilson was appointed as an agent for the county to demand the execution of a warranty deed from George W. Christian to the county for the land he had agreed to donate to the county if the county seat was located at Mt. Carroll, and also to superintend the division of the Emmert, Halderman & Co. tract into town lots, etc., and to give public notice of the sale of lots and to sell on such terms and conditions as the county commissioners should direct, to receive notes, execute title bonds and deeds to purchasers under his proper hand and seal, for and in behalf of the county," etc.

The immediate site designated by the locating commissioners by driving a stake into the ground, was at or near the west line of Main Street, on the top of the hill near the Baptist Church. Upon the first organization of the county, the choice of a name was left to the settlers in Cherry Grove Precinct, the most of whom were Marylanders, and they named the new county in honor of that grand old patriot who wrote his name to the Declaration of American Independence, "Charles Carroll, of Carrollton." From the point where this stake was driven in the earth, the ground sloped in all directions, and was elevated above the surrounding country. The name of Mount Carroll was given to the new county seat—a place before unknown by any name except Emmert, Halderman & Co.'s Mill Site.

#### THE FIRST COURT HOUSE.

December 5, 1843, Col. Beers Tomlinson, one of the members of the Board of County Commissioners, was "appointed agent for the County of Carroll to contract for the building of a court house of the following description, to-wit: Thirty feet by forty on the ground; a basement of stone sixteen inches above the surface of the earth, two feet thick. The first story to be eight feet and nine inches high in the clear, divided into four rooms, entrance and one flight of stairs as marked on plat number one on plan on file in this office. The timbers of the lower floor to be good substantial sleepers; the joists of the second story floor to be ten inches deep and two inches thick and twenty inches apart from centre to centre. The second story to be eleven feet high, to be finished according to a specified plan in this office. Roof, cupola, cornice, and frontispiece all to be finished according to the last above named specified plan. The walls of the building above the basement to be brick; first story walls to be sixteen inches thick or the length of two brick; flues suitable to receive stove pipes prepared in each room; doors to each room containing six panels each and one and a half inches thick; outside doors to be two inches thick. Floors to be of good white oak, tongued and grooved, one and a quarter inches thick. The roof covered with good merchantable pine shingles. The building to be painted throughout-outside and inside-the whole building to be finished on or before the October term of Circuit Court of Carroll County, A.D. 1844, in accordance throughout with the plan on file in this office, to be built of good sound material, and built in a workmanlike manner. If it should be necessary, our agent, in entering into a contract with builders may make such slight changes in the above specified plan as may be deemed proper."

A sale of lots was advertised for the 20th of November, A.D. 1843, at one third cash in hand, one third in six months, and the remaining one third in twelve months from the day of sale, secured by the notes of purchasers, the county commissioners giving title bond for deed when last payments were made, the county commissioners stipulating to receive specie, current paper and county scrip in payment for lots, etc. The day of sale came, but in consequence of objections raised by the Mill Company, no sales were made. In agreeing to donate forty acres of land and one thousand dollars in money to the county, if the seat of justice were located adjacent to their mill property, the company understood and expected that the site for the court house would be selected near the line dividing their land from the forty acres they would deed to the county, that they might be equally benefitted by the nearness of the public buildings to them. But, when Mr. Wilson, the county clerk and special agent for the county to

superintend the division of that forty acres of land into town lots, selected the site for the court house, etc., instead of locating the court house square on the northwest corner of the land donated by the Mill Company, he selected the county square near the centre of the forty acres, and hence the objections of the company. That company not only objected to the measures, so far as they had been prosecuted by Mr. Wilson, and to the sale of lots as a violation of the agreement entered into when they donated the land, but refused to pay the thousand dollars which they had offered in addition to the land. The county needed public buildings. The treasury was empty, the people were poor, and to raise a sum sufficient to build a court house, etc., by taxation, would have imposed a heavy burden upon the settlers—a burden they could not carry. A thousand dollars in those days was a "bonanza" to Carroll County, and it was to the public interest to secure the money offered by the Mill Company, as well as the forty acres of land. A compromise was made on terms offered by Emmert, Halderman & Co., to this end: that, if the county commissioners would deed back to the company the forty acres which they had donated to the county and release them from the payment of the one thousand dollars they had offered, and also deed to them the Christian tract of thirteen acres, they would give a sufficient number of acres of ground near their mill, and build thereon a court house, and deed the same to the county. The terms were accepted, and the present public square was surveyed out and the erection of a stone court house commenced and completed on the northwest corner of the square, which served the county until the present handsome brick temple of justice was completed, in 1858. Afterwards, with a frame addition built on the north side, it was used and occupied by Messrs. Blake & Stowell as a hardware store. It was burned down in October, 1872.

Nathaniel Halderman, of the firm of Emmert, Halderman & Co., seems to have been the representative, or business man, of the Mill Company, and to have conducted all their business matters, particularly in arranging and adjusting the differences that came up between his company and the county, and to no one man, perhaps, is there due a greater degree of credit for the inauguration and management of the public interests of Mount Carroll than to Nathaniel Halderman, who, though now nearing the last of the years allotted to man, is remarkably well preserved, intellectually and physically, and one of the most active business men of the community, and

highly respected not only at home, but abroad.

March 6, 1844, while the county commissioners were in session. Beers Tomlinson, building agent for the county, submitted his first report, in the words following, to-wit:

To the Honorable County Commissioners Court, of Carroll County, Ill.—Gentlemen: In conformity to required duties, on the first day of January, '44, I presented a blank bond, received from the clerk of said court, to Messrs. Emmert, Halderman & Rinehart, to be executed by them to the people of said county, which they refused to sign. stating that the bond required more of them than they agreed to perform, which was the addition of a cupola, bell, frontis and elevation of the upper floor. With that alteration they would sign said bond. Accordingly a bond was drawn, copied from the original, with the above exceptions, and signed by David Emmert, N. Halderman and S. M. Hitt, for the completion of said house as required in the original blank bond. At a subsequent period, I made a verbal contract with the said Emmert & Halderman, to put up the said house with stone instead of brick. The last named alteration was, that the building should be 31 by 41 feet, instead of 30x40. I am informed by said E. & H. that about one half the stone is now on the building spot. Thus far I have gone and no further.

Very respectfully your humble servant,

Second Report.—At the June session of the County Commissioners Court, Mr. Tomlinson presented his second report, as follows:

To the Honorable County Commissioners Court of Carroll County, Ill.—Gentlemen: Since my last report, I have made no alteration in the construction of the court house. The men who are engaged in putting up the building are progressing as fast as can be expected. The walls are stone instead of brick, as was calculated in the first place, when the contract was made. The first story of the wall is laid, and the work appears to be done in a good, substantial, workmanlike manner, and the house will be completed by the first of October next, and I see no reason why the next Circuit Court should not be held at Mount Carroll. All of which is respectfully submitted. 3d June, 1844.

B. Tomlinson.

## Tuesday, June 4, 1844, the County Commissioners Court

Ordered. That the several officers of this county who are required to hold their offices at the county seat, move their offices from Savanna to Mount Carroll on the first Monday of September next, and that Henry Smith, Esq., be required to procure suitable offices at said Mount Carroll, to be occupied by said officers, etc.

Careful inquiry fails to locate the offices after their removal here anywhere except in the court house. As it was only about one month after their removal here until the court house was finished, if they occupied any other quarters, it must have been in Mr. Wilson's private residence—a house that stood on the corner now occupied by the bank block, at the corner of Main and Market Streets.

When Emmert, Halderman & Co. entered into a contract to build the court house, they exacted a guaranty from the county authorities that, when completed, it should be open for a period of ten years to religious meetings and such other public gatherings as oceasion and the necessities of the time demanded. July 4, 1844, the building had so far advanced towards completion that it was fitted up and decorated with evergreens, etc., for a celebration of our nation's birthday, which was the first time the day had been publicly observed and respected in Mt. Carroll. Hon. Thomas Hoyne, then of Galena, but now of Chicago, and at one time not long ago mayor de jure of the latter city, was orator of the day, and although there have since been thirty-three recurrences of the day, nearly all of which were publiely observed, none of them were more happily spent. In pioneer life there is a soul and a feeling—a genuine spirit of hospitality and sociability that is comparatively unknown when a country grows older and richer. Pent-up conventionalities and self-constituted castes do not interfere to eripple the truer inwardness of the human soul. Distinctions and fashions do not turn up their noses at their neighbors. The people more fully believe in the truth of the sentiment that "all men are created free and equal" than they do in later years, when farms have been opened and made remunerative, fine houses made to take the places of log cabins, cities to supersede wayside post-offices, and finely-constructed church edifices, with their cushioned pews, to supplant the old log school houses and primitive dwellings as houses of worship. These modern achievements are well enough in their way, but they cripple rather than develop the grander and nobler attributes of the human heart, and dwarf that gennine hospitality and sense of humanity that obtains among pioneers everywhere.

The first session of the County Commissioners Court held in Mt. Carroll, commenced on Monday, the 2d day of September, 1844. There were present of the old board, Henry Smith and John C. Owings. Beers Tomlinson had been succeeded at the August election by Henry B. Harmon, who presented to the board his certificate of election, when the oath of

office was administered to him by Leonard Goss, P.J.P., and he entered upon a discharge of the duties of a county commissioner.

During this session of the commissioners (on Wednesday, the 4th), the

court

Ordered, That the debt of Carroll County in the hands of Emmert, Halderman & Co., amounting to six hundred dollars, is this day funded as follows: Said indebtedness to be paid at the expiration of two years, in six equal instalments, with interest payable half yearly, at the rate of eight per cent per annum; and the elerk of this court is authorized and required to give bonds in accordance with the above agreement, the evidence of the original indebtedness, as above, having been given up in open court and paid over to the treasurer. Also

Ordered. That John Wilson, clerk of this court, be our agent to procure suitable furniture for the court house, and to see that the same is put in readiness for holding court

in October next.

The next session of the County Commissioners Court was held in December, the recorded proceedings of which show that Emmert, Halderman & Co. were allowed \$50 for two stoves and seventy pounds of pipe, including three elbows, and that Leonard Goss was appointed to take possession of the stoves on behalf of the county, and directed to appropriate one to the use of his office (Circuit Clerk) and the other to the use of the room designed for the use of the County Commissioners Court. From these several orders last quoted, it would seem that the court house had been completed and turned over to the uses of the county, but, in hunting over the journal, the writer could find no record of the fact—an omission that should not have occurred. But oral evidence, as well as an order directing County Clerk Wilson to procure the necessary furniture and prepare the building for the fall term (1844) of the Circuit Court, the completion of the court house is fixed about the first of October of that year. In the completion of the building, Emmert, Halderman & Co., as shown by an order made at the March term (1845) of the County Commissioners Court, had done extra work to the amount of one hundred and fifty-six dollars, to secure the payment of which the following contract was entered into by and between the county commissioners and Emmert, Halderman & Co.:

They (Emmert, Halderman & Co.) shall be permitted to rent out that part of the court house used as a school room, at a reasonable price, until the above amount (\$156) is raised, provided such time shall not exceed a term of ten years from the 10th day of October, 1844; and unless the above amount is raised as aforesaid, then the above order to be void, and no liability resting upon the county. It is also understood that said room is at all times to be open for county purposes, free of charge. The said Emmert, Halderman & Co. are further required to report semi-annually the amount received as above, which shall be credited on this order.

On the margin of this order appears this endorsement:

This contract cancelled and contract given up, March 4, 1847.

This, it seems, completed in good faith, all matters between Emmert, Halderman & Co. and the county commissioners, in relation to the build-

ing of the court house.

Nearly six years had come and gone since the county was organized and the first election of county officers in April, 1839. The county had increased largely in population and wealth, and, so far, its public affairs had been earefully and economically managed. The liberality and enterprise of Emmert, Halderman & Co. had provided for the county a court house amply sufficient and commodious for any new county, and one that answered well for nearly twenty years, thus enabling the people to avoid making a debt, or subjecting them to heavy taxation for public building

purposes. This liberality and public spirit of the founders of Mt. Carroll, Eminert, Halderman & Co., provided the means by which the county could prepare themselves against the day when a larger and better court house would be needed.

### FIRST SETTLEMENTS.

Thus far only the first settlement at Savanua, the history of the organization of the county, the re-location of the county seat, the building of the first court honse, etc., etc., have been followed. To render our undertaking more complete and comprehensive, the settlement of the different parts of the county will now be taken up, that the names of the first settlers

and some of the pioneer incidents may be preserved.

Taking these settlements in their regular order, we return to Savanna, to add a few additional items that were omitted in the beginning of these pages for want of the proper data. After the work had been commenced, the writer visited Dr. E. Woodruff, of Savanna, to solicit his aid in making some corrections and supplying some important dates, etc. While on that visit, that very courteous and intelligent gentleman kindly consented to "hunt up" sundry items of Savanna's early days, without which this history would be incomplete. True to his word, as he has ever been to all his promises, Dr. Woodruff remits to these pages the missing links in the history of that part of Carroll County of which he has been an honored, respected and useful citizen and representative man for over forty years.

SAVANNA, ILL., Nov. 19, 1877.

H. F. Kett & Co .- Dear Sirs: I wrote to Mr. Pierce, at Hampton, Ill., for items of interest to your praiseworthy undertaking—the "History of Carroll County," but, owing to the death of his sister, Mrs. Rhodes, his attendance at her funeral, etc., I did not receive an answer until this morning, when I received the following:
"Mrs. Mary Jane Rhodes, whose death is referred to above, was the first white child

born in what is now Carroll County. She was born May 8, 1829, and died Nov. 14, 1877.

"The principal tribes of Indians here when the settlement at Savanna was commenced were, the Foxes, Keokuk, chief; the Sacs, Black Hawk, chief; and a few Winnebagoes and Pottawatemies."

The first marriage occurred (I think) in 1835, when Vance L. Davidson was married to Harriett M. Pierce. They subsequently moved to California, where they were still living

at last accounts.

Marshall B. Pierce, (now of Hampton, Ill.,) and Julia A. Baker procured the first marriage license after the county was organized, and were married by Benjamin Church, Justice of the Peace, Aug. 25, 1839.

We had occasional preaching, as a preacher happened among us. No church record prior to 1858 is known, to my knowledge, although there was an M. E. Church organization as early as the Spring of 1838, but I can not give you any definite information about it.

The first death of which I have any positive knowledge was in the family of Luther II. Bowen, when they lost an infant son. The second death was in the same family, in the Fall of 1837, when the wife and mother followed the infant son to a home beyond the skies.

The first church edifice was erected by the Methodist people, in 1849.

The first steambout to land at Savanna was the "Red Rover," Captain Throckmorton, that stopped to take on wood-red cedar, cut along the bluff's above town. In these days, when cedar posts, for fencing posts, etc., are worth twenty-five cents each, that kind of fuel would be rather expensive.

The land upon which the town of Savanna was built was patented by A. Pierce and George Davidson. I think Vance L. Davidson also patented some, but I can not say

now what part, or how much.

M. B. Pierce says in his letter to me: "Father's house was a hospital for the sick of the whole country for several years, which was the cause of Savanna bearing the name of being a sickly place, bilious fever and ague being the principal diseases." And again he says: "Rattlesnakes were very plenty and denned in the bluffs above town. For the first few years we used to go snaking, and killed hundreds of them as they came out of their dens in the spring." Since my acquaintance with him, I have often heard him relate snake stories of his boyhood's days.

James Craig built the first saw mill. It was built on Plum River, about two miles

east of town, at the site now occupied by Messrs. Wood & Kitchen's flouring mills.

The Winter of 1842-3 was a long and cold one. Snow commenced falling in October, and did not entirely disappear until late in April. On the 10th of April, 1843, we crossed the Mississippi River on ice, with four yoke of cattle, hauling bridge timber. During the Winter, owing to the severe and intense cold and deep and continued snow, stock of all kinds suffered severely, and a great many cattle starved and froze to death. The like of that Winter has never since been experienced.

Very Respectfully and Truly Yours,

E. WOODRUFF.

The 4th of July, 1876, was celebrated by the Mt. Carroll people in right royal style. In perfecting their arrangements, C. B. Smith, Esq., was selected as orator of the day, and Volney Armour, Esq., was appointed to prepare and read a historical sketch of the early history of the county, which was subsequently reproduced in the Carroll County Mirror, running through several numbers of that paper. While compiling this book, these papers were placed in possession of the writer, and very materially assisted him in perfecting his chain of history, and especially in regard to fixing the dates and names of the settlers in the different parts of the county—facts now under consideration. Referring to the condition of Savanna when the first settlers came there, in the Fall of 1828, Mr. Armour said:

Above the place where the Irvine Saw Mill used to stand, extending from the blufs nearly to Main Street, the timber was splendid. The trees, however, were all dead, having been girdled by the Indians a year or two prior to the arrival of the settlers. Some of these trees were more than ten feet in circumference. The near neighbors were the few settlers at Albany, White-side County, Dixon, Lee County, and Hanover, Jo Daviess County. Each of the first settlers brought with them a pair of cattle, with which they did their logging and breaking. They planted the first crop ever east into the bosom of the prolific earth of Carroll County in the Spring of 1829, and while they planted, the Lord watered; yet the earth would have brought no increase except that the boys and girls had been kept by day scaring the countless millions of birds of every kind and hue from devouring the germinating seed in the Spring, and the ripening corn in the Fall; and the men and boys had kept in check the hundreds of raceoons that came upon their fields, like the plagues of Egypt in the night. But perseverance and industry conquered, and the settlers gathered a harvest of golden grain, that gave proof of the fatness of the land. M. B. Pierce says that we of to-day have no idea of the throngs of birds that filled the groves and made vocal the solitudes around, nor of the wild fowl that swam in the sloughs and creeks at that time. I gather from what he says that they swarmed around Savanna then like the grasshoppers on the plains and prairies of Colorado. \* \* \* \* \* The Indians at that time were numerous and friendly, and, for a trifling compensation, shared the products of the chase and fish from the streams. These substantials, as well as delicacies, the mere thought of venison, wild turkeys, prairie chickens, and ducks, geese, woodcock and snipe, in their season; and occasionally buffalo meat, as countless hereds of bison then roamed the prairies of Iowa and Minnesota. Whether these settlers hankered after the flesh-pots of Egypt, such as

In the Spring of 1830-1, John Bernard settled in what is now Washington Township, at the Hartfield place. Hayes and Robinson settled on the George Fish farm, the same Spring. Corbin (heretofore mentioned) on the land now included on the Noah McFarland farm. Corbin's house or hut was built in a tree about ten feet from the ground, to avoid snake bites, rattlesnakes then abounding in all this region. An idea of how numerous were some of the fur-bearing animals around the Dyson neighborhood, in York, may be reached by a statement of the fact that M. B. Pierce and another man, in five weeks, killed 1,600

muskrats, the skins of which brought them the snug little sum of \$200 per man.

Mr. Armour next referred to the breaking out of the Black Hawk War and the attack made by the Indians upon the Savanna settlement, an ac-

count of which we have already written, and the statements are so nearly alike that a further mention would be entirely superfluous, hence the omission of this part of his address. Resuming an examination of the address from which we are copying, the speaker continues:

Aaron Pierce was Savanna's first tavern keeper; he even commenced entertaining strangers while living in the old council house, and still continued afterwards. He built the present Chambers House in 1836-7. Luther II. Bowen built the Woodruff House, which was first called the Mississippi House. These hotels were built in anticipation of a glorious future for Savanna. During the Winter of 1835-6, the Legislature of Illinois inaugurated its grand scheme of internal improvements, embracing about 1,350 miles of railroad. One of these contemplated lines was intended to terminate at Savanna, and had this road been built at that time, Savanna would, no doubt, have become one of the most important cities of the state. What Quincy is, may be safely regarded as a fair representation of what Savanna might have been. It was in anticipation of this supposed future that these hotels were built. They were then the best hotels in all this region of country. It is sad, even at this late day, to contemplate what possibilities for Savanna were blasted by the financial tornado of 1837.

The late Luther II. Bowen, probably the most enterprising citizen Savanna ever had, came to the state in 1832, and assisted in the early surveys of the northwestern territory. Although he came to Savanna several years after the Pierces, Davidsons and Blundells, he became the original proprietor of the town, in connection with some Quakers by the name of Murray, of Phitadelphia. Settlers came in slowly until 1833 and 1834, when there was a very noticeable increase. Stephen N. Arnold, who gave his name to the landaffairs of the county. Nathan Lord and Elijah Bellows settled in the Savanna district about the same time. At the April election, 1839, when the first board of county officers was elected, Savanna precinct cast 127 votes, of which 60 were residents of the village. This, according to the established rule of estimating five persons to each voter, would fix

Savanna's population at that time at 300 men, women and children.

CHERRY GROVE.—This settlement next claimed Mr. Armour's attention: "The first settlement of any locality is always around a grove, if there be one, or along roads of travel, if there be any. Carroll County was not an exception to the rule, for we find that our first settlers, except those at Savanna, who came there to found a village, settled at Elkhorn Grove. Chambers' Grove, which, in fact, is a part or branch of Elkhorn Grove, and Cherry Grove, in the immediate vicinity of the route of travel from Dixon's Ferry to Galena, but as Chambers' Grove is almost entirely in Ogle County, we will have but little to say about that old-time land mark. At which particular grove the first settler marked his elaim and reared his hut or cabin, is not very clear, as no record of the event seems to have been kept. But, from the best and most reliable data to be had, the first settlement is credited to Cherry Grove, and was made by Thomas Crane; and from the fact of his having built a log or block house in the grove, a little east of the Garner Moffett House, he must have had some companions or associates. It is also presumable that he had some knowledge of Indian character, for he surrounded his house by an abatis\* to protect its inmates from surprise. The walls of the house were pierced with post holes, and the abatis was large enough to include within it a small garden. For many years this old house offered shelter and protection to all new-comers and wayfarers. Geo. W. Harris and family found shelter within it in 1837; David Emmert and family in 1840; and the father and family of W. A. J. Pierce in 1841. Numerous other families whose names are not remembered at this late day, also found temporary homes beneath the old house's friendly roof and within its protecting walls.

\*A species of fence placed in front of a breastwork, or on a glacis, for the purpose of impeding the advance of an attack. It is usually made of felled trees, with the branches pointed outward.

"Shortly after the close of the Black Hawk War, Thomas Crane sold his claim to Samuel M. Hitt, of Maryland, who afterwards became prominently identified with the public affairs of Ogle County, and Crane removed to what was subsequently known as Crane's Point, in Stephenson County. Francis Garner, wife and family, including five or six children, came here from Sonthern Illinois soon after the Indian troubles were conquered. His youngest daughter, Mary, and probably Jane, also (but of this I am not certain), was born in Carroll County. Garner had been one of the army against the Indians, and he selected his claim when he was en route home,

after his discharge at Galena.

"In 1833, Wm. Thompson settled either at Cherry Grove or Arnold's Grove. If at Cherry Grove, he soon sold out and took up the claim of the old Arnold and Henry Strickler places. Levi Walden (or Walker) took up a claim the same year. George Swaggert came the next year, and soon after his arrival his wife died. She had selected the place for her burial, and hers was the first grave in the Cherry Grove graveyard. Garner Moffett came in 1835, and purchased a claim, probably Swaggert's. Moffett lived in the original log house until 1846 or 1848. Wm. Daniels came in 1837, and made a claim on the creek near Lanark, where George Ransover now lives. This was the pioneer claim—away out beyond the frontier line of settlement, and was considered a bold move on the part of Mr. Ransover. In 1837, George W. Harris, another Marylander, came to the Grove, more to look after and take care of Hitt's interests than as a settler. He first lived in the old, fort-like house built by Crane, and kept a kind of tavern therein for three years, when he built the old Cherry Grove House for Hitt, which he also occupied for a time, as did also David Emmert in 1840 and 1841. Emmert was succeeded by a Mr. Pierce. John Iler and Peter Meyers came about the same time that Harris came. Some time about 1835 or 1836, a line of stage coaches was established between Galena and Peoria, via Dixon's Ferry. The line was kept up until 1846, and made a station with Harris as long as he remained at Cherry Grove, and when he removed to Plum River, his place there was made a station, also. Emanuel Stover afterwards came into the ownership of the farm on which the Cherry Grove House stood, and either Mr. Stover, or some one to whom he sold it, removed it to Lanark, and it now makes a part of the Taber House barn.

Sarah, daughter of Garner Moffett (now the wife of Emanuel Stover),

was born in 1837, and is the oldest native resident of that vicinity.

When Harris left the Grove, he took the claim that is now covered by the farm of Samuel Ludwick, on Plum River. In 1847, he moved to Mt. Carroll, where he was postmaster from 1853 to 1861—eight years, and justice of the peace for a much longer period. He died in 1875. Jas. Mark came without money or property in 1837. In 1841 he was living in an 8 by 10 pole shanty on his claim, east of where H. F. Lowman now lives. Nathan Frisk, Israel Jones, and Bradstreet Robbins made claims about 1838-9. Frisk located on the north side of the Grove, Jones at the Big Springs near Shannon, and Robinson east of the Grove—Jones venturing further out than any settler had ever attempted before. Some time previous to these last-named accessions to the Cherry Grove settlement, the father of John Laird either selected or bought a claim. When George Swaggert left the Grove, he bought the claim of Wm. Thompson, who in turn took up the Shultz farm in Woodland, which, a few years later, he sold to Daniel Arnold and Henry Strickler, and in 1838, together with S. M. Hitt and

Daniel Christian, bought the Otis and Mathews claim to Mt. Carroll and vicinity, and in 1841-2 lived where Hartman now resides. In later years, he took up the farm two miles southeast of Mt. Carroll, where he died in 1856 or 1857.

"John C. Owings came to the county in 1834, from some one of the Southern States, and settled a little to the southwest of the Grove. He was a man of energy and influence, and a kind of leader or representative man, and served for a number of years as a justice of the peace, and also as postmaster. He removed from the county in 1868, and now lives in Iowa.

"Garner Moffett, of whom mention has heretofore been made, was a kindly, genial gentleman, of fair talents and some degree of culture. He filled several offices of trust and honor, always being elected by large majorities, notwithstanding he was a Democrat, and the county decidedly Whig. He was a member of the Constitutional Convention in 1848, and died in 1856, respected and regretted by every citizen and acquaintance."

Elkhorn Grove.—This settlement dates back to 1830, at which period John Ankeny and Thos. Parish built cabins on the east side of the Grove, both near, if not both on, the Harry Smith place, but both left about the time of the breaking out of the Black Hawk War, in 1832. So far as known, neither one of them ever returned to their claims—in fact, Parish was never heard of afterwards, while Ankeny turned his attention to keeping a hotel or tavern at Buffalo, a few months after leaving his claim. This beginning excepted, Elkhorn Grove remained an unbroken, undisturbed wild until about 1834, when Levi Warner settled on the south side of the Grove. A surveyor by profession, he was elected county surveyor at the first county election, in April, 1839, and re-elected for several successive terms. He came here a bachelor, and remained in "single blessedness" for a number of years. John H. Hawes now lives where Warner first settled. In 1835 Alvin Humphrey settled at the northeast corner of the Grove, and Caleb Dains and Thos. Hughes at the southeast corner. Humphrey was a great wag, and a great many of his "jokes" are still remembered with broad faces. John Knox and family, including Geo. W. Knox, came about 1834 or 1835, and made a claim on the south side of the Grove, where he "set out" the first orchard planted in the county. Geo. W. Knox now occupies the old home place. In 1835, John Ankeny returned to the Grove. Uncle Harry Smith and Samples M. Journey settled at the Grove in 1834 the first-named on the land where he now resides, and the latter a little further to the east, on the farm on which Ransom Wilson died a short time ago. Miles Z. Landon, Elder John Paynter, Joseph Steffins, Manasas Neikerk and Lyman Hunt came soon afterwards.  $\Lambda$  rapid tide of immigration now set in, and among them came a number of our now most prominent citizens. In 1837, Elijah Eaton built a saw mill—the first in the township. The same year the people of the Grove celebrated the 4th of July with great pomp and ceremony, at the place of Alvin Humphrey. Felix Connor delivered the oration, and a right good one it is said to have been. In 1834, a millwright named Peters settled on Elkhorn Creek bottom, near the present village of Milledgeville, but, falling sick, he gave up his claim to Jesse Kester, who improved it with a saw mill. Kester subsequently sold out his claim to Adam Knox, who built the grist mill. In 1839, his daughter, Eliza J., was born, which was the first birth. Soon after, his son Albert died, which was the first death at or near Milledgeville. In 1844, a post-office was established there, and Jacob McCourtie

was appointed postmaster. At that time, Milledgeville (it is said) was a larger place than Mt. Carroll. In 1839, Simeon Johnson and his son, J. B. Johnson, Byron and Nelson Fletcher, and Abel Eastabrooks, the father of L. F., and the other Eastabrooks boys, settled in the present town of Wysox. About this time—some a little before and some a little afterwards—the following named persons had settled in the Elkhorn Grove neighborhood, in which are included the towns of Lima and Wysox: Tilson Aldrich, John Richardson, I. H. Woodruff, Hiram McNamer, Geo. G.Colton, N. Spencer, Alvah Dains, Henry Hunter, E. W. Todds, Chas. Redman, Stephen Jenkins, Philetus Peck, several by the name of Grant, and D. Stormer.

"With but few exceptions, these settlers hugged the Groves, only the boldest of them venturing out on the prairie. The sweep of the winter winds, it was thought by some, would render the prairie practically uninhabitable. Others could not bear the idea of removing so far away from the timber. Two gentlemen who had sold their farms in Pennsylvania, came to Milledgeville in 1840, with the intention of investing their means in lands thereabouts, and rearing stately homes on the broad fields nature had cleared. Some parties had accompanied them to show them the beautiful prairie between Milledgeville and Cherry Grove, etc. After traversing the broad and undulating expanse, vaster than anything of the kind their imagination had ever pictured, they came to the conclusion that the prairie was and must forever remain worthless, because it could never be inhabited to any extent for want of timber. So they repacked their dollars, turned their backs upon that garden-spot of nature, and re-invested their wealth in rocks and mountains and hills and timber of Pennsylvania.

"A Mr. Ingalls was the first school teacher in the Elkhorn Grove neighborhood, and taught in what is now known as the Centre School House

District."

Mount Carroll.—"Samuel Preston, Sr., made the first claim and was the first settler in Mt. Carroll Township. His claim covered the water power of Fulrath's Mill and what has ever since been known as 'Preston's Prairie.' The same day, Paul D. Otis and Granville Mathews made a claim of the land and water power at Mt. Carroll, which afterwards became the property of Emmert, Halderman & Co. These claims were made some time in 1836 and in 1837. Messrs. Otis and Mathews built a cabin near what subsequently became the Christian homestead, and into which Mr. Mathews removed his father. As already stated in these pages, Otis and Mathews sold their claim to Geo. Swaggert and others, and they in turn sold it to Emmert, Halderman & Co., who were the real founders of Mt. Carroll.

"In the Fall of 1836, Nathan Downing took a claim that is now known as Kinney's Farm. Nathan Downing sold his claim to his brother, Heman Downing, within a year afterwards, who continued to occupy and improve

it until 1856, when he sold the farm to John Kinney.

"The first white child born in the Mt. Carroll settlement was a daughter to Nathan Downing, born in the Spring of 1837. When this daughter grew to womanhood, she was given in marriage to Gideon Carr. This same Spring, Rezin Everts took up the land now known as the Trail Farm; and Samuel S. Bayless claimed a part of section 12, at the present fair grounds. He laid off a town there, which, in honor of the capital of his native state, Virginia, he called Riehmond. He made liberal offers of lots to settlers, and two small houses were built, but the financial troubles of

1837 killed Richmond, and blasted the hopes and expectations of its founder. Otis and Mathews, like a great many other claim-takers, were greedy and tried to 'slide' their claim over on to Bayless', but he 'didn't scare worth a cent,' and wisely held on to his claim. In 1839, a post-office was established at Richmond and was entered on the post-office records at Washington under that name. When the Whigs came into power under Harrison, in 1841, the 'Richmond, Carroll County, Illinois' post-office was stricken from the list of U. S. P. O.'s, and has never since been known by that name. A little circumstance in connection with the appointment of the first postmaster at Richmond is worthy of preservation. A part of the settlers wanted old 'Squire Chas. G. Hawley for postmaster, and another part of them wanted Heman Downing. Both were Whigs. The appointing power (Van Buren's) was Democratic, so Downing's friends ventured to assert in their petition that he was a Jeffersonian Democrat, thinking that would be an irresistible and unanswerable argument in his favor, and sure to settle the question—and it did. Both parties handed their petitions to Luther H. Bowen, postmaster at Savanna, who was a Democrat. He looked over the petitions and made this simple endorsement on Downing's: "He is a Whig." He said nothing about Hawley's politics, but Hawley got the post-office.

"In the Spring of 1838, Daniel Christian moved on to the Otis and Mathews claim and built the old saw mill down the creek. Wm. Mackay (the elder brother of Duncan Mackay) and John George leased and ran the mill for some time. This year Heman Downing built the first frame barn of any size in the county. Its sills and posts and beams and girders were made of hewn oak timber, and, as was the practice in those days, they were large and heavy, and required the united strength of all the settlers between Plum River and Cherry Grove to raise it. It was the model barn of the

county in those days, but its glory departed before many years.

"In 1838, Geo. W. Stewart settled on the Samuel Hayes farm, on the Savanna road, and a man by the name of Hinckley settled on the land now


covered by the Daniel Crouse farm.

"Somewhere about 1838 (the exact date is unknown), John Kinney, Joseph Ferrin, Rezin Everts and others were fishing down Carroll Creek, early in the Spring, and all at once they heard a hissing and rattling noise, and, looking around, they found themselves overtaken by hundreds of rattlesnakes that had come out from their dens to sun themselves. They quit fishing and went to snake-killing, and when none but dead ones were to be seen, they took an inventory of the stock on hand, and found that they had disposed of one hundred and ninety, and they didn't think it was a very good day for snakes, either! They had more snakes than fish.

"In 1839, Mr. Whipple, a travelling Presbyterian minister, preached the first sermon on the prairie. The first school was taught the same year, by Sarah J. Hawley, in the upper part of the senior Preston's house.

"Previous to the time which we have reached in the history of the county, Sidney and Lewis Bliss, John O'Neal, Benj. Church. Jos. Ferrin, John Kinney and a few others had settled on Preston Prairie, and David Masters a half a mile south of the Mt. Carroll depot.

"A man named Leonard built a grist mill in 1838-9, at the site of the mill now owned by Adam Fulrath. The mill-stones were quarried from the Galena Limestone that crops out along the creek, one of which may still be seen at the Fulrath mill."



Garner Moffett



Mount Carroll.—" David Emmert and family, of Pennsylvania, came to Cherry Grove in May, 1840, and kept the Cherry Grove House for a while. In the Fall of 1841, N. Halderman, also, came into the county, and, stopping at Cherry Grove, made Emmert's acquaintance, and entered into an arrangement with him to build a mill somewhere in the county. Their attention was directed to the Mount Carroll mill site, which Halderman examined some time in the month of November, and being fully satisfied with its advantages, a mill company was formed, the site purchased, and operations commenced. The company was composed of David Emmert, N. Halderman, John Rinewalt, and Thomas Robinson, of the firm of Irvine & Robinson, of Pittsburgh, Pennsylvania. A log house was built at "Stags' Point," on the ground now occupied by the residence of I. P. Sheldon, and in January, 1842, the Emmert family moved in and occupied About this time Halderman fell in with Daniel Hurley, at Cherry Grove, who, with Hugh Slowey and one or two other men, were en route for Galena hunting a job of work. Halderman entered into a contract with Hurley to build the dam and lay the foundation of the mill building. Some twenty men were employed on this work, quarrying the stone for the mill, etc., all of whom boarded with Emmert. The next dwelling houses were built by some of the men employed in the mill enterprise. Jesse and Thomas Rapp settled here in 1842, intending to unite their fortunes with the mill company, but subsequently changed their minds. Jesse Rapp built the first house south of the stone hotel (now the Chapman House), soon after the town was laid out, some two or three houses having been built in advance of the survey. The first season after the survey, a man named Goltman built a house on the lot subsequently occupied by John S. Miller's store. The same year a house was built on the first corner south of that now occupied by the Chapman House. Until 1844, when the Chapman House was built, this was the largest and best house in town, and was used as a boarding-house by Thomas Rapp. Soon after the completion of this (then) somewhat aristocratic house, Harlan Pyle built another one just west of the mill-race, which was afterwards rebuilt by Evan Rea." Thus commenced the settlement of Mount Carroll, and here the settlement will be left to be taken up again in a local history of the growth and prosperity of the city.

YORK.—To Norman D. French belongs the honor of pioneering the settlement in this division of the county, where he made a claim in 1835; broke up some ground in 1836; built a cabin in 1837, and raised his first crop in 1838. Mr. Armour says he had, by his early experience among the hills and mountains of Vermont, become disgusted with them, and while assisting in the United States' survey of the lands along the Mississippi, selected the site of his present home. William Dysen, Sr., and his sons, William, Jr., and Hezekiah; his son-in-law, Russell Colvin, and George Helms, a relative, came in 1836. These new settlers, because of the numerous gushing springs to be found there, made their claims along the bluffs. A year or two later, a man named Edgerly settled near French, and William St. Ores and Jacob Potter settled just west of the centre of town 23, range 4-probably on section 9. No other settlements are recorded until 1838, when Col. Beers Tomlinson located on the lands now occupied by his son, Beers B. Tomlinson. When Col. Tomlinson came to Carroll County to locate a new home his attention was directed to York by Samuel Preston, Sr., who says of him: "Colonel Tomlinson was a man of dignified presence, and would at once be recognized as a man born to lead and not to follow. Yet he had none of those airs of loftiness suggestive of the great 'I' and little 'U' that characterize some men. His nature was social and jovial, and he relished a joke equal, to the best in that line. His wife was a Bailey, and he was soon followed to his new home by that family and their kindred, the Balcoms. His brother, Seymour Tomlinson, and the Athertons came afterwards, but only Daniel B. Kenyon and his sons, and Joshua Bailey, came prior to 1841. Col. Tomlinson was a captain in the war of 1812, and was born almost in sight of old Fort Ticonderoga, and, no doubt had some of the Ethan Allen spirit in him." Levi Kent was York's first school teacher and taught at Bluffviile.

Freedom.—This township has but little history that is not included in that of Cherry Grove settlement. Owen's Point, as it was called, where John C. Owen resided, was in the limits of Freedom, as were the farms of the Moffetts, Marks and Lairds. The Indians were numerous for several years after the Black Hawk War, and as late as 1835–6 a trading post was maintained at Owen's Point, where guns, ammunition, calico, blankets, whisky, red handkerchiefs, beads, etc., were exchanged to the Indians for peltries, etc. The Indians were a source of annoyance and fear, especially to the

women and children.

Salem.—The earliest settlers of Salem, of whom any trace has been kept, were David Masters, George Swaggert, Seymour Downs, William Mackay, Duncan Mackay, and Henry Reynolds, David Masters being the first settler, having selected a claim and built a cabin, in 1837.

ROCK CREEK'S first settlers were David Becker and Zachariah Kinkaid. Becker sold to Daniel Belding. Richard A. Thompson was an early settler,

and the first to introduce cheese-making in the county.

Lima.—John Chambers and Philetus Peck were the first white occupants of this beautiful and naturally rich and attractive section of the

county. Peck came some time previous to 1840.

WOODLAND.—This is the most heavily timbered part of the county, and was first occupied by William Thompson and Moses Wooten. The Hendersons and Gills came in 1842 or 1843, and Uriah Green came about the same time.

These notes on the first settlements in the different parts of the county bring us back to the general history of the county, at the point from which we digressed. A first court house had been erected and was occupied by the various county officers. The first term of the Circuit Court in the new building was held in October, 1844—Judge Thomas C. Browne, presiding. The following named citizens were the

Grand Jurors.— Alvin Humphrey, Samuel Drain, David Becker, James McCourtie, James Webster, E. Longsdon, Royal Cooper, David B. Hartsough, James Burnett, Thomas B. Rhodes, Vance L. Davidson, Francis Garner, Israel Jones, John Johnson, Peter Atherton, Griffith Carr, G. W. Dwinnell, R. R. Brush, Harlan Pyle, Beers Tomlinson, William Harmon,

Alexis Bristol, B. C. Baily—23.

Petit Jurors.—David L. Bowen, Nathan K. Lord, William Blundell, Anson Closson, Butler E. Marble, John P. Garr, Walton Thomas, Jared Bartholomew, Samuel McHoes, Stephen Goff, Thomas Hough, Benjamin Church, William Owings, John Pierce, Jr., Robert Beatty, John Fosdick, Hiram McNamer, J. C. Shottenkirk, William Lowry, Cyrus Kellogg, Lyman Kent—24.

I. B. Wells, the attorney for the people, not being present, the Court appointed James M. Strade attorney for the people pro tem. There were eight criminal cases—one for perjury, on a change of venue from Jo Daviess County; one for assault with intent to kill; one for contempt of court as a grand juror; one on forfeiture of recognizance; one for riot; one for larceny, on a change of venue from Jo Daviess; one on indictment against a supervisor; and one on indictment for malicious mischief—shooting a mare.

It is to the credit of the people of the county that but few really bad or desperate characters ever found an abiding place in their midst. The criminal docket, as compared with other counties, shows a lower percentage of convictions than most of them—not because evil-doers have not been

prosecuted, but because crimes were not committed.

In 1845, six years after the county was organized, the total amount of county tax was \$935.27. The old journal of the county commissioners court, under date of Wednesday, June 3, 1846, shows that the "following settlement was made with the collector, Sumner Downing:

66			4.6	tax paid into treasury \$841 3 delinquent list 49 6 collector's percentage 44 2	0
	To	tal			7

which being the amount of receipts for county tax-list, 1845, the same were ordered canceled and satisfied."

Compared with the annual tax-lists for the last seven years, this amount of \$935.27 is very insignificant, indeed. From 1870 up to and including 1877, the amount of county tax is as follows: In 1870, \$12,135.63; 1871, \$14,332.86; 1872, \$17,339.58; 1873, \$15,250.50; 1874, \$17,927.02; 1875, \$17,542.64; 1876, \$15,222.95; 1877, \$17,452.88. Total, in seven years, \$127,204.06.

In 1840 the population was 1,023. In 1850 it was 4,586; in 1860, 11,733; in 1870, 16,705; increase from 1860 to 1870, 4,792, or a little over twenty-five per cent. Since the last census, in 1870, the increase, according to the best sources of information, has not been more than ten per cent.

### COUNTY/ JAIL MATTERS.

In October, 1846, the commissioners ordered the county clerk to advertise for sealed proposals for building a jail, the "walls to be of stone, each two feet in thickness, and not less than one and a half feet long and one foot deep, jointed and coupled top and bottom with iron pins, three quarters inch rod; the walls to commence four feet below the surface of the earth, and to raise twelve feet above the surface; the building to be 16 by 20 feet on the outside; the first floor to be made of solid hewn timber, ten inches thick, and to be firmly set in the outside walls, and to be covered with wellseasoned, two-inch, merchantable oak plank, jointed, the top of the floor to be two feet above the surface of the ground, and spiked to the hewn timber four inches apart. Also, a floor at the height of the top of the wall, of solid hewn timber, jutting over sufficiently to give eave, and to be covered on the inside with well-seasoned one-and-a-half-inch oak plank, and spiked the same as the lower floor," etc. The inside of the building was to be divided, according to the plans, into three apartments, or sections, by strong, thick oaken walls, made of seasoned two-inch oak plank, three thicknesses, firmly bolted and spiked together. The outside door was to be a heavy

oaken one, covered with sheet iron. The inner one was to be of equal thickness, and same kind of material." Bids were solicited through the advertising columns of the Jeffersonian and Gazette, of Galena, and by three written notices put up in the three most conspicuous places in the county, etc. The records, however, do not show that any bids were ever received. But this is not surprising, for it is a subject of universal regret, if not of complaint, among the people of the county, that the records in the county clerk's office were very indifferently and negligently kept until Major Hawk succeeded to the office, in December, 1865. When he came into the office many of the important papers had not been filed in regular succession, but had nearly all been tumbled into boxes, without any regard to order, and it was many months before they were resurrected from chaos and confusion and arranged in any thing like decent shape. Now, there is a place for

every thing and every thing is in its place."

Whether any bids were received for the building of a jail or not is a matter of but little consequence, since it is known that no jail, such as proposed in the plans quoted above, was ever built. In those days there were not many evil doers in the county, and what few there were, were of the petty order, and in cases where they were unable to give bail, they were placed in the keeping of some citizen. Sometimes a pretty hard customer would "turn up," that couldn't be trusted to the keeping of any citizen, and such characters would be taken to the jail at Galena. This practice prevailed until about 1850, when one of the lower rooms of the old court house was converted into a jail and divided off into cells, and continued to be so used until the erection of the present county buildings. That jail was none of the strongest, and when, perchance a desperate character, tramping through the country, would commit some of the higher grades of crime, and would be arrested and held to answer, he would be transferred to the jail of Jo Daviess County, to await trial at the next term of the circuit court. But with the erection of the present court house and jail—the latter being considered the strongest and best in the state-the county became thoroughly independent in this regard, and fully competent to take care of the worst of "jail birds."

# TOWNSHIP ORGANIZATION.

From the organization of the county in 1839, up to November, 1849, the management of county affairs had been under the control of three county commissioners. The law under which they were elected provided that one of them should serve for one year, one for two years, and one for three years, so that one commissioner only should be elected annually. At the first session of the County Commissioners Court, terms were drawn for in the mauner following: Three tickets were prepared, on one of which was written "one year," on another one "two years," and on a third one, "three years." These slips of paper were put into a hat or box, and passed to the commissioners, when each one of them would draw out a ticket. The one who drew the "one year" ticket would serve one year; the one who drew the "two year" ticket was entitled to serve two years, and the one drawing the "three year" ticket would hold his office for three years. Under this

<sup>\*</sup> R. G. Bailey was Major Hawk's immediate predecessor, and had made great improvements in the management of the records. The real fault belongs to the early county clerks, and the carelessness of county judges, prior to Judge Patch, in not enforcing order.

law there were always two members of the court familiar with the routine

of business and the condition of the county.

Elijah M. Haines, in his "Laws of Illinois, Relative to Township Organization," says, the county system "originated with Virginia, whose early settlers soon became large landed proprietors, aristocratic in feeling, living apart in almost baronial magnificence on their own estates, and owning the laboring part of the population. Thus the materials for a town were not at hand, the voters being thinly distributed over a great area. The county organization, where a few influential men managed the whole business of the community, retaining their places almost at their pleasure, scarcely responsible at all except in name, and permitted to conduct the county concerns as their ideas or wishes might direct, was moreover consonant with their recollections or traditions of the judicial and social dignities of the landed aristocracy of England, in descent from whom the Virginia gentlemen felt so much pride. In 1834, eight counties were organized in Virginia; and the system, extending throughout the state, spread into all the Southern States, and some of the Northern States, unless we except the nearly similar division into 'districts' in South Carolina, and that into

'parishes' in Louisiana from the French laws.

"Illinois, which, with its vast additional territory, became a county of Virginia on its conquest by Gen. George Rogers Clark, retained the county organization, which was formally extended over the state by the constitution of 1818, and continued in exclusive use until the constitution of 1848. Under this system, as in other states adopting it, most local business was transacted by three commissioners in each county, who constituted a county court, with quarterly sessions. During the period ending with the constitutional convention of 1847, a large portion of the state had become filled up with a population of New England birth or character, daily growing more and more compact and dissatisfied with the comparatively arbitrary and inefficient county system." It was maintained by the people that the heavily populated districts would always control the election of the commissioners to the disadvantage of the more thinly populated sections—in short, that under that system "equal and exact justice" to all parts of the county could not be secured. The township system had its origin in Massachusetts, and dates back to 1635. The first legal enactment concerning this system provided that, whereas, "particular towns have many things which concern only themselves, and the ordering of their own affairs, and disposing of business in their own town," therefore, "the freemen of every town, or the major part of them, shall only have power to dispose of their own lands and woods, with all the appurtenances of said towns, to grant lots, and to make such orders as may concern the well-ordering of their own towns, not repugnant to the laws and orders established by the General Court." "They might, also (says Mr. Haines) impose fines of not more than twenty shillings, and 'choose their own particular officers, as constables, surveyors for the highways, and the like.' Evidently, this enactment relieved the \*general court of a mass of municipal details, without any danger to the powers of that body in controlling general measures or public

<sup>\*</sup>The New England colonies were first governed by a "general court," or legislature, composed of a governor and a small council, which court consisted of the most influential inhabitants, and possessed and exercised both legislative and judicial powers, which were limited only by the wisdom of the holders. They made laws, ordered their execution by officers, tried and decided civil and criminal causes, enacted all manner of municipal regulations, and, in fact, did all the public business of the colony.

policy. Probably, also, a demand from the freemen of the towns was felt, for the control of their own home concerns."

Similar provisions for the incorporation of towns were made in the first constitution of Connecticut, adopted in 1639; and the plan of township organization, as experience proved its remarkable economy, efficacy and adaptation to the requirements of a free and intelligent people, became universal throughout New England, and went westward with the emigrants from New England, into New York, Ohio, and other Western States, including the northern part of Illinois.

Under these influences, the constitutional provision of 1848, and subsequent law of 1849, were enacted, enabling the people of the several counties of the state to vote "for" or "against" adopting the township organization system. The question was submitted to the people at an election held on the first Tuesday after the first Monday in November, 1849, and was adopted by all of the counties north of the Illinois River, and by

a number of counties south of it.

February 12, 1849, the legislature passed a law creating a county court. Section one of this law provided "that there should be established in each of the counties of this state, now created and organized, or which may hereafter be created or organized, a court of record, to be styled 'the County Court,' to be held by and consist of one judge, to be styled the 'County Judge.' Section seventeen of the same act [see pp.307–10, Statutes of 1858] provided for the election of two additional justices of the peace, whose jurisdiction should be co-extensive with the counties, etc., and who should sit with the county judge as members of the court for the transaction of all county business and none other.

Tuesday, September 4, 1849, the county commissioners

Ordered, That the question of "town organization" be submitted to the voters of Carroll County at the next general election, to be held on the first Tuesday after the first Monday in November next, and that a vote by ballot be given for or against a "town organization."

At the general election on the "first Tuesday after the first Monday in November," a majority of the votes were cast in favor of "a town organization," and in April, 1850, the township organization law went into effect.

The last meeting of the county commissioners was held on Saturday, December 1, 1849. The board at that time consisted of H. Smith, D. L. Bowen and J. Bartholomew. Their last business was the examination and allowance of sundry bills to judges, clerks of election, etc. The three last orders were in these words:

Ordered, That two dollars and fifty cents be allowed Henry Smith for one day special term.

Also, that David L. Bowen be allowed the same for the same.

Also, that Jared Bartholomew be allowed the same.

These orders were numbered respectively 1327, 1328 and 1329. The "court adjourned without day." And thus passed away and out of practice

the old system of managing county affairs.

At the election held on the "first Tuesday after the first Monday in November," 1849, under the provisions of the law creating the county court, George W. Harris was elected County Judge. Turning to the records, we find the following entry:

"Mt. Carroll, Carroll Co., Ill., Dec. 3, 1849.

"The County Court of Carroll County, Illinois, this day convened at the court house, according to law, for the transaction of business. Present: George W. Harris, County Court (Judge?) and Norman D. French and G. W. Knox, associate justices of the peace, when the following orders were made:

"The commission of George W. Harris, County Judge, was presented and ordered to be placed on file." This commission bore the signature of Ang. C. French, as governor, and H. S. Cooley, as secretary of state, and was dated at the City of Springfield, November 19, 1849. On the back of the commission was the prescribed oath of office, and was subscribed by Mr. Harris before Thomas T. Jacobs.

Reuben W. Brush, having been elected to the office of county clerk, at the same election, also presented his commission as such officer from Gov. French, and was sworn into office by Leonard Goss, probate justice of the peace. His official bond in the sum of three thousand dollars, with Aaron Belding and John Irvine, Sr., as bondsmen, was also presented, approved

and place on file.

The court then proceeded to business, taking up and disposing of petitions for roads, passing upon claims against the county, etc., and in a general way discharging nearly the same duties as those confided by law to the county commissioners. Among the other business transacted, R. H. Gray, John Wilson and Rollin Wheeler were appointed commissioners under the "act to provide for township organization, passed and approved February 12, 1849," to divide the county into towns or townships, and make their report according to law.

The county court remained in session two days, and then adjourned until the next term in course, which, by law, was the first Monday in March, 1850, that day being the fourth day of the month. This term the court remained in session only two days, adjourning on Wednesday, the 6th of March. During this session of the court a large number of orders were

passed, sundry accounts examined and ordered to be paid, etc.

The following month—April—the first board of supervisors was elected. The first record under the new order of county management is as follows:

Mount Carroll, April 8, 1850. In pursuance of an act approved February 12, 1849, authorizing "township organization in the several counties of Illinois," the board of supervisors of Carroll County met on this day, at the court house in Mount Carroll, as provided in the second section of the sixteenth article of said act, to-wit: Jared Bartholomew, Henry L. Lowman, and Daniel P. Holt. A quorum not being present, the board adjourned, to meet on the 15th inst. (Monday), at 10 o'clock A. M.

R. W. BRUSH, Clerk.

Monday, the 15th, pursuant to adjournment, the first active session of the board was commenced. There were present Jared Bartholomew, Daniel P. Holt, Ryllin Wheeler, Sample M. Journey, George Sword, Monroe Bailey, Henry F. Lewman, John Donaldson—8.

Jared Bartholomew was chosen chairman of the board.

At this meeting of the board the following resolution was adopted:

Resolved. That a committee of three be appointed as commissioners to locate a quartersection of land, out of the funds raised by a tax for that object on the taxable property for 1849, for the purpose of erecting a poor-house.

The chairman appointed Henry Smith, R. M. Brush and Porter Sargent as such committee.

Tax Levy.—Ordered by the board that a tax of four mills on the dollar's worth of taxable properly in the county be assessed, for the year 1850, for county revenue; also, that a tax of five and eight tenths mills be assessed on the same as a state tax.

At this meeting of the board of supervisors, the commissioners appointed to divide the county into towns or townships made their report. establishing the townships as follows:

Commissioners' Report Showing the Boundary Lines of the several Towns laid off in Carroll County.—We, the undersigned, commissioners appointed by the County Court of Carroll county, under and by virtue of an act of the legislature of the State of Illinois, approved February 12, 1849, entitled "An act to provide for township and county organization, under which any county may organize whenever a majority of the voters of such county, at any general election may determine," do hereby establish the following-named boundaries for the following described towns in Carroll County, laid off by us in pursuance of the act aforesaid, to-wit:

Lost Grove—W. ½ T. 25, R. 7, and, for the time being, added to T. 25, R. 6. Cherry Grove—T. 25, R. 6, including, for the time being, the W. ½ of T. 25, R. 7.

Freedom—T. 25, R. 5. Woodland—T. 25, R. 4.

Bush Oreek—Fractional T. 25, R. 3, added to fractional T. 24, R. 3, for the time being. Portsmouth—Fractional T. 25, R. 2, for the time being, added to fractional towns 24 and 25, R. 3.

Savanna—Fractional T. 24, R. 3, including, for the time being, T. 25, ranges 2 and 3.

Mount Carroll—T. 24, R. 4.

Salem—T. 24, R. 5, and, for the time being, the W. ½ of T. 24, R. 6, and the N. E. ½ of T. 23, R. 5.

Rock Creek—T. 24, R. 6, and, for the time being, the W. ½ shall be added to T. 24, R. 5; the E. ½ to T. 24, R. 7.

Lima—W. ½ T. 24, R. 7, including the E. ½ T. 24, R. 6, for the time being.

Etkhorn Grove—W. ½ of T. 23, R. 7.

Enterprise—T. 23, R. 6, and, for the time being, including the S.E. ¼ T. 23, R. 5.

Harlem—T. 23, R. 4, including, for the time being, the W. ½ of T. 23, R. 5, and frac-

tional T. 23, R. 3.

Bluffville—Fractional T. 23, R. 3, and, for the time being, added to T. 23, R. 4. In witness whereof, we have hereunto set our hands and seals, this 12th day of February,

A. D. 1850.

ROLLIN WHEELER, [Seal.] JOHN WILSON, R. H. GRAY, Seal.

Changes, etc.—Lost Grove continued a part of the town of Cherry Grove until Sept. 13, 1864, when, by the action of the board of supervisors, it was erected into the present town of Shannon, named from the village of Shannon, within its limits. Its separate life commenced April 1, 1865.

In 1855, the territory designated for the town of Rush Creek was erected into the town of Washington, including, also, the territory of

Portsmouth.

Enterprise lost its name, and Wysox was substituted, at the time the

report of the committee was acted upon.

Harlem was changed to York upon motion of Mr. Bailey, supervisor of that town, on the 14th day of November, 1850. Subsequently it was changed to Argo by the legislature, but was re-christened York at the next meeting of the board of supervisors after the change. This second change to York was through the influence of the same Mr. Bailev.

Bluffville has never had an existence as a town, its territory having

always constituted a part of York.

# POOR FARM REDIVIVUS.

The first committee appointed to locate a quarter-section of land for a poor farm do not appear, by the records, to have made any report, so, on Monday, Dec. 24, 1851, another committee, consisting of Messrs. R. W. Brush, David Becker and David Emmert, were appointed to that duty, and "authorized to view out and purchase a suitable tract of land on such terms as they might deem expedient, and to apply the money then in the treasury, and that to be collected that year," to the payment thereof. February 12, 1852, this committee reports that they had purchased the farm formerly owned by Samuel S. Bayliss, containing two hundred acres, for the sum of eleven hundred dollars. "The money in the treasury appropriated to that object, and that to be collected in 1851 (amounting in all to about five hundred dollars) is to be paid on the execution by said Bayliss of a sufficient deed, and the remainder in county orders, to be issued, bearing interest at the rate of six per cent per annum from the date of purchase."

February 13, Henry F. Lowman, Jesse Rapp and David Becker were appointed a committee to contract with some person to take charge of the poor farm for one year, and to direct such improvements as the committee might deem necessary to the reception of panpers, etc. March 1, this committee reported a contract, signed by themselves and Jacob Strickler, for the term of one year from that date, which was accepted and placed on file. The same day the board of supervisors ordered that "the house purchased of Samuel S. Bayliss be established as a poor house" from that date. house referred to was a kind of double concern—half frame and half log. Improvements were soon after commenced, and continued from year to year, as the county had means, until in 1872 a handsome, commodious and convenient brick house, of two stories and basement, was commenced and completed. In the basement are three rooms a cellar. On the first floor there are five rooms and two cells. On the second floor there are seven rooms all well ventilated, and sufficiently roomy for all practical purposes. contract was originally awarded to Karn & Rhinedollar, carpenters and builders at Mount Carroll. They sub-let the masonry part of the building to Mr. James Hallett, also of Mount Carroll. The contract price was -\$6,050, but by the time the building was completed extra work had been done that increased its cost to about \$6,200.

When the poor farm was first purchased, R. W. Brush was appointed a special "agent to put into operation, and take a general supervision of

the poor house in Carroll County for the ensuing year."

#### BRIDGES, ETC.

For several years after the management of the affairs of the county passed from the commissioners to supervisors, a good deal of their time was taken up in road and bridge matters. New roads were laid out, old ones straightened and re-located to conform to the greater interests and convenience of the people. March 7, 1853, a bridge was ordered to be built across Plum River, near Savanna, on the road leading southeastwardly to the Town of York, and Monroe Bailey, Renben H. Gray and Norman D. French were appointed a committee to act with the road commissioners of Savanna to locate and superintend the building of the said bridge. Previous to the erection of this bridge, the only means of crossing Plum River at that point, in times of high water, was by ferry. In June, 1851, the supervisors granted license to Wade H. Eldridge to keep a ferry there for three months, on the condition that he would not obstruct the ford, give bond in the sum of fifty dollars, and pay into the treasury of the county the sum of one dollar—all of which requirements were filled. The rates of toll were:

Footmen, 5c.; do. going and returning the same day. Man and horse and horse and buggy, 10c.; do. going and returning same day, 15c.; wagon and two horses, or two oxen, 15c.; do. going and returning same day, 25c.; wagon and four horses, 25c.; do. going and returning same day, 20c. each way.

These rates were established by the board of supervisors, and may be

found under their proceedings of June 3, 1851.

May 6, 1853, the board passed an amended order directing the commissioners appointed March 7, 1853, to superintend the building of the bridge, not to exceed the sum of \$2,000 in all their charges against the county for that purpose. September 13, 1853, Supervisor D. P. Holt offered the following resolution:

That the orders heretofore passed in relation to building a bridge across Plum River, near Savanna, be sustained and approved, and that the sum, not exceeding \$2,000, be appropriated for that purpose.

The ayes and nays were called for, and C. Van Veghten, E. Brock, David Becker, G. Denny, D. P. Holt and H. B. Puterbaugh voted in the affirmative, and James Linke, Joseph Steffins, R. J. Tomkins and H. B. Loman voted in the negative.

The records do not show very clearly to whom the contract for building this bridge was awarded, but, from the following entry in the supervisors' records, under date of Thursday, January 12, 1854, we are led to

conclude that D. P. Holt was the builder. The entry reads:

That the clerk of the supervisors be and is hereby authorized to issue a county order to the amount of three hundred and sixty-nine dollars, to D. P. Holt, as balance on his contract for building Plum River Bridge, on his filing an order of the committee of the acceptance of the said contract.

Then there comes a subsequent entry, in the course of the proceedings of that meeting, wherein the board is petitioned by the supervising committee to direct the clerk to issue an order for one thousand five hundred dollars to D. P. Holt, in part payment for the Plum River bridge, on his filing his bond, with good and sufficient security, etc.—from all of which it appears that Mr. Holt was the contractor and builder of the first bridge

across Plum River at that point.

This bridge and the one at Bowen's old mill, on Plum River (now Wood & Kitchen's), were the largest and most costly in the county. They were wooden structures, and went down from time, before floods and constant use. But at last they are succeeded by strong iron bridges, that defy the force of floods and ravages and decay of time. There are other bridges in the county, but they are wooden ones and of minor importance. These bridges are kept up and repaired from time to time by the several

townships in which they are situated.

From the time of the permanent location of the county seat at Mt. Carroll, and the removal of the county offices from Savanna, in 1844, until the breaking out of the war, in 1861, there was but little to disturb the industrial pursuits of the people. As a rule, the people were of a sober, industrious character who had come to the county to secure homes they had not the means to secure in their native states, and possessed but little money to help them in their new location. But "where there is a will, there is always a way," and, careful and prudent, and, by education and force of circumstances, economical, they succeeded in conquering the hardships incident to pioneer life. And, although they were sometimes "hard run" for the necessaries of life, they kept up brave hearts, and in two or three years had reduced their claims to remunerative farms—at least, they had been made to produce enough to support their family occupants, and something to spare. As the years increased, the productions of their farm and stock increased, and the memories of the scanty meals and scanty

wardrobes, physical hardships, etc., of their pioneer days were sweetened in the contemplation of farms and houses and barns and other surroundings of comfort their industry and perseverance had brought forth from the prairies and forests, that but a few years ago had been the grazing places of the buffalo,\* the elk and other animals natural to the wilds of the north-

west, and the undisturbed hunting grounds of the red men.

Nature seems to have designed certain localities of our common country for certain purposes. The rock-bound rivers and creeks of the New England states pre-eminently suit that part of the country for manufacturing purposes. But the Great Architect that unfolded the beautiful prairies and reared the grove-covered hillsides of Carroll County seems to have intended it for agricultural and stock-growing purposes, and to these ends the people directed their energies and their industries.

# THE CARROLL COUNTY AGRICULTURAL SOCIETY

Was organized in 1853. On the 3d day of September of that year, in pursuance of a call signed by Manasses Neikisk, Harry Smith, David Emmert and one hundred and twenty others, a meeting was held at the court house for the purpose of organization. Garner Moffett was chosen chairman of the meeting, and Luther H. Bowen and H. G. Grattan were appointed secretaries. After a general interchange of views and opinions, Messrs. L. Tomlinson, M. Bailey, R. H. Gray, B. R. Frohock, John Her, H. Smith, T. Aldrich, E. Brock and H. G. Grattan were appointed a committee to prepare a business programme, etc. The committee retired and, after a brief absence, returned and reported

That a society be formed in Carroll County to represent the interests of Agriculture, Horticulture and Mechanics, and that a committee be appointed by this meeting to prepare a constitution and by-laws, preparatory to the permanent organization of this society, to be submitted at an adjourned meeting to be held on the second Tuesday of September, inst., and that said committee consist of the following named persons: Garner Moffett, Benjamin

R. Frohock, H. G. Grattan, R. H. Gray, E. Brock.

After some other business of rather an unimportant character, the meeting adjourned until the second Tuesday in September.

Tuesday, September 13, 1853, the meeting re-assembled, and was called

to order by the chairman, Garner Moffett.

The committee on constitution and by-laws submitted a constitution and by-laws, each article of which was acted upon and adopted separately.

After the adoption of the constitution, the society proceeded to the election of officers, with the following result:

President-John Keach.

Vice President—Henry Smith. Treasurer—R. J. Tompkins. Secretary—H. G. Grattan.

· Executive Committee—Tilson Aldrich, Ephraim Brock, Benj. R. Fro-

hock, D. P. Holt and Monroe Bailey.

Monroe Bailey was chosen as a delegate to represent the society at the state fair, to be held at Springfield, on the 11th, 12th, 13th and 14th of October, 1853; and Tilson Aldrich, Henry Smith, and Henry G. Grattan were selected to represent the society at the Fruit Growers' Convention, to be held at Chicago, on the 14th, 15th, and 16th days of October, 1853.

<sup>\*</sup>Some authorities have maintained that the buffalo never appeared east of the Mississippi River, but recent discoveries have proved the contrary, skeletons of this animal having been found in this section of the state.

The secretary was directed to "furnish printed copies of the constitution to be distributed throughout the country for signatures," when it was

voted to adjourn.

The next meeting relating to the interests of the society, of which there is any record, was held by the executive committee, on Monday, April 24, 1854. That meeting adopted a resolution requiring the treasurer of the society to give bonds in the sum of one thousand dollars; that the first annual fair be held on the first Thursday of October, and that the Board of Supervisors of Carroll County be petitioned for an appropriation of five hundred dollars, to be expended in fencing and arranging the fair grounds for the use of the society. The first bill that seems to have been presented against the society was by H. G. Grattan, the secretary, for "printing and stationery," and he was ordered to "draw on the treasurer for the same."

The first fair commenced on the first Thursday of October, 1854, and was held on the farm of A. Monroe Bailey, about seven miles south of Mt. Carroll, and was rather a primitive affair. It is related of the president that he took a sow there to be shown and put her in a pen, but that he did not know that the rules of the society required all stock and articles intended for exhibition to be entered upon the books of the secretary. His ignorance of the rules was not discovered until the fair closed, when he loaded his female porker into his wagon and hauled her home, a wiser man than when he dumped her into the pen in the morning.

The writer of this history was unable to find any record of that first fair—the number of entries, the premium list, award of premiums, or anything of the kind, so he is unable to present any of the particulars. Only the first report of the treasurer has been preserved among the records, and

this is presented in full:

CARROLL COUNTY AGRICULTURAL SOCIETY,

	In Account with R. J.	Tompkins.
Sept. 25 Sept. 25 Sept. 29 Sept. 29 Sept. 29 Oct. 1 Oct. 29	By amount received from members to date  " " " state " "  " " for membership " "  " " tickets of admission to fair grounds  " " from Pierce for grocery permit.  " " for membership.  " of interest on money received to date.	57 25 5 00 1 00
		\$304 82
1853.	$D_{R}$ .	
Dec. 10, Dec. 10, Dec. 16, 1854.	1 blank book for Grattan 50 1 qr. paper " " 25 3 " " " " 75	
Aug. 19, 1855.	Paid Grattan bill for printing	
Sept. 28, Sept. 28,	" Ed. Phillips for attending gate 1 50 " Ira Bailey for watchers of tent and contents at fair 4 00	
Sept. 28, Sept. 28,		<b>\$46</b> 80
Bala	nce of cash in hands of treasurer	

Mt. Carroll, Oct. 29, 1855.

The second fair was held in the Fall of 1855. The ground selected was on the hill on the east side of Dog Run, and a little west of the present

residence of Nathaniel Halderman, Esq. The records fail to show where it was held in 1856, and the old settlers with whom the writer talked were at fault as to its location that year, but it is probable it was held on the

same ground it occupied in 1855.

June 8, 1854, a petition was presented to the board of supervisors, asking for help from the county in the sum of \$500. The petition was not acted upon at that time, but on motion, was laid over until the next meeting of the board, but a close following of the record fails to reveal any further action in regard to the petition, or at least the appropriation of the sum asked, until Tuesday, May 5, 1857, when the board of supervisors

Resolved, That five hundred dollars (\$500) be appropriated out of the County Treasury to be expended by the Executive Committee of the Carroll County Agricultural Society in the purchase and fitting up of Fair Grounds to be used at the annual exhibition of Agricultural, Horticultural and Mechanical Fairs in said county, and that the title to said grounds shall stand in the name of the Board of Supervisors of Carroll County and their successors in office.

Pending the consideration of this resolution, the following amendment was presented, to-wit:

Resolved, That the board accept the proposition of J. Wilson to build a court honse, jail, etc.

Upon which substitute the ayes and nays were taken, as follows:

Ayes—James Hallett, Peter Markley, N. Stephenson—3.

Nays—M. Bailey, O. S. Beardsley, James DeWolf, M. C. Taylor, E. Chamberlain, J. R. Shelby, M. Neikerk, Albert Healy, H. L. Lowman—9.
And the substitute was lost.

On motion, the original resolution was then passed.

May 29, 1857, Joseph Warfield and wife deeded to the board of supervisors a little over five and a half acres of ground in the southwest quarter of section twelve, town twenty-four, range four east, in consideration of \$550. October 4, 1858, Jackson Beaver and wife also conveyed to the board one acre and sixty one-hundredths, adjoining the Warfield tract, for \$125. This increased the domain of the society to about seven acres, which served the purposes of a fair ground for several years, and until the population and growth of the county had so increased that a larger area became a necessity. April 15, 1865, the executive committee appointed a committee of three, consisting of John Nyeum, Daniel Becker and Elijah Bailey, to ascertain whether the old fair grounds could not be sold, and larger and more commodious grounds be purchased, the committee to report at the next meeting.

At the same meeting, the executive committee caused the following

entry to be spread upon the journal:

Whereas, Certain friends of agriculture and members of the executive committee believe the prosperity of the agricultural society would be enhanced by moving the fair about to different parts of the county; therefore,

about to different parts of the county; therefore,

Resolved, That propositions will be received at the next meeting of the executive committee as to such removal, by any portions of the county interested in having the fair held

in their midst.

May 20, 1865, a meeting of the executive committee was held at Lanark, when the committee appointed at the last previous meeting, in regard to selling the old fair grounds and purchasing a larger area, reported that additional ground could be purchased from Joseph Warfield to enlarge the old fair grounds; also, that new and suitable grounds could be purchased from William T. Miller, north of the town of Mt. Carroll, and that

the old fair grounds could readily be sold at a fair value. The report of the

committee was received and the committee discharged.

A committee of Lanark citizens appeared at this meeting to ask that the fair be removed to that place, but had no definite propositions to make in regard to the removal. After some conversation relating thereto, they asked for further time to canvass the matter, which was granted. A committee of five, John Kridler, M. Z. Landon, John Keach, R. M. Cook and Elijah Bailey, was appointed to receive such propositions as might be presented, and to report thereon at the next meeting of the executive committee, when final action would be taken on the subject.

The next meeting of the executive committee was held at the office of the secretary of the society, in Mount Carroll, on June 3, 1865, when the committee on the location of the fair grounds submitted a report, which was accepted. The report embraced the proposition of the people of

Lanark, and was substantially as follows:

The people of Lanark, on condition that the Carroll County Fair be held in the town of Rock Creek, at or near the village of Lanark, for 1865 and 1866, will furnish grounds, suitably fenced, and the necessary buildings, free of expense to the society; provided that the executive committee will give the use of the old lumber on the old fair ground (the posts and buildings excepted), and the net proceeds of the fair for the year 1865. (Signed) M. D. Welch, Z. B. Kinkaid, M. Z. Landon, committee; M. Z. Landon, chairman.

This proposition was amended by requiring the Lanark people to enter into a lease of the grounds to the society for two years, when it was

accepted, and the fairs for 1865 and 1866 were held there.

January 6, 1866; a meeting of the executive committee was held to consider the proposition of purchasing additional grounds of Mr. Warfield. The proposition was fully discussed, and a vote finally taken upon the subject. Those voting in favor of the purchase were, Messrs. Bailey, Beardsley, Pierce, Hathaway and Funk. Those voting against the purchase were, Messrs. Stover, Reasoner and Davis. The proposition was accepted, and September 17, 1866, Joseph Warfield and wife deeded to the board thirteen and nine one-hundredths acres, adjoining the old grounds, for the sum of \$\$23.12, making a little over twenty acres, the whole cost of which was \$1,498.13. All of this tract was put in one enclosure in time for the fair of 1867, since when the fairs have been regularly held thereon.

The last fair was held September 4, 5, 6 and 7, 1877. The total number of entries were 1,554; total amount of premiums offered, \$2,148; total amount of premiums paid, \$2,006.15. The number of shareholders or members is 436. The cash value of real estate and the improvements

thereon is \$3,000.

### FINANCIAL EXHIBIT FOR 1877.

Amount in treasury last report	\$154	70
Amount received 1877: Fees (gate and entrance),	1,514	60
Booth rents, permits, etc	308	40
Sale membership tickets	415	00
State appropriation	100	00
Amount paid in 1877: In premiums \$2,006 15		
For current expenses other than		
premiums 655 10		
Amount deficit, net (including debt covered by mortgage).	168	55
00 004 OF	00.001	
\$2,661 25	\$2,661	25
Indebtedness secured by note and mortgage	\$1,485	00

Officers, elected September, 1877.—President, H. C. Blake, Mount Carroll; Vice President, L. E. Byington, Lanark; Treasurer, O. P. Miles, Mount Carroll; Secretary, E. T. E. Becker, Mount Carroll.

### A NEW COURT HOUSE.

From October, 1844, to 1853, the court house erected by Messrs. Emmert, Halderman & Co. was sufficiently commodious to furnish accommodations to the circuit court, the county offices, jail, etc. But population and business had been steadily increasing, and in the last named year the people began to agitate the building of a larger and better building—one in keeping with the importance and wealth to which the county had attained. In September of that year, the agitation of the subject had grown so general that, on the 13th of that month, the board of supervisors

Ordered, That R. J. Tomkins be a committee to obtain a draft of a court house, and ascertain the probable expense of building one.

A careful examination of the record fails to discover any report made by Mr. Tomkins, and it is fair to presume that he never made any report, or that, if he did, it was not a written one. The next entry in regard to the contemplated building is found under date of November 9, 1855, when the board of supervisors

Resolved, That a good and sufficient building or buildings be constructed, suitable for the uses and purposes of a jail and court house for the County of Carroll, said building to cost not less than \$12,000 nor more than \$20,000.

The ayes and nays being called upon the above resolution, the vote stood as follows:

Ayes—R. Wheeler, Philetus Reck, George Denny, Leonard Pratt, William Carroll, M. W. Hollingsworth, Nathan Stevenson, W. A. Shoemaker—8.

Nays-None.

November 30, 1855, the supervisors "resolved that M. W. Hollingsworth be appointed to procure a draft of some competent architect for a court house and jail, with suitable rooms for sheriff, juries, clerk, recorder, and jailor, with specifications as to the size, material, finish and cost, and report to the next session of the board."

Tuesday, March 11, 1856, Mr. Hollingsworth presented his report, together with a draft and plan of a court house, which was accepted, when the board appointed M. W. Hollingsworth, R. H. Gray and Leonard Pratt "a building committee, to superintend the construction of said building, upon the plan and in the manner designated; and also that the committee, or a majority of them, be authorized to let the same to the lowest bidder therefor, and to enter into contract with any person or persons to construct the same upon the plan aforesaid, upon such terms as may be for the best interests of said County of Carroll, at the point heretofore designated by said board." The board also adopted the following:

Resolved, That said committee be required to take from the contractor or contractors of said building good and sufficient bonds to secure the completion of the work and materials furnished in the manner and form described; also, upon entering into contract, giving bonds as aforesaid, said committee be authorized to draw orders upon the county treasury, in favor of said contractors, in the sum of five thousand dollars; and, upon the covering in of said building, said committee are authorized to cause bonds, drawing ten per cent interest, to be executed, payable in equal instalments, in one, two and three years, for one half the balance of contract price. And, upon the completion of said building, to cause bonds for the balance remaining unpaid to be issued, at ten per cent, as aforesaid, payable in two, three and four years from date, in equal sums.

The "draft and specifications" were drawn by Olmsted & Nicholson, architects, Chicago.

Tuesday, September 9, 1856, the following resolution was presented to

the board:

Resolved, That the committee for building court house, jail, etc., be, and they are hereby instructed to let the contract for building court house, etc., in accordance with a resolution of the board of supervisors, of March term, A.D. 1856.

To which an amendment was offered as follows, to-wit:

So far as to erect and cover in said building and finish the basement story.

And, on motion, a vote by ayes and nays was taken on said resolution as amended, which vote resulted as follows:

Ayes—Garner Moffett, Daniel Hurley, N. Stephenson, Peter Markley,

M. W. Hollingsworth—5.

Nays-James Lewker, M. Neikirk, E. Chamberlain, Robt. Artt, M.

C. Taylor, Asahel Aldrich—6.

The resolution did not pass. The following resolution was then presented:

Resolved, That a committee be appointed to obtain a draft and specifications for a jail and county offices, the same to be fire-proof buildings—the offices and jail to be separate—said committee to report at some future meeting.

The resolution was adopted, by the following vote:

Ayes—James Lewker, A. Aldrich, Robt. Artt, E. Chamberlain, M. C. Taylor, N. Stephenson—6.

Nays—Garner Moffett, M. Neikirk, M. W. Hollingsworth, D. Hurley,

P. Markley.

B. R. Frohock, Asahel Aldrich, and Garner Moffett were appointed as such committee.

Friday, November 7, Leonard Pratt tendered his resignation as a

member of the building committee, which resignation was accepted.

Saturday, the 8th, the committee appointed at the September term to obtain draft and specifications for a jail and county offices, reported that, owing to the death of Garner Moffett (a member of the board), and other circumstances, they were unable to attend to their duties as they would like to have done. A draft for a jail was presented by the committee, which was examined by the board.

The same day, John Wilson, Esq., appeared before the board, and

stated in substance as follows:

"That if the county would loan its credit to the amount of \$100,000 for a term of years (perhaps ten), in consideration thereof he would build the court house for the county according to the plan and specification now (then) belonging to the county, then in the hands of M. W. Hollingsworth, and would secure the county in double the amount of the bonds the county might issue against the payment of said bonds or any interest thereon."

Messrs. Artt, Stephenson and Aldrich were appointed as a committee to consult with Mr. Wilson with regard to the matter, "to procure from him a contract, or form, or statement in writing, of his proposition to build the same; also, to ascertain what kind of security the county had best receive for the fulfillment of any contract that may be made," etc.

In the afternoon of that day the committee reported that they had met Mr. Wilson, but that they were unable to present a contract or statement from him at that time, but would do so in future, whereupon Daniel Hur-



GEO S. Melenely YORK TOWNSHIP



lev and D. R. Frohock were appointed for the purpose of receiving and consulting with Mr. Wilson in regard to entering into a contract with him to build a court house, jail and fire-proof county offices, etc., and to report upon what terms and in what time said Wilson would build said court house, jail and fire-proof county offices, and how payment should be made for the building thereof; also, the nature, kind and amount of security that would be given for the performance of said work, the amount of bonds to be issued by the county, the rate of interest, time and manner of payment of interest and principal.

February 20, 1857, this committee reported that they had consulted with Mr. Wilson, and that he had no proposition to make, whereupon the

committee was discharged.

Tuesday, May 5, 1857, Mr. Wilson again presented a proposition for building a court house, jail, etc., which was received. This proposition was, in substance, as follows: That he would so far complete the jail the first year as to render it available and secure, and also provide jailer's rooms-the year to commence March 1. The second year to have the offices ready for occupancy; the third year to so far complete the whole building that it could be occupied for offices, jail and court purposes, and the fourth year to have the whole building entirely completed in accordance with the plans furnished. He asked payment to be made as follows:

1st. Five thousand dollars to be paid in hand; \$5,000 to be paid March 1, 1858; \$5,000 March 1, 1859; \$5,000 March 1, 1860; \$5,000 March 1, 1861, with ten per cent on fifth payment twelve months; and \$5,000 payable March 1, 1862, with ten per cent interest per annum, payable annually for two years, and to enter into bonds with sufficient security to earry out his proposition. Upon the reading of this proposition, the following resolution was offered:

Resolved, That the board accept the proposition of J. Wilson to build court house, jail, etc.

Upon which the ages and nays were taken, with the following result:

Ayes—Jas. Hallett, Peter Markley, N. Stephenson—3.

Nays—M. Bailey, O. S. Beardsley, Jas. DeWolf, M. C. Taylor, E. Chamberlain, J. R. Shelby, M. Neikirk, Albert Healy, H. L. Lowman-9.

So Mr. Wilson's proposition was rejected. The following resolution was then offered:

Resolved, That a committee of three be appointed by the board, who shall have power to let a contract for the building of a court house upon the public square in the town of Mt. Carroll, in accordance with the specifications and profiles of a plan now in the hands of Mahlon Hollingsworth, provided such contract is let to such parties as will agree to build the same within four years.

Upon which the ayes and nays were taken:

Ayes—James Hallett, Peter Markley, O. S. Beardsley, N. Stephenson, H. F. Lowman—5.

Nays—W. Bailey, Jas. DeWolf, M. C. Taylor, E. Chamberlain, J. R. Shelby, M. Neikirk, Albert Healey—7.

The resolution was lost. The board then resolved—

1. That it is necessary for the convenience and interest of Carroll County that a jail, county offices and jury rooms should be built at the earliest practical day.

2. That, in the opinion of the board, the most economical plan of building the same

is to combine them with the court house.

3. That measures be now taken by the board to secure that object.

4. That a committee of three be appointed to let a contract upon the most favorable terms, in accordance with the specifications and profiles of a plan of a court house now in the hands of Mahlon W. Hollingsworth, and that such contract, before it is filed and in binding, shall be submitted to the board and supervisors at as early a day as the said committee shall think proper to call a meeting of said board.

M. Neikirk, M. Bailey and J. P. Emmert were appointed as the com-

mittee to carry into effect the above resolutions.

Wednesday, May 27, 1857, the board again met, when the abovenamed committee presented their report, setting forth that they had examined all the proposals for the building of said court house, and presented for the consideration of the board the proposal of Wm. T. Miller, the said proposal being, in the opinion of the committee, the most favorable for the county, said proposal being as follows:

I propose to build the court house in accordance with the specifications, profiles and plans furnished by Olmsted and Nicholson, of Chicago, for thirty-one thousand five hun-

dred dollars, in the following payments, to-wit:

In hand, \$4,500; March 1, 1858, \$4,500; March 1, 1859, \$4,500; March 1, 1860, \$4,500; March 1, 1860, \$4,500; March 1, 1862, \$4,500; March 1, 1863, \$4,500; interest at ten per cent on each payment after due, if not paid at maturity. I propose for the above payments to put the whole building under roof, finish jail and jailer's rooms, county offices and fire-proof vaults by March 1, A. D. 1859; finish court room for court purposes by March 1, 1860; and complete the building by March 1, A. D. 1861. And I propose further that, should said proposition be accepted, I will enter into good and sufficient bonds for the fullfillment of my part of the contract.

WM. T. MILLER. By J. P. EMMERT.

A motion was made to accept the above proposition, upon which the yeas and nays were called:

Yeas—M. Bailey, P. Markley, Jas. Hallett, Albert Healey, O. S. Beardsley, N. Stephenson, H. F. Lowman—7.

Nays—E. Chamberlain, M. Neikirk, J. R. Shelby, Jas. DeWolf, J. M. Manning—5.

The motion prevailed, and Miller's proposition was accepted.

Tuesday, May 28, David Emmert, Abraham Beeler and Philander Seymour were appointed a committee to enter into a contract on the part of the county with Wm. T. Miller, in accordance with his proposition. The committee were fully instructed, and required to take a good and sufficient bond from Mr. Miller for a faithful performance of his undertaking, etc. Several resolutions of instruction to the building committee were spread upon the journal, with a view to the protection of the interests of the taxpayers of the county. The contract was duly drawn up and signed by the contracting parties, and all the preliminaries arranged to commence building the present very handsome, commodious and convenient county buildings, Mr. Miller being required to enter into bond in the sum of \$6,000, with good and sufficient security, etc.

August 3, 1857, the first instalment, as provided in Mr. Miller's proposition, was paid to him in county orders, the numbers commencing with 1804 and ending with 1834—thirty-one in all—and representing

\$4,500.

September 15, 1857, the board ordered that "W. T. Miller and Jacob P. Emmert be allowed the exclusive use and occupation of the court house square, in the Town of Mount Carroll, during the time they are engaged in building and finishing the court house thereon, for all purposes connected with the erection of said court house."

June 1, A. D. 1857, a contract was entered into by and between David Emmert, Philander Seymour and A. Beeler, building committee, on the part of Carroll County, and State of Illinois, as party of the first part, and William T. Miller and Jacob P. Emmert, party of the second part, etc., by which the last named undertook the building of the court house, on the terms proposed in Miller's proposition by Emmert, May 27. Work was at once commenced. The building of the stone basement walls were let to Mr. James Watson, and were completed that year. In May, 1858, James and B. H. Hallett, masons, commenced the brick walls, which were fully completed, and the building enclosed, by the beginning of Winter. In the Spring of 1859, Sheriff Nase was ordered by the judge of the circuit court to occupy the jail department, but the building was not accepted by the county until Tuesday, Jame 4, 1861, when the board of supervisors ordered "that the clerks and sheriff be instructed to remove, occupying the offices in the new court house."

The delay in occupying the new building grew out of the fact that a controversy had grown up between the county authorities and the contractors. The former maintained that the terms of the contract had not been filled, and that, in many respects the plans and specifications had not been followed. The main sources of difference arose in regard to the roof (which was claimed to be imperfect and leaky) and the fire-proof vaults. Committees of investigation were appointed, and suits against the contractors for damages, etc., were threatened, but the differences between the parties in interest were finally satisfactorily settled, without resort to the courts of law. However, the vaults were overhauled and remodeled, and the roof repaired. These expenses were incurred by the county, for the reason that the building committee had accepted the contract as completed.

### WAR RECORDS.

If there is any one thing more than another of which the people of the Northern States have reason to be proud, it is of the record they made during the dark and bloody days of the War of the Rebellion. When the war was forced upon the country, the people were quietly pursuing the even tenor of their ways, doing whatever their hands found to do-making farms or cultivating those already made, creeting homes, founding cities and towns, building shops and manufactories—in short, the country was alive with industry and hopes for the future. The people were just recovering from the depressions and losses incident to the financial panic of 1857. The future looked bright and promising, and the industrious and patriotic sons and daughters of the Free States were buoyant with hope—looking forward to the perfecting of new plans for the ensurement of comfort and competence in their declining years, they little heeded the mutterings and threatenings of treason's children in the Slave States of the South. True sons and descendants of the heroes of the "times that tried men's souls" the struggle for American independence—they never dreamed that there was even one so base as to dare attempt the destruction of the Union of their fathers—a government baptized with the best blood the world ever knew. While immediately surrounded with peace and tranquility, they paid but little attention to the rumored plots and plans of those who lived and grew rich from the sweat and toil, blood and flesh of others—aye, even trafficked in the offspring of their own loins. Nevertheless, the war came, with all its attendant horrors.

April 12, 1861, Fort Sumter, at Charleston, South Carolina, Major Anderson, U.S.A., commandant, was fired upon by rebels in arms. Although basest treason, this first act in the bloody reality that followed, was looked upon as the mere bravado of a few hot-heads—the act of a few fire eaters whose sectional bias and freedom hatred was crazed by excessive indulgence in intoxicating potations. When, a day later, the news was borne along the telegraphic wires that Major Anderson had been forced to surrender to what had at first been regarded as a drunken mob, the patriotic people of the North were startled from the dreams of the future—from undertakings half completed—and made to realize that behind that mob there was a dark, deep and well organized purpose to destroy the government, rend the Union in twain, and out of its ruins erect a slave oligarchy, wherein no one would dare question their right to hold in bondage the sons and daughters of men whose skins were black, or who, perchance, through practices of lustful natures, were half or quarter removed from the color that God, for His own purposes, had given them. But they "reckoned without their host." Their dreams of the future—their plans for the establishment of an independent confederacy—were doomed from their inception to sad and bitter disappointment.

Immediately upon the surrender of Fort Sumter, Abraham Lincoln—America's martyr president—who, but a few short weeks before, had taken the oath of office as the nation's chief executive, issued a proclamation calling for 75,000 volunteers for three months. The last word of that proclamation had scarcely been taken from the electric wires before the call was filled. Men and money were counted out by hundreds and thousands. The people who loved their whole government could not give enough. Patriotism thrilled and vibrated and pulsated through every heart. The farm, the workshop, the office, the pulpit, the bar, the bench, the college, the school house—every calling offered its best men, their lives and their fortunes in defense of the government's honor and unity. Party lines were, for the time, ignored. Bitter words, spoken in moments of political heat, were forgotten and forgiven, and, joining hands in a common cause, they repeated the oath of America's soldier statesman—" By the Great Eternal,

the Union must and shall be preserved!"

Seventy-five thousand men were not enough to subdue the rebellion. Nor were ten times that number. The war went on, and call followed call, until it began to look as if there would not be men enough in all the Free States to crush out and subdue the monstrous war traitors had inaugurated. But to every call, for either men or money, there was a willing and a ready response. And it is a boast of the people that, had the supply of men fallen short, there were women brave enough, daring enough, patriotic enough, to have offered themselves as sacrifices on their country's altar. Such were the impulses, motives and actions of the patriotic men of the North, among whom the sons of Carroll made a conspicuous and praiseworthy record. Of the offerings made by this people during the great and final struggle between freedom and slavery, it is the purpose now to write.

April 14, A. D. 1861, Abraham Lincoln, President of the United

States, issued the following

#### PROCLAMATION:

WHEREAS, The laws of the United States have been, and now are, violently opposed in several states by combinations too powerful to be suppressed in the ordinary way, I therefore call for the militia of the several states of the Union, to the aggregate number of 75,000,

to suppress said combination and execute the laws. I appeal to all loyal citizens to facilitate and aid in this effort to maintain the laws and the integrity of the perpetuity of the popular government, and redress wrongs long enough endured. The first service assigned to the forces, probably, will be to repossess the forts, places and property which have been seized from the Union. Let the utmost care be taken, consistent with the object, to avoid devastation, destruction, interference with the property of peaceful citizens in any part of the country; and I hereby command persons composing the aforesaid combination to disperse within twenty days from date.

I hereby converge left house of Converge for the title level Let.

I hereby convene both houses of Congress for the 4th day of July next, to determine

upon measures for public safety which the interest of the subject demand.

ABRAHAM LINCOLN, President of the United States.

WM. H. SEWARD, Secretary of State.

The gauntlet thrown down by the traitors in the South was accepted not, however, in the spirit with which insolence meets insolence—but with a firm, determined spirit of patriotism and love of country. The duty of the president was plain under the constitution and the laws, and above and beyond all, the people from whom all political power is derived demanded the suppression of the rebellion, and stood ready to sustain the authority

of their representatives and executive officers.

The first war meeting held in Carroll County convened at the old court house on Wednesday evening, April 17, 1861, for the purpose of taking into consideration the propriety of organizing a military company to act in conjunction with other companies for the defense of a common country. T. T. Jacobs was chosen as president of that meeting, and S. C. Hays was appointed to act as secretary. Volney Armour stated the object of the meeting, when stirring speeches were made by J. P. Seedy and Hon. B. L.

V. Armour, B. L. Patch, A. Nase, Samuel Preston, of Mount Carroll, and Monroe Bailey, of York, were appointed to prepare a series of resolutions expressive of the sense of the meeting, and during their absence, short and enthusiastic speeches were made by Messrs. Hays, Colehower, Chapman and others. After an hour's absence, the committee returned and reported the following, which were unanimously adopted:

WHEREAS, The people of several states of the Union are in open and armed rebellion against the Government of the United States, and have, without any reasonable excuse or any invasion of their rights by the general government, seized the forts, arsenals, and property of the government, and to crown their outrageous acts, have actually levied war upon the government, by their late attack on and forcible occupation of Fort Sumter; therefore, be it

Resolved, 1. That we, the citizens of Mount Carroll and vicinity, without distinction of party, hereby declare our unalterable attachment to the Union and Constitution as it is, and that we will stand by the stars and stripes, and support the administration in its measures to vindicate the rightful authority of the government in suppressing treason and enforcing the laws in all the states.

2. That we deem it our duty to organize a military company in this county, to meet any call that may be made by the government of the state, for the purpose of supporting

the general government in the present emergency.

Volney Armour was then appointed as recruiting officer, when the meeting adjourned to meet again on Saturday evening, the 20th.

#### SATURDAY EVENING MEETING.

Pursuant to adjournment, the meeting re-assembled in the new court house, for the purpose of commencing the organization of a volunteer company to be tendered to the governor of the state. Judge Wilson presided at this meeting, and J. P. Emmert acted as secretary. Upon taking the chair, Judge Wilson electrified the audience with a manly and patriotic speech, which was frequently interrupted with heart-swelling cheers. Judge Wilson was followed by Hon. W. T. Miller, Dr. B. L. Miller, H. A. Mills, C. B. Smith, Henry Ashway, James Shaw, V. Armour, N. Halderman, William T. Frohock, and others, with warm and patriotic speeches, which

were heartily cheered.

Mr. Armour presented a roll for the signatures of volunteers, and the work commenced. While the roll was being signed, a delegation from York Township, headed by a martial band, entered the court house and were greeted with wildest applause. As soon as quiet was restored, Monroe Bailey, the chairman of the delegation, announced "that York Township was all on fire for the cause of their country—that nine of her sons had already enrolled themselves, and that at least as many more would before the Carroll County company was filled." This announcement created an enthusiasm that could not be restrained, and cheer after cheer greeted Mr. Bailey as he resumed his seat. The York boys were also greeted with hearty shouts as they filed forward to enroll their names.

During the reception of the names of volunteers, the following agreement was presented for signatures, which was promptly and unhesitatingly

signed by a large number of prominent citizens:

We, the undersigned citizens of Carroll County, Illinois, do hereby agree to support, maintain and protect the families of all persons who may volunteer from our county for the defense of the honor and perpetuity of our beloved government, so long as said volunteers shall be engaged in such defense. For the performance of this agreement we pledge our sacred honor.

A subscription was then started for the purpose of raising money to defray the contingent expenses of the volunteers while completing their organization, and two hundred and fifty dollars were subscribed before the meeting adjourned.

Thus was awakened the war spirit in Carroll, and thus it continued till

the war was ended.

Wednesday, April 24, the Carroll County Weekly Mirror, Messrs. I. V. Hollinger and A. Windle, publishers; James Shaw, Esq., editor, sounded the key note to the war feeling in Carroll County, in the following editorial:

# THE DIE IS CAST!

The whole country is in a flame of excitement; the fires of patriotism are being lighted in millions of Northern hearts; while the dark fires of a hellish and infernal fanaticism are crazing the Southern mind. Sumter has fallen—the flag of our glorious country is trailed in the dus —purned, spit upon, insulted by Southern mutineers. Arsenals and forts are taken by storm. Northern men are insulted, endangered, slain for no crime. The rebels are marching upon Washington. There is danger that the capital of our country will fall into their vandal hands. Virginia has seceded. Gov. Hicks, of Maryland, has proved a traitor. The bridges are broken down; the railroad track is torn up; every thing is being done to hold back the forces of the Union, until Washington shall tall into the hands of those marching upon it.

Men of the great North, of the mighty West, must these things be? Are we to tamely sit in inactivity until the whole country shall be overrun with a military usurpation? Is the nigger-driver to possess our government, make our laws, reduce us to

bondage :

Millions will answer—No! by the everlasting God, No!—Never! Next to our fire-

sides and hearthstones, the City of Washington is dear to the loyal American heart.

Let the old fires of the Revolution once again be lighted. Let patriotism and self-sacrificing devotion to our country warm every heart, and lead to promptness in action. Let all who can, volunteer. Let all who can not do this, give their prayers, their means, their sympathies, to the holy cause of freedom. Silence traitors and tories at home; stop the Southern boats on the upper Mississippi River. Keep our lead at home, until we give it to them in the shape of bullets; keep our iron until we can send it in the shape of swords,

rifles, and cannon. Keep our provisions until they go to our armics in the South. Proclaim liberty to the slave everywhere. Let the power of the nation be summoned to crush out the rebellion just inaugurated. Let those be honored who assist in fighting their country's battles.

We hope "Little Carroll" will furnish a hundred good men as her first instalment;

and when others are needed, let them be ready.

Others were needed, and they were ready.

The First Company.—In the Mirror of May 1, we find the following: "Our large new court house is turned into barracks for the Carroll County volunteers now awaiting the Governor's orders to go to Springfield, or any other point. The company is under the command of Captain Nase. The boys are exceedingly anxious to be off. They are a fine-looking company, and will fight like tigers and bull-dogs. Woe to the equal number of rebels that fall into their hands.

"Below is a list of the names of the officers:

"Captain, Adam Nase; first lieutenant, R. J. Heath; second lieutenant, James O'Brien; first orderly sergeant, John W. Puterbaugh; second orderly sergeant, P. D. Kenyon; third orderly sergeant, James A. Shaffer; fourth orderly sergeant, Charles W. Wilcox; first corporal, Milo Cummings; second corporal, Albert P. Rapp; third corporal, George Kridler; fourth corporal, Henry McCall, Jr." Then follow the names of ninety-four of the sons of Carroll who were ready to march to the field of danger, courage

and strife—all of whose names will be found in another place.

While the men were busy polling up this company, the ladies of Mount Carroll were not idle, but their deft fingers had fashioned a handsome flag, which, on Monday evening, April 29, was presented to the company, with proper ceremony, at the court house. Rev. O. D. W. White represented the ladies, and on their behalf made a very appropriate presentation speech. Dr. Miller received the flag for the company, and responded to Mr. White's remarks in fitting terms, when Captain Nase, whose modesty had kept him in the background, was called out, and "made an excellent, solid, short, impromptu speech. Others of the volunteers also pledged themselves and comrades to stand by, defend and return the flag to the fair hands from which they received it."

This company could not be received at once, in consequence of the quota of the six regiments assigned to Illinois being so quickly filled, and on Saturday, the 4th of May, were dismissed for the time, but ordered to hold themselves in readiness to be summoned at any time. The boys were disappointed, but their turn came ere long. Before a week had passed, Captain Nase received orders to march his company to Freeport, and go into camp as a part of a regiment for this congressional district. The evening before their departure, they assembled in the court house, where they were feelingly addressed by Rev. C. M. Woodward and John Irvine, Sr. Early on Saturday morning, the 11th, the boys marched away, escorted to the outskirts of the town by the Carroll Cornet Band and a large number of citizens of both sexes.

This company was raised under the call for volunteers for three months, but, as before stated, the quota of Illinois was filled before the company was ready. When it reached camp at Freeport, the alternative of being mustered into service for three years or during the war, or of being dismissed, was presented. The choice was with the men, and they nearly unanimously accepted the situation, and were sworn in accordingly. The informal election of officers, held before the company left Mount Carroll, was

confirmed, and the duty of eamp life on the tented field commenced in good earnest. Shortly after, the company was ordered to Alton, whither it was soon followed with a uniform provided by the people from whose

midst the men composing its rank and file had been raised.

May 14, the board of supervisors elected for 1861 — H. Smith, L. Hefflefinger, J. J. Eacker, Samuel Sheller, A. Moffett, J. F. Chapman, John Hillman, E. Hathaway, D. W. Dame, and D. L. Bowen - met for the transaction of business. After the examination of their certificates of election, as shown by their journal entries, the following resolution was offered and passed unanimously -- all the supervisors voting aye:

Resolved, That the sum of five thousand dollars, or so much thereof as may be sufficient, be appropriated for the purpose of uniforming and equipping the volunteers from this county who have, or who may hereafter enlist in the service of the state or of the United Sta es, and supporting the families of the same, as may be necessary from time to time.

Resolved, That the said sum be raised by special tax on all the taxable property of the county; and, further, be it

Resolved, That a committee of five be appointed, with power to draw orders through the clerk on the treasury, to be paid out of the funds arising from such special tax, in such amounts as, in their discretion, the same may be needed to carry out the object of the foregoing resolution.

Supervisors Chapman, Hefflefinger, Bowen, Moffett and Hillman were appointed as the committee provided for in the last resolution above quoted. This committee appointed a sub-committee, consisting of Messrs Chapman and Hefflefinger, to negotiate the orders thus provided for, and superintend the purchase of a uniform for Captain Nase's company. Captain Nase was advised by Mr. Chapman of the action taken by the county, and that the sub-committee would visit Chicago to carry out the object expressed in the first resolution-to procure a uniform for his company, and that they wished him to have the measure of every man of his company taken by the time they reached Freeport on their way to Chicago, naming the day when they would stop at the eamp to receive the list. Arrived there, Captain Nase expressed a desire to accompany Messrs. Chapman and Hefflefinger on their mission, and was made an honorary member of their committee, but defraying his own expenses. The dealers in Chicago did not have much faith in the credit and honor of the Carroll County taxpayers, and declined to accept the orders in exchange for their goods at any price. They did not seem to regard them as worth ten cents on the dollar. The committee came home somewhat disappointed, but not discouraged. Mr. Chapman then sought the agency of Mr. H. Ashway, and tried to sell the orders to Mr. James Marks. At that immediate time that gentleman was not prepared to eash them, but agreed to do so in two months, when he should dispose of a lot of cattle he was fattening for market. As soon as these were sold he would take the orders at a discount of twenty-five per cent. ceiving this assurance, Mr. Chapman, who was then in the mercantile business, returned to Chicago, and, on his individual faith and credit, contracted with a house of which he bought goods for a sufficient quantity of eloth and its manufacture into uniform suits, which cost \$1,200—the net amount of cash realized from an issue of \$1,600 in county orders, at a dis-Two months later, when Mr. Marks shipped count of twenty-five per cent. his eattle to Chicago, Mr. Chapman met him there, turned over the county orders, received the money, and paid the debt he had contracted to uniform the first company sent out from Carroll County to help defend the life and maintain the perpetuity of the government. The uniforms were forwarded

to Captain Nase at Alton, where the boys were dressed out in blue. From

there they went wherever the fortunes of war directed.

In this connection it is but an act of justice to remark that to Mr. J. F. Chapman, a true patriot and an honest man—the noblest work of God belongs the credit of uniforming the first company. It is true the faith of the county was at his back, but that could not be made immediately available, and but for his energy, tact and credit among the business men and wholesale dealers in Chicago, the uniforming of Captain Nase's company would have been much longer delayed. While the war lasted-or, at least, for a large part of the time—the county looked after the interests of the soldiers' families, as the people had pledged themselves to do at the first war meeting. Mr. Chapman was the trusted and faithful agent for the distribution of money and supplies, as they were needed, and not a dollar of the means thus entrusted to him failed to find its way to those for whom it had been provided. And many is the mother and soldier's child that has occasion to remember with grateful heart his honor and goodness. Mr. Chapman was succeeded in this duty by Mr. O. S. Beardsley, another patriot and honest eitizen, whose record is without blemish.

The war went on and recruiting continued. A second company was soon after raised, which met at the court house on Saturday evening, May 18, and proceeded to the election of officers. Abram Beeler was elected captain; S. S. Dunn, first lieutenant; James Watson, second lieutenant; J. P. Beebe, first sergeant; and D. W. Price, second sergeant. This company was christened the "Hickory Rifle Guards." While there was a hand raised against the government, the people of Carroll were alive and active. Men, women and children were busy—the men in the more arduous duties of recruiting and providing "ways and means" for equipping the volunteers and sending them forward, and the women and children in providing and shipping to the "Boys in Blue" a thousand and one things that ear-

ried gladness and joy to hundreds of tents.

The first appropriation made by the board of supervisors was in the sum of \$5,000, a part of which was used for the purpose of uniforming Captain Nase's company. The balance was applied to similar purposes and for the support of such of the families of the volunteers as might need assistance. No one then imagined that the war would be of long duration, or that instead of \$5,000, millions would be needed before the rebellion was conquered. And so it came, as the war was prolonged, call after call was made for men. As these men enlisted, money was needed for their equipment, for the payment of bounties, the support and maintenance of wives and families; but there was no stinginess attending. Appropriation followed appropriation from public sources. Thousands were multiplied by tens and twenties. Tax was added to tax, but the people bowed willingly to the increased burdens. Never were taxes more willingly paid. About their payment there was no grumbling, for the life of the nation was at stake. Now, in times of peace, when the people have time to think, the large amount of money contributed by them from township and county sources seems almost wonderful. But few have even an approximate idea of the immense sums they helped to pay. Nothing can be presented in letters and figures fuller of interest than the actual sums thus provided.

The following is a statement of the money expended by Carroll County

during the War of the Rebellion:

Disbursed as county bounty	\$131,525 00
Disbursed for support of families of soldiers, by J. F. Chapman.	
Disbursed for uniforms for volunteers by "	_ 1,600 00
Disbursed for support of families of soldiers by O. S. Beardsley	12,975 00
Total	\$162,935,00

Of the fourteen townships in the county, Mount Carroll is the only one included in the above statement, it being the township in which the city of Mount Carroll is located. The township authorities were equally liberal, and to their several clerks we are indebted for the following statement, as we are indebted to Thomas D. Davis, deputy county clerk, for the above statement.

Besides the county appropriations, each of the outside townships were equally liberal and patriotic. So far as it has been possible to obtain these several amounts, they are respectively as follows:

Rock Creek	\$16,031 79
Fair Haven	11.691 29
Savanna { Private subscriptions to pay volunteers Town_tax	\$3,528 00
Savanna 7 Town tax	3,500 00-7,288 00
Elkhorn Grove	3,500 00
Woodland	7,000 00
Salem	7,086 00
Lima	2,000 00
Worls ( Principal.	53,800 00
York { Principal	15,326 00—69,326 00
	\$123,923 08

These are only eight of the fourteen townships, not including Mount Carroll. Efforts were made to secure the amounts paid by the other townships—Shannon, Washington, Freedom, Cherry Grove and Wysox—but our postal cards either went amiss, or the township clerks did not answer, or, if they did answer, their answers failed to reach us. We would like to present the exact figures, but can not for want of the proper data. The above sum of \$123,923.08, added to the county appropriation heretofore quoted, and making a liberal and fair estimate for the five townships not heard from, would swell the grand total to very nearly \$325,000, contributed by this people to aid in the suppression of the war of the rebellion.

Besides these public appropriations, individual citizens contributed and paid large sums toward the payment of bounties to avoid the humiliation of a draft, and to help the needy families of those who had gone out with their lives in their hands. The actual amounts of these contributions can not possibly be known, but it is safe to assume that they were equal to one fourth of the county and township appropriations, which would swell

the grand total to the enormous sum of \$406,250!

In concluding this section of the History of Carroll County, what more fitting tribute can be paid—what greater halo of glory cast about their deeds of valor than a full and complete War Record, embracing the names, the terms of enlistments, the battles in which they engaged, and all the minutiæ of their soldier lives? It will be a wreath of glory encircling every brow, and a memento which each and every one of them earned in defence of their country's honor, integrity and unity.

# CARROLL COUNTY WAR RECORD.

#### ABBREVIATIONS.

Adit	Adjutant	inf	infantry
Art	Artillery	kld	kılled
Pat	Bat alion	Lieut	Lieutenant
Col	Colonel		
Cant	Captain	m. o	mustered out
Corpl	Corporal	prmtd	promoted
	Commissary	prisr	prisoner
om	commissioned	Regt	Regiment
cav	cavalry	re-e	re-enlisted
cantd	captured	res	resigned
desrtd	deserted	Sergt	Sergeant
disab	disabled	trans	transfered
disd	discharged	vet	veteran
e	enlisted	wd	wounded
excd	exchanged		honorably discharged

# 15th Infantry.

The Fifteenth R giment Infantry Illinois Volunteers The Fifteenth R giment Infantry Illinois Volunteers was organized at Freeport, Illinois, and mustered into the United States service May 21, 1861—being the first regiment organized from the state for the three years' service. It then proceeded to Alton, Ill., remaining there six weeks for instruction. Left Alton for St. Cha-les, Mo.; thence by rail to Mexico, Mo. Marched to Hannibal, Mo.; thence by steamboat to Jefferson Barracks; then by rail to Rolla, Mo. Arrived in time to cover Gen. Siegel's retreat from Wilson's Creek; thence to Tipion, Mo., and thence joined Gen. Fremont's army. Marched from there to Springfield, Mo.; thence back to Tipton: then to Sedalia, with Gen. Pope, and back to Tipton; then to Sedalia, with Gen. Pope, and the capture of 1,300 of the enemy a few miles from the latter place; then marched to Otterville, Mo., where it went into winter quarters Dec. 26, 1861. Remained there until Feb. 1, 1862. Then marched to Jefferson City; thence to St. Louis by rail; embarked on transports for Fort Donelson, arriving there the day of the surre der.

The regiment was then assigned to the Fourth Division, Gen. Hurlbut commanding, and marched to Fort Henry. Then embarked on transports for Pitts-burg Landing. Participated in the battles of the 6th Durg Landing. Participated in the battles of the 6th and 7th of April, losing 252 men, killed and wounded. Among the former were Lieutenant-Colonel E. F. W. Ellis, Major Goddard, Captains Brownell and Wayne, and Lieutenant John W. Puter augh. Captain Adam Nase, wounded and taken prisoner. The regiment then marched to Corinth, participating in various skirmishes and the signe of the whole being a maker of the signe of the whole being a maker of the signe of the whole being a maker of the signe of the whole being a maker of the signe of the whole being a maker of the signe of the whole being a maker of the signe of the whole being a maker of the signe of the whole being a maker of the signe of the whole being a maker of the signe of the signe of the signe of the whole being a maker of the signe of the and the siege of that place, losing a number of men killed and wounded.

After the evacuation of Corinth, the regiment marched After the evacuation of Corinth, the regiment marched to Grand Junction; thence to Holly Springs; back to Grand Junction; thence to Lagrange; thence to Memphis, arriving there July 21, 1862, and remained there until September 6th. Then marched to Bolivar; thence to the Hatchie river, and participated in the battle of the Hatchie. Lost fifty killed and wounded in that engagement. Then returned to Bolivar; from thence to Lagrange; thence, with Gen. Grant, days, through the Hatchie. Lost fifty killed and wounded in that engagement. Then returned to Bolivar; from thence to Lagrange; thence, with Gen. Grant, down through Mississippi to Coffeeville, returning to Lagrange and Memphis; thence to Vicksburg, taking an active part in the siege of that place. After the surrender of Vicksburg, marched with Sherman to Jackson, Miss.; then returned to Vicksburg and embarked for Natchez; Marched thence to Kingston; returned to Natchez; then to Harrisonburg, La., capturing Fort Beauregard, ou the Washita river. Returned to Natchez, remained there until Nov. 10, 1863. Proceeded to Vicksburg and went into winter quarters. Here the regiment reenlisted as veterans, remaining until Feb. 1, 1864, when it moved with Gen. Sherman through Mississippi. On Champion Hills had a severe engagement with rebel

Carney. Marched to Meridan; thence south to Enter-Carney. Marched to Meridan; thence south to Enter-prise; thence back to Vicksburg. Was then ordered to Illinois on veteran furlough. On expiration of furlough joined Seventeenth Army Corps and proceeded up the Tenne-see river to Clifton; thence to Huntsville, Ala; thence to Decatur and Rome, Ga.; thence to Kingston; and joined Gen. Sherman's army, marching on Atlanta.

At Allatoona Pass the Fifteenth and the Fourteenth Infantry were consolidated, and the organization was known as the Veteran Battalion Fourteenth and Fifeenth Illinois Infantry Volunteers, and numbering 625 men. From Allatoona Pass it proceeded to Ackworth, men. From Allatoona Pass it proceeded to Ackworth, and was then assigned to duty, guarding the Chattanooga and Atlanta Railroad. Whilst engaged in this duty, the regiment being scattered along the line of road, the rebel Gen. Hood, that arching north, struck the road at Big Shanty and Ackworth, and captured about 300 of the command. The remainder retreated to Marietta, were mounted and acted as scouts for Gen. Vandever. They were afterwards transfered to Gen. F. dever. They were afterwards transfered to Gen. F. P. Blair, and marched with Gen. Sherman through

After the capture of Savannah, the regiment proceeded to Beaufort, S. C.; thence to Salkahatchie river, participating in the various skirmishes in that vicinity—Columbia, S. C., Fayetteville, N. C. battle of Bentonville—losing a number wounded; thence to Goldsboro and Raleigh. At Raleigh, recruits sufficient to fill up both regiments were received, and the organization of the Veteran Batt dion discontinued, and the Fif-teenth reorganized. The campaign of Gen. Sherman ended by the surrender of Gen. Johnson. The regi-ment then marched with the army to Washington, D. C., via Richmond and Frederick-burg, and participa-ted in the grand review at Washington, May 24, 1865; remained there two weeks. Proceeded, by rail and steamboat, to Louisville, Ky.; remained at Louisville two w-eks. The regiment was then detached from the Fourth Division, Seventeenth Army corps, and pro-ceeded by steamer to St. Louis; from thence to Fort Leavenworth, Kan, arriving there July 1, 1865, Joined the army serving on the Plains. Arrived at Fort Kearney, August 14th; then ordered to return to Fort Leavenworth, Sept. 1, 1865, where the regimen tion of the Veteran Batt dion discontinued, and the Fif-Fort Leavenworth, Sept. 1, 1865, where the regiment was mustered out of the service and placed en route for Springfield, Ill., for final payment and discharge—having served four years and four months.

Number of miles	marchedby railby steamer	2403		
Total miles traveled				

Number of men joined from organization..... Number of men at date of muster-out.....

# 15th Infantry.

Maj. Adam Nase, com. capt. Co. K, April 25, 1861, prmtd. maj. Nov. 2,'62, res. July 7,'63. Quartermaster Ahiman V. Bohn, com. Nov. 21,'61,

m. o, at consolidation.

Sgt.-Maj. A. H. Hershey, e. Sept. 12,'61, Enorst Hershey, Field and Staff Veteran Battalion. (See 15th Regt, Reorg inized.) Hospital Steward Lyman P. Clark, com. Jan. 1, '64, trans. to Field and Staff Veteran Battalion.

### Company E.

Wiser Solomon W. e. Jan. 1, '64, trans. to Co. E, Veteran Battalion, m. o. May 30, '65.

#### Company H.

Ist Lieut. J. F. Allison e. Arril 22, '61, prmtd. Sergt.
May 24, '61, prmtd. 2d lieut. Jan. 12, '63, trans. to
Veteran Reserve Corps June 18, '64, m. o. as 1st leut.
Jan. 1, '68, w. at Hatchee river, Oct. 5, '62, lest
left hand and part of right, wd. March 4, '64, in right leg.

Backes John, e. Jan. 1,'64, vet. m. o. May 30,'65 Tourtelott N. H. e. Nov. 26,'63, m. o. July 20, 65.

# Company K.

Capt. Phinias D. Kenyon, e. as sergt. May 24,'61, prmtd. 1st lieut. April 16,'62, prmtd. capt. Nov. 2,'62, honorably disd. May 15, '65. 1st Lieut. Jas. O'Brien, com. April 25,'61, res. April

1st Lieut. Wm. W. Wheelock, e. as private May 24, 61, prmtd. 2d lieut. April 7, 62, prmtd. 1st lieut. Nov. 2, 62, m. o. at consolidation.
2d Lieut. John W. Puterbaugh, com. June 6, 61, kld. in

2d Lieut. John W. Puterbaugh, com. June 6, 61, kld. in battle Pittsburg Landing.
2d Lieut. Chas. W. Wilcox, e. as Sergt. May 24, 61, printd. 2d lieut. Nov. 2, 62, m. o. at consolidation. Sergt. Jas. A. Schaffer com. May 24, 61, disd. for long absence, May 11, 62.
Corpl. Cummings M. A. e. May 24, 61, m. o. May 24, 64.
Corpl. Rapp Albert P. e. May 24, 61, disd. Aug. 10, 63, disab.
Corpl. Kridler Geo. H. e. May 24, 61, died May 10, 66.

10, 03, 0140b.

Corpl. Kridler Geo. H. e. May 24, '61, died May 10, '62, of wounds received at Pittsburg Landing.

Corpl. McCall (Jr.) Henry, e. May 24, '61, disd. Oct. 20, '61, disab.

Corpl. Sautbin Jesse W.e. May 24, '61, m.o. May 24, '64.

Corpl. Schaffer Jno, M. e. May 24, '61, kld. Shiloh, April 6 '62

April 6,'62. Wooden C. S. e. May 24,'61, prmtd. corpl. Allison Henry, e. May 24, '61, disd. May 11, '62, long

ahsence Allyn Daniel L. e. May 24,'61, disd. Feb. 7,'62, worth-

lessness.

Bristol Perry, e. May 24, '61, disd. Jan. 14, '64. Blattenburger James, e. May 24, '61, m. o. May 24, '64. Burnett Joshua, e. May 24, '61, died of wounds in Hospital, at Covington, Ky. Burnett R. B. e. May 24, '61, disd. May 11, '62, long ab-

sence.
Barlow, M. S. e. May 24,'61, m. o. May 24,'64.
Bohart John E. e. May 24,'61.
Bacon J. R. e. May 24,'61, disd. May 19,'62, disab.
Brown Wm. e. May 24,'61, disd. May 19,'62, long ab-

Sence.
Carter Wm. e. May 24, 61, disd. Nov. 10, 62, wd. Clouser John, e. May 24, 61, kld. at Shiloh. April 6, 62.
Cain Edward M. e. May 24, 61, m.o. May 24, 62.
Calkins Stephen, e. May 24, 61, m.o. May 24, 62.
Calkins Stephen, e. May 24, 61, m.o. May 24, 62.
Calkins Stephen, e. May 24, 61, disd. Feb. 7, 62, disab. Dullehon H. E. e. May 24, 61, died May 23, 63.
Deitrick Dawid S. e. May 24, 61, died May 23, 63.
Deitrick Dawid S. e. May 24, 61, died Mory 23, 63.
Deitrick Dawid S. e. May 24, 61, mo. May 24, 64.
Ferguson Richard S. e. May 24, 61, mo. May 24, 64.
Ferguson Benj. F. e. Nay 24, 61, vet. m.o. May 30, 65.
Griswold D. J. e. May 24, 61, mo. May 24, 64.
Geisz H. R. e. May 24, 61, mo. May 24, 64.
Geisz H. R. e. May 24, 61, mo. May 24, 64.
Howe Lewis, e. May 24, 61, vet. m.o. Sept. 16, 65.
Horner Geo. e. May 24, 61, vet. m.o. Sept. 16, 65.
Harrison Wm. e. May 24, 61, vet. m.o. Sept. 16, 65.
Hallock James T. e. May 24, 61, disd. Nov. 9, 61, disab.
Heierodt Jas. E. e. May 24, 61, kld. at Shiloh, Apl. 6, 62.

Hicks Newton, e. May 24, 61, m.o. May 24, 64, Hollingshead Samuel C. e. May 24, 1861, disd. Aug. 20, 1862, disab.

20, 1802, 01840. Humbert David L. e. May 24,'61, m.o. May 24,'64. Johnson John, e. May 24,'61, disd. May 2,'62, disab. Jackson Hiram, e. May 24,'61, disd. Sept. 30,'63. Jackson Jas. e. May 24,'61, m.o. May 24,'64. Kenyon I elancy, e. May 24, '61, disd. May 11,'62, long absence.

Ning Absence.

King Thomas, e. May 24, 61, kld. at Shiloh, Apl. 6, 62,

King Jas. A. e. May 24, 61, disd. Jan. 4, 64, disab.

Leister Geo. W. e. May 24, 161, disd. Aug. 20, 62, disab.

Lyttle A. D. e. May 24, 1861.

Letsier Geo. W. e. May 24, 161, disd. Aug. 20, 62, disab. Lyttle A. D. e. May 24, 161, Lychel Henry, e. May 24, 161, Lychel Henry, e. May 24, 161, Lychel Henry, e. May 24, 61, died Apl. 4, 62. Miles Geo. B. e. May 24, 61, died Apl. 4, 62. Miles Geo. B. e. May 24, 61, m.o. May 24, 64. Miers Henry, e. May 24, 61, m.o. May 24, 65. Michols Wm. H. e. May 24, 61, m.o. May 24, 186. Nichols Wm. H. e. May 24, 187, disd. Nov. 7, 62, wd. Price David R. e. May 24, 187, disd. Oct. 26, 61, disd. Pattier F. R. e. May 24, 1861, disd. Oct. 26, 61, disd. Pattier F. R. e. May 24, 1861, m.o. May 24, 1864. Price John, e. May 24, 1861, m.o. May 24, 1864. Rule John R. e. May 24, 1861, disd. Oct. 18, 62, wd. Ransom Chas. M. e. May 24, 161, vet. m. o. Sept. 16, 65, Reynolds Robt. e. May 24, 1861, died Sept. 7, 1861. Richmond Henry, e. May 24, 1861, died Sept. 7, 1861. Richmond Henry, e. May 24, 1861, died Sept. 7, 1861. Richmond Henry, e. May 24, 1861, vet. m.o. Sept. 16, 1865.

Richmond Henry, e. May 24, 1861, vet. m.o. May 30'65 Rush Jas. e. May 24, 1861, vet. m.o. Sept 16, 1805. Rinedollar Mark, e. May 24, 1861, m. o. May 24, 1864. Robinson Jonathan, e. May 24, 1861, m. o. May 24, 164. Smith Wm. F. e. May 24, 1861, m.o. May 24, 1864. Strickler Benj. F. e. May 24, 1861, m.o. May 24, 1864. Siddles Jas, e. May 24, 1861, m.o. May 24, 1864. Smith Jos. P. e. May 24, 1861, disd. Dec. 16, '62, disab. Smith John, e. May 24, 1861, m. o. May 24, 1862. Turner Burton J. e. May 24, 1861, kld. at Shiloh April 6. 1862.

6, 1862. Todd Jabez W. e. May 24, 1861, m. o. May 24, 1864. Vanrechten Harman, e. May 24, 1861, disd. Nov. 10,

1862, disab.

Weider Jacob A. e. May 24, 1861, vet. m. o. Sept. 16, 65. Weston Hugh, e. May 24, '61, died May 6, '62, wd. Wall Wm. J. e. May 24, 1861, disd. May 11, 1862, long absenc

Willfong Wm.H. e. May 24, '61, disd. Aug.20, '62, disab. Winters Perry, e. May 24, 1861, m. o. May 24, 1864. Wheelock Chas. W. e. May 24, 1861, kld. at Shiloh, April 6, 1862.

Wheelock Chas. W. e. May 24, 1001, Kitt at Sinton, April 6, 1862.
Wilson Chas. A. e. May 24, '61, disd. Feb. 7, '62, disab. Ames Simon, e. Dec. 10, 1863, m. o. May 30, 1865.
Berge Robt. J. e. June 18, '61, disd. Oct. 5, 62, disab. Bennett Eli, e. Sept. 12, 1861, m. o. Sept. 23, 1864.
Bosworth Geo. e. Sept. 12, 1861, m. o. Sept. 23, 1864.
Brown Daniel, e. Dec. 10, 1863, m. o. May 30, 1865.
Bradley Horace S. e. Dec. 163, disd. March 27, 1865, Crawford Wm. J. e. May 24, '61, disd. Oct. 18, '62, disab.
Eastwood Thos. e. Dec. 10, 1863, deserted July 16, '65, for promotion in 6th Regt. U. S. C. T.
Hiesrodt Jos. B. e. June 8, 1861, disd. Jan. 19, 1864.
Holroyd J. 3. e. Jan. 1, 1864, m. o. Aug. 0, 1865.
Hall John S. e. March 31, 1864, m. o. July 31, 1865, Irvin Lott W. e. Feb. 26, 1862, vet., m. o. May 30, 1865.
Lowell Chas. W. e. Jan. 1, 1864, m. o. May 30, 1865.
Lowell Chas. E. Sept. 12, 1861, m. o. Sept. 23, 1864.
Tebs Caleb F. e. Sept. 12, 1861, m. o. Sept. 23, 1864.
Thomas Edw. e. Sept. 12, 1861, m. o. Sept. 23, 1864.
Thomas Edw. e. Sept. 12, 1861, disd. Jan. 7, '62, disab.

Thomas Edw. e. Sept. 12, 1861, disd. Jan. 7, '62, disab. Thompson W. F. e. April 28, 1864, m. o. May 30, 1865. Welfong G. W. e. Dec. 10, '63, vet. m. o. Sept. 16, '6s. Wilcox Daniel J. e. Dec. 10, '63, m. o. May 31, '65.

# 15th Reorganized Infantry (three years.)

# Company A.

Sergt. John W. Keithley, e. March 1, 1865. m. o. Sept.

16, 1865. Corpl. Chas. T. Robinson, e. Mch. 1, 1865, m. o. Sept.

16, 1865. Corpl. Barzila Morris, e. Feb.24, 65, m. o. Sept. 16, 65. Bryson Jas. e. March 1, 186., deserted June 25, 1865. Chapman H. W. e. March 1, 1865, m. o. July 28, 1865. Fade Geo. T. e. March 1, 1865, m. o. June 12, 1865. Farrell Jas. e. March 1, 1865, m. o. Sept. 16, 1865. Griffen Pat'k, e. March 1, 1865, m. o. Sept. 16, 1865.

Haskings Jos. e. Feb. 23, 1865, m. o. Sept. 16, 1865. Howarth Thos. e. March 1, 1865, sick at m. o. Haynes Martin, e. March 1, 1865, m. o. Sept. 16, 1865. Holland John H. e. Feb. 22, 1865, m. o. Sept. 16, 1865. Ives S. D. e. March 3, 1865, m. o. Sept. 16, 1865. Lucas Wm. e. March 3, 1865, m. o. Sept. 16, 1865. Lucas Wm. e. March 3, 1865, m. o. Sept. 16, 1865. Mace los. e. March 1, 1865, m. o. Sept. 16, 1865. Morris Joseph, e. Feb. 20, 1865, m. o. Sept. 16, 1865. Noble Jas. e. March 1, 1865, m. o. Sept. 16, 1865. Noble Wm. F. e. March 1, 1865, m. o. Sept. 16, 1865. Solid Wm. F. e. March 1, 1865, m. o. Sept. 16, 1865. Smith Jas. e. March 3, 1865, m. o. Sept. 16, 1865. Smith Jas. e. March 3, 1865, m. o. June 28, 1885. Shimmin Philip e. Feb. 22, 1865, deserted June 25, 65. Shendan John, e. Feb. 25, 1865, m. o. May 30, 1865. Smith Wm. R. e. Feb. 25, 1865, m. o. Sept. 16, 1865. White Henry, e. March 3, 1865, m. o. Sept. 16, 1865.

### Company C.

Captain And. A. Hershey, e. Sept. 12,'61,com. adjutant July 20, 1864. Promoted captain Aug. 21, 1865. Mustered out (as adjutant) Sept. 16, 1865. Brown Daniel, e. Dec. 19, 1863, m. o. May 30, 1865.

#### Company H.

First Lieutenant Thos. C. Shelby, com. March 17,1865. Mustered out Sept. 16, 1865. Second Lieutenant Wm. Dodds, com. March 17, 1865. Mustered out Sept. 16, 1865. First Sergt. John J. Boyer, e. Feb. 25, 1865, m.o. Sept.

16, 1865.

Sergt. Jas. M. Willfong, e. Feb. 25, '65, m. o. July 3, '65, Sergt. R. W. Healey, e. Feb. 25, '65, m. o. Sept. 16, '65, Corpl. Jas. Aurand, e. Feb. 25, '65, m. o. Sept. 16, 1865.

Corpl. Robt. Templeman, e. Feb. 25, 1865, m. o. Sept. 16, 1865.

16, 1865. Corpl. Jacob H. Shugart, e. March 7, 1865, m. o. Sept.

Corpl. Jacob H. Shugart, e. March 7, 1005, int. 6. Sept. 16, 1865.

Corpl. Jerry Klechner, e. Feb. 25, '65, m.o. June 9, 1865.

Corpl. Robt. B. Carr, e. Feb. 25, '65, deserted June 27, '65.

Corpl. Harry Cressinger, e. Feb. 25, '65, died Apl. 30, 1865.

Corpl. Clark Johnson, e. Feb. 25, '65, died Apl. 30, 1865.

Corpl. J. R. Truckenmiller, e. Feb, 25, 1865, m.o. Sept.

16, 1865, private.

Wagoner, Aug. Anderson, e. Feb. 25, '65 m.o. July 3, '65. Carter John B. e. Feb. 25, 1865, m. o. Sept. 16, 1865. Cannon Michael, e. Feb. 25, 1865, m. o. Sept. 16, 1865. Callon Edw. e. Feb. 25, 1865, deserted June 27, 1865. Cook John, e. Feb. 25, 1865, m. o. Sept. 16, 1865. Dunman John, e. March 7, 1865, m. o. Aug. 8, 1865. Hay Samuel, e. Feb. 25, 1865, m. o. Sept. 16, 1865. Hay Samuel, e. Feb. 25, 1805, m. o. Sept. 10, 1805. Koch Henry, e. May 25, 1865, n. o. Sept. 16, 1865. Lashell D. H. e. March 7, 1865, m. o. July 25, 1865. Meyers Louis, e. Feb. 25, 1865, m. o. Sept. 16, 1865. Parneby Thos. e. Feb. 25, 1865, m. o. Sept. 16, 1865. Snyder Henry, e. Feb. 25, 1865, m. o. Sept. 16, 1865. Straus Reuben B. e. March 7, 1865, m. o. Sept. 16, '65. Wagerly Jacob, e. Feb. 25, 1865, m. o. Sept. 16, '855. Wood Hugh, e. Feb. 25, 1865, deserted July 16, 1865.

# 34th Infantry.

The Thirty-fourth Infantry Illinois Volunteers was organized at Camp Butler, Illinois, September 7, 1861, by Colonel E. N. Kirk. Moved, October 2, to Lexington, Kentucky, and from thence to Louisville, and then to Camp Nevin, Kentucky, where it remained until February 14, 1862. Marched to Bowling Green, until February 14, 1862. Marched to Bowling Green, and thence, via Nashville, Franklin and Columbia, to Savanna, on the Tennessee River. Arrived at Pitts-Savanna, on the Tennessee River. Arrived at Pittsburg Landing, April 7, 1862, and was hotly engaged in that battle, losing Major Levanway and 15 men killed, and 112 wounded. From thence moved to Corinth, and was engaged on the 29th of May, losing one man killed and five wounded. From Corinth, moved to Iuka and Florence, Alabama. Crossed the river at that place, and moved to Athens, Huntsville and Stevenson Alabama. Was encamped over a month at Battle Creek. From thence marched. via Pelham, Murfreesboro and Nashville, to Louisville, Kentucky, arriving September 27, 1862.

Nashville, to Louisville, Kentucky, arriving September 27, 1862.
October 1, 1862, left Louisville for Frankfort. Regiment commanded by Lieut. Col. H. W. Bristol, Brigade, by Col. E. N. Kirk, and Division, by Brig, Gen. Sill. October 4, was engaged in a skirmish at Clayville, Kentucky. From Frankfort, moved, via Laurensburg, Perryville, Danville, Crab Orchard, Lebanon and Bowling Green, to Nashville. November 27, had a

skirmish at Lavergne. Regiment remained in camp five miles southeast of Nashville until December 26,

December 27, Right Wing moved to Triune, and, after a sharp light, drove the enemy from town. On the 29th, moved, via Independence Hill, toward Murfreesboro. On the 30th, took position as extreme right of Union lines. On the 31st, the enemy attacked the regiment in overwhelming force, driving it back on the main line. Following the advantage gained by his infantry, the enemy's cavalry charged the line, and captured many of the Regiment. Loss-killed 21, wounded 93, missing 66 Gen. Kirk was mortally

wounded.
While at Murfreesboro, the Right Wing, Fourteenth Army Corps, was organized into the Twentieth Army Corps, and Major Gen. McCook assigned to command.
June 24, 1863, the Iwentieth Corps moved by the Shelbyville Pike, toward Liberty Gap. On the 25th, the Second Bryade was ordered forward, and advance decrease are represented by the profession of the profession of the corps. the Second Brigade was ordered forward, an I advance d across an open confield, eighty rods in width, lately plowed and softened by the rains which fell the day and night before, until the men sunk half way to the knee in mud at every step. Without help, and in the face of a rebel brigade advantageously posted, they drove the enemy from his position—the Second Arkansas. Infantry leaving their battle flag on the hill, where they fought in front of the Thirty-fourth. The regiment losing 3 killed and 26 wounded

losing 3 killed and 20 wounded.
Moved, on 26th, via Beech Grove, to Manchester, entering Tullahoma on the morning of July 1.
August 16, moved via Larkin's Valley, to Bellefonte, Alabama. The Thirty fourth was here detailed as Provost Guard. On the 30th, moved to Capertan's Ferry, on Tennessee River. Here the regiment was left to guard the pontoon bridge.

September 18, moved the boats to Battle Creek October 20, 1863, moved, under command of Brigadier General J. D. Morgan, to Anderson's Cross Roads, in

Sequatchie Valley.

Sequatchie Valley.

November 8, moved to Harrison's Landing, on Tennessee River. November 14, ordered to to report Brigadier General John Beatty, commanding Second Brigade, Second Division, Fourteenth Army Corps, Jeff C. Davis commanding Division. Arrived at Chattanooga 15th, and camped on Moccasin Point. November 25, ordered to join the Brigade on the battle field of Chattanooga. Arrived 11 o'clock P. M. Moved at 1 o'clock A. M. of 26th, and moved via Chicamaura Station.

amauga Station.

On the 28th, moved back to Chattanooga, where those unable to march were put in camp, the remain-der of the regiment moving on the expedition into East Tennessee, as far as Loudon, where the Thirty-fourth were detailed to run a grist mill, grinding corn and wheat for the Division. Returned to Chattanooga,

wheat for the Division. Returned to Chattanooga, arriving December 19, 1863.

December 22, the Thirty-fourth was mustered as a veteran organization, and January 8, 1864, started for

veteran organization, and January o, 1004, started for Springfield, Illinois, for veteran furlough.

Received veteran furlough, and rendezvoused at Dixon, Illinois. February 28, moved, via Chicago, Louisville and Nashville, arriving at Chattanooga March 7, 1864, and moved out to join the Second Brigade, Colonel John G. Mitchell, One Hundred and Thirteenth Ohio, commanding, in camp near Rossville,

Mustered out July 12, 1865, at Louisville, Kentucky. Arrived at Chicago July 16, 1865, for final payment

and discharge.

Quarter Master Abram Beeler, com. Aug. 15, 1861. Resigned March 21, 1863.

### Company A.

First Lieutenant Richard J. Heath, e. as sergt., Sept. 7, 1861. Re-enlisted as vet., Dec. 23, 1863. Promoted first sergeant, then second lieutenant, April 2, 1864. Promoted first lieutenant, Sept. 13, 1864. Mustered out July 12, 1865. Bradley Robt. e. Sept. 7, 1861, kld. at Shiloh, Apl. 7, 62. Miller Samuel T. e. Sept. 7, 1861, vet., m. o. July 12, 1865.

1865, as sergt.

# Company B.

Gardner Geo. W. e. Sept. 7, 1861, vet., m.o. July 12,'65.

#### Company 1.

Captain Lewis Heffelfinger, com. Aug. 15, 1861. Resigned April 18, 1862.

Captain Amos W. Hostetter, com. first lieutenant, Aug. 15, 1861. Promoted captain, April 18, 1862. Died of wounds July 26, 1864. Captain Jos. Teeter, e. as corporal, Sept. 7, 1861. Pro-moted first sergeant, then second lieutenant, June 20, 1863. Promoted ciptain, April 20, 1865.

Captain Jos. Teeter, e. as corporal, Sept. 7, 1861. Promoted first sergeant, then second lieutenant, June 29, 1863. Promoted ciptain, April 20, 1865. Mustered out July 12, 1865.

First Lieutenant Jackson Beaver, e. as first sergeant, Sept. 7, 1861. Promoted first lieutenant, April 18, 1862. Resigned Jan. 20, 1863.

First Lieutenant Mason C. Fuller, e. as sergeant, Sept. 7, 1861. Promoted first sergeant, then second lieutenant, May 4, 1862. Promoted first lieutenant, Jan. 20, '63. Honorably discharged, Feb. 25, '65. First Lieutenant Jas. A. Wells, com. May 5, 1865. Died of wounds, May 14, 1862. Promoted first lieutenant Jas. A. Wells, com. May 5, 1865. Died of wounds, May 14, 1861. as corporal, Sept. 7, 1861. Re-e listed as veteran, Dec. 23, 1863. Mustered out July 12, 1865, as sergeant.

Second Lieutenant Jas. Watson, com. Aug. 15, 1861. Resigned April 28, 1862.

Sergt. Jas. Wills, e. Sept. 9, 1861, vet.

Corpl. John C. Gelwick, e. Sept. 7, 1861, disd. as private. Corpl. John H. Scott, e. Sept. 7, 1861, trans. to Invalid Corps, Aug. 22, 1863.

Corpl. Isaac Scott, e. Sept. 7, '61, vet. m. o. July 12, '65, as serget.

Corpl. Isaac Scott, e. Sept. 7,'61, vet. m. o. July 12,'65,

as sergt.

Corpl. James Masters, e. Sept. 7, 1861. Musician Henry Lego, e. Sept. 7, '61, m. o. July 12,'65,

as corpl.
Solt Israel, e. Sept. 7,'61, vet. m.o. July 12,'65, as sergt.
Wagoner Philip Queckbranner, e. Sept. 7, 1861, right
thumb defective.

Backman Christian, e. Sept. 7, 1861, vet., m. o. July 12, 1865, as corpl.

Benefield Geo e. Sept. 7, 1861. Border David M. e. Sept. 7, 1861, vet., m. o. July 12, '65. Clark Thos. e. Sept. 7, '61, vet., died June 27, '64, wd. Crab C. e. Sept. 7, 1861, disd. Carr Mark, e. Sept. 7, 1861, vet., missing in action

June 27, 1864.

Farrell Peter, e. Sept. 7, 1861.

Fleming Geo. e. Sept. 7, 1861. French Wm. H. e. Sept. 7, 1861, vet., m.o. July 12,1865. Forsyth Wm. e. Sept. 7, 1861, died at Camp Wood, Ky. Grinfield M. e. Sept. 7, 1861.

Grinfield M. e. Sept. 7; 1861.
Gregison Levi, e. Sept. 7, 1861, died at Louisville.
Harold D. P. e. Sept. 7, 1861, m. o. Aug. 12, 1865.
Heglem Jacob, e. Sept. 7,1861, vet., m. o. July 12, 1865.
Heglem Jno. F. e. Sept. 7,1861, vet., m. o. July 12, 1865.
Heath W. H. e. Sept. 7, 1861, vet., m. o. July 12, 1865.
Heath W. H. e. Sept. 7, 1861, vet., trans. to 1st U.S.
V. V. Eng., July 30, 1864.
Hager Wm. e. Sept. 7, 1861, disd. Dec. 27, 1863,
as corpl. disab.
Houghtailing Henry, e. Sept. 4, 2861, m. o. Sept. 364.

Houghtailing Henry, e. Sept. 7,1861, m.o. Sept. 12, 64. Ikeman F. e. Sept. 7,1861, vet., m.o. July 12, 65, corpl. Johnson S. e. Sept. 7, 1861. Kinyon J. B. e, Sept. 7, 1861.

Kuhler Adam, e. Sept. 7,1861, vet., trans. to Vet. Res. Corps, Dec. 21, 1864.

Knox Robt.S. e. Sept. 7,1861, died at Nashville, Tenn.,

Feb. 11, 1864.

Feb. 11, 1804.
Lauver Adam, e. Sept. 7, 1861, vet., m.o. July 12, 1865.
Lagrant Wm. e. Sept. 7, 1861, vet., m. o. July 12, 1865.
Lump John, e. Sept. 7, 1861, m. o. Sept. 12, 1864.
Lower Levi, e. Sept. 7, 1861, m. o. Sept. 12, 1864.
Maynard Hiram H. e. Sept. 7, 1861, vet., disd. Sept. 29, 1864, as sergt. disab.
O'Donnell Edw. e. Sept. 7, 1861, deserted June 20, 164.

1864, as sergt. disab.
O'Donnell Edw. e. Sept. 7, 1861, deserted June 30, '64.
Ortunan John, e. Sept. 7, 1861, vet., trans. to U. S. V.
V. Eng., July 30, 1864.
Robbins Geo. e. Sept. 7, 1861.
Russell Jas. P. e. S-pt. 7, 1861.
Ransom Caleb. e. Sept. 7, 1861, died at Louisville.
R ce Wm. H. e. Sept. 7, 1861, died at Louisville.
Sauer Peter, e. Sept. 7, '61, vet., m.o. July 12, '65, corpl.
Smith Elias W. e. Sept. 7, 1861.

Sawer Jos. e. Sept 7, 1861. Stormer Sam'l, e. Sept. 7, 1861, disd. at Chicago. Stormer Sam', e. Sept. 7, 1801, 0180. at Chicago.
Traum Henry, e. Sept. 29, 1861, disd. Oct. 16, 1864.
Wood John W. e. Sept. 7, 1861, m. o. Sept. 12, 1864.
Wilson Henry S. e. Sept. 29, 1861, m. o. Oct. 15, 1864.
Wa lace Isaac, e. Sept. 29, '61, died at Camp Wood, Ky.
Willis Austin, e. Sept. 7, 1861, vet., m.o. July 12, 1865. Ward Alfred, e. Sept. 7, 1861, vet., m. o. July 12, 1865, Yonson Nels, e. Sept. 7, 1861 vet., m. o. July 12, 1865, Zimmer Peter, e. Sept. 29, 1861, vet., m. o. July 12, '65, Corning N. R. e. March 19, 1865, m. o. July 12, 1865, Dinebart Wm. H. e. Feb. 10, 1864, vet. recruit, died at

Atlania, Oct. 29, 1864. Forsyth Thos. e. Feb. 10, 1864, vet. recruit, kld. at

Forsyth Thos. e. Feb. 10, 1864, vet. recruit, kld. at Reseca, May 14, 1864.
Gallup Andrew.e. Jan. 27, 1864, m. o. July 12, 1865.
Meisner Wm. H. e. Feb. 10, 1864, vet. recruit, disd. June 16, 1865, wd.
Manning N. W.e. March 10, 1865, m. o. July 12, 1865.
Sullivan C. e. Dec. 30, 1863, m. o. July 12, 1865.
Scott Sam'l, c. March 9, 1865, m. o. July 12, 1865.
Wells Geo. W e. March 9, 1865, m. o. July 12, 1865.
Willis Leman, e. March 2, 1865, m. o. July 12, 1865.
Brooks Jas. e. Dec. 23, 1863, m. o. July 12, 1865, as first sergeant. sergeant.

sergeant.
Canady B. F. c. Dec. 23, '63, m.o. July 12, '65, as sergt.
Clark Thos. e. Dec. 23, 1803, died June 27, 1864, wd.
Gelwicks John C. e. Dec. 23, 1863, disd. March 19, 1864, as sergeant, wd.
Hills T. e. Dec. 23, 1863, m. o. July 12, 1865, as corpl.
Johnson A. A. e. Dec. 23, 1863, m. o. July 12, 1865.
Marion Geo. W. e. Dec. 23, 1863, m. o. July 12, 1865.
McKee Jos. N. e. Dec. 23, 1863, m. o. July 12, 1865.
Smith Geo. W. e. Dec. 23, 1863, kld. near Marietta,
Ga. Lune 27, 1864.

Ga., June 27, 1864.
Willis Jas. A. c. Dec. 23, 1863, m. o. July 12, 65, corpl.
Winchester H. C. c. Dec. 23, 1863, m. o. July 12, 1865.

# 45th Infantry.

The Washburne Lead Mine Regiment was organized The Washburne Lead Mine Regiment was organized at Chicago, Ill., Dec 25, 1861, by Col. John E. Smith, and mustered into the United States service as the Forty-fifth Infantry Illinois Volunteers. January 15, 1862, moved to Cairo, Ill.; February 1st, assigned to Brigade of Col. W. H. L. Wallace, Division of Brig. Gen. McClernand; February 4th, landed below Fort Henry, on the Tennessee, and on the 6th marched into the fort, it having been surrendered to the gun-boats. February 1th moved toward Fort Donelson and dur-February 11th, moved toward Fort Donelson, and during the succeeding days bore its part of the suffering and of the battle. The flag of the Forty-fifth was the first planted on the enemy's works. Loss--2 killed and 26 wounded. March 4th, moved to the Tennessee River, and 11th, arrived at Savannah. Was engaged in the expedition to Pin Hook. March 25th, moved to Pittsburg Landing, and engamed near Shilch Church

Pittsburg Landing, and encamped near Shiloh Church.
The Forty-fifth took a conspicuous and honorable part in the two days' battle of Shiloh, losing 26 killed and 199 wounded and missing—nearly one-half of the reg ment. April 12th, Col. John E. Smith, of the Forty-fifth, took command of the Brigade. During the siege of Corinth, the regiment was in the First Brigade, Third Division, Reserve Army of the Tennessee and bore its full share of the labors and dangers of the campaign. June 4th, the regiment was assigned to Third Brigade, and moved towards Purdy, fifteen miles. On the 5th, ma ched to Bethel: 7th to Montezuma, and on the 8th to Jackson, Tennessee, the enemy flying on its

regiment remained during the month. Mustered out July 12, 1865, at Louisville, Ky., and arrived at Chicago, July 15, 1865, for final payment and discharge.

Major Leander B. Fisk, com. captain Co. E. Sept. 14, 1861. Promoted major, May 22, 1863. Killed in

battle, June 25, 1863.

First Assistant Surgeon Francis Weaver, com. Nov. 18, 1861. Died.

Sergeant Major Louis G. Comparte, com. Oct. 5, 1861.

Mustered out Jan. 16, 1865.

Hospital Steward Wm. S. Stansbury, com. Sept. 18, 1861. Discharged Sept. 29, 1864. Term expired.

#### Company A.

Captain Abraham Polsgrove, com. Aug. 30, 1861. Re-

signed Jan. 21, 1863.

Captain Wm. T. Frohock, com. first lieutenant, Aug. Captain Win. T. Frohock, com. first lieutenant, Aug. 30, 1861. Promoted adjutant, Oct. 31, 1861. Promoted captain, Jan. 21, 1863. Promoted captain, Jan. 21, 1863. Promoted colonel Fourth Mississippi Colored Troops, Jan. 12, 1864. Captain las. P. Beattie, e. as corporal, Nov. 4, 1861. Re-enlisted as veteran, Jan. 5, 1864. Promoted first lieutenant, Oct. 15, 1864. Promoted captain, April 20, 1865. Mustered out July 12, 1865. First Lieutenant Geo. Moore, com. second lieutenant, Aug. 30, 1861. Promoted first lieutenant, Nov. 1, 1861. Died.

First Lieutenant Jos. Myers, e. as first sergeant, Aug-30, 1861. Promoted second lieutenant, Dec. 1, 1861. Promoted first lieutenant, April 9, 1862.

Resigned Oct. 15, 1864.

First Lieutenant Baley Cleranger, e. as corporal, Aug. 30, 1861. Re-enlisted as veteran, Dec. 24, 1863. Mustered out July 12, 1865, as Sergeant. Commis-Mustered out July 12, 1805, as Sergeauc. Some first lieutenant, but not mustered. Second Lieutenant Jacob Febs, e. as private, Aug. 30, Second Lieutenant Jacob Febs, and Juster and July Muster and July 1864. Muster and July 1864.

1861. Re-enlisted as veterau, Jan. 5, 1864. Mustered out July 12, 1865, as sergeant. Commissioned

sec and lieutenant, but not mustered.

Sergt. Louis LaBrush, e. Aug. 30, 1861, disd. Dec. 15, 1863, as private, to receive promotion in colored regiment. gt. Chas. E. Rose, e. Aug. 30, 1861, vet., m. o.

July 12, 1865

Sergt. John Mack, e. Aug. 30, 1861, m. o. Sept. 29, 1864, term ex.

Sergt. Hollis M. Hurd, e. Aug. 30, 1861, kld. at Shiloh,

April 6, 1865.

Corpl. Wm. T. Dougherty, e. Aug. 30, 1861, trans. to Invalid Corps, Sept. 15, 1863.

Corpl. Henry Kernnaghan, e. Aug. 30, 1861, m.o. Sept.

29, 1864, term ex. Corpl. John H. Botts, e. Aug. 30, 1861, missing in action

May 1, 1863.

Corpl. John Mahood, e. Aug. 30, 1861, disd. July 12, 1862, wounded.

Corpl. Robert Morehead, e. Aug. 30, 1861, m. o. Sept.

29, 1864, term ex. Musician Henry Winters, e. Aug. 30, 1861, trans. to V.

R. C., May 1, 1864. Wagoner Paul D. Otis, e. Oct. 3, 1861, died at Savan-

nah, Tenn. Bristol S. W. e. Aug. 39, 1861, died at Ft. Donelson. Bennett Porter, e. Aug. 30, 1801, vet., m. o. July 12, 1865, as Corpl. Benefield Wm. C. e. Aug. 30, 1861, kld. at Menden Sta.

tion, Tenn., Aug. 31, 1862. Corrigan Barnhard, e. Aug. 30, 1861, disd. April 27,

1862, wd. Eddy Wm. H. e. Aug. 30, 1861, kld. at Vicksburg, June 21, 1863.

June 21, 1803.
Frazer Alex. e. Aug. 30, 1861, vet.
Fulton Wm. e. Aug. 30, '61, vet., m. o. July 12, '65, Sergt.
Guy Louis, e. Aug. 30, 1861, died May 22, 1863.
Gill Phillip C. e. Aug. 30, 1861, m. o. Sept 29, 1863.
Galliger Hugh, e. Nov. 1, 1861, disd. July 13, '62, wd.
Hulbert Christian, e. Aug. 30, '61, vet., m.o. July 12, '65.
Hardin Wm. H. e. Oct. 15, 1861, vet., died at Rome,

Ga., June 15, 1864.

Jarvis Francis, e. Aug. 30, 1861, died at Savannah, Tenn., April 27, 1862.

Kenyon H. C. e. Aug. 30, 1861, vet., m. o. July 12, 1865, as Corpl.

Kenyon E. R. e. Aug. 30, 1861, vet., m. o. July 12, 1865.

Kimmins Henry, e. Aug. 30, 1861, m. o. Sept. 3, 1864, wounded. wounded.

Meyers Franklin, e. Aug. 30, 1861, missing in action

May 22, 1863. McGrinty Michael, e. Aug. 30,'61, dropped Aug. 18,'62. Noble Wm. e. Ang. 30, 1861, vet., m. o. July 12, 1865. O'Sullivan Timothy.e. Aug. 30, '61, vet.,m.o. July 12, 1865. Patten Robert, e. Aug. 30, 1861, dropped Aug. 18, 1862. Rowley Louis, e. Aug. 30, 1861, died at St. Louis, Oct. 30, 186 1.

Rowland M. e. Nov. 20, 1861, disd. Jan. 8, 1862.

Smith John M. e. Aug. 30, 1861, disd. June 26, '62, wd. Smith John A. e. Aug. 30, 1861, kld. Shiloh, Apl. 6, '62. Smith John C. e. Aug. 30, 1861, kld. Feb. 13, 1862. Smith Jas. B. e. Aug. 30, 1861, trans. to Invalid Corps,

Smith Jas. B. e. Aug. 30, 1801, trans. to Invalid Corps, Sept. 15, 1863. Shilling David, e. Aug. 30, 1861, disd. April 14, 1862. Scott E. E. e. Aug. 30, 1861, disd. Feb. 17, 1864, disab. Taylor H. A. e. Aug. 30, 1861, trans. to Invalid Corps,

Sept. 15, 1863. Wolfley Wm. e. Aug. 30, '61, kld. at Shiloh, Apl. 6, '62. Wootan Daniel, e. Aug. 30, 1861, vet., m. o. July 12, 1865, as corpl.

Wootan Daniel, e. Aug. 30, 1801, vet., m. o. July 12, 1865, as corpl.
Ballou S. A. e. Jan. 5, 1864, disd. June 9, 1865, disab.
Lillibridge R. L. e. Jan. 5, 1864, m. o. July 12, 1865.
Bean M. M. e. Dec. 16, 1861. disd. Nov. 2, '63, disab.
Brown Wm. H. disd Jan. 1, 1862.
Collier S. M. e. Aug. 29, 1862, died March 18, 1863.
(ook J. H. e. Sept. 20, 1864, m. o. June 3, 1864.
Fuller E. L. e. Dec. 1, 1863, m. o. July 12, 1865.
Gill John M. e. Aug. 26, 1862, m. o. June 22, 1865.
Gill John M. e. Aug. 26, 1862, died April 13, 1863.
Gill Jas. e. Oct. to, 1864, m. o. July 12, 1865.
Henderson Thos. J. e. Oct. to, 1864, m. o. July 12, '65.
Keeger Wm. e. Nov. 24, 1862, trans. to Inv. Corps, Aug. 14, 1863.
McKee John, e. Aug. 26, 1862, died at St. Louis, April 9, 1863.
Mellon Jas. e. Aug. 20, 1862, m. o. June 3, 1865.
Ray Wm. P. e. Nov. 17, 1863, trans. to Inv. Corps.
Roggenthine F. e. Oct. 8, 1864, absent, sick at m. o.
Smith H. J. e. Dec. 1, 1863, m. o. May 26, 1865.
Wilson Alfred, e. Oct. 3, 1863, trans. to V. R. C., May 1, 1864.

1, 1864.

#### Company E.

Captain John M. Adair, e as first sergeant Sept. 14, 1861. Promoted second lieutenant Dec. 1, 1861. Promoted first lieutenant Nov. 4, 1862. Promoted Promoted first lieutenant Nov. 4, 1862. Promoted captain May 22 1863. Mustered out Nov., 1864. Second Lieutenant Oliver Swartz, e. as corporal Sept.

Second Lieuteñant Oliver Swartz, e. as corporal Sept. 14,1861. Re-enlisted as veteran Jan. 5,1864. Commissioned second lieutenant, but not mustered. Mustered out July 12,1865.
Sergt. Jos. A. Wallace, e. Sept. 24, 1861, disd. Sept. 2, 1862, disab.
Corpl. Wm. Robee, e. Sept. 24, 1861.
Corpl. Jas. L. Carroll, e. Sept. 24, 1861, m. o. Sept. 29, 1864, term ex.
Wagoner D. M. Hewett, e. Nov. 12,'61, disd., term exeate Samuel P. e. Sept. 14, 1861.
Brown B. B. e. Sept. 24, 1861, disd. June 16, 1862.
Coats Benj. e. Sept. 18, 1861, died at St. Louis, April 28, 1862.

28, 1862. Carr John N. e. Sept. 18,1861, died at Ouincy, Ill., April

28, 1862, wd.
Carpenter H. B. e. Sept. 18, 1861, died Dec. 15, 1861.
Carpenter Jas. E. e. Sept. 24, 1861, m. o. Sept. 29,

1864, term ex. Edwards Albert, e. Sept. 18, 1861, m. o. Sept. 29, 1864,

term ex. Edwards Oscar, e. Nov. 6, 1861, m. o. Nov. 8, 1864, as sergeant, term ex.

Everhart John, e. Sept. 14, 1861, trans. to Inv. Corps,

Sept. 15, 1863. Frederick Conrad, e. Sept. 24, '6r, disd. Sept. 26, '62, wd. Gleaso · Solon F. e. Sept. 24, 1861, m. o. Sept. 29, 1864,

term ex. Goddard Levi W. e. Sept. 24, 1861, disd. April 5, 1862. Graham Daniel J. e. Sept. 24, 1861, died at Mound

City, April 4, 1862.

Hill Geo. e. Sept. 18, 1861, vet., m. o. July 12, 1865.

Mathison A. e. Sept. 14, 1861, vet., m. o. July 12, 1865

as sergeant.

Mullarky Hugh, e. Sept. 18, 1861, disd. Nov. 18, '67, disab.,
Powers John, e. Sept. 18, 1861, disd. July 25, '62, wd.,
Sisler Benj. e. Sept. 14, 1861, vet., m. o. July 12, 1865,
Simmons David, e. Sept. 18, 1861, died at Mt. Carroll,

Ill., April 23, 1862. Simmons John, e. Oct. 2, 1861, died March 27, 1862. Stansbury W. S. e. Sept. 18, 1861, appointed Hospital

Steward.

Smith Benj. e. Oct. 4. 1861, m.o. Nov. 8, 1864, term ex. Watson Daniel, e. Sept. 14, 1861, disd. or died at Quincy, Oct. 23, 1862.
Wills Henry B. e. Sept. 18, 1861, died at Quincy, July

9, 1862. Carter John E. e. Jan. 5, 1864, m. o. July 12, 1865. Carter M. F. e. Jan. 5, 1864, disd. July 1, 1864, disab.

Dales B. H. e. Dec. 30, 1863, m. o. July 12, 1865. Lindsay L. F. B. e. Jan. 17, 1862, disd. Oct. 27, 1863, to receive promotion in col'd regt.

# 65th Infantry.

### Company B.

Booth Alfred R. e. Oct. 6, 1862, trans. from 92d I.V.I., m. o. July 13, 1865.

Brown Henry J. e. Oct. 28, 1863, trans. from 92d I.V.I.,
m. o. July 13, 1865.

Brown Benj. B. e. Oct. 28, 1863, trans. from 92d I.V.I.,

m. o. July 13, 1865.
Black Jas. B. e. Dec. 30, 1863, trans. from 92d I. V. I.,
m. o. July 13, 1865.
Clark Louis A. e. Oct. 31, 1863, trans. from 92d I.V.I.,

m. o. July 13, 1865. Smith Sam'l B. e. Oct. 28, 1863. trans. from 92d I.V. I.,

m. o. July 13, 1865. Company C.

Barrett Arthur, e. Dec. 29, 1863, trans. from 92d I.V.I.,

m. o. July 13, 1865, was prisr.

Chase Francis M. e. Oct. 31, 1863, trans. from 92d I. V. I., m. o. July 13, 1865.

Chapins Geo. e. Oct. 31, 1863, trans. from 92d I. V. I., m. o. July 13, 1865, was prisr.

Davis John C.e.Oct. 30, 1863, trans. from 92d I. V. I., m. o. July 13, 1865, was prisr.

July 13, 1865.

Elliott Jas. e. Jan. 4, 1864, trans. from 92d I.V.I., m.o. July 13, 1865. Eymer E. D. e. Oct. 31, 1863, trans. from 92d I.V.I., m. o. July 13, 1865. French Jas. e. March 23, 1865, trans. from 92d I.V. I.,

m. o. July 13, 1865. French Wm. e. March 23, 1865, trans. from 92d I.V.I.,

m. o. luly 13, 1865. Fuller John A. e. Oct. 31, 1863. trans. from 92d I.V.l.,

m. o. July 13, 1865. Hollingshead N. e. March 23, 1863, trans. from 92d I.V.

Hollingshead N. e. March 23, 1863, trans. from 92d I.V. I., m. o. July 13, 1865.

Hurlbut Jas. W. e. Dec. 29, 1863, trans. from 92d I.V. I., m. o. July 13, 1865.

Lester J. L. e. Oct. 21, 1863, trans. from 92d I. V. I., m. o. July 13, 1865.

Mularkey Jas. e. Dec. 1, 1863, trans. from 92d I.V. I., m. o. July 13, 1865.

Mowery H. T. e. Dec. 31, 1863, trans. from 92d I.V. I., m. o. July 13, 1865.

Malen Robt. J. e. Jan. 5, 1864, trans. from 92d I.V. I., m. o. July 13, 1865.

Marsh Jasper N. e. Oct. 21, 1863, trans. from 92d I.V. I., m. o. July 13, 1865.

Nettleton Sam'l, e. March 23, 1865, trans. from 92d I.V. I., m. o. July 13, 1865.

# Company D.

Company D.

Davis John, e. Dec. 30, 1863, trans. from 92d I. V. I.,
m. o. July 13, 1865.

Hitchcock Thos. A. e. Oct. 30, 1863, trans. from 92d I.
V. I., m. o. July 13, 1865.

King Daniel, e. Dec. 30, 1863, trans. from 92d I. V. I.,
m. o. July 13, 1865.

Mills Dan'l A. e. March 23, 1865, trans. from 92d I. V.
I., m. o. July 13, 1865.

Nelson A. B. e. Oct. 31, 1863, trans. from 92d I. V. I.,
m. o. July 13, 1865.

Ray Geo. W. e. Jan. 5, 1864, trans. from. 92d I. V. I.,
m. o. July 13, 1865.

Sleer John A. e. Dec. 30, 1863, trans. from 92d I. V. I.,
m. o. July 13, 1865.

m. o. July 13, 1865. Smith Thos. J. e. Dec. 30, 1863, trans. from 92d I.V.I.,

m. o. July 13, 1865.

#### Company E.

Fidler Geo. E. e. Feb. 18, 1864, trans. from 92d I.V. I., m. o. July 13, 1865. Gillidott Miles S. e. Oct. 6,1862, trans.from 92d I.V.I.,

m. o. July 13, 1865. Wilder R. L. e. Oct. 31, 1863, trans. from 92d I. V. 1.,

m. o. July 13, 1865. Walker Win. L. e. Oct. 28, 1863, trans. from 92d I.V.I.,

m. o. July 13, 1865. Will ams Henry C e. Oct. 28, 1863, trans. from 92d I.V. I., m. o. July 13, 1865.

#### Company G.

Apple Balsar, e. Oct. 3, 1862, trans. from 92d I. V. I., m. o. July 13, 1865.

Free Francis A. e. Oct. 31,1863, trans. from 92d I.V. I.,

m. o. July 13, 1865. Galusha D. E. e. Jan. 5, 1864, trans. from 92d I. V. I., m. o. July 13, 1865. McCord Eathan, e. Feb. 17, 1865, trans. from 92d I.V.I.,

m. o. July 13, 1865. Merchant Van Buren, e. March 27,1865, trans. from 92d

1. V. I., m. o. July 13, 1865. Rhodes Alex. e. Dec. 1, 1863, trans. from 92d I. V. I.,

m. o. July 13, 1865. Shilling Wm. W. e. Dec. 31, 1863, trans. from 92d I. V. I., m. o. July 13, 1865.

# 71st Infantry (three mos.) Company B.

Second Lieutenent Emanuel Stover, com. July 22,1862. Mustered out.

Second Lieutenent Emanuel Stover, com. J. Mustered out.
Sergi. Matthew F. White, e. July 9, 1862.
Corpl. Jas. K. Howell, e. July 9, 1862.
Corpl. Sas. W. Humphrey, e. July 9, 1862.
Corpl. Geo. W. Zook, e. July 11, 1862.
Boyd Geo. e. July 9, 1862.
Bundy Chris. e. July 9, 1862.
Badger Wm. e. July 9, 1862.
Bean Alanson, e. July 11, 1862.
Chasm Thos. e. Iuly 9, 1862.
Chasm Thos. e. Iuly 9, 1862.
Crant Hiram, e. July 9, 1862.
Grant Hiram, e. July 9, 1862.
Granger Chas. e. July 9, 1862.
Lovelady H. W. e. July 9, 1862.
Lovelady H. W. e. July 9, 1862.
Meredith Wm. e. July 11, 1862.
Noel Jacob J. e. July 11, 1862.
Owings G. C. e. July 10, 1862.
Renshaw Alfred, e. July 9, 1862.
Renshaw Elisha, e. July 9, 1862.
Renshaw Hisha, e. July 9, 1862.
Skartz Sam'l W. e. July 9, 1862.

Swartz Sam'l W. e. July 9, 1862. Slew John A. e. July 14, 1862. Umphrey S. B. e. July 9, 1862. Wilson Taylor, e. July 9, 1862.

# 92d Infantry.

The Ninety-second Regiment Infantry Illinois Vol-unteers was organized at Rockford, Illinois, and mus-tered into United States' service September 4, 1862. It was composed of five companies from Ogle County, three from Stephenson County, and two from Carroll


County.
The Regiment left Rockford, October 11, 1862, with orders to report to General Wright, at Cincinnati, where it was assigned to General Baird's Division, Army of Kentucky. It marched immediately into the interior of the state, and, during the latter part of October, was stationed at Mt. Sterling, to guard that place against rebel raids, and, afterwards, at Danville, Kentucky. On 26th January, 1863, the Regiment, with General Baird's Division, was ordered to the Army of the Cum-Baird's Division, was ordered to the Army of the Cumberland. Arriving at Nashville, the command moved to Franklin, Tennessee, and was engaged in the pursuit of the rebel General Van Dorn. Advanced to Murfreesboro, and occupied Shelbyville, June 27. On July 5, Regiment was engaged in rebuilding wagon bridge over Duck River. Ju y 6, was ordered by General Rosencrans to be mounted, and, armed with the Spencer rifle, and attached to Colonel Wilder's Brigade of General Thomas' Corps where it remained while General Rosencrans had command. The Regiment crossed the mountains at Dechard, Tennessee, and took part in the movements opposite and above Chattanooga, when it re-crossed the mountains, and joined General Thomas, at Trenton, Alabama. at Trenton, Alabama.

On the morning of 9th September, it was in the advance to Chattanooga, and participated in driving the rebels from Point Lookout, and entered the rebel stronghold, unfolding the Union banner in the Crutchfield House, and kept in pursuit of the rebels. At Ringgold, Georgia, was attacked by a Brigade of Cavalry, under commard of General Forrest, and drove them from the town, killing and wounding a large number.

During the Chicamauga Battle, the Regiment took part in General Reynolds' Division, of General Thomas' Corps.



S. Dunnel THOMPSON



In April, 1864, it was again at Ringgold, Georgia,

doing picket duty.

April 23, Captain Scovil, with twenty-one men, were captured at Nickaj ck Gap, nine miles from Ringgold, and one man killed. Of the men thus taken prisoner., twelve were shot down, and six died of wounds, after being taken prisoners. The remainder were taken to Andersonville; and very few ever left that place, h v-

ing died from the cruel treatment received there.
From Ringgold, May 7, 1864, the Regiment entered upon the Atlanta Campaign, and was assigned to General Kilpatrick's command, and participated in the bat-tles of Resaca, raid around Atlanta, Bethesada, Fleet River Bridge, and Jonesboro. The Regiment lost, at Jonesboro, one fith of the men engaged. From Mount Gilead Church, west of Atlanta, October 1, the Regiment moved, and took active part in the operations against Hood's Army. At Powder Springs, it had a severe engagement, lo-ing a large number of men, kiled and wounded. The Regiment then returned to Mariette and participated in the various engagements and control of the return of the participated in the various engagements. etta, and participated in the various engagements and skirmishes in Sherman's march to the sea. At Swift Creek, N. C., Captain Hawk, Company C, was severely wounded, losing a leg.

The Regiment, during its term of service, was in some forty battles and skirmishes. It was mustered out at Concord, North Carolina, and paid and discharged from the service at Chicago, Illinois, July 10, 1865.

Major Jno. H. Bohn, com. Sept. 4, 1862. Resigned

April 21, 1864. Second Assistant Surgeon Nathan Stephenson, com. Oct. 11, 1862. Mustered out June 21, 1865. Quarter-Master Sergeant Wm. M. Gerhart, Mustered

out June 21, 1865.
Chaplain O. D. White, com. Sept. 4, '62, resigned at Dauville, Ky.
Commissary Sergeant Geo. W. Fouke, e. Sept. 4, 1862.
Mustered out June 21, 1865.
Principal Musician Collan Bawden, e. Sept. 4, 1862.

Mustered out June 21, 1865.

#### Company C.

Captain Wm. Stouffer, com. Sept. 4, 1862. Died Jan. 21, 1863.

Captam Robert M. A. Hawk, com. first lieutenant, Sept. 4, 1862. Promoted captain, Jan. 21, 1863. Mustered out June 21, 1865. First Lieutenant Norman Lewis, com. second lieutenant, Sept. 4, 1862. Promoted first lieutenant, Jan. 21, 1863. Fransferred to Co. G, 65th Regiment.

Second Lieutenant Geo. P. Sutton, e. as sergeant. Aug. 7, 1862. Promoted second lieutenant, Jan. 21, 1863. Mustered out June 21, 1865. First Sergt. Jacob Kettle, e. Aug. 7, 1862, disd. April

13,

13, 1863.
Sergt. Chas. H. Jones, e. Aug. 7, 1862, m. o. June 21, 1865, as first sergt.
Sergt. John Hitchcock, e. Aug. 6, 1862, m. o. June 21, '65.
Sergt. Geo. R. Stoddard, e. Aug. 9, '62, disd. Feb. 4, '63.
Corpl. C. B. White, e. Aug. 9, 1862, disd. Jan. 12, 1863.
Corpl. Nicholas Fagan, e. Aug. 5, 1862, disd. May 8, '63.
Gorpl Thos. F. Elhott, e. Aug. 9, 1862, m. o. June 21, 1865, as seret. 1865, as sergt. Corpl. John L. Strock, e. Aug. 6, 1862, m. o. June 21,

1865, as sergt. Corpl. Thomas M. Hawk, e. Aug. 6, 1862, m. o. June

21, 1865, as sergt. Corpl. Geo. Gray, e. Aug, 9, 1862, m. o. June 21, 1865,

as private. Corpl. Oscar E. Ritter, e. Aug. 7, 1862, m. o. June 21,

1865, as private.
Corpl. F. W. Carpenter, e. Aug. 7, '62. disd. June 18,'63.
Musician W. F. Balcom, e. Aug. 7, 1862, m. o. June 21, 1865, as private

Musician Geo. W. Clark. e. Aug. 16, 1862, m. o. June

21, 1865. Wagoner Wm. B. Rea, e. Aug. 9, 62, disd. Mch. 11, 63. Atkinson Evan, e. July 30, 1862, disd. May 5, '63, disab. Adair Thos. L. e. Aug. 7, 1862, m. o. June 21, 1865. Allen Truman, e. Aug. 7, 1862, m. o. June 21, 1865. Allen Truman, e. Aug. 7, 1862. m. o. June 21, 1865. Bohn Jos. H. S. e. July 24, 1862. m. o. June 21, 1865. Bevins N. R. e. 'ug. 7, 1862. died March 3, 1865. Brown James H. e. Aug. 7, 1862, m. o. June 21, 1865. Brown J. C. e. Aug. 9, 1862, m. o. June 21, 1865. Bowers Jos. e. Aug. 9, 1862, m. o. June 21, 1865. Church C. W. e. July 28, 1867, disd. June 9, 1863. Carey Wm. R. e. July 30, 1862, m. o. June 21, '65, corpl. Cooke D. G. e. Aug. 6, 1862, disd. Sept. 1, 1863, for promotion in colored regiment. Clevidence Jno. T. e. Aug. 6, 1862, m. o. June 21, 1865, wounded

wounded.
Christian A. J. c. Aug. 6, 1862, disd. Feb. 2, 1863.
Collins Geo. W. e. Aug. 6, 1862, m. o. June 21, 1865.
Densmore N. e. July 30, 1862, disd. Oct. 24, 1863.
Davis C. e. July 6, 1862, m. o. June 21, 1865.
Dyson Jas. H. e. Aug. 9, 1862, m. o. June 21, 1865.
Dunshee Geo. W. e. Aug. 18, 1862, died at Danville,

Ky., Jan. 25, 1863. Embrick Daniel, e Aug 8, 1862, disd. March 6, 1863. Edmunds Wm. e. July 26, 1862, trans. to naval service

Edmunds Wm. e. July 20, 1802, trans. to havar service June 30, 1864.
Engler Thomas, e. July 29, 1862, m. o. June 21, 1865.
Ethyre Daniel, e. Aug. 8, 1 62, m. o. June, 21, 1865.
El 1thorp Chas. M. e. Aug. 9, 1862, m. o. June 21, 1865.
Fife Newton. e. Aug. 4, 1862, died July 25, 1863.
French Kalph, e. Aug. 5, 1862, m. o. June 21, 1865.
Fuller Geo. W. e. Aug. 6, 1862, trans. to Invalid Corps

Fuller Geo. W. e. Ang. 0, 1802, trans. to Invalid Corps Ang. 6, 1864. Ferris R. W. e. Aug. 9, 1862, m. o. June 21, 1865. Frank Geo. M. e. Aug. 9, 1862, m. o. June 21, 1865, corpl. Green J. H. e. Aug. 1, 1862, ni. o. June 21, 1865, corpl. Goddard John, e. Aug. 1, 1862, disd. Feb. 2, 1863, Goddard Levi W. e. Aug. 1, 1862, m. o. June 21, 1865,

Getty Robert. e. Aug. 6, 1862, m. o. June 21, 1865. Getty Robert. e. Aug. 7, 1862, prmtd. Q. M. sergt. Halleck Jas. T. e. July 30, 1862, kld. Sept. 19, 1863. Hitchcock N. e. Aug. 6, 1862, disd. Feb. 4, 1863. Hum ert F. e. Aug. 6, 1862, m. o. June 21, 1865, corpl. Henry Rudolph, e. Aug. 7, 1872, m. o. June 21, 1865 Helsinger Jacob, e. Aug. 15, 1862, m. o. June 21, 1865. Johnson Wm. e. Aug. 7, 1862, m. o. June 21, '65, corpl. Johnson Wm. e. Aug. 7, 1802, m. o. June 21, 765, corpl. Kirby Geo. M. e. Aug. 1, 1862, m. o. June 21, 1865. Kenyon S. D. e. Aug. 1, 1862 died at Danville, Ky. Kearney Francis, e. Aug. 2, 1862, m. o. June 21, 1865. King Amos, e. Aug. 9, 1862, m. o. June 21, 1865. Lawrence Leo, e. July 26,1802, died at Danville, Ky. Lasher Wm. J. e. Aug., 1, 1862, m. o. June 21, 1865. Lawrence L. e. Aug. 7, 762, m. o. July 25, 765, prisr.war. Miller W. A. e. July 30, 1862, tr.ns. to Inv. Corps, Jan. 22, 1865. 23, 1864.

23, 1864. Marcue Jos. e. Aug. 1, 1862, disd. June 1, 1863. Marsh E. E. e. Aug. 2, 1862, m. o. June 21, 1865. McClure Allen, e. Aug. 7, 1862, m. o. June 21, 1865, Myers Maroni, e. Aug. 7, 1862, died April 24, 1863. McCulloch Chas. e. Aug. 7, '62, m. o. June 21, '65, corpl. Magee Thos. e. Aug. 8, 1862, m. o. June 21, 1865. Milligan Wm. e. Aug. 9, 1862, m. o. June 21, 1865. Nichols N. e. Aug. 7, 1862, m. o. June 21, 1865. Nagle John, e. Aug. 7, 1862, m. o. June 21, 1865. Olney D. E. e. Aug. 1, 1862, disd. Feb. 2, 1863. Oakley Thos. D. e. Aug. 9, 1862, m. o. June 24, 1865, was prisr.

was prist.

Was prist.

Perry Henry C. e. Aug. 7, 1862, disd. June 3, 1863.

Reinhart J. F. e. July 26, 1862, m.o. June 21, 1865.

Skidm re T. e. July 24, 1862, m. o. June 21, 1865.

Stacey Jas. F. e. July 28, 1862, disd. April 4, 1863.

Summey Dan'l C. e. Aug. 30, 1862, trans. Sept. 11, '63

Strong Jas. C. e. Aug. 1, 1862, first sergt., disd. Apr

27, 1864, to accept commission in colored regt. Shay John J. e. Aug. 6, 1862, det iched at m. o. Souders Wm. e. Aug. 6, 1862, disd. May 16, 1865.

Souders Wm. e. Aug. 6, 1862, disd. May 16, 1865. Stacey John H. e. Aug. 9, 1862, disd. Jan. 19, 1863, Tuckery Cyrus, e. Aug. 9, 62, missing in action, Sept. 64. Vaughn David, e. Aug. 6, 1862, died at Nashville, Tenn., March 5, 1863. Wolfey John K. e. Aug. 4, 1862, absent at m.o. of regt. Wells A. e. Aug. 5, 1862, died. Sept. 8, 1863. Watson O. e. Aug. 6, 1862, m.o. June 21, 1865, as corpl. Whitney Luther, e. Aug. 7, 52, m.o. June 21, 55, corpl. Yates Edw. e. Aug. 7, 1862, sick at m. o. Bennett C. C. e. Sept. 16, 1862, m. o. June 21, 1865. Fmory Edw. F. e. Sept. 20, 1862, m. o. June 21, 1865. Emory Edw F. e. Sept. 20, 1862, m. o. June 21, 1865. Glamon Chas. e. Sept. 26, 64, detached at m.o. of regt. Gunn Luther, e. Sept. 20, 1864, m.o. June 21, 1865.

Goodell Cyrus, e. Sept. 20, 1864, m. o. June 21, 1865. Godbois John B. disd. March 3, 1863. Gotshell W. S. e. Oct. 31, 1863, died June 18, 1864. Jackson Alex. e. Oct. 31, 1863, kld. April 12, 1865. Marcoux Peter, e. Aug. 30, 1864, m. o. June 21, 1865.

Company I.

Captain E. T. E. Becker, com. Sept. 4,1862. Mustered out June 21, 1865. First Lieutenant David B. Colhour, com. Sept. 4,1862.

Died March 17, 1863. First Lieutenant Alex. M. York.com. second lieutenant

Sept. 4, 1862. Promoted first lieutenant March 17, 1863. Resigned April 4, 1864.

First Lieutenant Joshua S. McRea, e. as sergeant Aug. 15, 1862. Promoted sergeant major. Promoted second lieutenant March 17, 1863. Promoted first lieutenant April 18, 1864. Mustered out June

1st Sergt. O. B. Edson, e. Sept. 15.'62, desrtd. Oct. 2,'62. Sergt. Edw. English, e. Aug. 12, '62, m.o. une 21,'65. Sergt. Wm. H. Hollinger, e. Aug. 15, 1862, disd. Aug

17, 1863, for premotion. Sergt. Dan't H Stouffer, e. Aug 13, 1862, m. o. June

21, 1865. Corpl. N S Corpl. N Stephenson, e. Aug. 13, 1862. disd. Oct. 8, 1862, for promotion as second asst. surgeon. Corpl. Wm. H. Price, e. Aug. 6, 1862, m. o. June 21,

1865, as sergt. Corpl. John M. Noyes, e. Aug. 1, 1862, m. o. June 21,

1865, as serg. Corpl. Jas. A. Bigger, e. Aug. 11,'62, kld. Sept. 19,'63. Corpl. Henry Bashaw, e. Aug. 15, 1862, m. o. June 21,

r865, as sergt.
Corpl. Robt. Gunn, e. Aug. 12, 62, m. o. June 21, 1865.
Corpl. Jas. A. Colhour, e. Aug. 9, 61, m. o. June 21, 65.
Corpl. John K. Burgess, e. Aug. 15, 62, disd. Mch 11, 63,
Musician Jas. C. Wheat, e. Aug. 15, 1862, disd. Oct. 24, 1863.

Musician Frederick Deihl, e. Aug. 14, 1863, m. o. June 21, 1865.

Wagoner John H. Miller, e. Aug. 15, 1862, m.o. June

Wagoner John H. Miller, e. Aug. 15, 1862, m.o. June 21, 1865.
Aldrich Warren, e. Aug. 15, 1862, died Mt. Sterling, Ky. Feb. 18, 1863.
Ashley John W. e. Aug. 15, 1862, m.o. June 21, 1865.
Arnold Simon, e. Aug. 15, 1862, m.o. June 21, 1865.
Bennett Edgar, e. Aug. 13, 1862, died Feb. 19, 1863.
Bauden Collin, e. Aug. 14, 1862, prmtd, prin. musn.
Beattie Wm. e. Aug. 15, 1862, m.o. June 21, 1865. 'Barbar Ias. e. Aug. 15, 1862, sick at m.o.
Carroll Wm. e. Aug. 15, 1862, m.o. June 21, 1865.
Carter Wm. H. e. Aug. 15, 1862, m.o. June 21, 1865.
Curry Abner, e. Aug. 15, 1862, m.o. June 21, 1865.
Eshleman B. F. e. Aug. 15, 1862, died Kentucky, Jan. 10, 1863.

19, 1863. Eshleman Abraham, e. Aug. 15, 1862, m.o. June 21, 65 Forbe. James, e. Aug. 12, 1862, m.o. Aug. 25, 1865, prisr. war.

Finlayson Geo. e. Aug. 9, 1862, m.o. June 21, 1865. Fraser D. R. e. Aug. 9, 1862, m.o. July 15, 1865, prisr.

War.
Focht Anthony, e. Aug. 13, 1862, m.o. June 21, 1865.
Gaylord A. e. Aug. 15, 1862, disd. Feb. 3, 1863.
Goodell W. H. H. e. Aug. 15, 1862, m.o. June 21, 65.
George J. H. e. Aug. 14, 1862, m.o. June 21, 1865.
Gotshall Geo. A. e. Aug. 15, 1862, m.o. June 21, 1865.
Green Thomas, e. Aug. 18, 1862, m.o. June 21, 1865.
Gray L. man C. e. Aug. 12, 1862, m.o. June 21, 1865.
Hollowell Jas. e. Aug. 12, 1862, m.o. June 21, 1865.
Hollman I. F. e. Aug. 12, 1862, m.o. June 21, 1865.
Higgins Michael, e. Aug. 11, 1862, m.o. June 21, 1865.
Hayward H. F. e. Aug. 13, 1862, m.o. June 21, 1865.
Honsell Chas. R. e. Aug. 12, 1862, disd. June 28, 1863.
Hobart M. H. e. Aug. 15, 1862, disd. June 28, 1863.
Hooves Jno. (Jr.) e. Aug. 15, 1862, disd. June 21, 1865, as wagoner. as wagoner.

Hooves Jno. (Jr.) e. Aug. 15, 1862, m.o. June 21, 1895, as wagoner.

Johnson Samuel H. e. Aug. 5, 1862, died Feb. 15, 63, Keech John H. e. Aug. 15, 1862, died. Mar. 11, 1863. Kingery A. J. e. Aug. 15, 1862, m.o. June 21, 1865. Larkins, Korn, e. Aug. 13, 1862, m.o. June 21, 1865. Larkins, Korn, e. Aug. 13, 1862, m.o. June 21, 1865. Lower M. L. e. Aug. 9, 1862, im. o. June 21, 1865. Markley Jos. e. Aug. 15, 1662, im. o. June 21, 1865. Markley Jos. e. Aug. 15, 1662, im. o. June 21, 1865. McCracken Thomas, e. Aug. 15, 1862, im. o. June 21, 1865. McCracken Thomas, e. Aug. 15, 1862, im. o. June 21, 1865. McClarkins Mr. e. Aug. 13, 1862, im. o. June 21, 1865. McClarkins Mr. e. Aug. 13, 1862, im. o. June 21, 1865. McWorthy Henry A. e. Aug. 12, 1862, m. o. June 21, 1865. McWorthy Wm. P. e. Aug. 22, 1862, died Sept. 25, 1864, Andersonville prison.

Morris Isaac e. Aug. 13, 1862, m. o. June 21, 1865. O'Neal Dudley, e. Aug. 15, 1862, m. o. June 21, 1865. O'Neal Dudley, e. Aug. 15, 1862, died Ky. Jan. 17, 1863. Pitman Robt. e. Aug. 9, 1862, died Ky. Jan. 17, 1863. Pitman Robt. e. Aug. 15, 1862, died Ky. Jan. 17, 1863. Pitman Robt. e. Aug. 15, 1862, died Ky. Jan. 6, 1803. Rinedollar N. e. Aug. 15, 1862, died Ly. Jan. 6, 1803. Rinedollar N. e. Aug. 15, 1862, died Ly. Jan. 6, 1803. Rinedollar N. e. Aug. 15, 1862, died Ly. Jan. 6, 1803. Parabelé Wm. H. e. Aug. 12, 1864. Mcd. April 22, 1864.

steward

Reynolds Wm. H. e. Aug. 15, 1862, kld April 23, 1864. Reynolds Chas. W. e. Aug. 11, 1862, m.o. June 21, 65. Rhodes Jas. W. e. Aug. 14, 1862, kld. Apl. 23, 1864. Richardson Sam'l e. Aug. 14, 1862, m.o. June 21, 1865, as corpl

Snyder Jas. H. e. Aug. 15, 1862, disd. April 24, 1865. Schick Jones, e. Aug. 14, 1862, m.o. June 21, 1865. Schreiner John, e. Aug. 11, 1862, disd. May 26, 1864. Steinman Barnhart, e. Aug. 11, 1862, died Jan. 21, 64. Smith John F. e. Aug. 1, 1862, died Feb. 26, 1863. Smith John P. e. Aug. 9, 1862, m.o. June 21, 1865. Salsbury Saml. e. Aug. 15, 1862, corpl. sick at m.o. Statemiller Jacob (Jr.) e. Aug. 15, 162, m.o. June 21, 1865. Swaggart E. M. e. Aug. 13, 1862, m.o. June 21, 1865. Shore T. M. e. Aug. 13, 1862, m.o. June 21, 1865. Sheimer Wm. C. e. Aug. 15, 1862, died at Ky. Feb. 9, 1863. Sheimer Henry, e. Aug. 15, 1862, died Dec. 10, 1862. Vandagrift Wm. Q. e. Aug. 15, 1862, m.o. June 21, 1865. Wills J. Pratt, e. Aug. 13, 1862, m.o. June 21, 1865, as corpl.

corpl.

Willis S. C. e. Aug. 13, '62, m.o. June 21, '65, as corpl. Wilner John C. e. Aug. 11, 1862, m.o. June 21, 1865, Walker Solomon, e. Aug. 13, 1862, m.o. June 21, 1865, Weber John, e. Aug. 14, 1862, m.o. June 21, 1865, Weber Henry, e. Aug. 14, 1862, m.o. June 21, 1865, Weaver L. J. e. Aug. 15, 1862, m.o. June 21, 1865, Walker James, e. Aug. 22, 1862, disd. Feb. 3, 1863, Yeager H. H. e. Aug. 15, 1862, m.o. June 21, 1865, Downs Geo. W. e. Sept. 15, '62, kld. at Ga. Dec. 4, '64, Fox Geo. e. Dec. 16, '63, m.o. June 24, '65, prisr. war. Lang Peter, e. Oct. 7, 1864, kld. at S. C. Feb. 11, 1865, Short Wm. e. Sept. 20, 1864, m.o. June 21, 1865.

# 142d Infantry (100 days.).

The One Hundred and Forty-second Infantry Illinois Volunteers was organized at Freeport, Ill., by Colonel Rollin V. Aukney as a battalion of eight companies, and ordered to Camp Butler, Ill., where two companies were added and the regiment mustered, June 18, 1864, for 100 days.

On June 21st, the regiment moved for Memphis via

Cairo and the Mississippi river, and arrived on the 24th. On 26th, moved to White's Station, 11 miles from Memphis, on the Memphis and Charleston railroad, whereit was assigned to guarding railroad. Mustered out of the U. S. service, Oct. 27, 1864, at

Chicago.

Quarter-Master Wm. D. McAfee, com. May 21, 1864. Mustered out Oct. 27, 1864.

#### Company G.

Captain Hyatt Sinclair, com. June 18, 1864. Mustered

Captain Hyatt Sinclair, com. June 18, 1864. Mustered out Oct. 27, 1864.
First Lieutenant M. J. Boyle, com. June 18, 1864.
Mustered out Oct. 27, 1864.
Second Lieutenant Caleb S. Ransom, com. June 18, 1864. Mustered out Oct. 27, 1864.
Sergt. Chas. P. Sutton, e. May 15, '64, m.o. Oct. 26, '64.
Sergt. John Heffelfinger, e. May 15, '64, m.o. Oct. 26, '64.

Corpl. Chas. Hollingsworth, e. May 15, 1804, m.o. Oet. 26, 1864.
Corpl. L. R. Pritchard, e. May 15, '64, m.o. Oct. 26, '64.
Corpl. Rodney S. Wells, e. May 15, '64, m.o. Oct. 26, '64.
Corpl. Benj. C. Bohn, e. May 15, '64, m. o. Oct. 26, '64.
Corpl. Wm. R. Wood, e. May 15, '64, m. o. Oct. 26, '64.
Corpl. Wm. R. Wood, e. May 15, '64, m. o. Oct. 26, '64.
Corpl. Valentine Nelson, e. May 15, '64, m. o. Oct. 26, '64.
Earns Wm. e. May 15, 1864, m. o. Oct. 26, 1864.
Badger Win. e. May 15, 1864, m. o. Oct. 26, 1864.
Badger Win. e. May 15, 1864, m. o. Oct. 26, 1864, Bowman Geo. e. May 15, 1864, m. o. Oct. 26, 1864, for Bowman Geo. e. May 15, 1864, m. o. Oct. 26, 1864, for

re-enlistment.

re-enlistment.

Bowman Geo. c. May 15, 1864, m. o. Oct. 26, 1864.
Cook Nelson, e. May 15, 1864, m. o. Oct. 26 1864.
Cliffird Chester, e. May 15, 1864, m. o. Oct. 26, 1864.
Cliffird Chester, e. May 15, 1864, m. o. Oct. 26, 1864.
Fox Dennis, e. May 15, 1864, m. o. Oct. 26, 1864.
Jenkins Chas. e. May 15, 1864, m. o. Oct. 26, 1864.
Kenter Chas. J. e. May 15, 1864, m. o. Oct. 26, 1864.
Kennedy W. H. e. May 15, 1864, m. o. Oct. 26, 1864.
Lines Frank, e. May 15, 1864, m. o. Oct. 26, 1864.
Lines Frank, e. May 15, 1864, m. o. Oct. 26, 1864.
Livingston W. e. May 15, 1864, m. o. Oct. 26, 1864.
McNicholas Jno. e. May 15, 1864, m. o. Oct. 26, 1864.
McNicholas Jno. e. May 15, 1864, m. o. Oct. 26, 1864.
O'Marrow Stephen, e. May 15, 1864, m. o. Oct. 26, 1864.
Pratt U. A. e. May 15, 1864, m. o. Oct. 26, 1864.
Ransom Thos. e. May 15, 1864, m. o. Oct. 26, 1864.
Ransom Thos. e. May 15, 1864, m. o. Oct. 26, 1864.
Rose Warren C. e. May 15, 1864, m. o. Oct. 26, 1864.
Spaulding S. W. e. May 15, 1864, m. o. Oct. 26, 1864.
Spaulding S. W. e. May 15, 1864, m. o. Oct. 26, 1864.
Spaulding S. W. e. May 15, 1864, m. o. Oct. 26, 1864.

Sheets David, c. May 15, 1864, m. o. Oct. 26, 1864. Simpson Wm. c. May 15, 1864, m. o. Oct. 26, 1864. Stall Geo. M. c. May 15, 1864, m. o. Oct. 26, 1864. Tribeau Edw. c. May 15, 1864, m. o. Oct. 26, 864. Winters Isaac, c. May 15, 1864, m. o. Oct. 26, 1864. White Clark, c. June 1, 1864, m. o. Oct. 26, 1864.

# 146th Infantry (1 year.)

Was organized at Camp Butler, Ill., Sept. 18, 1864, for one year and Henry H. Dean appointed colonel. Companies C and B were ordered to Brighton, Ill.;

companies C and B were ordered to English. His, companies D and H to Quincy, Ill., and Co. F to Jacksonville, Ill., and were assigned to duty guarding drafted men and substitutes. The remaining companies were assigned to similar duty at Camp Butler, Ill.

On 5th July, 1865, the regiment was must-red out of service, at Camp Butler, Ill.

### Company A.

Captain John M. Lingle, com. Sept. 18, 1864. Mus-

Captain John M. Lingle, com. Sept. 18, 1864. Mustered out July 8, 1865.
First Lieutenant Wm. Graham, com. Sept. 18, 1864.
Mustered out July 8, 1865.
Second Lieutenant Geo. R. Stoddard com. Sept. 18, 1864. Mustered out July 8, 1865.
Q. M. Sergeant Lyman G. Tratt, c. Aug. 29, 1864, disd. Feb. 20, 1865, for promotio to Q.M. of 152d l.V. I. Sergt. A. Windle, e. Aug. 29, 1864, m. o. July 8, 1865. Sergt. I. B. C. shiman, e. Aug. 29, 164, m. o. July 8, 1865. Sergt. I. B. C. shiman, e. Aug. 29, 164, m. o. July 8, 1865. Sergt. Peter Ramer, e. Aug. 30, 1864, m. o. July 8, 185. Corpl. C. Mennett, e. Aug. 30, 1864, m. o. July 8, 185. Corpl. E. M. Heffelfinger, e. Aug. 29, 1864, disd. June 17, 1865, disab.
Corpl. I. V. Hollinger, e. Aug. 30, 164, m. o. July 8, 165. Corpl. John R. Ruthrauff, e. Aug. 29, 1864, m. o. July 8, 165. Corpl. Benj. F. Aikens, e. Aug. 29, 164, m. o. July 8, 165. Corpl. Dan'l R. Miller, e. Aug. 29, 164, m. o. July 8, 165. Corpl. John C. Rinedollar, e. Aug. 29, 164, m. o. July 8, 165. Corpl. John C. Rinedollar, e. Aug. 29, 164, m. o. July 8, 165. Corpl. John C. Rinedollar, e. Aug. 29, 1864, m. o. July 8, 165. Musician Th 18, J. Masters, e. Aug. 29, 1864, m. o. July 8, 165.

Musician This. J. Masters, e. Aug. 29, 1864, m. o.

July 8, 1865. Musician Delaney Kenyon, e. Aug. 29, 1864, m.o. July

Wagoner Carlos St. Claire, e. Aug. 29, 1864, disd. June

14, 1865, for re-enlistment. Atherton Ralph B. e. Aug. 29, 1864, m. o. July 8, 1865. Albright Jos. T. e. Aug. 29, 1864, died at Camp Yates,

Ill., Oct. 20, 1864. III., Oct. 20, 1864.
Albright John S. e. Aug. 30, 1864, m. o. July 8, 1865.
Butterbuugh Sam'l H. e. Aug. 29, '64, m. o. July 8, '65.
Barklow Wm. e. Aug. 29, 1864, m. o. July 8, 1865.
Baker Philemon, e. Aug. 29, 1864, m. o. July 8, 1865.
Clendening Thos. C. e. Aug. 29, 1864, m. o. July 8, 1865.
Dill Hangue Aug. 20, 1864, m. o. July 8, 1865. Clendening 1 no. C. e. Aug. 29, 04, into July 8, 1865. Dill Henry, e. Aug. 29, 1864, m.o. July 8, 1865. Dimbotton Jos. W. e. Aug. 29, 1864, m.o. July 8, 1865. Dersham David, e. Aug. 29, 1864, m.o. July 8, 1865. Dersham David, e. Aug. 29, 1864, m.o. July 8, 1865. Elithtorpe Lyman P. e. Aug. 29, 1864, m.o. July 8, 1865. Elisenbise P. W. e. Aug. 29, 1864, m.o. July 8, 1864. Emmett Daniel, e. Aug. 29, 1864, m.o. July 8, 1865. Etnyre Sam'l, e. Aug. 29, 1864, m. o. July 8, 1865. Frazey Geo. M. e. Aug. 29, 1864, m. o. July 8, 1865. Frazey Wm. D. e. Aug. 30, 1864, m. o. July 8, 1865. Fisher Geo. W. e. Aug. 30, 1864, m. o. July 8, 1865. Fisher Beo. W. e. Aug. 30, 1864, m. o. July 8, 1865. Fisher Beo. W. e. Aug. 30, 1864, m. o. July 8, 1865. Grim Mahlon, e. Aug. 29, 1864, m. o. July 8, 1865. Grim Sam'l, e. Aug. 29, 1864, m. o. July 8, 1865. Gelwicks Geo e. Aug. 29, 1864, m. o. July 8, 1865. Gelwicks Geo e. Aug. 29, 1864, m. o. July 8, 1865. Harden B. D. C. e. Aug. 29, 1864, m. o. July 8, 1865. Harden B. D. C. e. Aug. 29, 1864, m. o. July 8, 1865. Harden B. D. C. e. Aug. 29, 1864, m. o. July 8, 1865. Harden B. D. C. e. Aug. 29, 1864, m. o. July 8, 1865. Kennedy Milford, e. Aug. 29, 1864, m. o. July 8, 1865. Kremer John M. e. Aug. 29, 1864, m.o. Júly 8, 1865. Kennedy Milford, e. Aug. 29, 1861, m.o. July 8, 1865. Kechler Harrison, e. Aug. 29, 1864, m. o. July 8, 1865. Ketle Jacob, e. Aug. 29, 1864, m. o. July 8, 1865. Leavit Jos. e. Aug. 29, 1864, m. o. July 8, 1865. Law er Philip, e. Aug. 29, 1864, m. o. July 8, 1865. Law er Philip, e. Aug. 29, 1864, m. o. July 8, 1865. Moore Jos. B. e. Aug. 29, 1864, m. o. July 8, 1865. Moore Jos. B. e. Aug. 29, 1864, m. o. July 8, 1865. Mower Sam'l B. e. Aug. 29, 1864, m. o. July 8, 1865. Miller John M. e. Aug. 29, 1864, m. o. July 8, 1865. Miller John M. e. Aug. 29, 1864, m. o. July 8, 1865. Miller Jos. B. e. Aug. 29, 1864, m. o. July 8, 1865. Miller Jos. B. e. Aug. 29, 1864, m. o. July 8, 1865. Miller Jos. B. e. Aug. 29, 1864, disd. Feb. 14, 65, disab. Miller Wm. F. e. Aug. 29, 1864, m. o. July 8, 1865. McIlyaton John, e. Aug. 29, '64, disd. June 17, '65, disab. Manning Geo. L. e. Aug. 29, 1864, m.o. July 8, 1865. Aloore Geo. A. e. Aug. 30, 1864, m. o. July 8, 1865. Myers Sam'l, e. Aug. 30, 1864, m. o. July 8, 1865. Nichols Thos. e. Aug. 29, 1864, m. o. July 8, 1865. Nichols Thos. e. Aug. 29, 1864, m. o. July 8, 1865. Price John T. e. Aug. 29, 1864, m. o. July 8, 1865. Price John T. e. Aug. 29, 1864, m. o. July 8, 1865. Price John T. e. Aug. 29, 1864, m. o. July 8, 1865. Price John T. e. Aug. 29, 1864, m. o. July 8, 1865. Price Jonas K. e. Aug. 29, 1864, m. o. July 8, 1865. Price Jonas K. e. Aug. 29, 1864, m. o. July 8, 1865. Rupright Geo. e. Aug. 29, 1864, m. o. July 8, 1865. Rupright Benj. e. Aug. 29, 1864, m. o. July 8, 1865. Rowley Geo. e. Aug. 29, 1864, m. o. July 8, 1865. Rowley Geo. e. Aug. 29, 1864, m. o. July 8, 1865. Rowley Geo. e. Aug. 29, 1864, m. o. July 8, 1865. Rule John R. e. Aug. 29, 1864, m. o. July 8, 1865. Rule John R. e. Aug. 29, 1864, m. o. July 8, 1865. Stoddard ohn, e. Aug. 29, 1864, m. o. July 8, 1865. Stoddard ohn, e. Aug. 29, 1864, m. o. July 8, 1865. Stell H. C. e. Aug. 29, 1864, m. o. July 8, 1865. Stell H. C. e. Aug. 29, 1864, m. o. July 8, 1865. Strickler Saml. F. e. Aug. 29, 1864, m. o. July 8, 1865. Strickler Saml. F. e. Aug. 29, 1864, m. o. July 8, 1865. Strickler Saml. F. e. Aug. 29, 1864, m. o. July 8, 1865. Stouffer John B. e. Aug. 29, 1864, m. o. July 8, 1865. Stouffer John B. e. Aug. 29, 1864, m. o. July 8, 1865. Trosn John W. e. Aug. 29, 1864, m. o. July 8, 1865. Stouffer John B. e. Aug. 29, 1864, m. o. July 8, 1865. Stouffer John W. e. Aug. 29, 1864, m. o. July 8, 1865. Wallace Jos. A. e. Aug. 29, 1864, m. o. July 8, 1865. Wallace Jos. A. e. Aug. 29, 1864, m. o. July 8, 1865. Wallace Jos. A. e. Aug. 29, 1864, m. o. July 8, 1865. Wallace Jos. A. e. Aug. 29, 1864, m. o. July 8, 1865. Wallace Jos. A. e. Aug. 29, 1864, m. o. July 8, 1865. Wallace Jos. A. e. Aug. 29, 1864, m. o. July 8, 1865. Wallace Jos. A. e. Aug. 29, 1864, m. o. July 8, 1865. Wallace Jos. A. e. Aug. 29, 1

# 153d Infantry (one year.)

### Company D.

Second Lieut. Alonzo W. Fuller, com. Feb. 27, 1865, res. May 29, 1865. First Sergt. Thos. B. Davis, com. Feb. 15, 1865, m.o.

Sept. 21, 1865. as sergt.
Sergt. Wm. J. Wood, com. Feb. 15, 1865, m.o. Sept.

21, 1865.

Corpl. Elijah Johnson, com. Feb. 17, 1865, m.o. Sept. 21, 1865.

Corpl. Joseph B. Sage, com. Feb. 17, 1865, m. o. July

Corpl. Joseph B. Sage, com. Feb. 17, 1865, m. o. July 25, 1865.

Artt Jas. J. e. Feb. 13, 1865, m. o. July 25, 1865.

Artterton L. W. e. Feb. 22, 1865, sick at m. o.

Bohn Benj. C. e. Feb. 15, 1865, m. o. Sept. 21, 1865.

Brock Wm. e. Feb. 17, 1865, m. o. Sept. 21, 1865.

Balcom T. H. e. Feb. 13, 1865, m. o. Sept. 21, 1865.

Bohn Chas. W. e. Feb. 13, 1865, m. o. Sept. 21, 1865.

Church Robt. A. e. Feb. 17, 1865, m. o. Sept. 21, 1865.

Cormany John, e. Feb. 17, 1865, m. o. Sept. 21, 1865.

Cormany John, e. Feb. 17, 165, disd. May 30, 165, disab.

Delano Wm. B. e. Feb. 13, 1865, m. o. Sept. 21, 1865.

Sperry Wm. O. e. Feb. 13, 1865, m. o. Sept. 21, 1865, as corpl. corpl.

Tuttle Francis L. e. Feb. 13, 1865, m.o. July 20, 1865, as corpl.

Wolf Jacob, e. Feb. 25, 1865, m.o Sept. 21, 1865, as corpl.

## Company F.

Ferringer Wilson, e. Feb. 25, 1865, sick at m.o. Kaufman John G.e. Feb. 25, 1865, m.o Sept. 21, '65. Tibble Lewis, e. Feb. 6, 1865, m.o. Sept. 21, 1865.

#### Company I.

Brown Luther D. e. Feb. 20, 1865, m.o. Sept. 21, 1865. Bristol Peleg, e. Feb. 20, 1865, m.o. Sept. 21, 1865. Bristol Augustus, e. Feb. 20, 1865, m.o. Sept. 21, 1865. Gholson John E. e. Feb. 18, 1865, m.o. June 1, 1865. McClatchey John, e. Feb. 18, 1865, m.o. Sept. 21, 65. McCauley John, e. Feb. 18, 1865, m.o. Sept. 21, 1865. McCauley John, e. Feb. 20, 1865, disd. Aug. 31, 1865. White Eli E. e. Feb. 18, 1865, m.o. Sept. 21, 1865.

# Miscellaneous Infantry. 14th and 15th Inf., Vet. Bat. Vol.

Hitchcock John A. e. Feb. 6, 1864, m. o. Sept. 16, 1865. Preble Hiram, e. April 4, 1865, recruit, m.c. Sept. 16, '65. Welch John, e. April 3, 1865, m. o. Sept. 16, 1865.

### 75th Infantry.

Brewer Marada, e. March 27, 1865, trans. Bronson Chas. S. e. Jan. 5, 1864, trans. Jones Richard, e. Marc 127, 1865, m. o. Sept. 26, 1865. Miller H. J. e. May 27, 1865, trans. Tobyne John, e. Jan. 5, 1864, died Feb. 24, 1864. Smith Jos. e. Aug. 5, 1862, sick at m. o. Isenhart F. M. e. March 27, 1865, m. o. May 23, 1865.

#### 156th Infantry (Lyear.)

Corpl. Frank Whitman, e. Feb. 22, '65, m.o. Sept. 20, '65. Akers Wm. H. c. Feb. 22, 1865, m o. Sept. 20, 1865. Fohn Jos. e. Feb. 23, 1865, deserted March 14, 1865. Fitch Huram, e. Feb. 28, 1865, sick at m. O. Sept. 20, 1865. Hartson James, e. Feb. 23, 1865, m. o. Sept. 20, 1865. Hartson James, e. Feb. 23, 1805, m. o. Sept. 20, 1805, Larish Wm, K. e. Feb. 22, 1865, m. o. Sept. 20, 1865, Larish Wm, K. e. Feb. 22, 1865, m. o. Sept. 20, 1865, Rennar Samuel J. e. Feb. 22, 1865, m. o. Sept. 20, 1865, Sc. enur Bernard, e. Feb. 23, 1865, m. o. Sept. 20, 1865, Cummings Wm e. Feb. 23, 1865, m. o. Sept. 20, 1865, Fox Daniel, e. Feb. 24, 1865, m. o. Sept. 20, 1865.

# 7th Cavalry.

Was organized by Col. Wm. Pitt Kellogg, at Camp Butler, and mustered into United States service, Oct. 13, 1861, having 1,141 officers and men. Its operations were at Cape Girardeau, Birds' Point, New Madrid, were at Cape Girardeau, Girds Foint, New Madrid, Mo., and Island No. ro, after which it moved by Tennessee river to Hamburg Landing, Tenn. It perticipated in the siege of Corinth and battle of Faramington. After the evacuation of Corinth, it guarded railroad, It was at battles of Iuka and Corinth. It was in pursuit of Paince or every locations, captures are presented. nt was at battles of luka and Corinth. It was in pursuit of Price on several occasions, capturing prisoners and having skirmishes, several of which amounted to real battles. The Seventh was on Grierson's celebrated raid through the enemy's country to Baton Rouge, La After capture of Fort Hudson and Vicksburg, moved to Memphis, and thence into Tennessee, having several encounters with the rebel Gens. Chalmers and Forrest. Sept. 20, 1864 was assigned to Gen. Hardel's cavality. Sept. 30, 1864, was assigned to Gen. Hatche's cavalry, and for months was on the most active duty in central and for months was on the most active duty in central Tennessee and northern Alabama, first against Forrest's cavalry, and thence against Hood's fleeing army. Jan. 13, 1865, 199 men and officers only reported for duty. Thirty days before 450 men reported for duty. In three weeks the regiment was swelled to 1,600 men by recruits. Oct. 20, 1865, was mustered out at Nash-tille. Dispharaged at Symptolical III. Now the 26th of the proposed at Symptolical III. Now the 26th of the proposed at Symptolical III. by recruits. Oct. 20, 1865, was mustered out at Nashville. Discharged at Springfield, Ill., Nov. 17, 1865.

Major Geo. A. Root, c. as sergeant, Sept. 5, 1861. Promoted second lieuten.nt. Jan. 16, 1862. Promoted dajutant, Oct. 1, 1862. Promoted Major, May 10, 1865. Mustered out Nov. 4, 1865.

Musician Harvey Fisher, e.Sept. 8, '61, m.o. July 21, '62.

Musician Sam'l Moore, c. Sept. 8, 1867, m.o. July 21, '62.

Musician Sam'l Sprecher, e.Sept. 8, '61, m.o. July 21, '62.

## Company B.

Company B.

1861. Promoted first sergeant, then second lieutenant, Oct. 1, 1862. Promoted first lieutenant, Feb. 10, 1863. Honorably discharged (as second lieutenant) March 10, 1865.

First Lieutenant Chas. Cross, e. Dec. 30, 1863. Promoted sergeant, then first lieutenant, April 20, 1865. Mustered out Nov. 4, 1865.

Second Lieutenant H. A. Van Epps, e. as private, Sept. 5, 1861. Re-enlisted as veteran, Feb. 10, 1864. Promoted first sergeant, then second lieutenant, April 20, 1865. Mustered out Nov. 4, 1865.

Corpl. W. M. Sturdevant, e. Sept. 5, 1861, m. o. Oct. 15, 1864, as sergt.

15, 1864, as sergt. Buffington Wm. e. Sept. 5,1861, kld. by guerrillas April 24, 1863.

24, 1803. Bennett Chas.H. e. Sept. 5,'6r, disd. July 20,'62,disab. Crampton Martin, e. Sept. 5, 1861, died at Mound City, Ill. Campbell Geo. W. Sept. 5, 1861, m.o. April 25, 1865, as

Campbell Geo. W. Sept. 5, 1861, m.o. April 25, 1865, as corpl., prisr. war.
Cross Edwin, e. Sept. 5, 1861, died July 18, 1862.
Davis Theo. e. Sept. 5, 1861, m. o. Sept. 21,1864.
Dennis Cornell A. e. Sept. 5, 1867, m. o. Nov. 4, 1865.
Fraker John W. e. Sept. 5, 1867, wet., m. o. Nov. 4, 1865.
Hughes Levi, e. Sept. 5, 187, vet., m. o. Nov. 4, 1865.
Hemmingway Chas. T. e. Sept. 5, 1861, disd for promotion Jan. 26, 1863.
Halt Geo. S. e. Sept. 5, 1861, died Oct. 27, 1864.
Lockhart Jos. C. e. Sept. 5, '61, m.o. Oct. 15,'64, segt.

Moulding John, e. Sept. 5, 1861, vet., sick at m.o. Noble Chas. B. e. Sept. 5,1861, trans. to V. R.C., Feb.

15, 1864. Robinson Isaac E. e. Sept. 5, 1861, m.o. Oct. 15, 1864. Shorpe Andrew, e. Sept. 5, 1861, died in Miss., June

Shorpe Andrew, e. Sept. 5, 1601, died in 31.551, Julie 28, 1862.
Allen Thos, e. Sept. 30, 1864, m. o. July 12, 1865.
Bartley D. I. e. Oct. 15, '61, disd. Oct. 19, '62, disab.
Birge Robt. e. Nov. 17, 1863, m. o. Nov. 4, 1865, vet.
Bartron Sylvester, e. Jan. 4, 1864, m. o. Nov. 4, 1865.
Boyer Dan'l W. e. Dec. 29, 1863, m. o. Nov. 4, 1865.
Baker Gee. W. e. Jan. 5, 1864, m. o. Nov. 4, 1865.
Buffington Jonas, e. Sept. 26, 1864, m. o. July 12, 1865.
Bowman John, e. Oct. 4, 1864, m. o. Oct. 19, 1865.
Cadv Sam'l P. e. Nov. 17, '63, vet., m. o. Nov. 4, 1865.
Carmony Abraham, e. March 9, 1865, m.o. Nov. 4, '65
Dver Edgar A. e. Sept. 9, 1861, disd. for wds. rec'd Dyer Edgar A. e. Sept. 9, 1861, disd. for wds. rec'd March 28, 1863.

Dorman Christian, e. Nov. 5, 1861, disd. for wds. rec'd.

Dorman Christian, e. Nov. 5, 1801, ulso, for was, rec a, Nov. 5, 1862.

Davis Jos. M. e. Oct. 4, 1864, m.o. Oct. 19, 1865.

Day Squire, e. Sept. 30, 1864, m.o. July 12, 1865.

Dyer Edgar A. e. Dec. 30, '63, vet., died in prison, Miss. Everhart Jacob, e. Dec. 31, 1863, m.o. Nov. 4, 1865.

Fifield John C. e. Jan. 4, 1864, m.o. Nov. 4, 1865.

Ferrin Alber, e. Dec. 30, 1863, deserted

Herrington Marshal, e. Jan. 5, 1864, m. o. Nov. 4, 1865, as hr.t serzt. as fir-t sergt

Herrington Ellsworth, e. Jan. 5, 1864, m. o. Nov. 4, 1865, as sergt. Hodgdon Isaac H. e. Oct. 30, 1863, m.o. Nov. 4, 1865,

as corpl. As corpi.

Harner Elias, e. March 9, 1865, m.o. Nov. 4, 1865.
Hough Jas. e. Sept. 26, 1864, m.o. July 12, 1865.
Johnson Jas. B. e. Nov. 5, 1861, m.o. Dec. 17, 1864.
Johnson Jas. e. Nov. 5, 1861, m.o. Dec. 17, 1864.
Johnson Jas. e. Nov. 5, 1861, kld. Aug. 20, 1862.
Keeney Ira W. e. Jan. 4, 1874, m. o. Nov. 4, 1865.
Lines Wesley F. e. Dec 31, '63, disd. May 22, '65, disab.
I igo John, e. Dec. 29, '63, disd. Nov. 4, '65, as sergt.
Miller Sam'l E. e. Dec. 30, 1863, disd. Nov. 4, 1865.
McCauley Pat k, e. Dec. 29, 1863, disd. Nov. 4, 1865.
Miller Henry, e. Oct. 4, 1864, m. o. Oct. 19, 1865.
Pratt Calvin, e. Dec. 30, 1863, m. o. Nov. 4, 1865.
Pratt Calvin, e. Dec. 30, 1863, m. o. Nov. 4, 1865.
Rogers D. e. Jan. 5, 1864, m. o. June 30, 1865.
Rowland M. D. e. Dec. 29, 1863, deserted July 23, 1865.
Shultz Abraham, e. Feb. 22, 1865, m. o. Nov. 4, 1865.
Smith Oavid, e. Dec. 29, 1863, deserted July 23, 1865.
Stull Wm. e. March 4, 1865, m. o. Nov. 4, 1865.
Stull Wm. e. March 4, 1865, m. o. Nov. 4, 1865.
Schemier Henry, e. Oct. 6, 1864, m. o. Ott. 19, 1865.
Schinter Fred'k, e. Oct. 11, 1864, m. o. Oct. 19, 1865. Harner Elias, e. March 9, 1865, m.o. Nov. 4, 1865. Schriner Fred'k, e. Oct. 11, 1864, m.o. Oct. 19, 1865. Schriner Fred'k, e. Oct. 11, 1864, m.o. Oct. 19, 1865. Tibbetts Theo. e. Dec. 31, 1863, m.o. Nov. 4, 1805. Tiffany David, e. Sept. 26, 1864, m.o. July 12, 1865. Williams Wm. T. e. Jan. 5, 764, m.o. Sept. 27, 65, sergt. Zuck or Buck Jno. e. Jan. 5, 1864, m.o. Nov. 4, 1865.

#### Company H.

Fordeck Lewis B. e. Feb. 27, 1865, m.o. Nov. 4, 1865. He ly Fred F. e. Feb. 27, 1865, m. o. Nov. 4, 1865. Horton Retzemond, e. Feb. 27, '65, m. o. Sept. 23, '65. Jenkins Jas. H. e. Feb. 27, 1865, m.o. Nov. 4, 1865. Rogers Geo. A. e. Feb. 27, 1865, m.o. Nov. 4, 1865. Smith Garlant F. e. Feb. 27, 1865, m. o. Nov. 4, 1865.

## Company M.

Ayres Wm. S. e. Feb. 27, 1865, m.o. Oct. 6, 1865. Dupue Wm. H. e. Mar. 15, 1865, m.o. Nov. 4, 1865. Gaylord A. C. e. Mar. 4, 1864, m.o. Nov. 4, 1865. Winter Isaac, e. May 4, 1864, m.o. Nov. 4, 1865. Divelbliss Jas. W. e. Dec. 29, 1863. Donnelly Bernard, e. Sept. 26, 1864. Gore Jno. e. Feb. 22, 1865. Heiner Elias, e. Mar. 9, 1865. Moore Wm. J. e. Feb. 22, 1865. Martin Francis, e. Mar. 8, 1865. Nelson Andrew J. e. Jan. 5, 1864. Rice Wm. e. Oct. 7, 1864. Steele Wm. e. Mar. 4, 1865.

# 8th Cavalry.

# Company A.

Downing Chas. A. e. Nov. 17, 1863, m.o. July 17, 65. Dunning N. H. e. Nov. 17, 1864, died July 1, 1864. Long Porter, e. Nov. 17, 1863, m.o. July 17, 1865. Renshaw Elisha, e. Nov. 17, 1863, m.o. July 17, 1865.

Renshaw Levi, e. Nov. 17, 1863, m.o. July 17, 1865. Renshaw Alfred, e. Dec. 15, 1863, m.o. June 19, 1865.

#### Company C.

Baker Francis H. e. Jan. 4, 64, m.o. June 24, 1865. Emal Wm. A. e. Sept. 6, 1862, m.o. June 21, 1865. Fox Geo. C. e. Sept. 2, 1862, m.o. Jun. 21, 1865. Griffin Geo. W. e. Sept. 6, 1862, vet. m.o. July 17, '65. Rhan Jacob O. e. Feb. 18, 1864, m.o. July 17, 1865. Slining John, e. Sept. 9, 1862.

#### Company G.

Bowman John H. e. Sept. 14, '61, m. o. Sept. 29, '64,

as corpl.

Emmest Thos. H. e. Sept. 14, '61, died Va. Jan. 15, '62,

Humphrey Wm. T. e. Sept. 14, 1861, disd. Aug. 25,

\*862, disab.

Morgan S. e. Sept. 7, '61, m.o. S pt 28, '64, as sergt.

Vamleripe Peter, e. Sept. 14, 1861, vet., trans. to U. S.

Vanderipe Peter, e. Sept. 14, 1001, ver., thans. to G. S. Navy. Wherit G. M. e. Sept. 14, 1861, disd. July 10, 62, disab. Briggs Charles, e. Oct. 1, 1864. Drum Michael, e. Oct. 14, 1864. Mehan Patrick, e. Oct. 14, 1864.

# 12th Cavalry (3 years.)

#### Company C

Burrows John, e. Dec. 10, 1861, vet., m. o. May 29, 66. Carr Geo. W. e. Feb. 22, 1861, traus. to Invalid Corps, March 31, 1864. Heicock Joel R. e. Feb. 19, 1862, vet., m. o. May 29, 1866, as sergt. Houser Jeremiah, e. Feb. 25, 18 2, vet., refued to be

mustered.

Jones Francis M. e. Jan. 1, 1862, vet., refused to be mustered.

McKay D. J. e Jan. 1, 1862, vet., died at Houston, Texas, Sept. 23, 1865. Putnam J. D. e. Jan. 1, 1862, deserted. Thomas Henry, e. Feb. 25, 1862, kld. Sept. 20, 1862.

Company K. Dulebon Hiram, e. Dec. 1, 1863, deserted Mch. 14, 1866. Lytle Arthur D. e. D c. 1, 1863, promoted hospital steward.

Dulebon H. E. e. Dec. 1. Edwards A. M. e. Jan. 4, 1864. Johnson John, e. Dec, 30. Kiney Geo, A. e. Aug. 9, 1864, m. o. Aug. 8, 1865. McCarty Thos. e. Jan. 4, 1864. Russell Jas. P. e. Dec. 30, 1863. Russell Wm. F. e. Jan. 5, 1864. Sorter Jas. L. e. Dec. 30, 1863. Smith Jos. P. e. Dec. 30, 1863.

# 12th Cavalry Consolidated.

Captain Wm. H. Redman, com. second lieutenant May 17, 1865. Promo.ed first lieutenant Aug. 21, 1865. Promoted captain Feb. 15, 1866. Mustered out May 29, 1866.

# 1st Artillery.

# Company A (Consolidated)

Captain Samuel S. Smith, com. second lieutenant, Feb. 25, 1862. Promoted junior first lieutenant Sept. 2, 1862. Promoted captain Co. A. July 23, 1864. Term expired March 28, 1865.

# Company F.

Bradway A. J. e. Nov. 27, 1861, disd. Jan. 4, 65, term ex. Bramhall Jno. e. Nov. 27, 1861, deserted. How A. M. e. Nov. 27, 1861, disd. Jan. 1, 1863, disab. Menchin Henry, e. Nov. 25, 1861, vet. Williams Thomas, e. Dec. 28, 1861, died at Memphis, Nov. 266

Nov. 14, 1862. Wittee Henry, e. Nov. 26, 1861, vet. Welstead John H. e. Nov. 27, 1861, disd. Jan. 4, 1865,

Cormany Jacob E. e. Dec. 31 1863, m. o. July 6, 1865, as bugler.

as bugler.
Colton Josiah, e. Oct. 7, 1864, m. o. July 15, 1865,
Connellon Owen, e. Oct. 7, 1864, died July 1, 1865,
Chaffee Wm. W. e. Oct. 7, 1864, m. o. July 26, 1865,
Daily Thomas, e. Jan. 5, 1864, m. o. July 26, 1865,
Emmert A. R. e. Dec. 20, 1863, m. o. July 26, 1865,
Emmert Wm. H. e. Oct. 10, 1864, m. o. July 26, 1865,
Kenner Wm. H. e. Oct. 10, 1864, m. o. July 26, 1865,
Lindsey Wm. O. e. Jan. 5, 1864, m. o. July 26, 1865,
Miller Silas, e. Jan. 5, 1864, m. o. July 6, 1865,
Nlead Chas, A. e. Dec. 29, 1863, died Sept. 8, 1864,
Pettit Daniel, e. Oct. 7, 1863, m. o. July 26, 1865,
Taylor Lewis, e. Dec. 20, 1863, m. o. July 6, 1865,
Winters John, e. D. c. 30, 1863, m. o. July 6, 1865.

The war ended and peace restored, the Union preserved in its integrity those sons of Carroll who had volunteered their lives in defence of their government, who were spared to see the army of the Union victorious, returned to their homes to receive grand ovations and tributes of honor from friends and neighbors who had eagerly and jealously followed them wherever the fortunes of war called. Exchanging their soldiers' uniforms for citizens' dress, they fell back to their old avocations—on the farm, at the forge, the bench, in the shop, and at whatever else their hands found to do. Brave men are honorable always, and no class of Carroll's citizens are entitled to greater respect than the volunteer soldiery, not alone because they were soldiers in the hour of their country's peril, but because in their associations with their fellow-men their walk is upright, and their honesty and character without reproach.

#### DAME'S RESOLUTIONS.

In 1863, D. W. Dame, of Lanark, was chosen to represent the people of Carroll County in the popular branch of the general assembly of the state. On the 18th day of January, 1865, Mr. Dame introduced the following series of resolutions, which are copied into these pages as showing the true spirit of the people of the county he represented. These resolutions are clear and expressive, and the sentiment they represented in 1865 is just as full and strong in 1878 as when first spread upon the house journal:

Resolved, by the Senate and House of Representatives, representing the people of the State of Illinois in General Assembly. That the deepest sympathies of the whole people of Illinois are with the families and friends of the following brave and gallant officers. [Then followed a statement of number of regiment, names of officers, rank, date of death, cause of death]. And with those of the numerous line officers, and the host of non-commissioned officers and privates, who have gloriously fallen upon the battle-field, during the progress of the present war, in defence of their imperited country and its free institutions; and we hereby tender to them, one and all, the assurance that their noble dead are not and shall not be forgotten; and that we shall ever tenderly cherish their memories and be proud of their noble deeds, whilst we deeply and sincerely condole with those who mourn for their loved and lost.

Resolved, That our soldiers in the field, who so nobly responded to their country's call in the hour of her peril are entitled to the gratitude of the state. Living, they shall know a nation's gratitude; wounded, a nation's care; and, dying, they shall forever live in the memory of every true patriot, their widows and children become the objects of the nation's guardianship and watchful care, while posterity shall delight to erect monuments to perpetuate the remembrance of their names and virtues.

Resolved, That the secretary of state transmit to the officers commanding the several regiments and other organizations from this state now in the service of the country, copies of the foregoing resolutions, with a request that they be read to their respective commands; and that copies be also transmitted to the families of the field officers named in these res-

olutions.

Mr. Payne submitted the following amendment:

That the name of every line officer of Illinois regiments killed in the service, or who has died at home from diseases or wounds received in the service, be added to said roll.

Which amendment was accepted by Mr. Dame. Mr. Streville moved to further amend by inserting:

That the secretary of state be directed to send a copy of said resolutions to Illinois soldiers wherever found; and

On motion of Mr. Ford, the said resolutions, with the pending amendments were referred to the committee on militia.

# OLD SETTLERS' ASSOCIATION.

Oh! a wonderful stream is the river of time, As it runs through the realm of tears, With a faultless rhythm, and a musical rhyme, And a broader sweep, and a surge sublime, As it blends in the ocean of years.

-B. F. Taylor.

It is not strange that among the pioneer settlers of any new country a deep-seated and since friendship should spring up, that would grow and strengthen with their years. The incidents peculiar to life in a new country—the trials and hardships, privations and destitutions—are well calculated to test not only the physical powers of endurance, but the moral, kindly, generous attributes of manhood and womanhood. They are times that try men's souls, and bring to the surface all that there may be in them of either good or bad. As a rule, there is an equality of conditions that recognizes no distinctions. All occupy a common level, and, as a natural consequence, a brotherly and sisterly feeling grows up that is as lasting as time, for "a fellow feeling makes us wondrous kind." With such a community there is a hospitality, a kindness, a benevolence and a charity unknown and unpracticed among the older, richer and more densely populated commonwealths. The very nature of their surroundings teaches them "to feel each

other's woe, to share each other's joy." An injury or a wrong may be ignored, but a kindly, generous, charitable act is never forgotten. The memory of old associations and kindly deeds is always fresh. Raven locks may bleach and whiten; full, round cheeks sink and hollow; the fire of intelligence vanish from the organs of vision; the brow become wrinkled with care and age, and the erect form bowed with accumulating years, but the true friends of the "long ago" will be remembered as long as life and reason endure.

The surroundings of pioneer life are well calculated to test the "true inwardness" of the human heart. As a rule, the men and women who first occupy a new country—who go in advance to spy out the land and prepare it for the coming of a future people—are bold, fearless, self-reliant and industrious. In these respects, no matter from what remote section or country they may come, there is a similarity of character. In birth, education, religion and language there may be a vast difference, but, imbued with a common purpose—the founding and building of homes—these differences are soon lost by association, and thus they become one people, united by a common interest, and, no matter what changes may come in after years, the associations thus formed are never buried out of memory.

In pioneer life there are always incidents of peculiar interest, not only to the pioneers themselves, but which, if properly preserved, would be of interest to posterity, and it is a matter to be regretted that the formation of "Old Settlers' Associations" has been neglected in so many parts of the country. The presence of such associations in all the counties of our common country, with well kept records of the more important events, such as dates of arrivals, births, marriages, deaths, removals, nativity, etc., as any one can readily see, would be the direct means of preserving to the literature of the country the history of every community, that, to future generations, would be invaluable as a record of references and a ready method of settling important questions of controversy. As important as these associations are admitted to be, their formation has not yet become general, and there are many counties in the Western country whose early history is entirely lost because of such neglect and indifference. Such organizations would possess facts and figures that could not be had from any other source. Aside from their historic importance, they would serve as a means of keeping alive and further cementing old friendships and renewing among the members associations that were necessarily interrupted by the innovations of increasing population, cultivating social intercourse, creating a charitable fund for the benefit of such of their members as might become victims of misfortune or adversity.

Actuated by such motives as those above outlined, and in pursuance of a call published in the Carroll County newspapers in June, 1874, a large number of the old settlers met under the tent on the Carroll County Agricultural Fair Grounds, on the 2d day of September following, for the purpose of organizing an OLD SETTLERS' Association. D. W. Dame stated the object of the meeting. Luther H. Bowen was made temporary chairman, and John Irvine was chosen temporary secretary. The secretary read the names of over two hundred old settlers then living in the county, which he had collected from the best sources of information. The meeting then pro-

ceeded to the election of permanent officers, resulting as follows: President—Luther H. Bowen, of Savanna, by acclamation.

Secretary—Samuel Preston, of Mount Carroll, also by acclamation.

On motion of Dr. E. Woodruff, of Savanna, it was agreed that all persons who were residents of the county previous to 1850, should be recognized as old settlers and entitled to membership of the association. [This proposition was subsequently amended, and in the adoption of the constitution and by-laws, section two declared any one entitled to membership who had been a resident of the county twenty-one years.]

On motion of Mr. Monroe Bailey, it was

Resolved, That in order to make the association a progressive institution, that a residence of twenty-five years shall be held to constitute an Old Settler, and a member of this association.

The following gentlemen—one from each township—were then elected vice presidents of the association.

Washington—S. S. Hodges.
Rock Creek—C. Hegerman.
Wysox—Byron Fletcher.
Freedom—David Tecter.
Elkhorn—Harry Smith.
Cherry Grove—J. G. Garner.
Salem—Dunean McKay.
York—N. D. French.
Fair Haven—C. McMullen.

Lima—A. Cheesman.

Nelson Fletcher, Monroe Bailey and Elias Woodruff were elected as an Executive Committee, and John Irvine, N. Fletcher and D. W. Dame were chosen to draft a constitution and by-laws for the government of the association.

The meeting then adjourned to meet again on the Fair Grounds on

Thursday, October 8, 1874.

The meeting of Thursday, October 8, 1874, was a very large and pleasant one—the Old Settlers and their friends to the number of five hundred being present. The exercises of the day were commenced by a quartette of the Mount Carroll Glee Club singing a song composed for the occasion by Dr. George R. Moore, and set to music by Mr. James Irvine, as follows:

Sing, oh! sing of the days when all was new, Ere the plowshare had vexed the sod; When the hills and plains lay full in view, As they came from the hand of God.

When the fruitful earth
Gave a willing birth
To a sea of nodding bloom.

As the rolling swell of the prairie green, Danced up to the wood in its summer sheen, Like a bride to a fairy groom

Like a bride to a fairy groom.

As we spoke with a trill,

And worked with a will,
And thought with a thrill,
Of the homes we would build,
In a land where all was new.

What a happy trill, a resolute will, and a joyous thrill,
In the homes we would build,
For the suplicity to gild

For the sunlight to gild, In a land where all was new.

Gaily sing of the days when all was new, When the wood heard the echoing swell Of the shining ax of builders true, As the pride of the forest fell. When the log heap grew To a cabin new;

And that cabin all our own.

While the dimpling smile of a bright-eyed wife, Smoothed down all the cares and sorrows of life,

And we made it a happy home-

With its rough puncheon floor, And its low latchless door, And the mud chimneys roar; In the homes we had built,

In a land where all was new. Oh, the puncheon tloor, and the welcome door, and the chimney's roar,

In the homes we had built, And with happiness filled, In a land where all was new.

Sadly sing of the days when all was new, When He bid us pass under the rod; When our loved and lost lay dead to view— Their souls on the bosom of God.

When the angel of death,
With his parching breath,
Strode in silence round our homes;
Took the father's pride with his sunlit hair;
Bewedded the bride to her own despair;
Filled our ears with a mother's moans,

As we whispered low,
Of the pale-faced foe,
And the terrible blow,
To the homes we had built,
In a land where all was new.

Let us whisper low, of the dreaded foe, and the fearful blow,

To the homes we had built, That a shadow had chilled, In a land where all was new.

Proudly sing of the days when all was new, When our trials and troubles had flown; When the shadowy angel fled from view, And the blessings of God rained down; When the seeded mould

When the seeded mould
Brought a thousand fold,
Of the richest golden grain.
And the harvest song in a gushing thrill,
Was a Pean to God—to man good will;
Rolling on over hill and plain.

Then our eyes caught sight, By a Heavenly light, Ot a future so bright, For the homes we had built, In a land where all was new.

Oh! the happy sight, by prophetic light of a future bright,

For the homes we had built, That the future would gild, In a land where all was new.

The acting president, Norman D. French, followed in some very appropriate remarks, although he said he was no speaker, from the fact of his opportunities for obtaining an education being very limited, and that he would rather undertake to make a new farm than to make a speech. None of the people had come there, he continued, to make long speeches, but to brighten up old memories. In the early days of Carroll County, settlers who lived within twenty miles of each other were called neighbors. In 1832, when he came to the northern part of the state from Vermont, he crossed Rock River at Dixon's Ferry, kept by Mr. Dixon. Proceeding

northwardly, he found a few settlers at Elkhorn Grove, and two or three at Cherry Grove. In 1833, he hired out as a farm hand. In the Fall of that year, and in 1834, he helped to survey the county into townships. At one time in 1833 he became lost in a fog, and after two days' wanderings he found himself in Savanna. He made the claim on which he then lived in 1835; broke up a part of the land in 1836; built a cabin in 1837, but raised no crop until 1838, and had raised a crop every year since. Mr. French gave this as the origin of the term "Suckers" as applied to Illinoisans.\*

"In those days it was eustomary for people living in the south part of the state to take their teams and some milch cows, in the Spring of the year, and go up to the lead mines near Galena, work at mining during the Summer, sell out their stock and trapping in the Fall, and return home by following down the rivers. The sucker fish of the Mississippi and its tributaries go up stream in the Spring to deposit their spawn, but always return down stream on the approach of the Fall and Winter months. Hence the name of 'Sucker' State."

Mr. Preston being called upon said, he would not attempt to make a speech, but would read a poem he had prepared for the occasion, entitled:

#### AN OLD SETTLER'S HOMILY.

The second of September
In this proud "Sucker" State;
Let all of us remember,
That we convened to make
A gath'ring of "Old Settlers,"
From city, towns, and plains;
From hills, and valleys fertile,
That Carroll County claims.

To form a social festive,
As each successive year,
Shall draw from those can best give
Bounteous stores to cheer.
And now at this first meeting,
(We'll not detain you long;)
We offer you this greeting,
A new and simple song.

Ho! pioneers of freedom,
Who broke the prairie sod;
With who! haw Bright! gee Tom!—
Strange sounds, to those who trod
In stealth, their pathway seeking
For game; or warriors blood
From some poor scalp a recking;—
The former was their food.

But pardon this digression;
We thought it would not harm,
To mingle savage custom,
With how we made a farm,
But all those days are ended,
The whoop! and words profane;
With erack of whip, both blended,
The sluggish ox to pain.

<sup>\*</sup> Another version is given thus: In very early times, when emigrants from Virginia and Kentucky, to Missouri, were crossing the lower end of the state—going through "Egypt"—water was sometimes scarce, and the only means of obtaining it in certain localities was by sucking it up from craw-fish holes through hollow weeds or reeds. Whether this be true, the writer sayeth not.

With some it was a query—
(Had they the spurious leaven)—
To drive an ox, and carry
Their souls up into heaven.—
Now to "Old Settlers" cabin,
We give a passing word;
For since we've got to blabbing;
The truth it must be heard.

The style wasn't counted much on;
Just so there was a door
To get upon the puncheon,
Which oft composed the floor.
A fire-place was important,
And put at the end;
The chimmey oft reluctant,
To hold the fiery fiend.

To guard against combustion,
Of all our meagre stores;
We followed Southern custom,
And built them out of doors.
Those crackling fires were cheerful;
Methinks I hear them yet;
Though oft the flames looked fearful,
But comfortable;—" You bet!"

And mother Garner's hoe cake,
To eat we did not tire;
('Twas on a board so well baked,
Set up before the fire)
When finished off with pastry,—
The pies, when made of mince,
T'make "taters," apply tasty,
The mixture wasn't quince.

The cost of children's schooling,
Was burdened on the sire;
For such was then the ruling
Of legislation; dire!
The school house was some hovel,
Forsaken by its lord;
The teacher ruled with ferrule,
And went around to board.

Boast not, ye modern critics,
That you've a better dawn;
Without you tearned cosmetics,
Our Presidents have grown.
And now, my song is ending,
Let all this gathered throng,
In turn, their voices blending;
To roll this ball along.

In the afternoon, Mr. Fietcher, chairman of the committee on constitution and by-laws, presented the committee's report, which, after an amendment to section two, making the annual fee twenty-five cents, instead

of fifty cents, was adopted.

Constitution.—We, the undersigned citizens of Carroll County and State of Illinois, feeling and knowing that many of our early settlers have passed away, and with them much valuable information has been lost; and now wishing to preserve as much as possible the early incidents attending the first settlement of Carroll County, by gathering together her pioneer fathers, forming them into an association, cementing and renewing old friendships, bringing to light and recording old, and in many cases almost forgotten, reminiscences, thereby perpetuating and giving to our children

and the world a true and reliable history of the first settlement of Carroll

County, in the great State of Illinois, therefore, resolved:

Section 1. That we, the old settlers of Carroll County, do, this day, form ourselves into a permanent organization, under the name and style of the Old Settlers' Association of Carroll County, to exist as long as any of its members shall be permitted to exist.

Sec. 2 provides that any one who has been a resident of the county twenty-one years prior to October 8, 1874, can become a member upon the

payment of twenty-five cents.

Sec. 3 provides that the association shall meet annually.

Sec. 4 and 5 relates to the elections of officers.

Sec. 6 defines the duties of the president and vice president, and section 7 of the secretary; section 8 of the treasurer, and section 9 of the executive committee.

After the adoption of the constitution and by-laws, the following old settlers appended their names, and the year of their settlement in the

county.

1829—Mason C. Taylor. [Mr. Taylor, at this writing, Dec. 28, 1877, is the oldest surviving pioneer settler.]

1833—Norman D. French.

1835—William Carroll, L. H. Bowen, D. L. Bowen.

1836-George Holmes, Harry G. Smith, Samuel Preston, John Orr. 1837—William Dysen, David Masters, Elias Woodruff, John Painter, John A. Robinson, Peter Bashaw, Lydia E. Bashaw.

1838-C. W. Tomlinson, Munroe Bailey, Sumner Downing, J. C.

Christian, M. Z. Landon, William Bashaw, Uriah Green.

1839.—Nelson Fletcher, J. H. Deeds, C. C. Shoemaker, L. F. Easterbrooks, Byron Fletcher, Elijah Bailey, Mrs. P. French, Ansel Bailey, B. S. Day, A. T. Esterbrooks, John O'Neal, Felix O'Neal, A. Spencer, O. D. O'Neal, John Kinney, A. G. Easterbrooks, J. B. Johnson, Henry Hunter, John Fish.

1840.—John H. Hawes, Charles Pulford, Amos Shoemaker, Fisher Allison, J. F. Allison, Stephen Kneale, T. Johnson, Duncan McKay, A. H. Healy, Heman Edgerly.

1841—G. W. Dwinnell, W. A. J. Pierce, J. S. O'Neal, Jesse Van

Buskirk, Elnathan Jacobs.

1842—M. R. Davis.

1843—George Cole, David Becker, William Finlayson, Joseph Graham, John A. Mellendy, E. H. Phillip, D. F. Holmes, William Petty, E. T. E. Becker, L. E. Galusha, P. R. Kenyon, James Petty, Mrs. M. Kenyon, Jos. Welty, Thomas Lambert, Alexis Bristol, Thomas C. Pyle.

1844.—John Irvine, H. L. Atherton, Ithiel Goodell, W. C. Jacobs, Lucius Douglass, M. Patterson, E. C. Lamb, H. L. Downing, W. F. Ather-

ton, Justus Bailey, Marcus Atherton, Morgan Price, Alonzo Taylor.

1845—John L. Hostetter, Samuel Mitchell, Henry Teachut, Philander Seymour, Daniel Teeter, Seymour Downs, Samuel Puffenbarger, T. T. Jacobs, Charles Atherton, John Grove, Peter Shrader.

1846—William H. Hawk, Thomas Moffett, R. M. A. Hawk, William B. Ray, J. Sheldon, Frank Trail, Nicholas Hart, Hugh Howell, Nancy

Howell, W. A. Shoemaker.

1847—Cornelius Hegeman, John Hegeman, James Hallett, R. J. Tomkins, John A. Smith.

1848—James H. Iden, J. A. Smith, Peter Shrader, H. M. Ferrin, J.

A. Garr.

1849—W. O. Phillips, John Cole, M. F. Mellendy, Michael Markley, James Beatie, George Hays, Robert Graham, Emmanuel Hepler, W. O. Phillips.

1850—N. S. French, A. M. French, John Lambert, Willard Wicks, I.

J. Pettit, John N. Keech, John Campbell.

1851—A. H. Lichty, Henry Routh, G. P. Sutton, Samuel Stakemiller, Andrew Hershev, John C. Rinedollar, Daniel R. Frazer.

1852—Nicholas Stabler, Joseph Deitrich.

1853—Volney Armour, Charles Atherton, R. G. Bailey, William 11. Long, Henry Ashway, Joseph Cushman, B. Cushman, B. L. Patch, Francis Craig, Emanuel Stover, Henry H. Gordon.

1854-J. C. Durham, D. W. Dame, Mrs. D. W. Dame, Luther

DeWolf, William F. Loup, Thomas McGee, Charles W. Dame.

1855-Miles L. Smith, George W. Howland, Allen McClure, William Sprecker.

1856—E. C. Sinelair, L. L. Stewart.

1857—E. O. Eymer, Richard Dame, G. M. Eacker.

1867—Simon Greenleaf.

The second annual meeting of the association was held on the fair grounds, Thursday, September 23, 1875, and was very largely attended. The meeting was called to order by Mr. L. H. Bowen, the president, in a few very appropriate remarks, among which he referred to the arrival of himself and wife at Savanna, in an ox-wagon, his horses having "gave out" about two miles before he reached the site of his future home and business operations. The forenoon of the day was mostly passed in greeting, hand-

shakings, renewing old acquaintances, and reviving old memories.

The leading feature of the afternoon's exercises was the reading of a poem entitled "The Pioneers," by Andrew Downing, Esq., editor of the Boone County (Iowa) Republican, who was the first male child born in Mount Carroll Township, and the son of Heman Downing and wife, who were among the early settlers of the county, locating here in 1837. This poem is so descriptive of the seenes and incidents of pioneer life, that we transmit it to these pages for preservation to the people who will come in the by-and-by to occupy the homes that pioneer hands fashioned out of forests and prairie plains:

### THE PIONEERS.

BY ANDREW DOWNING.

Westward, over the emerald plains In early Autumn, before the rains Of the Equinox had swollen the rills Till they kiss'd the feet of the neighboring hills, Onward they journeyed, side by side-Sturdy husband, and loving bride. Ever before them the narrow road Only its dark, gray outlines showed. There in the tall, rank grass it lay, Wending ever its tortuous way. Over the prairie lands, level and wide, Down by the shimmering lakelet's side, Up the long hillside, rocky and steep, Down through the valleys, broad and deep, Under the forest-trees' shady arch-This is the track of their toilsome march;

This is the path their footsteps press'd, Out of the East-land into the West, Journeying onward, day by day, To a land that was hundreds of miles away.

He was a genuine son of the soil, Horny-handed and used to toil; Broad his shoulders, and brown his face; Strength, and vigor, and manly grace Marked his movements; his dress was rough, And made of the strongest homespun stuff, Woven from threads that his mother spun, From the carded fleece, for her favorite son; Fashioned from cloth that his sister wove, In the far-off home of his youth and love. This was the very suit he wore Only a few short weeks before. When the woman who walks by his side, Took his hand and became his bride. She was a farmer's girl, buxom and fair, Willing his home and his fortune to share; Wise, and modest, and patient, and good, Strong in the strength of her womanhood: Ready to follow him anywhere, And help him the burden of life to bear. Thus they travel together in quest Of a happy home in the distant West. All their dower and earthly hoard Safe in a big, red wagon was stored, Under a canvas, broad and white-This their shelter by day and night. Drawing a wagon, perchance, was a yoke Of sleepy oxen—a team well broke To "Gee!" or "Haw!" when the master spoke, To "Back!" or "G'long!" and always know Enough to halt at the sound of "Whoa!" And this is the way the settlers went Through hamlet, and town, and settlement. One bright morning at last they came Full in sight of their little "claim"— Fertile acres as ever lay Out of doors, in the light of day; And the bright spot seemed to the woman's eyes A very vision of paradise. There, by the edge of the dense, dark wood, Was the little cabin, homely and rude, Built by the husband's ready hands, And overlooking the pleasant lands. Safe in the welcome haven at last, The "prairie schooner" her anchor cast-Lay at her moorings just before The little log cabin's open door; While, freed from the yoke, the cattle pass To their ev'ning feast in the tender grass; And the household goods, a meagre store, Lie scattered about on the puncheon floor; Water, anon, from the spring is brought, And an armful of seasoned fuel sought Wherewith to kindle a blazing fire, And the yellow flames rise high, and higher In the chimney's throat, and the black pot swings On the long, dark crane, and the tea-kettle sings Its cheery song. And the bright young wife Begins the work of her frontier life; Spreads the board for her plain repast, And when the darkness shuts in at last, Weary and drowsy, repairs to her rest-The queen of a home in the glorious West!

Brightly the morn of the morrow broke In the rosy East, and the twain awoke, And gazed without on the new, strange land-Bright and beautiful, broad and grand! And the wide expanse of the flow'r-gem'd sod Seemed fair as the garden where Adam trod, When he and Eve, the primal pair, Went into the apple-business there. Clear, in the forest near by, they heard Song of sparrow and brown mocking bird; Chirp of robin, and twitter of wren, And a boisterous bob-o-link, now and then, Caroling, chorusing, going it strong, And flooding the air with a torrent of song. They breathed the sweet odors wafted up From many a blossom's honey cup; Saw that the sky was cloudless and blue, Saw that the silver, scintillant dew Had strung its rosary, bead by bead, On grass-blade, floweret, bush and weed, Brighter than diamonds. But, listen! these Were only something to cheer and please— Were only the blessings, goodly and fair, That came just ahead of trouble and care. Winter was hurrying on apace; Work was needed all over the place— Work was needed to make their home Snug and warm, ere the storms should come. Stables and sheds to shelter the stock-Though little their wealth in herd or flock. And so the settler labored away. Made long ricks of the prairie hay, Hauled huge logs for the winter fire, Toiled with an energy naught could tire; And his good wife, though often alone, Never was heard to murmur or moan, Or sigh for a brighter, happier lot, Or a fairer home than the log-built cot. Their nearest neighbor was miles away, And seldom a stranger chanced to stray To the cabin door, who might require Rest, and shelter, and food, and fire; But if he came—Ah! who can doubt?— He found the latch-string always out, And a welcome within from the youthful pair, And old-time hospitality there. Even the red-skins prowling around Only kindness and friendship found.

Swiftly the Autumn with woods aflame With red leaves went, and the Winter came. Seldom the wife and her husband heard From friends in the far-off East a word. Thus the long, cold Winter was passed, And the cheerful Spring returned at last; The song-birds caroled on bush and bough, And the man went forth with team and plow; Traced dark lines in the prairie mould. For the Summer to print in letters of gold; And, up with the sun, in the glorious morn, He scattered the wheat, and planted the corn. And the harvest came, though the yield was small, And the bearded wheat was garnered all, And the corn grew ripe and was gathered in, And safely sheltered in crib and bin. The settler thrives, and his cattle increase, His wealth grows larger in flock and fleece, In spite of the lost cow gone astray,


And the hungry wolves that sometimes prey Upon the sheep. And other men come And build their cabins, and make their homes. High from their chimneys the smoke-wreaths rise, Blue, to blend with the blue of the skies, In sight of the little log-cabin; but still, It was miles and miles to the nearest mill; And the doctor lives so far away That the patient got well, the old folks say, Before he could come, with his powder and pills, And his saddle-bags—from over the hills.

Other years in their coming brought Growth and wealth as the settlers wrought— Blessings and comforts, and babies came, Each year adding another name Of daughter or son, to the family roll. The boys were rugged in body and soul, Honest and true; and the fair young girls Were precious and pure as a cluster of pearls. Fingers taper and white as wax, Eyes as blue as the bloom of the flax, Or brown, or hazel, or black as jet-Bright as the brightest you ever have met. School-houses rose, and the settlers saw The reign of social order and law; Churches were built, and sermon, and psalm, And organ peal, broke the Sabbath calm; Lawyers came, also, and politics, And demagogues, with their dirty tricks, Worming and twisting, and turning their coats, To gull the people and eatch their votes. By-and-by comes that all-conquering force, Steam, and the neigh of the iron horse, Waking the echoes wherever he goes, And making the wilderness bloom like the rose. Some of the men of that olden time Listen to-day to my idle rhyme; Some of the women who found their "sphere" In life as the wife of the Pioneer, Have met with their old-time neighbors here.

Blessings be showered on them ever and aye, As swiftly the days and the years hurry by; Honor and fortune their footsteps attend, And comfort and peace, till their pilgrimage end. These are the toilers who moulded a state! These are the heroes who triumphed o'er fate! These are the soldiers who laughed at defeat! This is the army that would not retreat! These are the crusaders, sturdy and strong, Worthy of places in story and song! These the "Old Settlers" who came to the West! Your fathers and mothers: Oh, give them the best Of all the good gifts it's yours to bestow, In the fair garden state where the broad rivers flow, And cherish and honor, in all coming years, Every name on the roll of the brave Pioneers!

After the reading of this poem, T. T. Jacobs, a settler of 1855, and a gentlemen of worth and merit, was called out for a speech, but, more poet than orator, he preferred to read a poem. This poem covered the growth and prosperity of Mount Carroll, as well as nearly all its business avocations, and was considered so applicable that a copy of it was requested to be spread upon the journals of the association.

After the reading of this poem, Mr. Monroe Bailey was called out, and,



E Millard CO.SUPT. SCHOOLS LANARK



instead of making a speech, gave a description of the farming implements in use when he came here, in 1838, as compared with the farm machinery of 1875; soon after which the meeting adjourned until the first Thursday in

September, 1876.

Third Annual Meeting.—The third annual meeting of the Old Settlers of Carroll County was held on Thursday, September 7, 1876. Like those which had preceded it, this meeting was held on the fair grounds, which had been put in order for the occasion by Mr. Wm. J. Pierce, the superintendent of the fair grounds. At two o'clock in the afternoon, Samuel Preston, secretary of the association, called the meeting to order, and said:

Fellow Citizens and Old Settlers—Since our last meeting, death has entered our ranks and taken away our chief head, our president, Luther II. Bowen. Although he needed but a few more months to fill up the measure of years allotted to man on earth, yet when he met with us one year ago, moving about with his usual elastic steps, little did we think—little did he think—it would be the last time he would meet with us. I have here a biographical sketch of his life, prepared by some of his immediate friends in Savanna, and when we are duly organized, and at the proper time, if desired, the secretary will read it to you.

By a provision of the constitution, the association, in the absence of the president, must select from among the vice presidents one to serve as president. Please nominate

some one to fill the position made vacant by death.

Mr. Munroe Bailey nominated D. McKay, who was duly chosen to the position. On taking the chair, Mr. McKay paid a handsome tribute of respect to the virtue, worth, intelligence and enterprise of the association's deceased president, when the regular order of business was taken up.

Mr. Munroe Bailey called for the reading of the names of the Old Settlers to see who else had died during the year. This reading elicited the fact that Henry L. Atherton, of the male members, and Mrs. John Kinney and Mrs. John O'Neal, of the female members of the association had passed away since the last meeting.

The reading of the biographical sketch of the life of Luther H. Bowen was then called for and ordered to be spread upon the minutes, after which the reports of seven of the vice presidents of the early incidents in their

several townships were presented and ordered to be recorded.

Treasurer's Report.—Nelson Fletcher, treasurer of the association, presented an itemized statement of money received and paid out, as follows:

Cash on hand at last meeting	\$5	85	
Cash received	17	7589	23 60
Amount paid out		~	20 75
		-	
Amount on hand		9	82 85

The association then proceeded to the election of officers for the ensuing year, after which the meeting adjourned until the first Thursday in Septem ber, 1877.

FOURTH ANNUAL MEETING.—September 13, 1877, the association met in the Fine Art Hall on the fair grounds, and was called to order by the president, D. McKay, Esq., at whose request Rev. George S. Young engaged the assembly in prayer.

At this meeting the treasurer's report was submitted, showing the

following statement:

Amount received	\$20 25 16 55
Balance on hand	\$3.70

A reading of the names of the Old Settlers elicited the fact that Dr. John L. Hostetter had died since the last meeting, and death's mark was affixed opposite his name.

Upon the announcement of this fact, D. W. Dame was called upon and paid a very complimentary eulogy to the many good qualities of the

deceased.

The afternoon exercises opened with a song by the glee club, entitled

the "Prairie Land," which was happily rendered.

A paper on the trials of pioneer settlers, based upon the experiences of Mrs. Nancy Bennett, of York Township, and written by that lady herself, and covering her residence at Grand de Teur, Ogle County, in 1834 and 1835, was read and ordered to be recorded.

Speeches were made by Hon. D. W. Dame, of Rock Creek; Joseph Cushman, Esq., of York, and Rev. Mr. Young, the latter of whom said that "he had attended old settlers' meetings in other counties in the Northwest, but had come to the conclusion, after a three years' residence in Carroll County, that it was the very centre of the Northwest, and that the Northwest was the centre of civilization." He paid a graceful tribute to labor and capital, saying there should be no war between them—that the same door was open for the laborer to become a capitalist to-day as when the pioneers who sat before him commenced converting these prairies and forests into capital, and where they had become rich, respected and happy.

Secretary Preston stated (by request) that in February, 1836, his father and himself made a claim in Mount Carroll Township, and that on the 20th of December following, while moving the family up from near Princeton, Bureau County, with ox teams, they encountered the most sudden and severe change from warm rain to exceeding cold that ever swept over the State of Illinois. The historian of Sangamon County had chronicled it as the "Great Storm." He gave a very vivid description of the families' sufferings from the sudden change in the temperature of the atmosphere, as well as of the sufferings of the first settlers hereabouts in early times from fever, ague, etc.

The election of officers followed in order, after which Samuel Preston, Monroe Bailey, Joseph Cushman, D. W. Dame and Simon Greenleaf were appointed a committee to revise the constitution, with instructions to report at the next meeting. The meeting then adjourned subject to the call of

the executive committee.

When the fifth annual meeting of the Old Settlers' Association of Carroll County shall have met and organized, it will be the duty of its presiding officer to announce the sudden and sad death of another one of their members—Captain David Becker, who died on the evening of the 26th of December, 1877, the particulars of which are gathered from the Carroll County *Herald* of the 28th December:

Yesterday morning our city was startled by the intelligence that the lifeless body of Captain David Becker had been found in the street, in the eastern suburb of the city, at a late hour Wednesday night.

The circumstances of his death are somewhat clouded in uncertainty, but so far as

known, they are detailed below:

Wednesday afternoon the deceased went to his home from the city about four o'clock, and soon after ate quite a hearty supper. When he arose from the table he told his wife that he was going to hunt his cow, and that he would return soon. This was about five o'clock. He did not return, and his absence at dark alarmed his family, who went to Mr. Joseph Forbes, late business partner of the deceased, and told him of their fears, and he at once commenced to search for him, but being unable to find him, he came to the home of Capt.

E. T. E. Becker, on Clay Street, and informed him of the fears entertained concerning his father. The son, accompanied by several others, joined in the search, but it was not until half-past ten o'clock, after a large number of men and boys had continued looking for him for some hours, that the lifeless body of the old gentleman was found lying near the residence of Adam Nelson, at the corner of Broad and Halderman Streets, only two or three blocks away from his own home. The body was discovered by some boys. Dr. G. R. Moore and Sheriff' Sutton were the first men upon the spot. Dr. Moore tells us that the body was prostrate upon the ground, face downwards, the forehead and upper part of the face slightly imbedded in the mud, and the limbs drawn up under the body as though deceased had settled down while reaching to the fence for support. From appearances it is judged that he had expired instantly without a struggle. The body was cold and stiff, and had probably laid from four to five hours. The remains were taken up and removed to the late home of the deceased and tenderly prepared for burial. For some time back, deceased had complained of dizzy spells, and had been gradually failing in health, but as he kept about his usual duties his condition excited no alarm in the minds of his friends. Medical men are of the opinion that the cause of his sudden death was rupture of the heart, which was brought about by fatty degeneration of that organ.

Captain David Becker was the first white settler in Rock Creek Township, where he settled about 1844, and made a claim of the land now owned by Daniel Belding, and was the first postmaster in that township. He lived there until 1850, when he removed to Salem Township, and remained there until 1866, when he sold out his farm interests and moved to Mount Carroll. His funeral obsequies took place Friday, December 28, 1877, from the Mount Carroll M. E. Church, where an appropriate sermon was preached by Rev. D. M. Reed, of Rockford.

One by one the "Old Settlers" are going home, but their lives here have been such as to warrant the belief that they go to a haven of rest and everlasting happiness beyond the skies—the sure reward of well-spent,

honest, useful lives.

Many others yet remain, nearly all of whom are surrounded with homes of comfort and contentment, the accumulations of their own industries and economy. The prairie and forest wilds long since gave way before their well-directed energies and industries. Many of them saw the last of the native red men as they disappeared silently and sadly towards the setting sun. On their favorite camping places they have seen villages, towns and cities, schools, colleges and churches spring up as if by the touch of magic. In the midst of these accumulating accomplishments, these patriarchal pioneers have grown in the respect and confidence of increasing population until they have come to be regarded as very fathers and mothers. Soon, however, in the very nature of things, they, too, will be called to join the immortal throng on the happy shores of the eternal beyond for which they are ready and waiting.

# SWAMP LANDS.

PREPARED BY HON. JAMES H. SHAW.

The history of the county in connection with its swamp and overflowed lands is a matter of a good deal of interest in any general resume of

county affairs.

In September, 1850, the Congress of the United States passed an act to enable the State of Arkansas, and other states having these lands, to drain and reclaim the same. Lists and plats were to be made out from the government surveys, and transmitted to the respective governors of the states, in which the lands were situated; and upon the request of the governors patents were to issue to the states. The act contained a pro-

viso that the proceeds of the sale of these lands should be applied to reclaiming them by means of ditches and drains. The courts, however, subsequently held that this proviso only amounted to a wish expressed on the part of Congress, and did not affect the validity of the grant. They further held that the act itself, when the proper selections had been made under it, and plats and lists sent to the governors, and patents issued on their requests, passed an absolute fee simple title to the states, and left their legislatures to dispose of the lands, or the funds arising from their sale, exactly as they saw fit, untrammelled by any condition in the original grant.

The legislature of this state, by an act passed in 1852, granted these lands to the respective counties in which they were located, for the purpose of reclaiming them by making ditches and drains, with certain options on the part of the purchasers to pay the purchase money in labor, to be expended in making these ditches and drains. The balance of the lands, after so reclaiming them, were apportioned to the townships, for the benefit of schools and roads and bridges. This part of the law was modified in 1854 to some extent. Still the policy was a drainage of the lands; and all the machinery supposed to be necessary to carry it out to a successful ter-

mination was set in motion and kept up.

Under these acts it became the duty of the auditor of state to certify to the counties a list of the swamp and overflowed lands within their borders. These lists were to be recorded in the offices of the county clerks. Certified copies of such lists were made evidence of title; and vested in the counties an absolute title to the lands described in them. In this way the ownership of the swamp lands passed to the respective counties. These lists became chains of title with the same force and effect as patents for school lands.

The drainage policy, however, did not work to the satisfaction of the people; and various amendatory acts were passed, mostly local in their nature, and applicable to particular counties. At length, in 1859, the proceeds arising from the sale of these lands were made subject to the disposition of the various county courts, in such manner as the county authorities saw fit to indicate. In this way the proceeds of these sales passed into the county treasuries, and became a part of the general funds. The original policy in regard to these lands became entirely changed; and attempts to question the power of the legislature to make this change have repeatedly been made, and always failed. Judicial decisions have at length settled and laid the controversy at rest.

The number of acres of these swamp lands, patented by the United States to the State of Illinois, under the act of 1850, and granted by the state to the County of Carroll by the act of the legislature of 1852, was, in round

numbers, 9,110 acres.

For a number of years after the act of 1852, the policy of this county was to sell her swamp lands, and turn the proceeds into the school fund. This was the disposition made of the money arising from these sales, during the administrations of Renben H. Gray and James DeWolf as school commissioners. Most of the lands were sold in the years 1854, 1855, and 1856. The school fund derived ten or twelve thousand dollars in this way. Since that the proceeds of these sales have been applied in attempts to drain the lands, and make them more valuable, and in paying expenses incident thereto. It is a fact, we believe, that the general fund of the county has never been increased from this source.

The swamp lands are situated mostly in the Towns of Savanna, York, Washington and Mount Carroll, with a few pieces scattered through some of the other towns.

In the years 1867 and 1868, this county, in connection with Whiteside County, joined in a drainage scheme, to reclaim lands lying around Willow Island Lake, and south of that body of water into the other county. It was at this time the county ditch was dug. The enterprise was a success, and some of the best farming lands in the county were thus reclaimed. The large farm of George S. Melendy, Esq., is partly made up of these reclaimed lands, and the vast corn crops he now annually raises on some of these low meadows testify to their amazing fertility.

The money realized from the sale of these reclaimed and drained swamp lands paid all the attendant expenses of the big ditch, and left a large sur-

plus. The ditch cost a little over three thousand dollars.

Encouraged by the success of this venture, the board of supervisors of the county began to agitate the question of draining the Doty or Sunfish Lake, situated partially in the Towns of York and Mount Carroll. This led to quite a controversy in the board. Outsiders also took a lively part in it. It was shown that this lake was one of the most beautiful bodies of water in Northern Illinois, full of the very best food fishes, and afforded the very best resort for all kinds of wild fowl—rendering it, in short, a perfect sportsman's paradise. One party contended that the lake was of more value to the citizens of the county than the land after it was drained. It was even surmised that the county, after such drainage, might not obtain a title to the lands; but this essential point seems not to have been considered with proper care.

The result of the controversy was that the drainage scheme was carried. In 1871, the contract was let, and the ditch to Plum River was finished, or nearly finished, that Fall. The water was let out of the lake, at all events, late in the Fall. Some finishing work was done the next

Spring.

This drain cost, in round numbers, six thousand, six hundred dollars. About four thousand dollars of this cost was realized from the sale of the Willow Island drained lands. The balance was realized out of the sale of some lands around the Doty Lake which had been swamp lands before that body of water was drained. No money was taken from the county treasury in these enterprises, except a small amount for salaries of supervisors and some other incidental expenses.

The drainage of the Doty Lake has not proved a great success. The fall in the ditch is very slight, and a stream called Deer Creek is constantly bearing sand and flood materials into the drain. It is already partially filled, and the water, which at first was greatly reduced in the lake, is again accumulating, and in wet seasons covers most of its old bed. Unless provisions are made to keep the ditch open, it will gradually close up, and the

fish again accumulate.

An interesting litigation sprang up soon after the opening of this ditch. As soon as the county commenced selling the reclaimed lands around this body of water, the adjoining land owners, acting under legal advice, began to claim the new-made lands. They were advised that the lands made by the recession of the waters did not belong to the county, but to the adjoining proprietors. Several suits were instituted against the board of supervisors to test this interesting question. Two of these cases were at length

brought to trial, at the January term, A.D. 1876, of the Carroll County Circuit Court. The cases were argued with learning and ability, and many authorities were cited.

The proof showed that the lake had been meandered when the lands were originally surveyed. Consequently no lists or plats had been returned to the Governor by the Secretary of the Interior, and no patent issued to the state for them. The anditor had certified no lists to the county clerk. No title as swamp lands had, therefore, passed to the state, nor from the state to the county. The principle of accretion was held to apply to these receding waters, at least to the extent of permitting adjoining land owners to fill out their governmental subdivisions. This, when done, took all the land made by the partial drainage of the lake.

Judge Heaton's decision was rendered, after careful examination, and was considered so sound and well backed by the authorities, that the attorney for the county did not advise an appeal to the Supreme Court; and the

controversy seems now to be settled.

#### CRIMINAL MENTION.

## PREPARED BY VOLNEY ARMOUR, ESQ.

The Mathews Case.—The first murder case that appears upon the docket of the Carroll County Circuit Court is that of The People vs. James Mathews, on change of venue from Jo Daviess County. It was first docketed for the October term, 1841. At the October term, 1842, the indictment was dismissed for want of witnesses.

The next was an indictment for murder vs. Thomas J. Standifer and Samuel Thompson Wheeler (also on a change of venue from Jo Daviess County), docketed at the October term, 1843. Wheeler was tried and acquitted, October 14, 1843. Standifer died on the 20th day of October, of the same year.

In 1845, John Baxter, indicted with John Long *et al.*, in Rock Island, for murder, took a change of venue to Carroll County. The case, however,

was sent back to Rock Island County, by agreement of parties.

In 1846, James Monnie *alias* Jake Monie, was indicted for murder in Jo Daviess County. This venue was changed to Carroll, but was afterwards

changed to the county court of Jo Daviess County, by consent.

Jesse W. Helden was indicted, at the September term, 1851, for a murder committed in the then Village of Savanna. He was a steamboatman or raftsman, and while on shore at Savanna was attacked by a comrade. In self defence, Helden picked up a club and struck his opponent a single blow, which proved instantly fatal. The name of the man who was killed is not remembered, and we have been unable to find the indictment on file. The criminal papers belonging to the circuit clerk's office prior to about 1856 seem to be where they can not now be found—at least, the writer has been unable to find them. The following named were jurors in the Helden case: William H. Hawk, Morris Saxton, Michael Siser, William Owings, John B. Christian, Daniel R. Christian, Simeon Johnson, Ransom Wilson, George W. Knox, Peter Hagaman, Elijah Bailey and Daniel Forney. The trial was had September 27, 1851, and on the same day was concluded, with a verdict of not guilty.

The Dorsey Case.—The first murder trial in the county, where the murder was committed in the county, was that of Edward J. Dorsey. He

was tried at the March term of the Carroll County Circuit Court, 1859. Hon. John V. Eustace, judge, presiding; Robert C. Burchell, state's attorney; Adam Nase, sheriff, and Volney Armour, clerk. Dorsey was indicted at the October term of this court, 1858, for the murder of one \_\_\_\_\_, a deck hand on a Mississippi River steamboat. Dorsey assaulted the deceased when the boat was just above Savanna, hitting him several blows on the head with brass knuckles. The injured man left the steamboat at Savanna, and made his way down in the neighborhood of Albert Steadman. Here he was found, dead or dving, near a straw stack. After death, a post-mortem examination was made by Dr. Edward C. Cochran, of Savanna, who used a saw borrowed from a wagon shop in Savanna, to saw the skull, to open the brain to inspection at the points of injury. There was no dispute about the facts of the case, except as to whether the injury was inflicted in Iowa or Illinois, and as to whether the deceased died of injuries received at the hands of Dorsey, or from other cause. As there was a chance of a reasonable doubt whether the assault was in the east or west side of the main channel of the river, and the post-morten examination was so clearly a bungling one, and the failure to examine the other organs of the body, besides the brain, left Dorsey's lawyers a chance to contend that, for all the jury knew, the deceased might have come to his death from other causes than the injury produced by Dorsey. It is enough to say that the surgeon gained no reputation in that post-mortem case. It served, however, to show his ignorance of his profession, and he soon sought other business for a living.

Dorsey was defended by W. E. Leffingwell, of Lyons, Iowa; Wailington Weigley, of Galena, Ill., and Hon. William T. Miller, then of Carroll County. Dorsey was acquitted. The river men furnished the money for Dorsey's defence. A Rock Island woman, of more than doubtful character, was imported to act the part of Dorsey's wife. She personated that character well, and at the close of the trial, Col. B. R. Frohock, one of the acquitting jurors, had Dorsey and his supposed wife to supper with him,

and treated them in royal style.

Charles Slowey and Mary J. Ramsey Cases.—At the March term, 1860, Charles Slowey was indicted for the murder of a fellow-Irishman, named Welch; and Mary Jane Ramsey, a colored girl, was indicted for the

murder of an infant child of John Shirk.

Slowey had been for some time engaged in mining for lead ore, with his victim as a partner. They had sunk two shafts near their shanty, about two miles west of Mount Carroll, had taken out some ore, and had a prospect of getting more. At this time they both got on a drunken spree, and a few days thereafter the victim was found dead in one of the shafts. Investigation showed plainly that death was not the result of accident or suicide, as the death wound was evidently inflicted by a miner's pick. After a postmortem examination by Dr. B. P. Miller and Dr. John L. Hostetter, Slowey was arrested and committed for the murder, and indicted, as above stated. The case was continued to the September term, 1860, of the Circuit Court, when a change of venue was taken to Ogle County. He was tried in the Winter or Spring of the next year, at Oregon, and convicted of murder in the first degree. The Court, Judge Eustace, for some reason, having granted a new trial, the people accepted the proposition of William T. Miller, Slowey's counsel—Slowey to plead guilty to manslaughter, and a sentence to the penitentiary for life. This was accordingly done. Slowey died a few weeks after getting to the penitentiary, the information being that his brain was badly diseased. The general impression, however, came to prevail that his disease of the brain was the result of cold head-baths, employed

as punishment for breach of discipline.

Mary Jane Ramsey's trial was the first trial that took place in the present court house. It had not yet been seated, or furnished in any manner, and the space between the raised platform and the main floor was open. Such conveniences as could be readily improvised were arranged, and on Saturday, the 10th day of March, 1860, the trial commenced. R. C. Burchell represented the people, and Martin P. Sweet and William T. Miller appeared for the defendant.

The girl, who was about a half idiot, in order to avoid taking eare of the child, which was peevish, hunted up some strychnine that Shirk had left over after the Spring's gopher poisoning, and fed it to the child. She acknowledged what she had done, and it was discovered where she had placed the tin cup in which she had mixed the poison previous to administering it.

The learned counsel's defence of the prisoner was that the defendant was so low in the scale of intelligence that she was not responsible for her criminal aets—in other words, that she did not know right from wrong. The soft-hearted jury came to the same conclusion, after the eloquent appeals of counsel. I have listened to many eloquent speeches in murder cases, by the counsel of defendants, but I think I never listened to a more eloquent speech than that delivered by Martin P. Sweet in his defence of that poor, black, ignorant, imbruted, despised girl. He pictured the wrongs of her race, and her ignorance, and concluded by claiming that the Shirk family were, in a measure, responsible for their great sorrow by their neglect to properly look after the welfare of the girl, who had been reared in their family. There were several democrats on the jury, but politics had no influence in shaping the minds of that jury. They were either swayed by Sweet's eloquence, or the influence of the counsel, Miller, who was a democrat of the strictest faith. The girl was but about thirteen years of age at the time she committed the crime. The names of the jury in that case were: Benj. R. Frohoek, Luther H. Bowen, Jabez S. Bush, Leonard Hall, James R. Howell, Peter Holman, Joseph C. Christian, Franklin Sisler, republicans; John Johnston, Jr., Seymour Downs, Hiram S. Palmer, democrats, and Martin Eshelman, of no politics, perhaps.

Pease Case.—In the year 1868, Warren S. Pease was indicted, at the October term of the Circuit Court, for manslaughter, for the killing of one

Amos L. Zuek.

Zuck had insulted a daughter of Pease, and, incensed at the fact, Pease had sought an encounter with him, and having met him just after getting off the cars at Thomson, Pease struck him with his fist. The blow, in consequence of the diseased condition of Zuck's skull, proved instantly fatal. No person ever supposed that Pease intended to do more than give Zuck a deserved whipping. The jury very readily pronounced a verdict of not guilty—a verdict with which the whole population of the county was satisfied.

Goddard Case.—At the March term, 1869, Adaline Goddard was indicted for the murder of a Miss Cole. It was an unprovoked, brutal murder. It occurred at the barn on the premises now owned and occupied by George Pope, Esq., in York Township. The girl being at the barn for some purpose, Mrs. Goddard followed her there with a butcher knife, and

plunged it to her heart. A change of venue was taken to Whiteside County. Hon. David McCartney, state's attorney, tried the ease for the people. W. E. Leftingwell and William T. Miller, two of the attorneys in the Dorsey ease, defended. At the first trial, the jury found her guilty of manslaughter, and sentenced her to the penitentiary for four years. Judge Heaton, presiding, had instructed the jury, for the people, that if the jury believed, from the evidence, that any one of the defendant's witnesses had sworn falsely any material fact, they were at liberty to disregard the whole of such witness' evidence; that the maxim of the law was—"False in one thing, false in all things." After the trial and conviction, the court's attention was called to a decision of the supreme court, just announced, holding that such an instruction was in error unless it was accompanied with the qualification, after the word evidence, "unless corroborated by other evidence which the jury does believe." The rule announced by Judge Heaton has always been the rule in England, and, I think, in all of the states up to that time. Most of our lawyers consider the qualification senseless, for, if rightly considered, it leaves the matter just as it stood before. If a false witness is corroborated by a truthful witness, you do not have any more faith in the fact sworn to by the truthful witness because the false witness has also sworn to it; you believe it because the truthful witness says so, and not because a false witness is corroborated. The result of this decision was a new trial for the murderess. At the next trial, twelve fools said, under their oaths: "We, the jury, find the defendant, Adaline Goddard, not guilty." If any or many of the jury who pronounced that verdict of not guilty had fallen by similar means, few acquainted with the circumstances of the murder mentioned could have said otherwise than that the doom was in some measure merited.

O'Neil Case.—The latest trial was that of Joseph O'Neil and Thomas O'Neil, indicted in the County of Whiteside, for the murder of one—Rexford, in September or October, 1872. The murder occurred at the house on the island below Fulton, in Whiteside County. Joe O'Neil was the principal, and Thomas, who is a dwarf, was accessory before and after the fact. A change of venue brought the case to Carroll County, and it was tried at the April Term of the Circuit Court, 1873. The crime grew out of jealousy. On the day of the murder, the O'Neils took a boat at the island and went over to Clinton, Iowa, and brought Rexford back to the island, under the pretense that he was needed there to do some painting, which, perhaps, was the fact. Rexford had just commenced work, when Joe O'Neil assaulted him with a piece of board, and literally knocked his brains out. The circumstances of the murder were of the most brutal and

heartless character, and produced a great excitement in the vicinity.

The case was prosecuted by V. Armour, state's attorney for Carroll County, and D. McCartney, state's attorney of Whiteside County. The defence was conducted by E. F. Dutcher, of Ogle County, by appointment of the court. The proof of the murder was clear and certain. The only show of the defence was to claim that the brutality of the crime, in its manner of perpetration, showed the defendant such a moral monster that it was sufficient of itself to establish insanity—that no sane man could become so brutal.

The jury in this case was made of sterner stuff than some of the prior juries of which we have spoken. They found both defendants guilty. Joe's punishment was to be hanging, and Tommy's fifteen years in the peniter-

tiary. Tommy got a new trial, and the next jury gave him fourteen years. Joe was sentenced by Judge Heaton, to be hanged by the neck until dead, on May 16, 1873, on which day, Sheriff George P. Sutton carried the sentence into effect. The gallows was erected between two poplar trees, north of the court house. Joe was prepared for the occasion by three Catholic priests. No visible injury was done to either of the poplar trees spoken of, but neither of them leaved out that season, and, becoming apparently dead, they were cut down and removed. Though several of that kind of trees were growing upon the court house square at the time, none others have since died or shown symptoms of decay. Judge Patch says they were cursed by the priests. Since the killing of these trees, the writer has seen a similar circumstance published as to trees near some other place of execution. While the writer has no faith in the notion that the trees died by reason of the tragedy enacted at their sides, he is willing any religionists should conjure up any reasons they may choose. The writer's own theory, however, is that the severe frosts of the preceding Winter had impaired the vitality of the trees, situated, as they were, on the cold north side of the court house, and hence they were backward in putting forth their foliage; that the opinion that they were dead was not well founded, and it would have been so demonstrated if they had been left standing a few weeks longer.

Every person entitled under the law to witness the execution, did so, except V. Armour, Esq., state's attorney of Carroll County. He refused to witness the horrible spectacle, his presence being unnecessary, so far as the legality of the proceeding was concerned. O'Neil's neck was broken at the base of the skull by the fall, so that his death must have been painless. His remains were taken to Clinton, Iowa, that same day, by wagon, and interred at that place.

This was the only case in which the death penalty was inflicted in the history of the county, from the time it was organized, in May, 1839, to January 1, 1878.

# EDUCATIONAL.

The first schools taught in Carroll County were private or subscription schools. Their accommodations, as may readily be supposed, were not good. Sometimes they were taught in small, round log houses, erected for the purpose. Stoves and such heating apparatus as are in use now were unknown. A mud and stick chimney in one end of the building, with earthen hearth, and a fire-place wide enough and deep enough to take in a four feet back log, and smaller wood to match, served for warming purposes in Winter and a kind of conservatory in Summer. For windows, part of a log was cut out in either side, and may be a few panes of eight-by-ten glass set in, or, just as likely as not, the aperture would be covered over with greased paper. Writing benches were made of wide planks, or may be puncheons, resting on pins or arms driven into two-inch auger-holes bored into the logs beneath the windows. Seats were made out of thick plank or puncheons. Flooring was made of the same kind of stuff. Every thing was rude and plain, but many of America's great men have gone out from just such school houses to grapple with the world and make

names for themselves, and names that come to be an honor to their country. Among these might be named Abraham Lincoln, America's martyred president, and one of the noblest men ever known to the world's history. In other cases, private rooms and parts of private houses were utilized as

school houses, but the furniture was just as plain.

But all these things are changed now. A log school house in Illinois is a rarity. Their places are filled with handsome frame or brick structures. The rude furniture has also given way, and the old school books—the "Popular Reader," the "English Reader" (the best school reader ever known in American schools), and "Webster's Elementary Spelling Book"are superseded by others of greater pretensions. The old spelling classes and spelling matches have followed the old school houses, until they are remembered only in name. Of her school system, Illinois can justly boast. It is a pride and a credit to the adopted home of the great men the great state has sent out as rulers and representative men—men like Lincoln, Douglas, Grant, Shields, Lovejov, Yates, Washburne, Drummond, and hundreds of others whose names are as familiar abroad as they are in the histories of the counties and neighborhoods where once they lived. While the state has extended such fostering care to the interests of education, the several counties have been no less zealous and watchful in the management of this vital interest. And Carroll County forms no exception to the rule. The school houses and their furnishings are in full keeping with the spirit of the law that provides for their maintenance and support. The teachers rank high among the other thousands of teachers in the state, and the several county superintendents, since the office of superintendent was made a part of the school system, have been chosen with especial reference to their fitness for the position.

The present superintendent is Mr. J. E. Millard, of Lanark, an educator of experience and learning. Mr. Millard is now serving his eighth year, having been first elected about 1869 or 1870. From his last report, the following facts and figures in relation to the condition of the schools under

his care are selected:

Number of males under 21 years of age	4389 4306
Total	8695
Number of males between 6 and 21 years	3089 3088
Total	
Number of school districts	112
Number of male pupils enrolled	2730 2600
Total	5330
Number of male teachers employed	92 123
Total	215

Grand total number of days' attendance, 438,848, being equal in school time (i. e., nine months of four weeks each and five days to a week) to 2,438 years and eight days.

Highest monthly	wares	naid	to an	v male te	acher		\$135	00
Highest monthly Highest " Lowest "	""	Pare	66 G	female	"	 	60	
Lowest "	66	66		male			25	
Lowest	6.6	6.6	ee ee	female			16	
Average "	4.6	6.6	66 66	male te	achers		42	
Average "	46	66	66 66	female	6.	 	30	
Value of school l	ibrarie	S				 	2.143	
Total receipts du	ring th	e vear	,			 	72,730	
Total expenditure	es durii	ag the	e ven	г		 	58,407	
Balance in hands	s of tre	asure	rs			 	14,322	79
Estimated value Estimated "	of sch	ool pi	oper	ty		 	119,618	00
Estimated "	44 44	ar	para	tus		 	1,786	00
Principal of tow.	nship f	und.l				 	66,056	66
Principal of cou	nty fur	ıd				 	15,037	87
NT 1 0 11					,			
Number of appli	cants 1	or cer	ппса	tes examu	ned	 		.44
Number of first g	rrade c	ertific	ates	granted		 		8
Number of secon	d grad	e cert	ificat	es grante	1	 		69
							-	
Total numbe	r of ce	rtifica	tes g	ranted		 		77
Number of appli								
ramper or appu	.cants 1	ejecte	u			 		01

During the eight years that Mr. Millard has been superintendent, twenty-five new school buildings have been erected in the county, costing from \$700 to \$20,000 each. These have all been seated with modern improved seats, and many of the old buildings have been seated in like manner. These improvements, and the higher grade to which the schools have attained, are largely due to the interest which has been awakened on the subject of education by the holding of meetings in various localities of the county by the superintendent calling the citizens together to listen to suggestions and discuss educational matters, as well as by holding institutes and the hearty co-operation of teachers, etc. The first county convention of school officers ever held in the state was called by Mr. Millard, at Mount Carroll, in 1871, and was the inauguration of similar conventions throughout the state.

A county paper thus speaks of the efficiency and industry of Mr. Millard as a school superintendent:

Mr. Millard is and always has been held in the highest estimation by the citizens of our township as a thorough, accommodating and efficient officer. He has visited our schools much more than we could expect. He has criticized, made suggestions, and assisted our schools, so that Salem Township now, in educational facilities, stands second to none in the county.

#### COUNTY SUNDAY SCHOOL ASSOCIATION.

A county Sunday-school association was organized at Mount Carroll, in May, 1876, through the efforts of Rev. —— Terrell, of Chicago. Several meetings of the association have been held, and much interest has been awakened in the cause of Sunday-schools through their influence. Association

ation meets semi-annually, in May and October.

The following are the officers of the association: President, J. E. Millard, Lanark; Secretary, S. C. Cotton, Mount Carroll; Treasurer, S. H. Puterbaugh, Shannon; Vice Presidents: R. M. Cook, Shannon; Rev. R. L. Chitty, Cherry Grove; William R. Laird, Freedom; W. E. Hall, Woodland; Rev. C. H. Mitchell, Washington; Simon Greenleaf, Savanna; James Hallett, Mount Carroll; John Mackay, Salem; Charles A. Mastin, Rock Creek; William Fleisher, Lima; Rev. Fisher Allison, Elkhorn Grove; W. O. Millard, Wysox; Elijah Bailey, York; ———, Fair Haven.

# RAILROAD HISTORY.

BY D. W. DAME, LANARK.

The Savanna Branch Railroad Company was organized under the provisions of an act of the legislature of the State of Illinois, and approved by the governor of said state, on the fifth day of November, A.D. 1849, and entitled "An Act to provide for a General System of Railroad Incorporations," and a further "Act supplement to the aforesaid act," approved Nov. 6, A.D. 1849—with articles of association adopted at Savanna, Illinois, the 21st day of January, A.D. 1851, and filed in the office of the secretary of state, according to the provisions of the aforementioned acts.

The western terminus of said road is to be at Savanna, Carroll County, Illinois, on the bank of the Mississippi River, and to go thence in an easterly direction, by the best and most practicable route, through a part of the Counties of Carroll and Stephenson, and to intersect the Chicago & Galcha Union Railroad at some point in Stephenson County, not exceeding fifteen miles from the town of Freeport. The capital stock of said company shall be \$300,000, with the privilege of increasing the same to \$600,000.

First Board of Directors—Linther H. Bowen, John B. Rhodes, Porter Sargent, Nathaniel Halderman, David Emmert, Henry Smith, Monroe

Bailey, Norman D. French, and Enoch A. Wood.

Elias Woodruff, Cyrus Kellogg, John L. Hostetter, John A. Melendy, and Reuben W. Brush, shall be commissioners for receiving subscriptions

to the capital stock of said Savanna Branch Railroad Company.

The Racine & Mississippi Railroad Company was organized under the laws of the State of Wisconsin by an act entitled "An Act to Incorporate the Racine, Janesville & Mississippi Railroad Company." Approved April 17, 1852. The route of the road to be located and constructed from the City of Racine, in the State of Wisconsin, via the Village of Janesville, to the Mississippi River.

By an act of the legislature of the State of Wisconsin, approved March 19, 1853, the Racine, Janesville & Mississippi Railroad Company

was authorized to construct their road in divisions.

By an act of the legislature of the State of Wisconsin, approved June 27, 1853, the Racine, Janesville & Mississippi Railroad Company was authorized to build a branch railroad from the main line of said road, at any point west of Fox River and Beloit, and, also, to connect said railroad and operate the same with other railroads, and consolidate the capital stock of the said company with the capital stock of any railroad company with which the road of the said companies shall intersect.

By an act of the legislature of the State of Wisconsin, approved July 9, 1853, the Racine, Janesville & Mississippi Railroad Company are hereby authorized to connect their railroad at Beloit with any railroad or branch railroad in the State of Illinois; and shall, also, have power to consolidate the capital stock of said Racine, Janesville & Mississippi Railroad Company with the capital stock of any such road, now or hereafter chartered by the State of Illinois with which said company may connect at Beloit.

By an act of the legislature of the State of Wisconsin, approved March 31, 1855, the name of the Racine, Janesville & Mississippi Railroad Company was changed to that of the "Racine & Mississippi Railroad

Company."

The legislature of the State of Wisconsin passed an act, and approved April 1, 1863, to facilitate and authenticate the formation of a corporation by the purchasers or future owners of the Racine & Mississippi Railroad Company, and provided that said new corporation, when so organized, shall have full power to consolidate their capital stock with that of the Racine & Mississippi Railroad Company, in the State of Illinois, or its successors, or that of the Northern Illinois Railroad Company, or both, and thereby to form a new company.

## THE ROCKTON & FREEPORT RAILROAD COMPANY.

By an act of the legislature of the State of Illinois, entitled "An Act to Incorporate the Rockton & Freeport Railroad Company," approved Feb. 10, 1853, the said company was authorized and empowered to locate and operate a railroad from a point on the north line of the County of Winnebago, through the Village of Rockton to the Village of Freeport, in

the County of Stephenson.

An act passed by the legislature of the State of Illinois, entitled "An Act to enable railroad companies and plank-road companies to consolidate their stock," approved Feb. 28, 1854, provided: That all railroad companies and plank-road companies now organized, or hereafter to be organized, which now have or hereafter may have their termini fixed by law, whenever their said road or roads intersect by continuous lines, be, and the same are hereby, authorized and empowered to consolidate their property and stock with each other, and to consolidate with companies out of this state whenever their lines connect with the lines of such companies out of this state.

By act of the legislature of the State of Illinois, entitled "An Act to amend an Act to incorporate the Rockton & Freeport Railroad Company," approved Feb., 1853, provides "that the name and style of the Rockton & Freeport Railroad Company be, and the same is, hereby changed to that of the 'Racine & Mississippi Railroad Company.'" Approved Feb. 14, 1855.

By act of the legislature of the State of Illinois, entitled "An Act to amend an act entitled 'An Act to authorize the construction of the Savanna Branch Railroad," passed Feb. 12, 1851, provides "that the time for expending ten per cent of the capital stock upon the Savanna Branch

Railroad be, and the same is, hereby extended three years.

By act of the legislature of the State of Illinois, entitled "An Act to amend an act entitled 'An Act to amend an act to incorporate the Rockton & Freeport Railroad Company, confirming the consolidation of the Savanna Branch Railroad Company with the Racine & Mississippi Railroad Company, and for other purposes," provides that the name and style of the Savanna Branch Railroad Company be, and the same is, hereby changed to that of the "Racine & Mississippi Railroad Company." Approved Feb. 14, 1857.

# NORTHERN ILLINOIS RAILROAD.

The Northern Illinois Railroad Company was organized under a charter granted by the legislature of the State of Illinois, passed and approved February 24, 1859.

The said company thereby authorized and empowered to locate, and fully to finish and maintain a railroad, commencing at a point on the north line of the County of Winnebago, at or within one mile from its

intersection with Rock River; thence by the way of Freeport, in the County of Stephenson; Mount Carroll, in the County of Carroll, to Sa-

vanna, on the Mississippi River, in said County of Carroll.

By an act of the legislature of the State of Illinois, passed and approved, February 21, 1863, the Northern Illinois Railroad Company, and the Racine & Mississippi Railroad Company, shall have full power to consolidate their capital stock, and also with that of any other connecting railroad, and thereby to form a new company, which consolidated company may take any name it may agree upon, and shall have all of the powers of each of the consolidated companies.

## THE MISSISSIPPI RAILROAD COMPANY.

The Mississippi Railroad Company was organized under an Act of Incorporation granted by the legislature of the State of Illinois, approved

February 15, 1865.

The said company was authorized to locate and construct and maintain a railroad from the City of Galena, in Jo Daviess County, to Rock Island, in Rock Island County, in this state. Said company has the power to unite their railroad in whole or in part, with any other railroad or railroads now constructed, or which may hereafter be constructed, either in this state or in the State of Wisconsin, coming in contact therewith.

#### PROPOSITIONS AND AGREEMENTS OF CONSOLIDATION.

At a meeting of the directors of the Rockton & Freeport Railroad Company, held in the Village of Rockton, on the 23d day of February, 1854, on motion, unanimously adopted a resolution to consolidate the capital stock, powers and franchises of this company, with capital stock of the Racine, Janesville & Mississippi Railroad Company. Articles of agreement were made and concluded this 23d day of February, 1854, by and between the Rockton & Freeport Railroad Company, and the Racine, Janesville & Mississippi Railroad Company, fully merging and consolidating the capital stock, powers, and franchises of the Rockton and Freeport Railroad Company, with the Racine, Janesville & Mississippi Railroad Company.

On the 23d day of January, 1856, articles of agreement were made and concluded by and between the Savanna Branch Railroad Company, and the Racine & Mississippi Railroad Company, merging and consolidating the capital stock owned and held by them, together with all of the powers and franchises now held by them, by virtue of their acts of incorporation.

On the 9th day of November, 1860, the sheriff of Racine County, Wisconsin, by his deed, conveyed to Morris K. Jessup, of the City of New York, the following described premises and property, to wit: The Eastern division of the railroad of the Racine & Mississippi Railroad Company, extending from the City of Racine to the City of Beloit, with all its tracks, rails, appurtenances, right of way, etc.

February 5, 1863, Circuit Court, by David Noggle, judge, ratified and

confirmed the sale made by the sheriff of Racine Co., Wisconsin.

On the 6th day of January, A. D. 1865, Morris K. Jessup, by his deed, conveyed to Richard Irvine and G. A. Thomson, all the Eastern division of the railroad of the Racine & Mississippi Railroad Company, extending from the City of Racine to the City of Beloit, with all its right of way, and all other appurtenances.

On the 13th day of April, A. D. 1865, Richard Irvine, of the City of New York, by his deed, conveyed to G. A. Thomson, of Racine, in the State of Wisconsin, all the right, title and interest which said Richard Irvine has in and to all the Eastern division of the railroad of the Racine and Mississippi Railroad Company, extending from the City of Racine to the City of Beloit.

On the 7th day of February, A. D. 1865, Henry W. Bishop, Jr., as Master in Chancery of the United States Circuit Court for the Northern District of Illinois, by his deed, conveyed to George A. Thomson all the railroad of the Racine & Mississippi Railroad Company extending from the line between the States of Wisconsin and Illinois, in the Town of Rockton, in the County of Winnebago, and the State of Illinois, to the Western termination of said road, in the Town of Savanna, in Carroll County, in said State of Illinois.

February 20, 1865, the Circuit Court of the United States for the Northern District of Illinois in Chancery ratified and confirmed the sale

made by Henry W. Bishop, Jr.

June 5, 1865, G. A. Thomson filed, in the office of the Secretary of State of the State of Wisconsin, his certificate of organization of the Western Union Railroad Company in the State of Wisconsin. Said certificate specifies as follows:

First. The name of the said corporation shall be "The Western

Union Railroad Company."

Second. The number of directors shall be thirteen.

Third. The names of the directors for the first year are herein designated as follows: Richard Irvine, Jacob S. Wetmore, S. P. Nash and R. G. Ralston, all of the City of New York; S. C. Tuckerman, Henry T. Fuller, Darwin Andrews and George A. Thomson, all of the City of Racine, Wisconsin; E. P. Barton, of Freeport, Illinois; H. A. Mills, of Mount Carroll, Illinois; D. W. Dame, of Lanark, Illinois; Wm. Shannon and Elijah Northey, of Shannon, Illinois.

June 16, A. D. 1865, G. A. Thomson filed in the office of the Secretary of State of the State of Illinois, his certificate of organization of the Western Union Railroad Company in the State of Illinois. Said certificate

specifies as follows:

First. The name of the said corporation shall be "The Western Union Railroad Company."

Second. The number of directors shall be thirteen.

Third. The names of the directors for the first year are herein designated as follows: Richard Irvine, Jacob S. Wetmore, S. P. Nash, and R. G. Ralston, all of the City of New York: S. C. Tuckerman, Henry T. Fuller, Darwin Andrews, and G. A. Thomson, all of the City of Racine, Wisconsin: E. P. Barton, of Freeport, Illinois; H. A. Mills, of Mount Carroll, Illinois; D. W. Dame, of Lanark, Illinois; Win. Shannon and

Elijah Northey, of Shannon, Illinois.

Articles of agreement made and concluded the 13th day of June A. D. 1865, by and between the Mississippi Railroad Company and the Northern Illinois Railroad Company, mutually merge and consolidate the capital stock owned and held by them, and each of them, and that the name of the company formed by this consolidation shall be "The Northern Illinois Railroad Company," and that the whole management of the affairs of such new company shall be under the management and control of a board of directors,



urs, IAMood Shimer

PRINCIPAL & PROPRIETOR OF MT CARROLL SEMINARY



consisting of the following named persons, to wit: Richard Irvine, Elijah Northey, Enoch Chamberlain, L. H. Bowen, H. A. Mills, Duncan McKay, Edward P. Barton, Wm. Shannon, D. W. Dame, G. A. Thomson, R. A.

Knapp, S. C. Tuckerman and Henry T. Fuller.

January 16, A. D. 1866, articles of agreement were made and concluded by and between "The Western Union Railroad Company, a corporation created and existing in the State of Illinois," and "The Western Union Railroad Company, a corporation created and existing in the State of Wisconsin," thereby mutually merging and consolidating the railroad and property owned and held by them, and each of them, and all the powers and franchises now held, owned and possessed by them, and each of them, and that the name of the company formed by this consolidation shall be "The Western Union Railroad Company," and that the whole management of the affairs of such new company shall be under the management and control of a board of directors, consisting of the following named persons, to wit: Richard Irvine, S. P. Nash, R. G. Ralston, Jacob S. Wetmore, Elijah Northey, H. A. Mills, Edward P. Barton, Wm. Shannon, D. W. Dame, G. A. Thomson, Darwin Andrews, S. C. Tuckerman and Henry T. Fuller.

Articles of agreement were made and concluded the 17th day of January, A. D. 1866, by and between "The Western Union Railroad Company, a corporation existing under, and by virtue of, the laws of the States of Illinois and Wisconsin," and "The Northern Illinois Railroad Company, a corporation created and existing under, and by virtue of, the laws of said State of Illinois," thereby mutually merging and consolidating the railroads and property owned and held by them, and each of them, and all the powers and franchises now held, owned and possessed by them, and each of them, and that the name of the corporation formed by this consolidation shall be "TheWestern Union Railroad Company," and that the whole management of the affairs of such new company shall be under the management and control of a board of directors, consisting of the following named persons, to wit: Richard Irvine, Jacob S. Wetmore, S. P. Nash, R. G. Ralston, S. C. Tuckerman, Henry T. Fuller, Darwin Andrews, G. A. Thomson, E. P. Barton, H. A. Mills, D. W. Dame, Wm. Shannon and Elijah Northey.

An act to authenticate and confirm the incorporation of the Western Union Railroad Company, and the consolidation thereof with certain railroad companies in Illinois, and to grant rights of transportation by water,

was passed and approved April 11, 1866.

To aid in constructing the Western Union Railroad, thus consolidated and legally perfected in its organization, farmers along the entire line from Racine to Rock Island contributed in subscriptions ranging from \$300 to \$15,000 each, for which they never received one dollar in return, many of the farmers losing their farms in consequence of encumbering them to meet the obligations thus assumed. The present management obtained possession and control of the road by direct purchase, receiving no contributions or local aid. Through the influence of this road, Carroll County has been placed on an equal footing with the other counties of the state, and has developed her resources, which are ample, as the business resources of the road for the current year, given in another place, fully testify.

With the completion of the Chicago & Pacific Railroad through to Lanark—now completed to within about 30 miles—and forming a junction there with the Western Union Road, a new era of prosperity will open before this people. Extended on to Sabula, and there uniting with the

Sabula, Ackley & Dakota Railroad, and extending on to the Missouri River, tapping the Iowa granaries, the pastures of Nebraska, and finally reaching the mineral and pine land regions of the Black Hills, by way of Yankton and the valley of the river that comes down from that district and discharges its waters into the Missouri at Brule City, and Carroll County will be on one of the great highways of the American Continent. And that consummation is only a question of time.

# MISCELLANEOUS.

#### ORIGIN OF NAMES.

Carroll County was named in honor of "Charles Carroll, of Carroll ton," one of the signers of the Declaration of American Independence. Mount Carroll was named by the commissioners who located the county seat here, in 1843. They drove the stake designating the location on the highest point of ground here, a point that had sometimes been called Baby Mountain, and christened the place Mount Carroll.

Elkhorn Grove and Elkhorn Creek take their names from the large

number of elks' horns found there when the first settlers came.

Eagle Point derives its name from an eagle's nest having been found there in early times.

Rock Creek and Rock Creek Township, from the rocky stream that

flows through that township.

Lanark was named after Lanark, Scotland, the home of the capitalists who furnished the money to aid in building the Western Union Rail Road.

Buffalo Grove, from "Nanusha," Indian for buffalo, large herds of

which grazed around there until white men drove them away.

York Township was named in honor of New York State, the nativity of many of the early settlers.

Wysox, from a town of the same name in Pennsylvania, the early home

of a number of the first settlers.

Woodland, from its forests and tangled woods.

Cherry Grove, from the wild cherry and plum trees that grow along its creek bottoms. Plum River derives its name from the same source.

Shannon Township and the Village of Shannon, from the name of the

founder of the village—William Shannon.

Savanna, from the low, grassy character of the land upon which the

village was commenced.

Straddle Creek, now Carroll Creek, derives its name from a pioneer incident. A man named Chambers, who was the first settler at Chambers' Grove, was a man of about sixty years, short and rather corpulent. At one time in early days, he was assisting some surveyors, when they came to the banks of the creek, which rises in Ogle County. When the surveyors reached it, it was small and narrow. It was necessary to cross the stream, but they didn't exactly know how to do it without wading, when Mr. Chambers remarked that he could straddle it, as short as his legs were. Some of the party offered to wager him that he could not even jump it. He did not like to take such a banter, and did straddle it—planted one foot on each bank. But he could not master the situation. He could neither go over nor come back. The banks were pretty high, and, in his struggles to right

himself, he fell sprawling into the water, much to the amusement of the party, who at once named it Straddle Creek. It was universally known to the people by that name until some of the younger ones became too refined to use the name in polite society, and they named it Carroll Creek. The

old settlers still call it Straddle Creek.

Stag's Point. When the building of the mill was first commenced here, there were no women in the party. On one occasion, there being a good fiddler among the men, they improvised a dance. The ball-room was within a cabin that stood where Sheldon's house now stands. The male dancers had males for partners. For a long time afterwards the place was known all over the country as "Stag's Point."

#### FIRSTLINGS.

From the report of the several vice presidents of the Old Settlers' Association, published in the Carroll County Mirror, September 22, 1876. we glean the following record of firstlings in their respective townships:

Report of Dr. E. Woodruff, Savanna.—A. Pierce, George and V. L.

Davidson, and Wm. Blundell were the first settlers. They settled here in

the Fall of 1828. They built the first houses.

The first orchard was planted by Aaron Pierce, on the site of his old

home on block 33 in the village of Savanna, in 1838.

E. Woodruff was the first male school teacher, as well as the first physician. He taught school in the Winter of 1837-8. Miss Hannah Fuller was the first female teacher, and taught in 1836-7.

The Methodist people built the first church edifice. It was commenced in 1848 and finished in 1849. Rev. Mr. Oliver was the pastor or circuit

rider.

The first white child born in the county was born at Savanna.

Report of L. E. Galusha, Fair Haven.—The first settlement was made on the N. E. quarter of section 15, by L. E. Galusha, December

Planted out a few fruit trees in 1845. James McMullen, the next on

the N. W. quarter of section 35.

The first school was taught in a small log house belonging to Samuel Geer, on the N. E. quarter of the N. W. quarter of section 23. Miss M. J. Healy, from Elkhorn Grove, was the teacher. The first school house was built on the S. E. quarter of section 15, in 1854.

The membership of the German Evangelical Association built the first

church, in 1864.

Report of Henry Smith, Elkhorn.—The first settlement was made on the north side of the Grove, on sections 7 and 8, by John Ankeny, in 1831.

Elijah Eaton built the first saw mill, now Thorpe's Mill, in 1837.\* The first grist mill was built in 1857, by G. W. Landon.

John Knox planted the first orchard, in 1835.

\* The first saw mill was built on Plum River, about two miles east of Savanna, in 1835, by L. H. and J. L. Bowen. J. L. Bowen was in charge of this mill up to the time of his death, in 1844.

In a letter from Dr. E. Woodruff, under date of November 19, 1877, to the publishers, to be found on page 248, the building of this mill is credited to James Craig. Dr. Wood-ruff, at a subsequent date, but too late for the printer, called attention to the error, and hence the reader's attention is here called to the correction. The first school was built on section 17, in 1835, now known as Center District or school house. A man named Ingalls was the teacher.

The first church built was the South Elkhorn (Methodist). James

McKean was the first pastor.

In 1832, the first settlers had to leave their claims, in consequence of

the Black Hawk Indian War troubles. Ankeny returned in 1833.

Report of C. Hegeman, Rock Creek.—David Becker was the first settler. In 1844, he settled on land now owned by Daniel Belding. The prairie was broken by E. Spaulding and L. T. Easterbrook. Becker gave the town its name.

The first machinery introduced in the township was an old threshing machine—simply a horse power and cylinder—owned by a man named Smith, and generally employed by Becker. The first thresher and cleaner was operated by S. Dunn and —— Cline, in 1847.

David Becker planted the first orchard.

The first school was taught by Phebe Humphry, in the Winter of 1849–50, in an old log house rented for the occasion. The first school house was built in 1853. As a Belding was the first teacher to occupy it.

The first church was built by the Methodist people, near the present

site of Lanark.

The first marriage was that between Wellington Jenkins and Mary Becker. The first death was a Mr. Seamon.

Report of Sumner Downing, of Mount Carroll.—The first settler

was Samuel Preston, senior.

The first saw mill was built about one mile west of Mount Carroll, in 1837-8, by Messrs. Hitt, Swingley, Christian and Swaggart.

The first orchard was planted by Heman Downing, on section ten,

in 1840.

The first school was taught in the upper part of Mr. Preston's house, in 1840. Miss E. Downing was the teacher.

The first church was erected in 1851, by the Presbyterians. Rev. C.

Gray was the pastor.

Report of N. D. French, of York.—N. D. French was the first settler. He settled here in 1835. William Dyson, senior, and Russell Colvin came in 1837.

The first saw mill was erected in 1846, on Johnson's Creek, by Russell

Colvin

N. D. French planted a nursery in 1851, but did not set out an orchard until 1871.

Two schools were taught in the Winter of 1835-6. Elizabeth Thorn-

ton and Emmert Ingham were the teachers.

The first church was built in 1851, in the Bailey neighborhood. It was erected by the Baptist people. Emmert Ingham was the pastor.

The first meeting of school trustees was held in 1843.

Report (rerbal) of Duncan Mackay, Salem.—The first settlement was made by Mr. Daggart, in 1839. There were but fourteen families in the township when Mr. Mackay came. A man by the name of Walker undertook to build a mill, but never finished it. The first school house was built near where Mr. Kingery now lives. The school house was built and the school maintained by private subscriptions. The teacher was D. B. Shattenkirk. The first orchard was set out in 1843.

Report of M. C. Taylor, Washington.—The first settlement was

made by John Bernard, in the year 1828 or 1829, on the farm now occupied by Edward Hatfield, four miles north of Savanna, on what is known as the Savanna and Hanover road.

The first orchard was planted by M. C. Taylor, on the farm now owned

by John Kelley.

The first school was established about the year 1842. It was taught

by Miss Susan Noel.

The first church was built about the year 1845, by the Presbyterians. The pastor was Rev. Mr. Harsha. It was located at what is known as Center Hill.

First birth, Mary Bernard, daughter of John and Ellen Bernard.

First marriage, Mr. Albert Henry to Miss Elizabeth Doner.

First death, — Hays, in 1843.

In the years 1830-1, James Temple and John Bernard opened a tanyard on the land now owned by Benjamin Hatfield. It was successfully operated until the Spring of 1832, when the Black Hawk War breaking out caused a sudden dissolution of the partnership, which was never again resumed, so the first and only tan-yard was of short duration.

The first and only mill was a saw mill, built by Joseph McCollipps. It was erected entirely by himself, and was commenced about 1841, but was not finished for several years. It was located on Rush Creek, about five

miles north of Savanna.



ABSTRACT OF VOTES CAST IN CARROLL COUNTY, ILLINOIS, AT THE ELECTION OF NOVEMBER 7, A.D. 1876.

Total Vote as shown on Governor.		98 1179 1171 1170 1170 1170 1170 1170 1170	3254
Coroner.	Smith.	25.00 1 1 1 1 1 1 1 1 1 1 1 1 1 1 1 1 1 1	1903
	Rinedollar.	460 60 60 60 60 60 60 60 60 60 60 60 60 6	1345
States Attorney.	Shelly.	100 00 00 00 00 00 00 00 00 00 00 00 00	000
	Armour.	60 101 101 1116 1116 1119 1119 1119 1119	2144 1000 1345 1908
Sheriff.	Lohr.	84000000000000000000000000000000000000	297
	Візке.	30 556 511 110 1101 1011 37 116 24 71 72 83	853
	Sutton.	455 123 169 169 169 166 261 82 83 83 83 83 83 83 83 83 83 83 83 83 83	2123
Circuit Clerk.	Stakemiller.	6.80001000000000000000000000000000000000	155
	Bailey.	25 4 4 4 4 4 4 4 4 4 4 4 4 4 4 4 4 4 4 4	984
	Smith.	255 611 16 233 203 203 203 203 88 88	748 1354
	Mastin.	823 824 827 827 827 827 827 827 827 827 827 827	748
C'n gress-	Pattison.	448 1197 1197 1198 1198 1288 1288 1288 1288 1288 1288	043
	Вигерага.	200 100 110 111	2204 1042
Representative.	Nevitt.	794 1504 1864 1864 2084 2084 2084 158 158 158 158 370 158 3853 188 3853 3853	30193
	. жада	81 100 11364 11364 11364 1109 250 440 4440 1102 396 396 3134 1147	
	Wallace.	39 39 111 111 111 111 111 111 111 111 11	5011 3291
Re	Stowell.	2003 2003 2003 2003 2003 2003 2003 2003	27253
Governor	Cullom.	62 99 179 1143 1143 1161 1281 1281 1281 1281 1281 1281 1281	8228
	Stewart.	880 118 988 988 988 988 988 988 988	996 2258
	Hayes.	25 99 1143 1143 1143 1117 20 20 20 20 20 20 20 20 20 20 20 20 20	2231
Presid'nt	Tilden.	086 8 9 1 1 1 8 8 1 1 1 8 8 1 1 1 8 8 1 1 1 8 8 1 1 1 1 8 1	918
	NAMES OF TOWNS.	Washington Woodland Freedom Cherry Grove Shannon Savanna Carroll Township Mt. Carroll Gity Salem York Lima York Fair Haven Wysox Elkhorn Grove	TOTAL

# A TABULAR STATEMENT

Showing the Totals of the Footings of the several columns of each of the Assessment Books of Personal Property of the County of Carroll and State of Illinois, and the Grand Totals of all said Books for the year 1877.

GRAND SUMMARY—PERSONAL PROPERTY.

ITEMS.	Number.	AVERAGE VALUE.	Assessed Value.	TOTAL.			
Horses of all ages.	8,340	\$35 59	\$296,872				
Cattle of all ages	22,912	10 56					
Mules and Asses of all ages	273		12 105				
Sheep of all ages	3,431	1 84	6 315				
Hoge of all ages	37,738		191 490				
Hogs of all ages Steam Engines, including Boilers.	1 31,100		895				
Fire or Burgler Proof Safes	36						
Fire or Burglar-Proof Sates		00 1.	1,110				
Tables	15	33 33	500				
Carriages and Wagons of whatsoever kind	3,180		74 295				
Watches and Clocks	2,437	2 89					
Sewing or Knitting Machines	1,545		17.855				
Piano Fortes	114		7.307				
Melodeons and Organs	394		12.965				
Steamboats, Sailing Vessels, Wharf Boats, Barges			-10,000				
or other Water Craft	6	22 17	133	\$801,142			
Merchandise on hand				126,400			
Material and Manufactured Articles on hand				4,785			
Manufacturers' Tools, Impl'ts and Machinery (other				,			
than Engines and Boilers, which are so listed)				1,780			
Agricultural Tools, Implements and Machinery.				47,056			
Gold and Silver Plate and Plated Ware				110			
Diamonds and Jewelry				50			
Diamonds and Jewelry Moneys of Bank, Banker, Broker or Stock Jobber				3,480			
Credits of Bank, Banker, Broker or Stock Jobber-				5,000			
Moneye of other than Renk Renker Broker or							
Stock Jobber Credits of other than Bank, Banker, Broker or				187,496			
Credits of other than Bank, Banker, Broker or							
Stock Jobber	1			95,977			
Property of Companies and Corporations other							
than hereinbefore enumerated.				2,164			
Property of Saloons and Eating Houses				25			
Household or Office Furniture and Property				65,768			
Investments in Real Estate and Improvements				00=			
thereon (see Sec. 10).  All other Personal Property required to be listed.  Shares of Stock of State on National Peaks.				805			
Shares of Stock of State on National Bonks				28,880			
Shares of Stock of State of National Banks				75,000			
Total Value of Personal Property				\$1,445,918			
LANDS.							
Improved Lands (in acres)	985 860	18 00	4,257,036				
Unimproved Lands (in acres)	51 207	6 24	324,792				
Total Value of Lands				\$4,001,020			
TOWN AND CITY LOTS.							
Improved Town and City Lots (in acres)		344 42	561,417				
Unimproved Town and City Lots (in acres)	1,166	39 10	45,591				
Total Value of Town and City Lots				\$607,008			
PROPERTY BELONGING TO RAILROADS.							
Lands other than "Railroad Track," (7 acres)			415				
Lots other than "Railroad Track" (65 lots)			25 030				
Lots other than "Railroad Track," (65 lots) Personal Property other than "Rolling Stock"			6.426	\$31,871			
Total Value of all Property as assessed			-,	\$6 666 695			
Total Value of all Property as assessed \$6,666,625							

Acres of Wheat, 16,655; of Corn. 76,619; of Oats, 32,151; of Meadow, 38,856; of other Field Products 21,426; of Inclosed Pasture, 57,538; of Orchard, 2,550; of Wood Land, 41,280.

Dated Mt. Carroll, Ill., December 6, A.D. 1877.

# MOUNT CARROLL.

The history of Mount Carroll dates back to the Fall of 1841, when Emmert, Halderman & Co. commenced the erection of the flouring mills at this point. However, nothing was done towards "laying off" a town site until it became a settled fact, that a majority of the people of the county were in favor of removing the county offices from Savanna. In August, 1843, the people voted upon the question of removal. Four hundred and twenty-one votes were polled, of which 231 were for the removal of the county seat to Mount Carroll, and 190 in favor of retaining the county offices at Savanna, a majority of 41 in favor of Mount Carroll. A full history of the removal question, selection of a site for the new county seat, etc., already appears in these pages, so that further reference to the subject here is unnecessary. The names of the first settlers, a reference to the first houses built, etc., have likewise been written, so that but little remains to be written of the "county seat." The history of the county and of Mount Carroll are so intimately blended since the re-location of the county seat, in 1843, that it would be a work of supererogation to attempt any thing like an extended separate history.

The building of the mill was followed by the erection of a few scattered houses. Then came the building of the old court house, in 1844, and the removal of the county offices and records from Savanna. This necessitated the removal of the county officers here as well, who, with their families and the few families of men engaged in building the mill, may be regarded as the beginning of a population that, on the 1st day of January, 1878, numbers very nearly 2,500. The growth of the town has not been rapid, neither in wealth nor

population, but in both respects it has been solid and substantial.

The first store or trading place opened here was by the Mill Company soon after they commenced operations, probably in 1842. The company had built a kind of three-tier log house on "Stag's Point," now occupied by the residence of I. P. Sheldon, for the accommodation of the mill hands, and one of these rooms was converted into a store room.

The first house built exclusively for hotel purposes, was the stone house now occupied by J. F. Chapman, which was erected in 1844, and has been so used

without interruption up to the present writing.

The first saloon building was the middle part of what is now the Daniel Palmer Building. This old "rum mill" was built in somewhat of a hurry. The materials out of which it was made were standing in Arnold's Grove in the morning, were cut down, hauled to town, and reduced to proper dimensions, and, plastering excepted, the building was completed before sundown.

Joe Miles was the first lawyer to "hang out a shingle." He came in 1844, and for a while worked at his trade, that of a carpenter, on the old court house. Anna Mary, daughter of Jesse Rapp, was Mount Carroll's first-born, and

Milford Kennedy was the second.

The post-office was established in 1844, and John Wilson was the first post-master. The mail was supplied from Cherry Grove by carrier until the Fall of 1846, when the tri-weekly stage coach, which had plied between Galena and Dixon via Cherry Grove for a number of years, was taken from the old route and a new one established through Mount Carroll. When the first "stage coach and four" made its appearance in Mount Carroll, it was made an occasion of general rejoicing. The people went wild with enthusiasm, and the old "Concord" was received with as much glee and good feeling as the first train

of cars that put in an appearance on the Western Union Railroad, some thirty or

more years later.

The first teachers of common schools were Anderson, Paul, Turner, J. P. Emmert, and some others, whose names have escaped the memory of the "oldest inhabitants." The last one before the free school system was adopted, was These schools were supported by subscriptions at so much per H. Bitner. scholar.

The completion of the mill here made quite a home demand for wheat, and during the years 1844 and 1845, it was not only the wheat market for Carroll County, but for Stephenson and other adjacent districts, where a surplus was raised. Throngs of teams lined the streets, and the mills were kept busy night and day, and a number of teams were constantly employed in hauling flour to Savanna for shipment to St. Louis.

The next stores to be opened after the Company store, were by William Halderman, R. R. Brush, R. J. Tomkins, Thorp & Lull, Nathan Blair, John Irvine

& Son, etc.

The first physician to open an office was Dr. Judd, a brother of Norman B. Judd, of Chicago. Soon after, Dr. Hostetter and Dr. White came, and in 1852 or 1853, Dr. B. P. Miller located here and hung out his sign.

The next lawyers after Joe Miles, already mentioned, were — Barker,

John Wilson and William T. Miller.

#### RELIGIOUS INTERESTS.

M. E. Church, Mount Carroll.—The Methodist Episcopal Church of Mount Carroll, Illinois, was organized in 1839. Rev. Philo Judson was the preacher in charge, and Rev. B. Weed, presiding elder.

The first service was held about two miles down the creek in a Mr. Martins'

log cabin.

The original members were a Mr. and Mrs. Patterson, Nathan Jacobs and wife, the latter is still a member of the church, Mr. and Mrs. Martin, Davis Newall and a Mr. Leonard.

Mr. Stubbs, an Englishman, was the first class leader, and Mr. Petty class

leader number two.

Shortly after the organization, Revs. Buck and G. L. S. Stuff, the latter still a member of the Rock River Conference, came on as missionaries, and the services were removed to the house of Mr. H. Preston, two miles southwest of where the town now stands. Subsequently the services were moved to the house of Mr. David Christian, still nearer the village, and thence to a cooper shop in Mount Carroll.

Soon after this the court house was erected and became the regular preach-

ing place.

The circuit, including Mount Carroll, was organized in 1847, Rev. S. Smith being the pastor, and Rev. Hooper Crews, now pastor in Rockford, was presiding elder.

The first Sabbath-school was organized in 1847. John Irvine was superin-

tendent.

On Mr. Irvine's arrival in the place, in 1845, stopping at the hotel, he inquired if there were any Methodists in the place. He was told of one by the name of Bennett. He soon found him, and the two held the first class meet-

ing ever held in the place.

Under the administration of Rev. Miles F. Reade, a very extensive revival of religion occurred, and soon after, in the year 1851, the first M. E. Church building was erected. The present fine brick edifice was built in 1867, when Rev. Joseph Odgers was pastor. Rev. E. W. Adams is the present pastor. There are now about two hundred communicant members, and a Sabbath-school of about two hundred scholars. F. J. Sessions, superintendent.

Presbyterian.—In the latter part of 1845, or beginning of 1846, the Presbyterian Home Missionary Society sent Rev. Calvin Gray to labor in this county. He first stopped in Savanna, but subsequently removed to Mt. Carroll. They built a very handsome brick church edifice, which was dedicated November 7, 1861.

The organization of the Presbyterian Church dates from the 30th of August, 1844, when Rev. Aratus Kent, of Galena, came here to assist Rev. H. G. Warner in the organization. Eight persons united themselves together under the name of the First Presbyterian Church of Mount Carroll. The first services, and until about 1852, were held in the old court house. In the latter year, Rev. Mr. Gray built an L addition to his residence, when their meeting place was removed there, where services continued to be held until about 1858. For two years, about that time, no regular services were had in consequence of want of a pastor. In 1860, the society undertook to erect a house of worship, which was completed and dedicated at the date above quoted. During the year this house was building, the Baptist brethren permitted the Presbyterians the use of the basement of their house of worship. After occupying their house until about 1865, some thirty of the members residing in the Mackay neighborhood conceived and carried out the idea of building up an organization at Oakville, which reduced the ability of the parent society to maintain a pastor in Mount Carroll without missionary help. That help was withheld, and the society succumbed to the inevitable and abandoned the attempt to keep up regular services, although the organization is still maintained. February 19, 1873, the church edifice was sold under mortgage to B. L. Patch for H. A. Mills. April 25, 1876, James Hallett purchased it back from Mills, and in May, 1876, Hallett sold it to the Lutheran Church Society, who now own and occupy it as their house of worship.

Church of God.—The Mount Carroll representatives of this branch of the Christian Church (sometimes irreverently called Winebrenarians, because John Winebrenner was the founder of it), have maintained an organization since 1849. In that year Rev. D. D. Wertz was sent out here by the Pennsylvania Board of Missions, and collected the scattering members together as a church organization. He remained a year or two and was succeeded by Rev. Mr. Klein. About 1859 or 1860, they built a small church edifice on the east side of Dog Run, in what is now Halderman's addition. In the Fall of 1866 it was removed to its present site, on Main street, opposite the Union Schoolhouse, and is known as the Bethel Church. Until the last two months of the year 1877, the society maintained regular services, with but rare intervals. At the last meeting of the conference eldership, held at Pleasant Valley, in Jo Daviess County, in October, Rev. I. E. Boyer, an old pastor of the society was appointed to the work for the ensuing year, but in consequence of other pressing engagements, was not able to enter upon the work at once. The membership is not large, but very earnest, and include some of the best men and women of the city. Their Sunday-school organization has always been maintained

and is well conducted. Daniel Palmer is its superintendent.

The First Baptist Church of Mount Carroll.—Among the early settlers of Carroll County were a few Baptists who made their home in Mount Carroll. When these Baptists numbered fourteen they resolved to organize a church to be known as the First Baptist Church of Mount Carroll. This church was organized Aug. 28, 1853. Five of the fourteen constituent members are now connected with the church. The first meetings were held in the old Presbyterian Church which stood upon the ground now occupied by S. J. Campbell's residence. Here the society met until May, 1854, when it removed to the old court house. This it continued to use until it removed to its present site. The Sabbath-

school met the first few months in the Seminary building, situated on the corner of Market and Clay streets, now known as the Ashway Building. Oct. 1, the Sabbath-school was moved to the court house till the Autumn of 1855, when church and Sabbath-school began to occupy the basement of their present Rev. J. V. Allison was the first pastor of the church, and remained from the organization of the church until the Autumn of 1850. During his pastorate the present house of worship was commenced and the basement finished. Rev. T. P. Campbell succeeded him and remained till Aug. 1, 1864. During his pastorate the upper part of the house was finished and dedicated. Nov., 1864, Rev. Carlos Swift became pastor, and remained three years. was succeeded by Rev. C. K. Colver, who was pastor from Jan., 1868, to the Spring of 1870. In June, 1870, Rev. C. T. Tucker became pastor, and remained until Oct. 1, 1872. In December of the same year, Rev. H. B. Waterman became pastor, and remained until the following Dec. May, 1874, Rev. Geo. W. Wesselius was called to the pastorate and remained until July 1, 1875. July 25, 1875, Rev. J. H. Sampson, the present pastor, began his pastorate. During his pastorate the house of worship has been completely remodeled, refurnished, and a baptistry has been put in, making the main audience room home-like and attractive. The Sabbath-school is a marked feature in the work of the church and has an attendance of about two hundred. The aggregate membership of the church is 352, the present membership, 163.

Lutheran.—The First Evangelical Lutheran Church of Mount Carroll is in connection with that branch of the Lutheran Church of America known as the General Synod of the United States, and to the District Synod known as the Synod of Northern Illinois. There is still a body within this body, to which this church belongs, viz.: The Northern Conference of the Synod of Northern Illinois. There is but one congregation connected with the charge or pastorate. Their church is situated in the City of Mount Carroll, on Clay Street, and is a brick building once owned by the Presbyterian Society, now disbanded, and having been purchased by the Lutherans in the Spring of 1876, was thoroughly repaired at a cost of about \$1,200, and re-dedicated under the name of the First Evangelical Lutheran Church of Mount Carroll, Illinois. The building stands on two beautiful lots, in a good location, and together with the parson-

age, this property is worth about \$8,000.

The congregation was organized on the 7th of August, 1858, by the adoption of a constitution and electing Mr. George Miller, elder, and Mr. John Rhodes, deacon. The following is a list of persons who signed the constitution at that time: George Miller, John Gelwicks, John Rhoades, John Erb, Margaret Miller, Elizabeth Gelwicks, John Tridel, Hannah Rhoades, Catherine Erb, Catherine Rinedollar, Adna Windle, Mary Tridel. Rev. J. M. Lingle, pastor. A church was built (still standing) in the year 1860, the corner stone of which was laid on the 5th of July, the sermon upon the occasion being preached by Rev. D. Schindler. The church having been at last completed, it was dedicated on the 11th of November, 1860, while the Conference of the Synod was in session in this place. Rev. C. B. Thummel, D.D., preached the dedication sermon. The congregation had a severe struggle until this was accomplished, Mr. George Miller and John Gelwicks, sacrificing much and laboring hard with their own hands until it was completed. The church cost about \$2,000. It was sold by the society sixteen years afterwards, being at the time when the Presbyterian Church was purchased, as above stated, for \$1,500. The society grew gradually in numbers, and while the record shows that a great number have removed from Mount Carroll, there still is an active communing membership of eighty persons. The Sabbath-school connected with the congregation numbers about 150. The congregation is at present in a flourishing condition, carrying but a trifling debt, which might be wiped out in a few days. The following is a list of pastors who have served the congregation during its history.

Rev. John M. Lingle was pastor six years. He was succeeded by Rev. D. Beckner, who remained one year and six months. Rev. Charles Anderson was the next pastor, who remained two years and nine months. He was succeeded by Rev. J. F. Probst, who remained but one year. Rev. C. Baird followed him, remaining four years and nine months. Rev. Charles Fickinger, the present pastor, took charge on the 19th of September, 1875, making his labors thus far nearly two and a half years.

The record of the congregation for the year ending Sept. 1877, is the following: Received into the church—3 by infant baptism; 3 by adult baptism; 12 by confirmation; 4 by profession of faith; 2 from other denominations.

Removed, 1 by death; 1 by letter; communicants, 80.

The Sunday-school numbers 140 scholars, and 12 teachers, that during the last year contributed \$40 for Sunday-school purposes. In its contributions for religious interests, this church is very liberal, the records show the following:

For treasury of the District Synod, \$6.50; Home Missions, \$13.65; Foreign Missions, \$13.65; Education, \$12.20; Church Extension, \$6.50; Pastors' Salary, \$700; Local objects, \$700; Extra objects, \$27. Total, \$1.519.50, or an average per member of \$18.99. Rev. E. Fickinger is the present pastor.

\*Dunkard or German Baptist.\*—This branch of the Christian Church has a

Dunkard or German Baptist.—This branch of the Christian Church has a very handsome house of worship and regular services, further mention of which will be made in a history of that church work in this county, to be found elsewhere in these pages.

## INDEPENDENT ORDERS.

Masonic.—Cyrus Lodge, A. F. and A. M. commenced under dispensation

December 5, 1855, and was chartered October 6, 1856.

The members mentioned in the charter are J. H. Bohn, W. T. Miller, Peter Holman, Joseph Warders, Allen Sinclair, John Brown, Jackson Lucy, and others. These others consisted of B. L. Patch, B. P. Miller, Stoughton Cooley, E. Marsh and Geo. W. Coulter. The first officers were: J. H. Bohn, W. M.; W. T. Miller, S. W.; Peter Holman, J. W.; Joseph Warders, Treas.; Allen Sinclair, Sec.; Jackson Lucy, S. D.; Geo. W. Coulter, J. D.

The dedication ceremonies were conducted by Rev. John Brown, who was acting Grand Master; Rev. Robert Beatty, acting as Deputy Grand Master; B. L. Patch, acting as Senior Grand Warden; J. Lucy, acting as Junior Grand

Warden; E. Marsh, as Grand Tyler.

The last return to the Grand Lodge reported 50 working members. The

Lodge is in good working condition, and receiving many additions.

Caledonia Encampment, No. 43, was instituted June 17, 1857, by J. B. Schlichter, D. D. G. P.; B. W. Marble, D. H. P.; J. C. Smith, D. G. S. W.: Wm. Fowling, D. G. J. W.; S. S. Winall, D. G. Scribe, all of the Encampment at Galena, Ill. Charter members: Henry Shimer, B. L. Patch, Wm. Stouffer, D. E. Stovir, B. Lepman, Henry Page, and D. H. Stouffer.

First officers: Henry Shimer, C. P.; B. L. Patch, H. P.; Wm. Stouffer, S.

W.; D. H. Stouffer, S.; B. Lepman, Treas.

Whole number that have belonged to the Encampment since its organiza-

tion, 77; present membership, 45.

I. O. O. F.—Carroll Lodge, No. 50, was instituted March 31, 1849, by John G. Potts, D. D. G. M., of Galena. The charter was issued July 25, 1849. The charter members were Geo. W. Harris, Evan Rea, Geo. Pyle, Jas. M. Stacy and Harlan Pyle. The following were initiated at the same meeting: R. P. Thorp, Geo. C. Thorp, A. Beeler, Benjamin McElroy, T. T. Jacobs and William Powers.

First officers: Evan Rea, N. G.; Geo. R. Pyle, V. G.; Geo. W. Harris, Sec.; Jas. M. Stacy, Treas.; T. T. Jacobs, Warden; Robt. Knight, C.; Wm. Powers, I. G.; A. Beeler, O. G.; R. P. Thorp, R. S. N. G.; Geo. C. Thorp, L. S. N. G.

The Lodge is prosperous and occupies a finely furnished hall in Keystone

Block.

This Lodge has held regular meetings every Monday night since its or-

ganization, in 1849.

Admissions by card and initiations to the present time (Dec., 1877), 310. Present membership, 110. The following named brothers have served the Lodge as Deputies and Representatives: R. G. Bailey, J. E. Frost, John Irvine, Geo. W. Stiteley, and Henry Shiner.

Hill City Lodge, No. 8, was instituted Sept. 28, 1874, by W. L. Sweeny, P.

D. G. M., of Rock Island.

Charter members: T. T. Jacobs, I. J. Petitt, D. Weidman, O. P. Miles, A. H. Sichty, S. Stakemiller, H. G. Fisher, Ethanan Fisher, C. D. Austin, C. Rosenstock, Oliver Swartz, J. M. Keiter, B. F. Aikens, A. H. Nyman, C. Holman, Jones Schick, S. Moore, R. B. Hallett, J. H. Stakemiller and L. D. Lee.

First officers: H. G. Fisher, N. G.; Stakemiller, V. G.; L. D. Lee, R. S.;

O. F. Reynolds, P. S.; Jones Schick, Treas.

This Lodge holds regular meetings every Monday night, in their hall, in Bank Block. The charter members of this Lodge belonged to Carroll Lodge, No. 50, but withdrew therefrom and took their No. 8, from a defunct lodge at Springfield, Ill.

A. H. Sichty and Ethanan Fisher have been Representatives to Grand Lodge, the former gentleman having also been Grand Representative to the Grand Lodge of the U. S., and also M. W. Grand Patriarch of the Grand En-

campment of the State of Illinois.

T. T. Jacobs, of Hill City Lodge, is the only surviving member of those who were present at the institution of Carroll Lodge, No. 50, and is the oldest

Odd Fellow in the county.

A. O. U. W.—This society was instituted Nov. 24, 1876, with 30 members. P. M. W., H. M. Ferrin; M. W., H. G. Fisher; F., Seaborn Moore; O., A. B. Nelson; R., W. D. Hughes; F., J. W. Miller; R., Thomas Squire; G., Solomon Lohr; I. W., C. D. Austin; O. S. W., Sample Mitchell. The society

is in a flourishing condition.

Sons of Temperance.—Between 1845 and 1847, a division of the Sons of Temperance was organized, and was the means of accomplishing a great deal of good. For a while the organization was prosperous. About 1851-2 the Hydraulic Company was organized, and under the impression that it was to distill alcohol, and that its products would not get into the market as whisky, almost every body took stock in the enterprise—some of the Sons of Temperance as well as others, and it is maintained by many of the old members that the temperance distillery killed the order in Mount Carroll. Father Irvine was not a friend of alcoholic distillery, but opposed it from its inception, and fought it with unyielding courage. For a time he infused a little new life into the temperance element of the community, but it was sickly at best. In 1863-4 a Good Templars Lodge was organized, flourished only a little while, and gave up the ghost. In 1874, the present division of the Sons of Temperance was organized, and has maintained its organization to the present, accomplishing much good.

In November, 1877, under the direction of Dr. McCallister and Major Cooper, a great temperance revival was inaugurated, and a large number of the citizens donned the Red Ribbon. A hall was leased and fitted up, and the movement vitalized in every way. As the work of writing this history is being brought to a close, the members are thoroughly and effectively organized and

promise great usefulness.

### EDUCATIONAL.

The graded school system was organized about 1857 or 1858, under the management of Miss Witt. She was succeeded by Hayes, Long, Smith, et al. The present fine brick Union school building was erected in 1866, at a cost of \$16,000. The school has met the expectations of the people in every particular. The very best educational system has been maintained, and the best educational talent of the country has always been employed. The school is now supplied with an excellent library and all the modern appurtenances to aid the pupils in the prosecution of their studies.

Present Corps of Teachers.—Principal, Prof. J. H. Ely; Assistant, Miss Mary Mooney; Room No. 1, Miss Mamie Irvine; No. 2, Miss Clara Fisher; No. 3, Miss Mattie Lumm; No. 4, Miss Emma H. Tomlinson; West Mount Carroll, J. Charles Ferrin. Prof. Ely has the reputation of being one of the ablest and most thorough teachers in the country, while his aids-de-camp possess all the requisite qualifications to make good teachers—well educated, indus-



# MOUNT CARROLL SEMINARY.

Among the numerous educational institutions that have been built up in the land of the *Illini* and other parts of the Great West, there are not many, if, indeed, there are any, that surpass in influence, usefulness and capacity the Mount Carroll Seminary. The history of this place of learning dates from 1852, and forms so important a part of the history of the county being written that it demands separate and distinct mention.

About the year 1840 or 1841, Judge Wilson came to Savanna from Macoupin County, and was elected the second clerk of the county commissioners court,

William B. Goss being the first one, elected in April, 1839. Mr. Wilson was the clerk of this court when the county offices were removed from Savanna to Mount Carroll, in September, 1844, and thus became thoroughly identified with the early interests of the county. He was a warm and ardent friend of education, and belonged to that class of men who would make education a compulsory measure, as is the practice in Germany and some of the other European countries. He was a graduate of Yale College, and consequently possessed a collegiate education. Aside from this, he was a man of enlarged views and liberality, and warmly attached to that system and diffusion of education that would fit the lowest and humblest, as well as the richest and greatest, for any duty or position in life.

In 1850, William T. Miller, of Mount Carroll, was elected to represent Carroll County in the state legislature. In 1852, there was an extra session of that body, when Mr. Miller presented and secured the passage of a bill, prepared by Mr. Wilson, incorporating the Mount Carroll Seminary. John Wilson, Nathaniel Halderman, Calvin Gray, Leonard Goss, David Emmert, B. P. Miller, James Hallett, James Ferguson and John Irvine, senior, were named as the incorporators. From the early records of this seminary, the following agreement is transcribed, as showing the plans and purposes of the incorporators:

Whereas, It is intended to purchase grounds, not exceeding one hundred and sixty acres, for seminary purposes; also to erect a seminary building, within a distance of one half mile of the Town of Mount Carroll, in accordance with the provisions of a charter entitled "An Act to Incorporate the Mount Carroll Seminary," passed at the special session

of the legislature, 1852; now, therefore,

We, the undersigned, agree to take the number of shares of stock in the said seminary set opposite to our names, to pay therefor to the treasurer of the board of trustees of said seminary the sum of five dollars for each and every share of said stock set opposite to our names, respectively, in manner and proportion as follows, viz.: Five per cent upon receiving public notice, in some newspaper in Carroll County, that two hundred shares have been subscribed, and the remainder in instalments, not exceeding ten per cent during any subsequent period of three months; and provided, also, that any subscriber may, at his option, pay at any time, after two hundred shares are taken, the full amount subscribed by him.

And it is further stipulated that the amount paid on the stock hereto subscribed shall bear interest, from the date of payment, at the rate of six per cent per annum, payable at the office of the treasurer of the board of trustees, in Mount Carroll, on the first Monday of July and January each year, until dividends shall be declared by the board of trustees, out

of the profits arising from said seminary.

And it is further agreed that a failure to pay any instalment called upon our shares of stock respectively, for sixty days after the same shall have become due, and of which due notice of a call thereof shall have been given, shall authorize the board of trustees, at their option, to declare the stock upon which instalments shall have been called and shall remain due and unpaid, and all sums previously paid thereon, forfeited to said incorporation.

Shares of stock were placed at five dollars each, and the old stock book shows that five hundred and forty-eight shares were taken, ranging from one to fifty shares to each individual subscriber, and, omitting the Misses Wood and Gregory—of which, more hereafter—representing eighty-three different individuals. These 548 shares, at five dollars each, were supposed to be equal to \$2,740, but the authority from which we are quoting shows that out of the entire eighty-three different subscribers, only six of them paid up their stock in full. These six were: R. G. Bailey, 5 shares, \$25; E. Funk, 5 shares, \$25; William Halderman, 10 shares, \$50; T. W. Miller, 10 shares, \$50; H. B. Puterbaugh, 2 shares, \$10; Thomas Rapp, 10 shares, \$50. Total paid up shares, 42; total cash receipts from this source, \$210; from partly paid up shares, etc., \$750.75, making the grand total of cash receipts only \$960.75.

Synoptical.—Whole number of shares subscribed, omitting Wood and Gregory's, 548; supposed cash value, \$2,740. Of this sum only \$960.75 was ever realized in cash. Settled by notes, \$300.75, on which but a very small per

cent was ever paid.


Such were the surroundings of the seminary, now so prosperous and popular, in its early days. By means of a business correspondence with Isaac Nash, a wealthy farmer of Saratoga County, New York, Mr. Wilson learned of two young ladies of that county, graduates of the Normal School at Albany, who were desirous of coming West to engage as teachers, for which profession they had qualified themselves, intending to make it the business of their lives. These young ladies were Miss Frances A. Wood (now Mrs. Shimer) and Miss Cinderella M. Gregory. When the seminary was chartered by the legislature, Mr. Wilson opened a correspondence with these ladies, and, in May, 1853, they came to Mount Carroll as teachers, under the patronage of the seminary interests. Soon after their arrival, they commenced their engagement in the second story of the building now known as the Ashway Building, and then the only brick building in town. At that time the land where the seminary buildings have been erected, down as far as the Baptist Church, on Main Street, was a wheat field, valued at only \$7.50 per acre, and considered away out of town. Although it was generally understood that these teachers were employed in the seminary interests, they were thoroughly independent of the board of seminary. trustees. Only the influence of the seminary incorporators was behind them. They made all the necessary arrangements, provided the school room, paid all the bills, and collected all tuition fees. Their first term commenced on the 11th of May, 1853, with eleven pupils, but closed with forty. This select school (for it was in reality nothing more) was continued down town about one year and three months.

When the Board of Trustees came to select a site for the contemplated seminary building, there was a remarkable vigilance on the part of land-owners, and the movements of the board were carefully watched. Wherever they perambulated, lands suddenly and rapidly increased in value. As an example: When the Misses Wood and Gregory came to Mount Carroll, in the Spring of 1853, the lands from the depot down as far as the Baptist Church were held, as previously stated, at \$7.50 per acre. But when a site was selected there for the seminary building, they jumped up in price to \$100 per acre. The magical charms of Aladdin's lamp, as related in the tales of the Arabian Nights, were lost as compared with the touch of these trustees. But five acres were purchased for \$500, and in 1854 a brick building 42 by 46 feet on the ground, two stories and a half in height, with basement, was erected thereon. This building was erected under contract at a cost of \$4,500, not including window blinds, etc. It contained twenty rooms, and as soon as finished, which was in October, 1854, the seminary formally organized under the charter, and the Misses Wood and Gregory employed as teachers at a stated salary of \$300 per year each.

About the time the building was finished, the teachers were enjoying a vacation, and had gone back home to Saratoga County, New York, on a visit to their friends. Money was borrowed to furnish the building, and forwarded to Misses Wood and Gregory with instructions to expend it in the purchase of such furniture as, in their judgment, was necessary. At the end of six months the creditors began to clamor for their money, and it was found that a new financial management was necessary to the success of the institution. expenses exceeded the income. The stock subscribers became dissatisfied, and the corporators began to devise ways and means to shift the responsibility of the enterprise. At last an arrangement was made by which the two New York women agreed to pay the cost of the building, \$4,500; the trustees to donate the furniture on condition that they (Misses Wood and Gregory) would continue the school for a period of ten years, and Rinewalt and Halderman donated five acres of ground. Subsequently, claims for money borrowed, etc., were presented, which the plucky and enterprising teachers likewise assumed, on the condition of their being released from their ten years' obligation. All of this indebtedness, however, was not paid in money. Mr. Rinewalt, who had always



Henry Shimer All, 189,



been a firm and fast friend of the institution, as well as of the teachers, assumed and paid the furniture debt, in turn for which a life scholarship in the seminary was issued to his son. Thus it will be seen, as the history of this institution progresses, that the seminary owes all of its successes, merit and popularity to the Misses Wood and Gregory—the former of whom was the financial and business manager, and the latter the school worker. All the help they ever had from the community in which the seminary has been built up, was the donation of the five acres of ground and about one thousand dollars of money paid in by the stockholders. In this connection it is proper to remark that when these women came to Mount Carroll, all their cash capital was about \$80, belonging to Miss Gregory—her sole savings of three years' teaching after their graduation. was all that Miss Gregory ever put into the enterprise in money, either directly or indirectly—i. e., nothing through her home friends as a loan or otherwise. Miss Wood had nothing at the time in her own right, but an indomitable will and determination. But with such a heavy debt hanging over them, without help from some source, their undertaking would have fallen. In the person of Isaac Nash, before mentioned, who married a sister of Miss Wood, the institution had a friend in whom there "was neither variableness nor shadow of turning," and he came to the relief of his sister and her co-laboror when relief was most needed. To his generosity, liberality and confidence in her ability, honesty and management, Miss Wood acknowledges her obligations. To his help, when all other sources failed, she accords a large share of the success that at last crowned the seminary of which she is now the sole manager and principal. Whatever of honor and fame attaches to this seminary, and it is wide-spread, should be equally divided between the Misses Wood and Gregory, and Isaac Nash, the financial and liberal farmer of Milton, New York.

Referring to Isaac Nash, the seminary's best friend, Mrs. Wood Shimer

says in her own language:

"While true I came at the time empty-handed, my brother-in-law, Isaac Nash, coming with us and defraying my expenses, etc., I afterwards put into this enterprise a small patrimony received on the settlement of my father's estate, of about two thousand dollars. This, of course, was a little help, but quite inadequate to meet the exigencies liable to arise in such an undertaking, and here came in the valuable aid, as backer, of Mr. Nash, who not only stood ready to relieve any business emergency, but did so many things to contribute to our comfort and pleasure, and as one instance of his thoughtfulness, indulge me in giving you the history of my first horse and carriage in the West. In the Summer of 1854, while I was East purchasing the furniture for the new seminary building put up by the trustees (for they entrusted this all to us) Mr. Nash said to me: 'You have always enjoyed driving so much, you must have a horse and carriage at Mount Carroll. Go to Saratoga with your Cousin David (whom many of the citizens will remember spending the Winter of 1854-5 here) and select as handsome a carriage as you choose, and order a harness to match. Cousin David shall break Franky (a very fine young horse Mr. Nash had raised) to go single, and then he shall take the entire rig out to Mount Carroll for you.' All was done according to orders, and a few weeks after our return here in September, 1854, Cousin David arrived with horse, carriage and harness. This is but one of many examples I might give of the thoughtful kindness of my Mrs. Nash, my only sister, who was some twenty-one years my brother-in-law. senior, and more as a mother to me, was also constantly mindful of our wants, and contributing with a liberal and untiring hand to our necessities and to our pleasure. To me it seems that such another noble, generous couple as my sister and her husband can rarely be found, and such untiring benefactors as they proved through all those years of labor and trial which must be met in the pioneer work of such an enterprise, but few are blessed with. That noble sister has gone to her reward. The brother-in-law, though now eighty years of age, continues to pay me annual visits. I am now (December, 1877) in daily expectation of his arrival. That he enjoys witnessing the success that has crowned our

enterprise, I need not say.

"One other couple, *not* residents of this county, to whom I am indebted for much of encouragement in this work, I would name-Rev. Thomas Powell and wife, of Ottawa, Illinois. Mr. Powell became pastor of the church to which my parents and sister belonged (in Saratoga County, N. Y.) when I was a babe six months old, and thus the first ten years of my life, though not of a very appreciative age, I sat under his preaching, and to me he was the model preacher. Mrs. Powell I recollect as one of my very earliest teachers—the first teacher of whom I have any distinct recollection, as I began my school life at two and a half years of age (quite too young, by the way, for sensible children to go to school), and one for whom I entertained the greatest admiration (I had almost said adoration) of any teacher I ever had, and the lapse of over forty-five years has in no measure diminished the feeling, but matured it into the highest regard for both as friends and counsellors. Over forty years ago Mr. Powell came to Illinois under the auspices of the Mission Board, and the great pioneer work he so successfully achieved renders him peculiarly susceptible to, and appreciative of, sacrifices in others. Thus have I had a most valued adviser and sincere sympathizer in all my work here, and when he shall be called to his reward, Mount Carroll Seminary will lose a most valued friend. Long may that day be

In 1857, the managers felt justified in undertaking an addition to their building, and, acting as their own architect and draughtsman—or draughtswoman—Miss Wood prepared the plans and specifications for an addition 21 by 60, to the southeast part of the original building. This addition was all completed under her own immediate supervision. Mechanics were employed and paid by the day, and the closest economy exercised in every particular. This addition, like the original building, was raised two and a half stories above the basement, embraced twenty-three rooms, and cost the same as the first—\$4,500.

Success and popularity attended the seminary from the time it passed under the exclusive management and control of Misses Wood and Gregory. When it was formally opened by the trustees and incorporators, in October, 1854, the salary paid these ladies was only \$300 each. When the original management grew discouraged, their united savings did not exceed \$500, but they had confidence and faith in the enterprise, and they determined to make it a success, and when a woman once wills to do a thing, she generally does it. But here were two women with one will to accomplish the one purpose, and they succeeded. The debt hanging over the institution when they assumed its management, and which they agreed to pay, was only an incentive to greater energy and determination. Seven out of every ten men would have shrunk from the undertaking, but these women seemed to accept the situation as a harbinger of success, and from April, 1855, to the present, success has attended its every step. As its patronage increased, the debts were paid off, and new plans devised for its enlargement and improvement. Miss Wood planned and schemed and worked outside-in the school-room, when necessary; in the kitchen, when occasion required—superintended the building of the additions painted (the cornices excepted) and papered some of them entire; contracted for the material wherever the most favorable terms could be had, and managed everything with a skill that defied opposition, while it commanded admiration. Miss Gregory was no less earnest among the pupils, and thus the work

Up to 1864, the seminary had been open to both sexes, but in that year it was closed against young men and boys, and devoted exclusively to the education of girls and young women. This was not because the management was opposed to educating the sexes together, but because the accommodations were

not sufficient. On the contrary, the principal is in favor of the co-education of the sexes, and hopes, at no distant day, to be able to re-open the seminary to boys and young men. This year another addition was undertaken. This addition was built on the west side of the first addition, was thirty feet in width and seventy feet long, extending ten feet south of and taking in the first addition. Both additions were raised to a uniform height with the old building, which was unroofed, and the whole placed under one cover, presenting the appearance of one building. This last addition added thirty-eight rooms to the institution, all of which were larger than any previously provided. These enlargements

and improvements cost about \$11,000.

A third addition of 40 by 100 feet at the northeast corner of the buildings already erected, was commenced in 1865 and completed in 1867. It has four stories and a fifteen-room attic—adding, all told, seventy-one rooms, and increasing the other conveniences in like proportion, and costing about \$30,000. As in the construction of the other additions, so in this one, Miss Wood superintended the building from its commencement to its completion. She contracted for the lumber with Minnesota Mills, and had it delivered in strings of rafts at Savanna. There she contracted with planing mills to receive it, reduce it to proper dimensions for particular purposes, to dress it and deliver it on the cars, having also contracted with the railroad authorities to deliver it from Savanna at the Mount Carroll depot. In this way she maintains that she saved fully, if not more than half in the cost of the lumber as compared with the price asked by dealers here. Lime, glass, paint, paper, etc., were bought the same way. The stone used was taken from her own quarries by men hired by the day.

When the seminary was located, the owners of the lands thereabouts laid off an addition to Mount Carroll, and the town commenced to grow up that way. When the financial panic of 1857 fell upon the country, these improvements were materially checked. Wishing enlarged grounds, steps were taken to secure the vacation as a town plat of that addition, and the seminary interests, by purchase, at \$100 per acre, increased its domain there to twenty-five acres. These grounds were enclosed by a substantial fencing and planted with trees, shrubs, vines, etc., until it has become a garden of beauty, as well as an ornament, not only to the seminary, but to the town at which it is

located.

Retrospective.—From October, 1854, to April, 1855, the seminary was under the control of the incorporators. The last board of trustees were Hon. John Wilson, president; J. P. Emmert, Esq., secretary; H. G. Gratton, treasurer; Nathaniel Halderman, William T. Miller, Garner Moffett, John A. Clark, Rev. W. W. Harsha and John Rinewalt. From April, 1855, to December, 1857, under the control of Miss F. A. Wood and Miss C. M. Gregory. From December, 1857 to July 18, 1870, under the management of Mrs. F. A. Wood Shimer (Miss Wood having married Dr. Henry Shimer). July 1870, the partnership between Mrs. Wood Shimer and Miss Gregory was dissolved, and the former lady became sole manager of the institution. Miss A. C. Joy, of Maine, an accomplished lady and thorough educator, is now associate principal. Besides her accomplishments as a teacher, she is a valuable business aid-de-camp to Mrs. Shimer in the management of the large and increasing business of the seminary. Dr. Shimer's present connection with the school is that of a lecturer, although he has, at times, served as one of the teachers, generally in the mathematical department.

When he and Miss Wood were married, he did not assume any of the business duties of the institution, but preferred to leave its entire control in the hands of the one who had fashioned, shaped, guided and directed it to such magnificent success. A great student of Natural History, he has collected a choice cabinet for the use of the school. Competent judges assert that his

ornithological collection is not equalled in any public institution in the Northwest.

Through the influence of Hon. E. B. Washburn, this institution was made one of the depositories of copies of all the public documents published at Washington, of which there are thirty to forty volumes of every session of Congress. Besides these, there is a library of about 3,000 volumes that is considered very complete. The music rooms are furnished with the best of pianos and organs, as well as with the most proficient teachers. In all its details the Mount Carroll Seminary ranks among the best institutions in the country. It has ample facilities for the accommodation of 180 pupils, and has turned out about sixty graduates since the adoption of a regular course of study, in 1860. For the last ten years, it has maintained an average yearly attendance of 175 pupils, coming from all the Western states.

This great institution has been built up in a quarter of a century, and in the main is the work of one woman. When likely to fail under the management of men, this woman of the great head and iron will, aided and supported by a no less determined sister, put her whole soul into the work, and has wrought out a position for the seminary that is an honor, not only to the state in which it has been built up, but to that national government, which is based upon the intelligence and virtue of its people.

Referring to another one of the early friends of the seminary, Mrs. Shimer says:

"When we came to Mount Carroll, Henry G. Grattan was editor and proprietor of the Carroll County *Republican*, and deserves honorable mention for the aid he gave to this enterprise. He had no money to give, but gave space freely in the editorial columns of his paper, and through these, with the enthusiasm with which he worked for every enterprise that looked towards the improvement of the town, he gave more true aid to this institution in its incipient year than *all the money* paid by the citizens of this county, which, as elsewhere shown, amounted to about one thousand dollars. Mr. G. long since retired from the editorial chair and is now a well-to-do farmer in Alamakee County, Iowa."

The Normal Department is a valuable feature of the school. The principal being a graduate of the New York Normal School, and thoroughly imbued with the value of that system of instruction for those having teaching in view, naturally has given prominence to this department. Hundreds of teachers have been educated here, and from their ranks many prominent positions in public and graded schools, in seminaries, academies and colleges, are being most successfully and honorably filled. The teachers from this institution command a decided preference and the demand exceeds the supply. Of those in attendance the past year, over twenty-five had good positions secured within a month from the close of the school year.

A second charter was obtained under date of February 25, 1867, which named Mrs. F. A. Wood Shimer and Miss Cinderella M. Gregory, as sole incorporators. This charter granted full college powers of conferring degrees. Hon. Elijah Funk, one of the oldest and most honored citizens of the county, was the representative at that time, and gave his influence to the measure.

Under the liberal management of the seminary, provision is made for *free tuition* to one teacher from each township of Carroll County, and one also from each county in the state.

The Manual Labor Department is another valuable feature of this school, affording the means to scores of the most worthy young women of securing an education and fitting themselves for positions of usefulness. This is not an Industrial School, as none are required to work. The object is merely to give the opportunity to those who could not otherwise enjoy the advantages of a

seminary; to young women of energy and character, to work their way, earning their own education. There are, at this writing, above forty in this department doing all the manual labor of the institution, except the work of one laundry woman, one cook, and a matron. Thus, with the "Teachers' Provision," giving time to those needing, and the manual labor provision, the way is open at this institution for any young lady of good ability, with energy and perseverance, to secure an education to fit herself for a sphere of usefulness.

A Department of Telegraphy was established in January, 1878, largely for the benefit of a class of young women who wish to prepare for something that may enable them to be self-sustaining. A competent and experienced telegraph operator has charge of this department, and makes the course not only complete, but thoroughly practical, thus fitting a class for some other sphere of

usefulness of business than teaching.

In 1859, the Neosophic Society of the seminary established the first literary periodical of the school. It was to be sustained by the voluntary contributions of the students and conducted by a corps of editors elected by the students, and to be issued monthly; eight pages, each page 14 by 16 inches, of four columns to each page. The printing was done in the office of the county paper for about a year, at the end of which time the principal bought the office and complete fixtures and removed the same to the seminary, where the Seminary Bell was printed by the students, George R. Shaw, of Galena, a practical printer and student of the school, being foreman. The war was in progress, and during 1862 the call for volunteers took away the foreman. The expenses of running a paper were largely increased. War news was about all the public cared for, and a complication of circumstances led to the suspension of the Seminary Bell. The war still raged and there was no certainty when it could be resumed. The press and material would deteriorate in value if kept, and the principal decided to sell the entire office while prices were high. For six years the school was without a printed paper. In 1868, the Oread Society established a monthly journal, quarto form, of 16 pages, which has steadily grown till it now comprises 28 pages, including a neat cover. The exchanges furnish ample matter for a reading room.

A fact worthy of note is that this school has never resorted to the practice of nearly all others, in employing agents to solicit pupils and funds. Never have the principals asked a person for his or her patronage. Never has an agent been employed for such a purpose. Never has a dollar been donated to the enterprise by the public except the sum of about one thousand dollars in stock, elsewhere noted, and the original five acres of ground where the seminary stands. Of this the principal and present proprietor really had very little benefit, except of the five acres of ground, from the fact, as elsewhere shown, they paid the full cost, as per contract price, of the building, and the

larger part of the cost of the furniture.

Industry and economy were necessary to these accomplishments. These were exercised without stint. Not a tree, a shrub, or a vine, was planted on the grounds that was not planted under the supervision of the wonderful genius, whose magic touch made the Mount Carroll Seminary rise from chaotic confusion unto magnificence, splendor and usefulness.

# PRESENT BOARD OF INSTRUCTION.

F. A. Wood Shimer, principal; A. C. Joy, associate principal and teacher of senior classes; H. Shimer, A.M., M.D., lecturer on natural sciences, anatomy and physiology, and teacher of taxidermy; Caroline White, German and English; Ruth C. Mills, A.B., Latin, French and literature; Fannie L. Bulkley, A.B., mathematics; Virginia Dox, English; Sarah Clark, penmanship and class drawing; S. B. Clark, painting, drawing, etc.; L. M. Kendall, musical

director; B. F. Dearborne, principal of vocal department; Denise Dupuis, Clara A. White, Isabella F. Jones and Elizabeth A. Barber, music; Virginia Dox, singing class; C. A. White, elocution. Additional teachers in music employed during the year. Mr. W. F. Browning, department of telegraphy; Mrs. F. A. W. Shimer, financier; Mrs. S. M. Howard, matron; Mrs. A. M. Faulkner, house-keeper.

## GENERAL REVIEW.

## DESCRIPTION OF BUILDINGS, ETC.

There are four buildings, as has been elsewhere described, all so connected as to give the appearance of one building, presenting a west and north front of 256 feet. The first or original building gives a dining room, 42 by 46 feet, on the first floor. The second floor is used for library, office, reception room, and music room. Third floor for society and reading room, and private rooms.

Fourth floor for private and trunk rooms.

The second and third buildings give, on the first floor, school and recitation rooms, 32 by 70 feet, and four private rooms for young men, some six or eight being received in the manual labor department, for the convenience of their work about the buildings and grounds, all the advantages of the school being afforded them, the same as to the young ladies. The second and third floors are occupied for private rooms, and the fourth floors for studio and for music

practice rooms.

The fourth building, which is just being completed, has on the first floor a kitchen, wash room, dry room, ironing room, furnace room, foul air room, work shop, private rooms for employees, six dry earth closets, slop closet, and dry earth vault and closet, the whole ventilated by the same system as the entire building, and thus kept perfectly free from offence, as any part of a well ventilated building need be. The value of these arrangements, in a sanitary point of view, can not well be overestimated. The second floor has conservatory, principal's rooms, sick and nurses' rooms, bath rooms, and water closets and slop closets on one side of main hall. On the opposite side, the entire length of the building (100 feet) is devoted to parlors and rooms for the musical conservatory, the space being divided into five rooms, each communicating by folding doors, making a most spacious music hall, when thrown into one room. The third and fourth floors are devoted to private rooms for students, all of which are neatly furnished, carpeted throughout with Brussels and three-ply carpets, beds (all with best woven wire mattresses), and all the possible conveniences of drawers, closets, cupboards, etc. Bath rooms, water and slop closets on each floor. The fifth floor has eleven practice rooms for music, a sun-bath room, five trunk rooms, and tank rooms, furnished with a thirty-five barrel tank for hard or well water, and the same for cistern water. The water supply is complete, and of the best and purest water. The hard water is from a well one hundred and thirty feet deep, about fifty feet being in solid rock and the remaining eighty feet tubed with heavy galvanized iron. Thus there is no possibility of surface water or any impurities whatever getting into the well. The cistern water supplied to the soft water tank is from nine very large cisterns, connected by pipes at the bottom. The two cisterns receiving the water from the different buildings are furnished with the most complete filters, built in of brick covered with charcoal, gravel, sand, etc. Thus the soft water tank is supplied with pure filtered water. The water is raised by pumps worked by wind power. The wind mill, with a sixteen feet wheel, is built immediately over the well, and near the line of the cisterns The pumps are so set that the mill works both pumps at the same time, thus quickly forcing an abundant supply of water to the fifth floor of the building described. The wind-mill house is a neat octagon structure, all

enclosed, with siding painted, and furnished with windows and blinds. It is separated into three stories, making convenient rooms for tools, etc. From the tanks in the attic, the water, both hard and soft, is carried to closets on each floor, thence to the basement, where the soft water is heated in two eighty-gallon circulating boilers, connected with the kitchen range, and, by its own pressure, returned (both the hot and cold soft water) to the bath rooms on each floor and to the rooms of the first building erected. The different bath rooms are furnished with metallic and rubber tubs for plunge baths, wood tubs for Sitz baths, Brown's steam tub for electrical vapor baths, and a complete shower bath, hot or cold, as may be desired. The system of plumbing is complete—no lead or galvanized pipes being allowed, to convey impure water to poison stealthily, but surely, those using such water—the warming, ventilating and sewerage all being as nearly perfect as is often found. The well water is also carried under ground to the gardens, supplying fountains and hydrants for all needed garden uses. The warming and ventilating is on the Ruttan improved system. The furnaces being so constructed, it is impossible to make the outer casings red-hot, and consequently the air is never "burned," thus obviating the objection urged against heating by furnaces.

The supply of pure air from direct outside flues is abundant. This is amply warmed (not burned) by contact with outer cases of furnaces, and from this goes direct to an iron reservoir, about eighty feet long by five feet wide and two feet deep, and from this reservoir supplied to the nine stacks of brick flues, each stack having seven or eight independent flues, each of which supplies heat to a room. Every flue has a damper in the basement, which system of dampers, in connection with the registers in each room, gives perfect control of the heating of the building. Every room is furnished with a thermometer, which the occupants are expected to observe, and when the temperature is seventy degrees Fahrenheit, the register is to be closed. If it falls to sixty-five degrees with register open, the occupant can report to fireman and more heat will be supplied. Thus, a very nearly even temperature (conducive alike to health and comfort)

may with very little air be enjoyed at all times.

The system of ventilation deserves special mention. All the floors through the building are hollow, as also the main partitions from attic to basement. Under every window is a space of perforated base, which gives an opening from every room and hall to the hollow under the floor, which communicates with the hollows in the partitions, and is thus carried down to the foul air room in the basement, which opens directly to a ventilating chimney, some three by six feet in capacity, opening out at the apex of the roof. Thus, the draft of this great chimney upon the entire volume of air in the building naturally tends to exhaust the same from the building. The ventilating openings being at the base of room, where the coldest air and foulest air tends to accumulate, this is, of course, the first to be drawn off, and the pure air from outside, freshly warmed,

is drawn upon to supply the air exhausted.

Thus, as the rooms warm, which they do very rapidly (almost instantane ously on opening the register), and warm air is drawn off by this great chimney draft and passes through the hollows under the floors and down the hollow partitions, the warmth is given out to the floors and partitions, till the entire building is of an equal temperature. the floors and ceilings of the rooms being within a degree or two of the same temperature—a great improvement on the old plan of stove-heated, unventilated rooms, where the "head is baked and the feet frozen." With this system of complete ventilation, capable of changing the entire atmosphere of the building every thirty to sixty minutes, it is apparent that there is no need of open windows, exposing to cold currents, but on the contrary, however closely the windows and doors are kept closed, the more perfect will be the ventilation. Hence, every means are used to make the building close. The walls of brick are thick and hollow, and then furrowed

and lathed, to secure warmth and dryness. The windows are all furnished with double sash and outside blinds, all of which contribute to the warmth. In short, this system of warming and ventilating can scarce be improved upon.

The sewerage, as well as closet arrangement, should be noticed, as the healthfulness of a large number together is so directly dependent on the successful arrangement of these details. The slops from kitchen, laundry, bath rooms and private rooms are all emptied into iron sinks in the different closets, etc. suitable, and thence conveyed by iron pipes down from the building into cement sewer pipes laid deep under ground, and thence to a ravine some fifty rods from the building. The waste water pipes are all abundantly supplied with stench traps, and, to make the whole more secure, ventilated by carrying a tin flue from the upper end of the waste pipe out by chimney to top of building. Thus, there is no possible offence, no poisoning the air or earth to be con-

veyed into the water, at some remote time to cause epidemics, etc.

With such complete sanitary arrangements, may not the Mount Carroll Seminary continue to enjoy the immunity from sickness it is already noted for? An elevator conveys all baggage from basement to any floor required. Clothes flues and dirt flues convey all clothes to the laundry, and all dirt to the dirt closet in the basement. Thus, with the added conveniences of water and slop closets on every floor, very much of the running up and down stairs, often objected to, is avoided. The entire buildings are fitted for gas. The gas house of brick is about eight rods from the seminary, where the gas is manufactured for lighting. It may be added that the first (oldest) building is also fitted with furnace and with water supply, and it is the principal's plan to have either furnaces or steam introduced into the first and second additions, another year.

For exercise, in addition to the ample grounds and the floored grape arbor 300 feet long, we will notice the piazzas running the length and width of the first building, and length and width of last building, giving 500 feet for prome-

nade, which is thoroughly enjoyed by the young ladies.

We have been thus minute in our description, because it is all, except the first of the four buildings, the work of a woman, she being the financier, the architect, the contractor, the builder, or superintendent of the entire work from day to day, nothing done "by contract," all by day's work, in every department, from the quarrying the rock for the foundation to the finishing stroke of the painter and the final furnishing. No board of trustees to advise no male adviser in any department or any way. Let women learn to be selfreliant, and go and do likewise. In addition to the buildings, the same woman has made the grounds what they are. Beginning with five acres of naked ground, not a tree or shrub upon it, not even a fence to enclose it, she added to it till now there are 25 acres, enclosed with hedges and ornamental borders of evergreens and varieties of deciduous trees; planted with vineyards and orchards, embracing every variety of fruits grown in this latitude; flower gardens laid out and planted; walks, play-grounds, and game grounds provided for; macadamized and graveled drives laid; arbors, with shady seats; fountains set; all projected; material procured, and work done under the immediate supervision of this same woman. Her own landscape gardener, orchardist and planter, every tree and shrub and plant passed through her hands, placing nearly every root in the ground herself, with, in most cases, inexperienced boys to do the digging, etc. During these years of laying out grounds, and planting hedges and trees, being at all times financier, book-keeper, secretary, treasurer, steward and general overseer, this same woman must carry on her improvements out of doors through the day, and attend to the duties of her various other offices at night, thus much of her life taking only four or five hours' sleep of the twenty-four. If a change of cooks was necessary at any time, this same woman filled the vacancy for weeks, or till suited with a new one. If the cook was sick, as sometimes may happen, this same woman became

cook and nurse. Such was the experience of the many of the early years of this enterprise. Say not that women are dependent. Every girl in our country should be educated to be self-reliant, and capable of being self-sustaining. Till this is the aim of every school for young ladies, our institutions are sadly deficient.

### MANUFACTURING INDUSTRIES.

Have never been encouraged or fostered to any extent. The organization of the Hydraulic Company, about 1851-2, had for its object the manufacture of alcohol. About that time spirit lamps were generally in use, and it was claimed by the projectors and managers of the Hydraulic Company, that an alcoholic distillery here would afford the farmers a profitable market for their surplus corn, while the distillery would prove a regular "bonanza" (the term was not in use then, however) to those who would invest therein. Investments were made, and the distillery was started, but by some sort of hocus pocus arrangement, the alcohol manufactured was not confined to the purposes claimed when the company was being organized. There were a few good men, among them Father Irvine, who had a suspicion from the start that it would not end well that the distillery would be diverted to other uses than the making of alcohol —or, that at least the alcohol would not all go towards supplying the spirit-lamp So a watch was kept on the establishment, and some of its barrels tracked away from the distillery and back again, and it turned out that the alcohol was taken to distant refineries, re-handled, turned into a good article of corn whisky, brought back and sold to different individuals—some of it, perhaps, returning to the farmers who had raised the corn from which it was made. This discovery created a furore of excitement. Good men-members of churches—were interested in the concern as stockholders, and to excuse themselves, they claimed that after the production left the distillery, and was sold to other parties, they were not responsible for the uses to which it was put. But the excitement could not be controlled. It increased and extended. of long standing became alienated, and finally the concern was abandoned, after having involved the Mill Company and some others in financial troubles that bore them down.

In 1853, John Tridel started a foundry and commenced the manufacture of stoves, plows, etc. In 1854, a Mr. Kellogg became a partner, and afterwards John Nycum and Henry McCall, Senior, were admitted as partners. business was continued up to 1866, when the enterprise was abandoned.

Messrs. Widney and Walker started a fanning mill factory, in 1855, and did a good business for five years, when, the outlook becoming somewhat clouded, they "shut up shop."

The old mill is now under the proprietorship and management of Jesse M. Shirk, Owen P. Miles, and Nathaniel Halderman, under the firm name of

Shirk, Miles & Co. This firm was organized in September, 1864.

I. P. Smith, wagon maker and blacksmith, commenced operations 1854 or 1855, and with the exception of the time he was in the army—going out with the first company and coming back with the last—has been in the business all the time. He is a good workman, employs none but number one mechanics, and turns out the best of work.

J. W. Miller, carriage maker, commenced operations about the year 1872. He is said to be a superior workman, and that carriages of his make bear favorable comparison with those of any other establishment in the state. His shops are small, but steadily increasing in size and capacity.

H. C. Blake, a son of Orleans County, Vermont, came here in 1864, and after engaging six and a half years in carrying the mail and staging it between Mount Carroll and Polo, in 1870, commenced a general blacksmithing business, making to order any thing needed in that line. His business is steadily increasing, and enlarged shops, greater capacity, and more workmen, are necessities of the near future.

P. B. Cole is well established as a blacksmith and woodworker, and when times were good conducted a large and lucrative business. At one time his business was the largest in the Plum River country. For the last few years his attention has been more directed to the improvement and culture of his farm

than his shops.

Brickmaking.—This is the largest manufacturing industry prosecuted in Mount Carroll. James Hallett, practical brick maker and mason, came here in 1847, and at once engaged in the business of making brick, and has continued in the business to the present without interruption. In the Spring of 1848, his brother, B. H. Hallett, became a partner with him, and until 1867, they remained together as brickmakers and builders. In April, 1867, the partnership was dissolved, B. H. Hallett withdrew from the business, and James continued to operate in that line. His kilns are located in the northern part of the city, where an abundance of good clay is of easy access. All of the prominent buildings in the county are built of Hallett's make of brick, including the Seminary, Court House, Public School Buildings, etc. In 1863 and 1864, he operated a yard at Lanark. Since the last-named date, he has confined his operations in Carroll County to his Mount Carroll yard. His average productions amount to 500,000 per year. In season he gives employment to twelve to fifteen operatives.

#### THE PRESS.

The first newspaper started was the Mount Carroll *Tribune*, by Dr. J. L. Hostetter in 1851. It was printed at Freeport, although it bore date and pur-

ported to be published here. It only lived a few months.

In 1852, J. P. Emmert started the Mount Carroll Republican. sold out to H. G. Grattan, in the Winter of 1853. Grattan was a good newspaper man and gave the people a most excellent news journal. To his sagacity the people are indebted for the inauguration of many of their early enterprises and their prosperity. In 1855, Grattan sold the Republican establishment to D. H. Wheeler, and is now a successful and prosperous farmer in Alamakee County, Wheeler continued the paper until 1857, when he sold out to D. B. Emmert. Emmert in turn sold to Dr. J. L. Hostetter, and emigrated to Kansas [where he again embarked in the newspaper business—his first venture in that line after arriving there being the Auburn Docket. Subsequently, he became editor of the Fort Scott Monitor, and a member of the Kansas Legislature, and in 1869-70-71 was Receiver of the United States Land Office, at Humboldt]. Dr. Hostetter sold an interest in the Republican office to Dr. E. C. Cochran. In the meantime, George English had started the Home Intelligencer, and soon after Hostetter and Cochran became associated as partners in the Republican, an arrangement was made by which that paper and the Intelligencer were consolidated. Dr. Hostetter retired from the business, and was succeeded by Messrs. English & Cochran, who named the consolidated papers the Republican and Intelligencer. This arrangement did not last long, the partnership was dissolved. English renewed the publication of the Intelligencer, and Dr. Hostetter returned to the Republican. Mrs. Shimer and Miss Gregory bought the office of the Republican from Dr. Hostetter, and one of their teachers, named Silvernail, and a printer student, named Ladd, edited the paper a while, when it ceased to exist.

Mr. English kept his paper alive during the election campaign of 1860, during which time Volney Armour, Esq., was its editor. Soon after the election, however, its light died out, and the *Intelligencer* became a part of the history of the past.

tory of the past.

The Carroll County Mirror was commenced in 1858, by Alexander Windle and I. V. Hollinger. Soon after the close of the war, Windle & Hollinger sold out to Captain J. M. Adair, who continued to publish the Mirror up to Sept., 1874, when he sold out to Joseph F. Allison, county treasurer. On January 14, 1875, Mr. Allison sold the office to W. D. Hughes and A. B. Hollinger. In a few months thereafter, Mr. Hughes, who was a practical printer, and who had been foreman for Adair & Allison, bought out the interest of Mr. Hollinger, and has since continued to manage the paper in the interest of the republican party. The Mirror is a very excellent news journal and advertising medium. It maintains a large circulation, and is devoted largely to the local interests of the community in whose midst it is published. Mr. Hughes is not only an industrious man, but a worthy representative of the "art preservative"—a republican in whom there is neither variableness nor shadow of turning. He deserves and should receive a largely remunerative support. Mr. Hughes has been ably assisted in his editorial duties since Jan., 1877, by D. R. Frazier, Esq., a young man of more than ordinary ability and energy. September 4, 1875, Frank A. Beeler, started the Mount Carroll News. This venture did not turn out well, and the 6th of April, 1876, the establishment passed into the hands of J. William Mastin, who changed the name to the Herald, and hung out an independent banner. At a later period, he issued a democratic pronunciamento, and gave the support of the *Herald* to the candidates of that party, in 1876. January 1, 1877, Mr. Mastin sold the office to Messrs. Hollinger & Sessions, who made it republican in politics, and by whom it continues to be managed. The Herald is an eight-column folio journal and is managed with creditable ability. Mr. Hollinger is a practical printer of large experience, while Frank J. Sessions, the editor, is a young man of brilliant promise for usefulness in the journalistic and political fields. In all matters pertaining to the public good, the Herald is fearless and outspoken. Locally, it is spicy and vivacious. The energy and enterprise of its management has commanded such respect as to secure for it a very large circulation, which steadily increases with the Herald's age. Mr. Sessions commenced newspaper work as local editor of the Cedar Rapids, Iowa, Daily Times. From that paper he went to the Weekly Times of the same city, so that he brought with him to the Herald valuable experience. With Hollinger at the case, the make-up, the press, the stone, and Sessions to editorially shape the Herald's ends, the people of Carroll County have only themselves to blame if they do not have a newspaper that would do credit to any county in the state.

Banking Interests.—In the Spring of 1853, Emanuel Stover and J. P. Emmert, under the firm name of E. Stover & Co., commenced a brokerage business. They transacted a small exchange business up to some time in 1856,

when the firm was dissolved and the business discontinued.

The first banking house proper, was commenced by Dr. A. Hostetter, in 1855. Dr. Hostetter was a graduate of the Pennsylvania Medical College, and came here in 1845, bringing with him a large stock of drugs, and opened the first (exclusively) drug store in Mount Carroll, occupying a two story frame house on the site now occupied by the *Minor* Block, the lumber for which was hauled from Galena. After his bank had been in operation about one year (in 1856), he admitted a man named Riest as a partner, and the firm was known as Hostetter, Riest & Co. The business was discontinued in 1863.

The third bank was started in the Fall of 1856, by H. A. Mills and M. L. Hooker, under the firm name of Mills & Hooker. It was called the Carroll County Bank. It was a private bank of exchange, and its transactions were confined exclusively to that line of business. About 1860, Mr. Hooker retired, but the bank continued under the firm name of H. A. Mills & Co., the "Co." being Mills wife. This arrangement continued until April, 1864, when

it lost its individuality in the First National Bank.

This bank was organized April 2, 1864, with a capital of \$50,000. James Mark, president; H. A. Mills, cashier, and W. H. Long, teller. April 8, 1865, the capital was increased to \$60,000, and in October of the same year to \$70,000.

January 11, 1870, D. Mackay was elected president, and H. Ashway vice president. January 10, 1871, the capital was increased to \$100,000. August

1, 1874, H. Long was elected assistant cashier.

Present capital, \$100,000; surplus, \$20,000. The average deposits range

from \$50,000 to \$60,000.

Present Officers.—D. Mackay, president; H. Ashway, vice president; O. P. Miles, acting cashier; D. R. Miller, teller; Miss R. E. Roberts, book-keeper.

Directors—D. Mackay, H. Ashway, Uriah Green and John Kridler.

Hotels.—The Chapman House, a stone building, is the oldest hotel building. It was built in 1844, and has been so often mentioned in these pages that further mention is unnecessary. It is now owned by Mrs. James E. Taylor, J. F. Chapman, lessee and manager.

The Pratt House was built about 1845 or 1846, by James O'Brien. The original building was not large—in keeping with Mount Carroll's outlook at the time. In 1856, the present proprietor, A. L. Pratt, bought the property, and about 1870 built an addition, increasing it to its present size and capacity.

The Jones House, in the Bank building, was opened in 1877 by A. Jones. For two years previous to this date, Mr. Jones had occupied a part of the rooms

now used as a hotel, as a restaurant and boarding house.

Mount Carroll was first incorporated under the general law of the state, in December, 1855. February 26, 1867, the present city charter was granted. The first election under the new charter was held in April following. Nathaniel

Halderman was chosen mayor.

The temperance question was the dividing issue—license or anti-license, The anti-license ticket was elected by 33 majority. In 1868-9 the license people controlled a majority of the votes, and saloons were opened. In 1870-1-2 the anti-license people gained a majority, and the saloons were closed. In 1873-4 the license party again triumphed, and saloons were permitted. Again, in 1875-6-7, the anti-license people came to the front, and the saloons were compelled to close up.

Charles Phillips is the present mayor.

Suspension Bridge.—Straddle Creek—Carroll Creek to ears polite—cuts a deep channel from east to west, through the northern part of the city. On the north side of it are handsome residence grounds, and when they began to extend out that way where the deep, rock-bound channel cuts off a near approach from the business part of town, the residents over there were forced to go down Main Street via the mill, cross the creek below the mill dam, and then climb a bluffy pathway to their homes. When J. F. Allison became circuit clerk, and settled over there, he proposed to remedy the inconvenience, and inaugurated measures that secured the building of a suspension foot-bridge. Together with Mr. M. A. Fuller and H. C. Blake, they raised means, these three men providing the most of it, and built the footway, shortening the distance between business and their homes nearly half a mile. The bridge is 267 feet long, 40 feet above the water, 4 feet wide, and is suspended by two galvanized iron wire cables one and a half inches in diameter. Its original cost was about \$800. It is kept in repair by private subscriptions, assisted in part by the city.

Market Fair.—A monthly market fair association was organized in the early Fall of 1877, and the first fair held on the 15th of December, which was a very fair success, both in point of numbers in attendance, stock shown, etc.

# SAVANNA.

The first settlement by white people within the territory of Carroll County, was made on the land now occupied by the village of Savanna, in the Fall of 1828. That settlement was made by George and Vance L. Davidson, Aaron Pierce and William Blundell and their families, a full history of which will be found in the first pages of this book. Commencing there, settlements extended out in every direction. For many years Savanna was as noted as Galena. Before the days of railroads, it was an important shipping point, and hundreds of the pioneer settlers in this and adjoining counties found their way from their old homes by steamboats to Savanna. After their claims and future homes were selected, it was the point from which they received their supplies, and when they began to raise a surplus of farm products, a market was found by way of Savanna and the Mississippi River. In those days, the farmers from Rockford, Freeport and other points in that direction, came here to dispose of their commodities and buy their lumber, and such other necessities as their wants demanded. It is one of the oldest tow ns on the Upper Mississippi and as such has a history within itself. Much of th at history has already been written, but there are many things yet to speak about.

Until 1836, no steps were taken towards building a town at this point. In that year, however, Luther H. Bowen, having one year before bought the claim interests of George Davidson and Aaron Pierce, laid off the town of Savanna, and soon after opened a general store. Other trading places soon followed, and in 1839, when Carroll County was organized, Savanna became the county-seat, a distinction it maintained until the re-location of the county seat by a vote of the people, in August, 1843, and the removal of the county offices to

Mount Carroll, in September, 1844.

As the population increased, schools were commenced and church services soon followed. The first teacher was Miss Hannah Fuller, who taught a private or subscription school, as early as the Winter of 1836–7. In the Winter of 1837–8, Dr. Elias Woodruff taught the "young idea how to shoot," and administered healing remedies to such of the settlers as fell victims to the diseases

incident to life in a new country.

The Methodist people had religious services as early as 1836. These services were rendered by circuit riders-a circuit then extending over the territory now embraced in perhaps a half a dozen counties. Meeting-houses there were none, but the doors of the settlers' cabins were thrown open, and every body went to church. The most active members of that denomination were George Davidson and wife, and William Blundell and wife. In 1838, the Ashby family, ardent and devoted Methodists, came in, and soon after their arrival, a class was formed and preaching became more frequent. In the Fall of 1839, a camp meeting was held in the grove about one mile east of town, on land now owned by William L. B. Jenks. The presiding elder was Rev. Mr. Weed. Such were the beginnings of Methodism at Savanna, but the building of a church was not undertaken until 1849. In that year steps were taken to build a house of worship, and a small frame house was erected on lot No. 6, block No. 41, which, when completed, served until a larger and better one was commenced, in 1868, and completed in 1869. The old church passed into the ownership of the school district, and was used for a school house. In time the scholars increased so that a larger house was a necessity, and it was sold to the Catholic Society, by whom it was re-fitted, and by whom it is used as a house of worship. The first religious services held in this building were conducted by the Universalist people before its final completion, and the first held in the present Methodist Church edifice, and before it was fully completed, were conducted by Rev. Mr. Edson, an Episcopal clergyman of Galena.

In 1854, the Congregational people built a house of worship on lot No. 12, block No. 28. Rev. James Hill was the pastor at the time the church was built, and to his management belongs the credit and the honor of its erection. Regular services were continued by this people until 1867, when they were abandoned. After the walls of this house were up and enclosed, it fell into the nominal control of the school district and was used as a school house. At one time the old M. E. Church Building (now the Catholic), the Congregational Church, and two other houses, were used for educational purposes. Removals, etc., rendered the Congregational people too weak to maintain a pastor, and the undertaking was given up.

The Presbyterians at one time had a small organization, and held their services in the Congregational Church. Rev. Mr. Harsha was their first pastor, and Rev. Mr. Hildreth the second. Neither the Congregationalists nor the Presbyterians now attempt to maintain regular pastors, although they both have

occasional preaching.

The Free Methodists have an organization, as have also the United

Brethren, but neither are sufficiently able to maintain regular pastors.

The Episcopal people, of whom there are quite a number, maintain an organization, although not a legal one, and occupy the position of a missionary station. In 1872, they had a clergyman about one third of the time, as he could spare the time from his other posts of labor, and in 1876, Mr. C. Gibson, a preacher of their faith, labored among them. Bishop McLaren visited this station in May, 1877, and confirmed four persons. There are at present some twenty-five to thirty baptized members, including children.

In the Fall of 1875, the friends of this church leased from the school district the building known as the *Stone School House*, and put it in complete

repair, putting in new windows, floors, etc.

The society now have a lease of the building for three years to come. Lay reading is kept up regularly every Sunday morning by Mr. Greenleaf, and preaching by transient clergymen, perhaps on an average of once a month.

The Catholic Church was organized November 19, 1870, and bought the building first erected for a Methodist house of worship, but subsequently used as a school house, and which, at the time they purchased it, was the property of the school district. The society numbers about forty members. The society was organized and the church property purchased under the ministration of Rev. P. J. Gormley. Rev. Father Kilkenny, of Fulton, is now the officiating priest, and comes about once a month to administer spiritual consolation to the

Catholic residents. The society is in good condition.

Educational.—The present graded school building is a model of architectural beauty and convenience. It was completed and occupied in the Spring of 1869. David L. Bowen was the contractor and builder, as well as the architect and draughtsman that fashioned it. It rises three stories above the basement, is surmounted by a Mansard or French roof and heated by furnaces. It cost, including furniture, furnace, etc., about \$20,000. Four thousand five hundred dollars more were expended for the grounds, fencings, etc. A school of five departments is maintained about nine months of each year. George C. Mastin is the present principal. Miss V. P. Batterton presides in the grammar department; Daniel Stewart in the intermediate; Miss Hattie Van Bebber in the second primary, and Miss Mary Northey in the first primary.

The City Hall Building was erected by the corporation authorities in 1873, at a cost of about \$1,600. The lower story is used for a city jail and fire-engine house. The upper part is fitted up for a public hall. It will seat about 200 persons. The engine is the private property of the Germania Fire Company. This company has no legal organization. It is maintained as an independent

volunteer company.

Savanna was made a point—and the only point named—between Cairo and

Galena, in the original charter of the Illinois Central Railroad. Work was commenced on that line between Galena and Savanna, and the grading and culverts of twenty miles of the track completed. The embankments, fills, etc.,

are still traceable between Galena and Apple River.

The Western Union Railroad was completed to Savanna in the Fall of 1862. A grain elevator was built by the railroad authorities in 1863, with a capacity of 80,000 bushels. It is operated by steam. This year the company has made a good many improvements on their buildings here.

The Rhodes Brothers are completing another elevator, to be operated by

herse power. It will have a capacity of 40,000 bushels.

The Savanna Exchange Bank, of Jeremiah Wood, was established in 1877. The W. U. R. R. Co. maintain repair shops here, that give employment to

quite a number of men.

Manufacturing Industries.—In 1865, Messrs. S. J. Herman and J. A. Stransky established wagon making and machine shops on a pretty large scale, and gave employment to quite a number of mechanics. Their wagons, etc., were of the best quality, and soon won for their makers a proud reputation. Their business prospered from the commencement, but misfortune overtook them and crippled the shops for a time. November 27, 1873, their entire establishment was burned down, carrying into ruins the machinery and tools that had been added from time to time during the eight years they had been established. A dissolution of partnership followed this disaster to the firm's business and hopes, and Mr. Stransky succeeded to the entire control and management of a business once so prosperous and promising, and immediately commenced re-building. The new buildings cost \$3,000, and, with the steady employment of seven men, he is rapidly "coming to rights" again. He could find room and facilities for the employment of twenty men, if the times would justify their engagement. These shops are devoted to the manufacture of plows, wagons, carriages, steam engines, and all kinds of agricultural machinery needed by the farmers of the adjacent country. Stransky's facilities for repairing all kinds of machinery are good, and, with his manufactures, his business reaches an aggregate of \$10,000 a year.

Messrs. Morse & DeWolf have an extensive planing mill, that, in ordinary times, is well sustained. Their machinery is ample and of modern make. They are energetic, industrious, pushing men, and their mills are valuable to

the community in which they are established.

M. D'Puis' steam saw, shingle and lath mills are of long standing and successful management. They are located immediately on the banks of the Mississippi River, and when the mill is running logs are snaked out of the water by steam machinery, carried to the carriage-way, where they are soon made into lumber. Logs are bought in rafts or strings from Black River, Chippewa, Stillwater and Minneapolis log men. In former years, Mr. D'Puis has bought and made into lumber as much as 25,000,000 feet, and until within the last year the mills have been kept busy. Before the "hard times" set in, he often sold as much as \$30,000 to \$40,000 worth of lumber per year. 1852, his sales amounted to \$50,000. But that was before the days of railroads in Northern Illinois, when people came all the way from Rockford, Freeport, and other interior points, for lumber. In 1853 and 1854, he had a lumber yard at Freeport, where his sales were large.

Two breweries are located here. One is owned by J. Bogue, and the other one by Joseph Keller. The former is of small capacity. The Keller establishment is of larger capacity, and is in satisfactory operation. It was built in 1868.

The abundance of timber here affords remunerative employment to a large

number of industrious wood-choppers, especially in the winter season.

Fishing.—About twenty-five men, whose homes are in Savanna, are constantly engaged in this industry. They operate with seines, and their employment is highly remunerative. As many more men are indirectly engaged in

the business as peddlers through the country.

Cholera.—In 1853, this fearful scourge made its appearance in Savanna. During that year the cases were only occasional, but in 1854 its presence was quite general, and a large number of citizens were attacked with it. Some twenty cases proved fatal. Its first appearance in 1854 was in the month of July, lasting through August. The cholera, says Dr. Woodruff, was connected with congestive chills, and was followed by typhoid where the victims passed the congestive form.

Newspapers.—The first newspaper was the Savanna Register. It was commenced in 1854, by Charles Allen, as printer, assisted editorially by Smith D. Atkins, now of Freeport. A few months after it was commenced, the projectors of the enterprise sold the office to Mr. Grattan, who removed the material else-

where.

While Howlitt was publishing the Lanark newspaper, he printed a small sheet for Savanna, but it was more of an advertising sheet than newspaper.

The first issue of the Savanna Weekly Times was a seven-column folio, printed at the office of the Shannon Gazette. It was dated June 19, 1875. J. William Mastin was the publisher of the Gazette, as also of the Times. The local matter and advertisements were written up at Savanna, and sent to Shannon to be put in type. This arrangement continued only ten weeks. September 11, 1875, was the date of the first issue of the Times, printed in Savanna, a six-column folio, by Greenleaf & Mastin. The material of the Shannon Gazette was purchased and brought to Savanna at that time. This arrangement continued until the following March, when Mr. Mastin retired, Mr. Greenleaf purchasing the entire office, etc., and continuing the paper as editor and proprietor. The Times has a bona fide circulation of about eight hundred copies, liberally supported by the business men of the city. The Times goes to all parts of the county, and is a creditable publication, not only to its manager and the town in which it is published, but to the county at large.

As a matter of reference, it may be said that no one of the several papers published in Carroll County is designated by the authorities as an official organ, but each of them is paid a small sum for publishing the proceedings of the

board of supervisors.

The Savanna Circulating Library Association was organized in 1875. It has

a library of 303 volumes.

Savanna was first incorporated as a town in 18—. It remained under that government until 1874, when a city charter was obtained. The first mayor under the city charter was Medard D'Puis. The present mayor is Jeremiah Wood. At the first election under the new charter, there was an animated contest between the license and anti-license people. The contest was very close, but the license ticket was elected by a small majority, which has ever since been maintained.

Monthly Fair.—An effort is making to establish a monthly fair and market for the exhibition and sale of stock. An organization for this purpose is already tormed, with Munroe Bailey, of York Township, as president. The experiment was undertaken about six months ago, and two very creditable exhibitions have

taken place.

Business, etc.—All told, there are about fifty business houses in Savanna. There was a time, anterior to the building of railroads, when there were many more. In those days, people came from Winnebago, Stephenson. Ogle and other counties to Savanna for their supplies—groceries, flour, etc.— and the merchants and traders drove a thriving and prosperous business. In the years 1837–8, especially, Savanna was a kind of general depot, a grand trading point, and those interested there planned great things for the future, and expected to see their village become a city of tens of thousands; but the building of rail-



M. Drench YORK TOWNSHIP



roads blasted their hopes, disappointed their expectations. As an instance of the immense trade of those days, it is recorded that one single merchant, Luther H. Bowen, sold two thousand barrels of flour during the year 1837. It must be remembered that there were other merchants doing a proportionate share of business, and that the population then was very meagre as compared with the

population of the present day.

Nestled down on a level plateau or savanna of land, at the foot of towering bluffs, crowned with a heavy growth of timber, Savanna has a very handsome, if not picturesque, location. The business houses are, in the main, confined to one street, running parallel with the river, and extending nearly two miles in length. Some of the business houses are large, and carry heavy stocks. They are supported by local trade, and carefully managed. Many of the residence houses are handsome and commodious. They are nearly all built of wood and brick, although the bluffs afford inexhaustible quarries of the best of building stone. The first brick house was erected in 1838, by Mrs. Harford. It is now owned by Miss Ewing, of Clinton, Iowa.

Such is the history of Savanna at the close of the year of our Lord one thousand eight hundred and seventy-seven, dating from the Fall of 1828, and compiled from data furnished by Dr. E. Woodruff, D. H. Bowen, John Orr and Simon Greenleaf, Esq., editor of the Savanna *Times*, and respectfully dedicated to the memory of Luther H. Bowen, the founder of the village, the first

merchant, and for over forty years a useful and influential citizen.

#### THOMSON.

The Village of Thomson is an outgrowth of the Western Union Railroad. It is situated on sections 24 and 25, York Township, in the centre of a very beautiful valley, hemmed in by the Mississippi River on the west, and a high range of bluffs on the east. At this point, the valley is very nearly four miles in width between the bluffs and the river, and Thomson is about midway between them. North and south the level prairie, dotted all over with well-cultivated farms, handsome houses and large barns, stretches away as far as the eye can reach.

The first house erected on the ground now occupied by Thomson was built by Norman Judson. It was of the kind known as a "grout house," and is still standing and occupied by Dr. Saunders. At the time Mr. Judson was building this house, there was an unmarried man here, and who remained for some time, but his name had escaped the memory of those from whom these data were gathered. That gentleman is now a resident of Morrison. Herman Worthington bought out Judson's interest; Worthington sold to a Mr. Hoover, and Hoover sold o the railroad company. This tract of land is described as the west half of the southeast quarter of section 24.

The village site was laid off by Messrs. Thomson and Smith, of the railroad company, in 1864. In 1868, Norman D. French bought out Thomson's inter-

est, and March 6, 1867, Smith transferred his interest to Noah Green.

The first buildings erected after the town was laid off were the Thomson House, now under the management of D. W. Herman, and the store rooms occupied by Mrs. Stephenson and J. O. Vallette. For two years after the sale

of lots commenced, building was active.

January 12, 1865, the first regular train of cars passed Thomson. In the middle part of this Winter, an old warehouse was moved down from Savanna, by Enoch Chamberlain, and re-erected near the depot buildings. Chamberlain occupied this building about one year, and then sold it to Noah Green. A little later, Dr. Snyder built an addition to this old building, which, in a short

time, also fell into Green's hands. The warehouse is now occupied jointly by Noah Green and Norman Lewis, although they are not partners in business. Last year (1877) their bu iness amounted to \$120,000.

Green continued to manage the business alone for about two years after he bought out Enoch Chamberlain, when he admitted Mr. John A. Melendy as a partner. This partnership continued about two years, when Melendy retired.

Educational.—In 1865, the first school was taught in Thomson. A Miss Brown, daughter of Noah Brown, was the teacher. When the building of a school house was undertaken, there were only five legal voters in the district, three of whom were school directors. The building was commenced in 1865. The house then fashioned answered the demands of the district until 1871, when an addition was made for graded school purposes. The school is now composed of three departments, accommodating 150 scholars, who are under charge of Professor McKay, as principal.

Churches.—Two church edifices grace the Village of Thomson—the Christian and the Methodist Episcopal. The Christian Church was built in 1866-7, at a cost of \$2,000. The present membership is about fifty. There is no regular pastor, but the organization is kept up, and services held whenever occasion presents for securing a preacher. Its Sabbath-school is in good condition,

and numbers fifty scholars. John Murphy is the superintendent.

The M. E. Church was built under the pastorate of Elder Campbell, in 1870, at a cost of \$2,500. The society numbers about seventy-five communicants, with a flourishing Sabbath-school of fifty scholars, of which Homer Judd is superintendent. Rev. J. S. Best is the preacher in charge of this work, and

is serving his second year.

Masonic.—Thomson Lodge, No. 559, A. F. and A. M., was chartered in 1868-9. The following named brothers were the first officers of the Lodge: W. M., Peter Holman; S. W., Noah Green; J. W., R. D. Smith; Treas., John A. Melendy; Sec., D. T. Hobart; S. D., John Green; J. D., H. E. Osgood; Tyler, James Green. This lodge now numbers about fifty members, but is destitute of a hall.

On the evening of December 14, 1877, Volney Armour. Esq., and his daughter, Miss Capitola Armour, of Mount Carroll, began a temperance work in Thomson that continued until the evening of the 16th, that had a marked effect among the people. It was a Red Ribbon movement, and took in over three hundred persons—among them several hard and almost confirmed inebriates. The older citizens of Thomson and the surrounding country took an active interest in the work, and the New Year (1878) dawned upon a happier state of things at Thomson than had been known for many a long day before.

Thomson numbers about twenty business houses of various kinds, all of which seem to do a good business. It is a shipping port for a district of country of ten by fifteen miles in extent, that is rich and well improved. To Captain Dunn, a true patriot, an old settler, ex-sheriff of the county, and an enterprising and pushing business man, the readers of this book are indebted for the following statistics as showing the business transacted through the railroad station at this point for the last year, ending December 31, 1877:

Stock-Hogs	4	
Sheep		
Cattle		
Grain		412 "
Total		564 cars.
Amount of freight re-	ceived	2.186,580 pounds.

#### LANARK.

Lanark is situated on section five, in Rock Creek Township. The first settler in this township was David Becker, who settled here in 1844, and made a claim of the land now included in the farm of Daniel Belding. Until Mr. Becker settled here, the primitive stillness had never been disturbed nor the soil broken by the innovations of civilization. The settlements, as elsewhere noted, had been confined to the shadows of the groves, and when Mr. Becker selected his claim and expressed his determination to settle "away out on the prairie," it was supposed he was making a very hazardous and foolish experiment—that no civilized white man or white woman could withstand the exposures and winds of an open, unobstructed prairie plain. But he only laughed at such objections, and ventured upon the trial. Time and industry proved his wisdom. His cabin was built, and while his neighbors in the groves were grubbing, cutting and mauling away to make farms, he was enjoying the ease of a farm already made, the enclosures alone excepted. Soon after the selection of his claim, the virgin soil was turned over by the breaking team and plow of E. Spaulding and L. T. Easterbrook. The next settlers were Z. B. Kinkade, John Kinkade and Nathaniel Sutton, who came in the Spring of 1846, and located on section seven. Z. B. Kinkade was the next man after Becker to commence making a farm by breaking up the prairie. Settlements in the townships were slow for a number of years, and until there was a prospect for a railroad, after which immigration was rapid. In locating the town, John Nycurn donated 80 acres to the railroad company, and they purchased 80 acres more—making them owners of 160 acres. The company has contributed liberally, in lots, to most of the church societies. After the lands granted to the Illinois Central Railroad were selected, land entries were rapid, and nearly all were taken up for farms and homes—but very little being entered for purposes of speculation.

From 1845 to 1850, the people of Northern Illinois were considerably interested in devising ways and means for building railroads. Almost every neighborhood had a scheme of its own. Every settlement wanted a railroad, and many men who owned land that was intersected by cross-roads imagined that, if railroads were built, they couldn't fail to centre at his particular place. In some instances, magnificent plans were based on small prospects. Many towns were laid off—on paper. High-sounding names were given them and their streets and avenues. but their glory and prosperity didn't last long. They went down before more fortunate rivals, and are now only known in name. Among such towns in this part of Carroll County was Georgetown—about four miles north of Lanark, of which Messrs. Stanton, Turner and Puterbaugh were the proprietors. At one time, when the Racine & Mississippi Railroad bade fair to be a completed success, Georgetown had a promising future, but when that

enterprise failed, Georgetown's glory departed.

The first house built in Lanark was a small one-story frame structure, 16 by 96 intended for a boarding house, for the accommodation of the men employed in building the Lanark Hotel, now occupied by Samuel Deitrich. The old boarding house was built under the direction of D. W. Dame, and, when completed, was put in charge of Daniel H. Stouffer and wife, the first family to claim an abiding place in the new town. That shanty-like structure has undergone a good many changes and alterations since that time, and is now included, for the most part, in the building occupied by C. E. Wales & Co., as a hardware store, on the east side of Broad Street.

When it was known beyond question that the railroad would be built, there was a rapid influx of aspiring business men. Situated in the centre of as grand a farming district as there is in Illinois, Lanark was conceded to be the "coming town" in this part of the state, a concession that has been fully sustained by

time and its developments. Building didn't drag, but men of brains, money and muscle, went to work with a will, and it was not long until all the prominent corners were taken and occupied. Where, but a few months before, there was nothing but an undisturbed prairie, with no really productive and remunerative farms within sight, all became hurry and bustle. Stores and trading places were opened just as fast as accommodations could be secured. The country around began to liven up, farms to be made, houses and barns to be built, every month adding some new improvement, until now, look out in any direction, and evidences of wealth and comfort and progress rise up to relieve the eye's wanderings. From the old boarding shanty of a few years ago, Lanark has grown into a well regulated and well governed town of 1,500 people, whose homes and business houses give token of intelligence, thrift and comfort, Many of the business houses are large ones, their annual transactions reaching far up into the thousands. The founders of the town were wise and liberal in their establishment of the streets and avenues. They are not narrow, pent up, alleylike concerns, but wide and convenient, and, as they come to be occupied with residence houses, have been handsomely shaded, while wide, substantial plank walks line their sides from one end of the town to the other. With all the streets and avenues macadamized, as is the purpose of the citizens, Lanark will become as popular among non-residents for its attractive beauty as it is dear to the people whose homes are within its limits.

The Lanark House was commenced on the first day of July, A.D. 1861, under the patronage of the railroad company. It may be regarded as the first house of more than one story completed in Lanark. Others soon followed, but

it is the pioneer building of more than one story.

The first business house was a small establishment, opened by "Uncle" Chauncy Grant and his one-armed son, William. Their stock was small, and did not exceed \$150 in value. However, they prospered, and made some money and accumulated some property. Their old business stand is now occupied by

Mishler, as a grocery establishment.

Among the first houses erected here, was a one and a half story building, now owned by Andrew Tomlinson, the lower part of which is occupied as a fire engine house, and the upper part as a dwelling that has a history within itself. It stands on the east side of Broad Street, between Carroll and the railroad track. This building was first erected in New Orleans out of live oak lumber and timber for a warehouse. In later years it was taken apart, moved up to St. Louis, and re-erected on the levee at that city. When the steamboat interest became strong, and demanded the tearing away of the small warehouses, this building was again taken down and moved up to Savanna, and again re-erected as a warehouse. When the Western Union railroad track was established, it obstructed the proposed track, and was condemned and ordered removed. Henry Pierce then became its owner and when the railroad was completed, the company gave him free transportation for it, and he removed it to Lanark. Here it was again re-erected, and in the upper part two or three rooms were fitted up for family use, and were occupied by A. M. York, in whose family occurred the first birth and first death in Lanark. York came here as a young attorney, and hung out his shingle from this building, and used it both as a residence and a law office. When the war came on, he enlisted, and in due course of time, became manager of the Freedman's Bureau, at Paducah, Kentucky. After the war closed, he found his way to Independence, Montgomery County, Kansas, and was elected as State Senator from that district. While serving as such senator, an election of United States Senator occurred, in which York took an active part, and won a national reputation, by exposing the means (as he alleged) by which Pomeroy proposed to secure his re-election to the United States Senate, and sent up to the speaker a package of \$7,000, which he declared Pomeroy had given him for his vote. He also acquired some notoriety by

tracking up the murderer of his brother, Dr. York, and fastening it upon the

Benders, who lived near Thayer, in Kansas.

Since the time when these buildings were first erected in Lanark and the first business house opened, there have been many changes. Business houses increased in number and importance as the country around was developed and improved, until there are now about seventy-five establishments of various kinds—dry goods stores, clothing stores, grocery and provision stores, millinery establishments, grain elevators, lumber yards, etc. The aggregate business, is, perhaps, larger than the business of any other town in the county. The annual shipments of grain and stock are large—a statement of which will be found in another place. Besides the stores and other trading places, there are a number of shops of various kinds, devoted exclusively to the demands of the farmers of the country surrounding. Among them all there are none that rise to the dignity of manufacturing establishments as compared with those of larger towns and cities, and which are the life and support of the communities in which they are located. But this is no fault of the Lanark mechanics. They are just as industrious, just as competent as the mechanics of larger places, and the only reason their shops are not larger is because the same practices exist here that exist in many other localities, to wit: people prefer to go abroad for a manufactured article—a wagon, a plow, a cultivator, or whatever else they may need, to buying of their own home manufacturers.

Of their church edifices and school building, the people of Lanark have just occasion to be proud. When the town was four years old, the people moved for the erection of a school house, the style and architecture of which should be in keeping with the character of the town that had been named in honor of the home county of the Glasgow (Scotland) banker who had advanced the money to build the line of railroad on which it was situated. In laying off the town, the railroad company, through Mr. Dame, as their agent, had designated one entire square or block, for the uses of a public park, and another square for the uses of a public school house. When the people came to consider the building of the school house, a controversy arose between them and the company's agent, that resulted in the building of the house in an entirely different location. This controversy enters so largely into the history of Lanark, that the following proceedings of the board in relation to it are deemed essential:

At a meeting of the board held on the 13th of May, 1863, notices were issued for a special school meeting to be held at the school house on Wednesday, May 25, 8 o'clock P. M., for the following purposes: "First, to vote upon the number of months school shall be kept the following school year; second, to vote upon building a house for a graded school upon the block of ground donated for that purpose by the Railroad Company."

At that special meeting, the whole number of votes cast was 24, of which 15 were in favor of ten months' school, 7 in favor of eleven months' school, and

2 in favor of a nine months' school.

The question of a graded school was then considered, and, after some discussion, Messrs. "D. W. Dame, M. Martin and G. Lobingier were appointed a committee to make arrangements for a general meeting of the town. An organization was then effected. Edgar H. Dingee was chosen president; Elias Miller, secretary, and P. B. Stouffer, treasurer." The meeting then adjourned until Monday evening, May 30. At that meeting, a portion of the committee being absent, "a general debate took place upon the subject of education as connected with the graded school." Messrs. Porter, DeWolf, Newcomer, Lobingier and Dame were appointed a committee to report a plan based upon the principles of the School Law of Illinois, for the establishment of a graded school in Lanark, said committee to report to a general meeting to be held in Lanark, Saturday, June 4.

Saturday, June 4.—At this meeting the above-named committee reported

as follows:

That a majority of the committee visited the graded schools in Freeport, that they consulted and advised with the directors and teachers of said schools, and with leading and prominent friends of the cause, and that after a pretty thorough investigation of the subject, they would recommend that School District No. 3, in Rock Creek Township, move in the enterprise and raise funds for the same by taxation, according to the school law pertaining to the power of districts through their directors, to borrow money and assess taxes; and by any other means deemed proper and best, such as donations, excursions, festivals, selling of scholarships, etc. The committee would also recommend that the directors, after the sum desired is obtained, procure a deed of the block proposed to be donated for a graded school from Richard Irvine, Esq., to the trustees of schools of said township. All of which is respectfully submitted. Jas. DeWolf, J. B. Porter, Thomas W. Newcomer, D. W. Dame, George Lobingier, Committee.

The report of the committee was adopted, and an excursion made to Racine and Milwaukee, by railroad and steamboat, for the benefit of the school district; the management and arrangements of the excursion being left to a committee

consisting of D. W. Dame, Dr. J. Haller, and T. W. Newcomer.

June 16th, a special meeting of the citizens of the district was held at the school house, under call of the directors, to vote—first, upon the building of a house for a graded school; second, to levy a tax of two per cent, to apply towards building the same; and third, to authorize the directors to borrow money for the above purpose. The result of that election was as follows: For building a house for graded school, 25 votes were cast—against, 2; for the tax of two per cent, 28—against, 3; to authorize the directors to borrow money, 25—against, 1.

The excursion to Racine and Wisconsin did not turn out well, but left the

district in debt to a small amount, but which was subsequently liquidated.

September 27, Mr. Dingee tendered his resignation as a school director, and at a special meeting, October 31, Z. B. Kinkade was chosen to fill the

vacancy.

From the last date above mentioned, until the regular annual meeting, in August, 1865, the records of the clerk of the board are principally taken up with financial minutes. In August, however, Mr. Edgar H. Dingee was again elected as school director for three years, and at a meeting of the board held at the office of P. B. Stouffer, on the 14th of August, Mr. Dingee was elected clerk of the board.

August 26, a special school meeting was held to authorize the directors to select and acquire the title, by donation or purchase, of a suitable piece of land upon which to erect and build a school house; to authorize and empower the directors to levy a tax annually of such amount as they might deem necessary, not exceeding three per cent, in any one year, and to borrow any sum of money not exceeding five per cent, in any one year, and to erect and build a school house of such size as shall be determined upon, not to exceed in dimensions 60 by 40 for the main building, with a vestibule not to exceed 16 by 48 feet, etc., the directors, however, not being required to build in that precise manner, but were allowed to exercise their own judgment as to size, style and architecture. Third, to borrow money, in any sum they might deem necessary, for the purpose, at any rate of interest at which it could be secured, not exceeding ten per cent, etc. Fourth, to vote on the number of months school should be taught, etc. These propositions were voted upon under the head of Articles 1, 2, 3 and 4. Forty-eight votes were cast, as follows:

For article 1, 45 votes were cast; against, 1; for article 2, 45 votes; against, 1; for article 3, 45 votes; against, 1; article 4, for nine months' school,

46 votes; for twelve months' school, 1.

From the date of this meeting until the next regular meeting, in August, 1866, we find but little in regard to the proposed building. At this meeting, Dr. J. Haller was elected director for three years, to succeed Thomas W. Newcomer, whose term expired. Ten months' school was also adopted.

January 15, 1867, a special meeting was called, on motion of Dr. Haller, to

determine by vote whether the district would build a brick or wooden building. At that meeting, plans and estimates of cost were submitted, as follows: A 56 by 60 feet brick, \$10,070; ditto, wood, \$9,279.16, exclusive of seating. Seventy-one votes were cast in favor of a brick building, and twenty-four in favor of a wooden structure.

December 27, the board had resolved to enter into a correspondence with the railroad company, to ascertain upon what terms they could secure the block of ground the company had surveyed out for school purposes when they laid off the town. The company had set aside two blocks—one as a public park,

and the other for school purposes, as already intimated.

In considering the building of the school house, the board of directors had determined to build it independent of contractors—i. e., to hire masons, carpenters, etc., by the day; to procure the stone, brick, etc., by inviting bids through an advertisement in the Lanark Banner, but to hire some competent architect and builder to superintend its erection. At a special meeting of the board, held at Dr. Haller's office, January 26 (1867), the proposition of Alexander Smith, architect and builder, of Chicago, was considered and accepted. He proposed to superintend the building of the school house, to make his own drawings, and all contracts, and to take full charge of the building and mechanics for six hundred dollars—subject to the directors.

ics, for six hundred dollars—subject to the direction of the directors.

During these proceedings, a correspondence had been opened between the school authorities and the railroad company, in regard to the block of ground already recited. An instrument of writing had been made out and was ready to be delivered, but its propositions were not in harmony with the views of the people, and as they came to be understood, they evoked a good deal of heated discussion among the people interested. April 22, a meeting of the board was held at Gotshall's office, to consider the question of accepting the deed, or lease, as it was claimed to be, in fact, by a good many. That instrument proposed to convey to the district block 14 for school purposes, and on which some material had already been delivered. When a vote on the acceptance of this instrument was taken, it was rejected—E. H. Dingee voting to accept the deed, and Dr. J. Haller and P. B. Stouffer voting against it.

The objectionable conditions of this deed were as follows:

"That the directors of the district shall put up a building of brick and stone, not less that 44 by 50 feet, three stories high, to be used as a school house, and for no other purpose whatever. Proper additions may be put up, as the district may require, but no other building shal be erected on said block, except the necessary out houses; and further, that the directors shall keep a graded school in said building, and the higher class shall be open for scholars possessing the requisite qualifications, from other districts of the Township of Rock Creek, by paying the tuition provided by law for children attending school from other districts. And if any or all of these conditions are not complied with, the land shall revert to Richard Irvine."

The deed was returned to D. W. Dame, representing the grantor, and a request made to have it so modified as to render it satisfactory to the district. He refused to comply with the request, saying that the only change he would make would be from the hands of the directors to his own. Immediately after said interview, E. H. Dingee tendered his resignation as director, which was

accepted, and an election was ordered to fill the vacancy.

At a special meeting of the board, held May 1, Emanuel Stover made a written proposition to the board to sell to the district a certain lot or parcel of land, on which the school house was finally built, for the sum of \$750, and to convey the same to the board in a clear warranty deed. The contract was accepted, so far as the board of directors were concerned, and a contract entered into with him for the fulfillment of his proposition, but on Monday, May 8, a special school meeting was held at the school house, to submit the question

of the two sites to the people of the district. At that election, 107 votes were cast, as follows: In favor of the Stover lot, 72; in favor of the railroad lot, 35; a majority of 37 in favor of the Stover lot. And there the school house was built.

It is a very imposing brick structure, situated on an elevated lot of ground, and from its upper windows a handsome view of the surrounding country, for many miles, is obtained. The people by whom it was built have just cause to be proud of its grandeur and magnificence. School is maintained within it about

nine months of each year.

Three hundred and twenty pupils are enrolled as regular attendants. Within the last three years the school has furnished itself with a good organ by means of exhibitions. The school is also provided with a good library and all the necessary apparatus to its successful management. The school house and grounds cost \$15,000, since when additional improvements have been made to the value of \$2,000, increasing the value of the Lanark School House and grounds to \$17,000. The bonds issued in aid of the erection of the building have all been taken up, and the district is entirely out of debt.

F. T. Oldt, A.M., the principal, is a graduate of Lafayette College, Easton,

Pa., and has held the position for three years. His aids are:

Fonetta Flansburg, Assistant.
Frank Lines, Grammar Department.
Stella White, Intermediate Department.
Maggie Booker, Second Primary Department.
Mrs. M. E. Emery, First Primary Department.

#### CHURCH INTERESTS.

GERMAN BAPTIST, OR BRETHREN CHURCH.

Church at Arnold's Grove.—The first minister in this church, and even the first in the county of this order of people, was Henry Strickler. He came here in the year 1841, and soon gathered around himself a little band of believers. In 1851, Christian Long, also a minister, moved to this place, and by his active labors in that year forty were added to the church by confession and baptism, and quite a number by emigration.

In 1854, a plain, substantial meeting house, 40 by 60, was erected on the farm belonging to Henry Strickler, Sr., and David Emmert was chosen to the ministry. Soon after this, Michael Sisler and John Buck were also called to preach the Gospel, and the church steadily increased in number for several years. In 1857, within two months, ninety-six persons were received into fellowship by

faith, repentance and baptism.

About this time, Henry Myers located near Milledgeville, David Rittenhouse at Hickory Grove, and John Sprogle at Cherry Grove—all ministers, and formerly from Pennsylvania. By their labors, each soon had gathered around him a number of faithful followers; yet all were members of the one organization at Arnold's Grove. Thus matters continued until the year 1861, when three new organizations were effected, and called the church at Cherry Grove, the church at Milledgeville, and the church at Hickory Grove. This still left the church at Arnold's Grove in a prosperous condition. Many, however, have since emigrated to Iowa and Kansas, among the number, Christian Long and Michael Sisler, who now reside in Dallas County, Iowa, leaving John J. Emmert, Jacob Shirk and Joseph Stitzel as ministers at the present time. Its membership is about ninety.

The Church at Cherry Grove.—As already stated, this congregation originally consisted of a part of the Arnold's Grove Church, but in 1861 was formed

into a separate body. As soon as an organization was effected, steps were taken to erect a place of worship, and though the membership was small and their financial resources limited, by the aid of the Arnold Grove Church they soon had a house 40 by 64 for use, near the Village of Georgetown. Under the oversight and care of Elders John Sprogle and Michael Bollinger, the church increased rapidly, and notwithstanding the large number who have moved away and died, there are yet 225 members in this church. This church is particularly

noted for its large congregation and activity in missionary work.

In 1874, a house of worship 40 by 60 was built in Shannon, and in 1876, another in the City of Lanark. In 1875, a number of important events occurred in this church, one of which more or less affected the entire brotherhood in America. In that year there lived in Lanark a man by the name of Christian Hope, a native of Denmark, and a harness maker by trade. He was an earnest, zealous worker in the church, and somewhat remarkable for his simplicity of thought and manners. During the year, he received repeated calls from his old associates in Denmark to have the brethren send them ministers to teach them the way of the Lord. Through the church here, all the churches in Northern Illinois—thirteen in number—were apprised of the call for missionary labor, and the result was, a district meeting was called at Cherry Grove meeting house, Nov. 13, 1875, when Christian Hope was called to the ministry, and on January first started to Denmark, being the first regular missionary to Europe by the church in this country. However, before he was chosen to this important station, he had, before and after his usual working hours at his trade, translated several pamphlets into his native language, which he carried with him to Europe for publication and free distribution, the church in America having contributed several hundred dollars for this purpose.

While this important work was being pushed to completion, a series of meetings were held, and the result was fifty-two persons were added to the already large membership. The church now numbered about three hundred, and it was considered good to form a new organization on the east of the old church, to be known as the Shannon Church, which was done on the 14th of November, being the fifth in the county. In 1876, the Brethren at Work Publishing House was established in Lanark, by J. H. Moore, J. T. Myers and M. M. Eshelman. This, with a new house of worship in the city, gave this people considerable prominence and energy in this part of the country, and had no inconsiderable effect on the church in general. There are now upwards of sixty members living in the city, and the steady growth of the church in and out of the city attest their prosperity and permanency. Ministers: H. Martin,

M. Bolinger, J. H. Moore, D. B. Puterbaugh and S. J. Peck.

The Church near Milledgeville.—This, as already observed, was organized in 1861, and immediately erected a large and well-arranged meeting-house. The church has steadily increased in number, and at present has about one hundred and seventy-five members. Martin Myer, Jacob Hangers, Tobias Meyers, D. M. Miller, M. Kimmel and Wm. Provout have been the ministers. The church is noted for its energy and liberality in Christian work.

The Church at Hickory Grove.—This church, also, dates its origin from 1861, and by removals to other parts of the country its membership has been reduced to about forty. Notwithstanding the apparent disadvantages under which it sometimes labors, its members have exhibited a commendable devotion to principle and Christian usefulness. The ministers have been: David Rittenhouse, Geo. D. Zollers and Jesse Heckler. The congregation has a neat, substantial meeting-house, seven miles west of Mount Carroll, where meetings are held regularly.

The Church at Shannon.—The number of members is about seventy-five.

Ministers: Lemuel Hillery, S. Mattes, B. F. McCune. Meeting-house, 40 by 60, with basement.

General Remarks—Characteristics.—They are noted for their industry and integrity. Nearly all farmers, and thrifty and economical. Very good to the poor, allowing none of their members to be kept by the county. Dress plainly, wearing neither gold, silver, costly array, nor ornaments of any kind.

Methodist Episcopal.—The first organization of the present Methodist Episcopal Church society of Lanark took place in 1858, in Cherry Grove Township, under the ministerial labors of Rev. J. D. Brown, who continued to preach for the society for some three or four years. In 1860, the society built a church edifice in Rock Creek Township, about one mile from the site of the present City of Lanark, costing \$1,200. In the Winter of 1861, that church building was removed to the Lanark town site by James C. Wheat and others. Up to 1869, the society had so increased in numbers and wealth that a new church building came to be considered a necessity, and arrangements were made accordingly. The work was undertaken, and on Sunday, the 8th day of January, 1871, the Rev. Dr. R. M. Hatfield, of Chicago, dedicated the new brick building to the worship of Almighty God. This church edifice is among the finest in the State of Illinois, outside of the larger cities, and cost the sum of \$20,000. The society now numbers 125 members, with a good and prosperous Sabbath-school, which was organized in 1862. The average attendance is one hundred and twenty. The superintendents from the time the school was organized down to the present time have been, in regular order, as follows: — Thompson, J. F. Hess, — Goodridge, J. W. Gormany (or Gorman), J. F. Hess, M. E. Harrish, J. G. Sheller, M. E. Harrish.

The presiding elders in the church have been: Revs. C. C. Bert. David Cassiday, W. F. Stewart, R. A. Blanchard, F. A. Read, W. H. Tibbals, and J.

H. Moore, the present elder.

Pastors: Revs. J. D. Brown, Lewis Peck, J. E. Hibbard, O. J. M. Clendening, Joseph Wardel, S. P. Lilley, J. O. Foster, M. E. Jacobs, Leonard Holt, A. Newton, T. Cochran, W. H. Tibbals, C. A. Bucks, and A. Campbell, present pastor.

Christian Church.—This church society was organized in Freedom Township, June 20, 1843, with eighteen members. James H. Smyth, David Tripp and Garner Moffett were the first elders, and A. G. Moffett and William Renner were the first deacons. The members of this branch of the Christian Church accept the Bible, and the Bible alone, as their rule of faith and practice. In 1865, the Freedom Township church edifice was torn down, moved to Lanark, and re-erected on its present site. M. Martin and Thomas Moffett, elders; A. G. Moffett, William D. Moffett and E. Stover, deacons. Present enrollment of members, 120.

The Sabbath-school was organized in 1867, with twenty-five scholars, and W. Beans as superintendent. Present membership, 140; Mr. Beans, superin-

tendent.

Present pastor, J. H. Wilson; D. D. Wiley, T. O. Mershon, elders; E. Stover, W. D. Moffett, H. Shumway, David Mellen, W. T. McLay, deacons; W. Beans, clerk.

Congregational.—This society was organized in 1859, by Rev. J. P. Parker, about three fourths of a mile east of the City of Lanark, and was removed to Lanark in 1863, under the pastoral labors of Rev. Mr. Kilborn. Rev. L. Higgins was pastor from 1864 to 1872, and was succeeded by Rev. Mr. Coleman, who remained to 1874 or 1875, when the present pastor, Rev. Mr. Paisley, succeeded to the charge. Their Sabbath-school was organized in 1863 by Rev. Mr. Kilborn, who was the superintendent one year; Rev. Mr. Higgins, seven

years; Rev. Mr. Coleman, one year, and Mr. George Lattig, one year. Prof. T. Oldt is the present superintendent. Church membership, 40. Cost of church building, \$2,500.

Baptist Church.—For several years before Lanark was founded, when these beautiful and fertile prairies were in their pristine condition—except a few sparsely settled locations, in which were the humble homes of enterprising citizens from the Eastern, Middle and Southern States, and who, as a class, have always followed "the star of empire westward"—Baptist principles were then represented in Carroll County, by a very respectable proportion of those who were the advanced guard of civilization.

A profound conviction of the truth and equity of these principles induced the Baptists of Lanark and vicinity to take preliminary steps toward the organization of a church. The first meeting was held at the house of Bro. W. M. Jenks, October 24, 1867, Rev. D. S. Dean, of Lena, in the chair; Bro. J. E. Millard, secretary. Prayer by Rev. J. V. Allison, of Bethel Church, Elkhorn. The next meeting was held at the residence of Bro. J. B. Porter, November 6, 1867, Bro. E. H. Dingee in the chair; Bro. J. E. Millard, secretary.

After some preliminary business, the secretary was instructed to invite the churches in the association to send three delegates each, to meet the society of Lanark, on the 13th day of November, 1867, for the purpose of organizing a

Baptist Church.

Rev. J. T. Mason, of Sterling, was invited to preach the recognition discourse. Committees of reception and arrangements were appointed. latter obtained permission to meet in the Congregational Church. Delegates from churches evinced a deep interest in the work by a full representation.

After devotional exercises, the council was organized by electing Rev. J. T.

Mason, moderator, and Bro. J. E. Millard, secretary.

Rev. J. V. Allison offered the following:

Resolved, That we now unite ourselves together in assuming the obligations of a Church of Jesus Christ, to be known as the "First Baptist Church" of Lanark.

After some discussion, the resolution was carried.

The constituent membership consisted of twenty-three persons, without a place of worship. These members were as follows: William M. Jenks, Lizzie M. Jenks, James E. Millard, Hannah D. Millard, Mrs. H. N. Hemiway, Edgar H. Dingee, Mary Dingee, John B. Porter, Sarah A. Porter, Mary C. Porter, Maria McWhinny, J. B. Corbett, Sarah Corbett, Henry Selemire, Hannah Selemire, Julia Ann Newcomer, George W. Miller, Maria Miller, Ann Eliza Sherwood, Betsey Smith, Mary B. Hemiway, Hattie Gilbert, Corrilla Dean.

Having rented the school house, now the "Church of God," in which to meet, they settled the Rev. John Merriam, March 15, 1868, as their first pastor. During his pastorate, his labors were blessed of God. Nineteen were added to the church—twelve by baptism. He resigned February 17, 1869. closed his activities in the Church Militant, and now rests in the Church Triumphant from all his labors. After an interim of about three years, the Rev. N. E. Chapin, of Wisconsin, was called and, July 17, 1872, was settled as the second pastor of the church.

Bro. Chapin brought to his work in Lanark a ripe and varied experience in the living ministry; he was profoundly orthodox, and recognized nothing but "Christ and Him crucified" in his teachings. He resigned February 12, 1875. His ministry was blessed by many coming to Christ under his ministration of the Word.

The leadings of the Holy Spirit induced the church to take steps toward building a house of worship of their own. On the 12th day of April, 1873, Bros. E. H. Dingee, J. B. Porter and George W. Sherwood were appointed a committee to procure a plan and estimates for a church. The committee reported and submitted a plan for a church building 32 by 46, drawn by Mr.

D. H. Snyder, estimated to cost \$2,500.

The plan was adopted and the committee instructed to proceed with the work, which was carried on to completion. The style of architecture is Gothic. The building has two steeples, the one in which is the bell being the higher of the two. Their relative height, however, gives a beautiful and symmetrical proportion to the whole contour of the edifice. The windows, with their Gothic and magnificent proportion, finished with stained glass, present to the eye, by very many appropriate designs and monograms, objects of study which, in the soft and mellow light within, lead the mind to pure, holy and celestial contemplation. The seats are folding, and made of striated alternations of ash and walnut wood. The church has a seating capacity of two hundred and fifty persons. A baptistry is under the pulpit, with the orchestra facing it. When fully completed, lot, church and furniture cost \$3,818.50, upon which some indebtedness remains. The church was dedicated, October 8, 1873. Rev. J. T. Mason, of Sterling, preached the sermon. Rev. N. E. Chapin having resigned February 19, 1875, Rev. W. E. Bates, of Watertown, N. Y., was called, and settled July 10, 1875, and ordained September 28, of the same year; having served his country during the war, using carnal weapons. When honorably dismissed from the service he entered Madison University, and, after graduating, he entered the theological seminary. There he obtained that "drill" which so eminently fitted him for the service of the Captain of his salvation. His weapons of warfare now are not carnal, but spiritual, and by the use of which the Lord has blessed his labors. As a soldier of the Cross, he uses no blank cartridges; he preaches the Word without any alloy, and has been successful in winning souls for his Master. Sister Bates supplements the labors of her husband by her many unostentatious Christian duties.

The Sabbath-school is, or *should be*, "the church at work." It is under the supervision of Bro. J E. Millard, than whom no man possesses a more perfect fitness for all its duties. The church obtained many of its additions from this department of Christian labor. As an evidence of this fact, from Sister J. E. Millard's class of over twenty young ladies, ten or twelve were brought to the Saviour, through the Word and her prayerfulness as a teacher.

The present teachers, besides the one mentioned, are Brothers Dr. J. B. Porter, John Forsythe, E. L. Byington, E. H. Dingee, Mrs. W. E. Bates, Mrs. J. H. Myers, Miss Katie Newcomer, Miss Laura Waters, Miss Minnie Eick. All are faithful and successful teachers. Bro. Dr. Porter, especially, is one of the most faithful, efficient and earnest teachers to be found, and as a profound exponent of Bible truths, his equal can hardly be found outside of the ministry.

The first regular officers were: Deacons, Dr. J. B. Porter and J. B. Cor-

bett; clerk, E. H. Dingee; treasurer, J. E. Millard; trustees, W. M. Jenks, Thomas W. Newcomer, J. B. Corbett.

Present officers: Deacons, Dr. J. B. Porter, J. B. Corbett; clerk, E. H. Dingee; treasurer; Andrew J. Waters; trustees, J. B. Corbett, J. E. Millard, Elliott Nichols.

Abrahamic Church.—This church was organized in 1866; it then numbered about fifteen members; it now numbers about thirty. They have no salaried minister employed, but meet every first day for worship, D. Gaus and P. B. Stouffer officiating as leaders.

The Lutherans also maintain an organization. The history of this society is

substantially as follows:

Sometime during the year 1873, Rev. J.W. Henderson was induced, by some Lutheran people in and around Lanark, and also by pastors in the Synod, to remove to Lanark from his prosperous and encouraging work at Tipton, Iowa.

He came to Lanark, with the promise of encouragement from the brethren of the Synod, and succeeded in organizing a congregation, but, from some cause unknown to the writer (and unnecessary to mention, if he did know) regular services were given up within a year or two after the organization was effected.

#### INDEPENDENT ORDERS.

Lanark Lodge, No. 423, was chartered Oct. 4, 1865, with 36 members. First officers: C. Cogswell, W., W. Beans, S. W., F. D. Tracy, J. W. Present membership 58.

Masonic.—Lanark Chapter, No. 139, commenced work under charter dated Oct. 7, 1870. First officers: G. A. Smith, H. P., E. Northey, K., D. W. Dame, S.

I. O. O. F.—Rock Creek Lodge, No. 424, was chartered October 11, 1870,

with six members. Present membership, 62.

The A. O. U. W. have an organization that is in good working condition.

Banking.—The First National Bank of Lanark was organized in the Winter of 1870, with a capital of \$50,000, which was afterwards increased to \$100,000, and subsequently reduced to \$50,000. Has a surplus of \$10,000. This bank does a large business, and has sold exchange on Chicago to the amount of \$480,000; New York, \$45,000; Milwaukee, \$120,000; total, \$645,000. Robt. Paley, President; John Paley, Cashier.

Stock and Grain Shipments.—Lanark is a great grain and stock shipping point. The following figures show the amount of business transacted by H. B. Puterbaugh's grain elevator and stock yards, from January 1, to December 22, 1877:

97 " corn, " 12 " rye, " 18 " barley, " 6 " wheat, " Amount seeds shipped, 175 cars live hogs, estir	l value " " " " , beside retail trade mated value " " "	16,615 24 2,400 00 3,150 00 1,980 00 5,239 97 131,250 00
Total amount		\$218,259 11
Furnished M. Prescott,	on joint account	58,857 21
Total aggregate val	lue	\$277,116 32

From January 1 to December 31, 1877, the shipments made by C. W. Stone were as follows:

No.	cars	wheat12	
44	66	oats105	
44	44	corn162	
66	66	rve 13	
66	44	barley 24	
66	44	rye	9

The Carroll County Banner was founded in May, 1864, by John R. Howlett, a native of New York, who continued its publication until September, 1867,

when the office was sold to James E. Millard, at which time the *Banner* had a circulation of nearly six hundred copies. The first number of the paper under Mr. Millard's management was issued Sept. 14, 1867, and was continued with only fair support until Jan. 18, 1871, when, having an opportunity to sell the material and fixtures in the office, and having been elected to the office of County Superintendent of Schools, the publication was stopped. The material was moved to Davis, Ill., and from thence to Pecatonica, Ill., and is now used in the office of the Pecatonica *News*.

The next week after the sale of the Banner to Mr. Millard, Mr. Howlett changed the name of the Shannon Gazette, which he owned, to the Carroll County Gazette, and commenced its publication at Shannon. For reasons best known to himself, and to secure a better location for the paper, Mr. Howlett, in the early part of the year 1868, removed the office to Lanark, and continued the publication of the Gazette at this place. By an agreement with Mr. Millard, at the time of the sale of the Banner office, Mr. Howlett had agreed not to publish a paper in Lanark, for the space of one year, and, on application of Mr. M—, he was restrained, by injunction, from publishing a paper in Lanark. Thereupon, the Gazette was sold to John M. Adair, who continued its publication for a period of some six months, when Mr. Howlett again became associated with its publication, and finally assumed complete control.

On the morning of April 29, 1872, the office was destroyed by fire. The material in the office was valued at \$5,000, and there was an insurance of only \$1,800 on it. The day following the fire, the citizens of Lanark, headed by the leading business men, formed a stock company and purchased the necessary outfit for a new office. The publication of the paper was continued, with an interruption of but a few days, under the auspices of the Gazette Printing Company, with Mr. Howlett as editor and manager. The new arrangement was prolonged for nearly a year, when the office was transferred to Mr. H., and the Gazette was published without further change up to near the time of his

death, which occurred in the latter part of July, 1875.

On the 3d of July, 1875, Mr. George Hay assumed control of the office; and on the 4th of September, W. W. Lowis was taken into partnership, and the paper was continued under their management until Nov. 7, 1876, when Mr. Hay sold his interest to F. H. B. McDowell, of Chicago. The partnership of Lowis & McDowell was continued until Feb. 1, 1877, when Mr. McDowell purchased the interest of Mr. Lowis. The paper has a bona fide circulation of nearly 1,000 copies, and its subscription list is constantly increasing. It is published in the form designated "a nine-column folio," is now published "at home," and has the largest circulation of any paper in the county. It is independent Republican in political complexion, and is progressive and earnest in its public policy.

The Brethren at Work Publishing House is, from present indications, destined to become the largest printing establishment in this part of the state. The house has an excellent outfit: a large Potter press, Gordon press, Peerless cutter, and other conveniences usually belonging to a first-class newspaper office. They are well prepared for all kinds of pamphlet and ordinary book work.

The Brethren at Work is a neatly printed weekly of eight pages, published in the interest of the German Baptist (or Dunkard) Church, and is owned and edited by J. H. Moore, S. H. Bashor and M. M. Eshelman.

The paper was established in this wise:

J. H. Moore, a minister, who followed house painting for a livelihood, and preached every Sunday besides, lived in the county, near Urbana, Ill. Here, in 1872, he commenced writing and had published several pamphlets in defence of the doctrine believed by his people. The pamphlets attained a wide circulation.

M. M. Eshelman, a school teacher, living near Lanark, also published several

pamphlets and one book of a few hundred pages.

In the Spring of 1876, times being hard and work scarce in Champaign County, J. H. Moore came to Carroll County, to carry on house painting, having had the promise of work here. He and Eshelman having met a few times, corresponded considerable. They both worked as house painters during the Summer, and spent their leisure hours drawing up plans for a paper, which they had had in contemplation a few years.

They corresponded with J. T. Meyers, of Germantown, Pa., who was publishing a monthly half German and half English paper, called the *Brethren's* 

Messenger.

In the month of September, 1876, this office outfit was moved to Lanark, taking up but a small portion of a large brick building they had rented. They soon had a large Potter press put up, and, Sept. 14, 1876, issued the first number of the *Brethren at Work*, then a small four-page paper.

As the denomination had no other paper in the West, it increased in circu-

lation very rapidly, reaching nearly four thousand the first year.

Moore moved his family to Lanark in September, 1876.

J. T. Meyers remained East.

In the month of November, 1877, the interest belonging to J. T. Meyers was purchased by S. H. Bashor, the most successful evangelist in the church.

The paper is strictly religious, fearless and outspoken. It rings out clearly and distinctly what it believes. The editors are not afraid to speak against sin of every grade and order.

#### SHANNON.

This village, of one thousand people, is situated about fourteen miles west of Freeport, and shows evidence of thrift and enterprise. It was commenced in the Spring of 1860, by William Shannon, whose name it bears. It has five churches, a union graded school house, one hotel, five dry goods stores, three hardware stores, two drug stores, three meat markets, four restaurants, one bakery, two boot and shoe stores, one steam flouring mill, two agricultural implement houses, one cooper shop, two wagon and blacksmith shops, one bank, one barber shop, one millinery shop, three physicians, two lumber and coal dealers, three saloons, one furniture store, one jewelry store, two harness shops, etc.

The first house at Shannon was a farm house, built by — Mastin before the village was projected. When the village plat was mapped out by the surveyor the site occupied by this house came within the limits. The growth of Shannon was slow until the railroad was established, after which its prosperity was very marked until the hard times came on. The country around in every direction is an excellent agricultural district, and highly improved. The

business houses are well managed and well sustained.

#### CHURCHES.

The Presbyterian Church of Shannon was first organized at Loran, in Stephenson County, in 1851; removed to Spring Valley, Carroll County, then to Badger Spring, in the same county, and was finally established at Shannon, in 1866. Present membership, 45. Have a Union Sunday-school of an average attendance of 167. Superintendent, R. M. Cook; pastor, M. F. Paisley. Their house of worship was originally built by the Methodist people, of whom it was purchased, at a cost of \$2,500.

United Presbyterian.—This church was first organized in Cherry Grove Township, in 1856, and was established in Shannon in 1862, and built a

house of worship the same year, at a cost of \$1,500. Present membership, 18.

Rev. T. E. Turner, pastor. Have no Sabbath school.

St. John's Evangelical Church was organized in 1863, and a church edifice erected the same season, at a cost of \$1,500. Present membership, 40. Pastor, Rev. G. C. Knobel. Sabbath-school membership, 70. Jacob Kehm, superintendent.

Methodist.—The Methodist Church was organized in 1864. For several years they worshipped in the St. John's Evangelical Church building, but in 1867 erected their present house of worship, at a cost of \$2,500. Present mem-

bership, 15. Rev. Mr. Trenortha, pastor. No Sabbath-school. Church of God.—In the Fall of 1875, Rev. Mr. Soule, of Mount Carroll, commenced preaching for the people of this faith, and under his ministration a powerful revival work was commenced, there being over two hundred professed conversions. These converts, together with quite a number of old professors, formed themselves into a society, known as the Christian Association of Shannon, Illinois. The officers of the society are a president, vice president, secretary and treasurer. The association holds weekly prayer meetings, and has preaching every two weeks by Rev. Mr. Soule. The week day meetings are well attended, as is also their preaching services. All Christian workers are invited into the society.

Catholic.—The St. Vandelin Catholic Church was organized in 1870, and bought the church edifice of the Presbyterian Society. This church organization has a membership of about forty persons. Rev. Father Stinberg is pastor of the

congregation, and has charge of the Sabbath-school.

Temperance.—The Red Ribbon Movement, organized under the auspices of Dr. Mcolster, is doing a good work. The society numbers something over two hundred, many of whom are from those who frequented the cup. officers are: Peter Speenburg, president; J. Johnson, vice president; Wm. Biles, Jr., corresponding secretary; H. Colvin, financial secretary; F. M. Hicks, treasurer; Chas. B. Sherwood, steward. The festival held by the ladies of the society on New Year's day and evening netted the society over \$60.

#### INDEPENDENT ORDERS.

A. F. and A. M.—Shannon Lodge, No. 490. The following are officers of this Lodge for the ensuing year: Christian Hines, W. M.; S. H. Butterbaugh, S. W.; Henry Flury, J. W.; James A. Shout, S. D.; Daniel B. Shore, J. D.; William Dodd, secretary; Jethro Mastin, treasurer. Regular meeting first and

third Monday in each month.

I. O. O. F.—Badger Spring Lodge, No. 573, was instituted April 28, 1875. A. W. Deal, N. G.; H. Barns, V. G.; W. Corrie, P. G.; P. Hyzor, treasurer; A. H. Hyzor, P. S.; W. K. Shannon, Rec. Secy.; B. F. Shiley, W.; W. F. Kramer, C.; R. Cheasman, R. S. S.; H. Kersey, L. S. S.; J. Barnes, O. S. G.; W. G. Stroup, J. S. G.; W. Biles, R. S. P. N. G.; J. Curtis, L. S. P. N. G.; P. Forney, R. S. V. G.; V. Whisler, L. S. V. G.; Jefferson Barrs, W. G. Stroup, W. S. Cowen, H. Kersey, A. W. Deal, trustees; W. Corrie, deputy; John Leonard, chaplain. Lodge meets every Saturday evening.

I. O. G. T.—Crystal Fount Lodge of Good Templars, No. 10, was organized in March, 1871. R. M. Cook, W. C.; Mrs. S. Sherwood, W. V.; John Barnes, W. S.; Robert Willey, W. F. S.; T. P. Newcomer, W. T.; A. Culver, C.; H. F. Brockmeier, M.; Miss Ellie Florey, I. G.; John Houghey, O. G. Membership, 50. Lodge meets every Thursday evening. Lodge deputy, John D. White; P. W. C. T., James A. Shout.

Educational.—The people of Shannon have never been neglectful of the educational interests of their children. A good brick school house, costing \$7,000, was erected as early as 1867, in which school has been maintained nine



I. V. Stollinger!

CARROLL COUNTY HERALD
MICARROLL



months of each year, employing four teachers. Principal, S. B. Hursh; Gustie Newcomer, first assistant; Kittie Moran, second assistant; Mrs. E. R. Buckley, third assistant. The school is well managed, and the best of discipline enforced. As compared with the other schools of the county, the Shannon School ranks high.

School Board.—R. M. Cook, president; A. W. Deal, director; William

Biles, director; Daniel Echhattz, treasurer.

Village Officers.—Peter Speenburgh, president; R. M. Cook, A. S. Lashell, C. Hines, Amos Yager, trustees; Dr. J. Maston, clerk; S. H. Butterbaugh, treasurer; police magistrate, J. Sweigard; police constable, Wm. Black; street commissioner, Geo. Whitmore; postmaster, T. P. Newcomer.

#### MILLEDGEVILLE.

This village of three hundred people is located in the southeast corner of Wysox Township, a township of land scarcely surpassed any where in the country for its general adaptation to farming purposes. The original village plot was laid out May 19, 1850, and entered of record by Knox and Wheeler. Philander Seymour was the surveyor. Oscar Freeman's addition was laid out February 7, 1854, and was surveyed by L. S. Thorp. The land on which the village is situated was patented by Adam L. Knox. Adam Knox built a flour and grist mill here (on Rock Creek) as early as 1839, and A. H. H. Perkins opened a store in 1843, and a post-office was established in 1844, with Jacob McCourtie as postmaster. A P. Barnes was the first tailor, and John Campbell was the first blacksmith. There are now two dry goods stores, two drug stores. a foundry and machine shop, three blacksmith shops, a good carriage shop, etc., a good hotel, and a very handsome Methodist Church edifice. During the last year (1877), a handsome and substantial school building (frame) was erected, at a cost of between \$6,000 and \$7,000. In the Summer of 1876, a substantial iron bridge, King's patent, was built across Rock Creek, at a cost to the township of \$2,000.

In every respect, Milledgeville is a very desirable and attractive village. The people are intelligent, courteous and hospitable. The farms around are in good condition, the farmers wide awake and full of energy, and evidences of

thrift and comfort are apparent on every hand.

Milledgeville M. E. Church.—The first class meeting was held in James McCreedy's barn, about three quarters of a mile southwest of Milledgeville, on the farm now owned by Aug. Moeller. The members of this class were as follows: Joseph Allison, Rebecca Allison, Isaac Marker, John T. DeGroff, Lucinda DeGroff, James and Polly McCreedy, Isaac Mason, Fisher and Jane G. Allison, Dorcas Estabrook, and about three others, whose names the writer was unable to ascertain. Of these, only four are now living—Fisher and Jane G. Allison, Rebecca Allison and Dorcas Estabrook.

On the 19th of February, 1855, Chester Olmsted and George W. Harris started to Chicago to buy lumber for the church building, which was put up by George W. Harris, and was completed at a cost of \$3,500; was dedicated February.

ruary 8, 1866; sermon was preached by Rev. Dr. Hitchcock.

Names of pastors: Revs. A. M. Early, Isaac Searles, R. L. Averill, B. C. Rawley, W. P. Jones, B. H. Cartright, Boyd Low, M. Decker, M. Bourne, M. Hannah, Z. D. Paddock, S. Guyer, O. Hutchins, A. W. McCausland, F. R. Mastin, M. L. Rice, James Willing, Joseph Wardell, G. W. Perry, R. Brotherton, A. P. Hatch, J. T. Cooper, and C. E. Smith, present pastor.

The first school taught in Milledgeville was taught in a private house, by Miss Miriam Whitney, daughter of old Dr. Whitney, of Belvidere, in the

Summer or Fall of 1847.

The first school house built under the school law was built in 1852, costing

about \$400.

The present school building was built the past year. The contract was let June 16, 1877. It contains four rooms, and is a fine, commodious building, costing about \$6,000.

#### ELKHORN GROVE.

The Elkhorn Grove mills are situated on Elkhorn Creek, section 31, in Elkhorn Grove Township. They are owned by Fisher and J. F. Allison. They were originally erected in 1866, at a cost of \$7,000. They have a capacity of one hundred and forty-four bushels per day, equal to nearly thirty barrels. In February, 1872, when the upper story of the mill was weighted down with grain, there came a fearful wind storm that so racked the mill that the joists gave way, letting the entire floor and its contents down upon the stove, from which a fire started that destroyed the entire building. Dr. W. K. Palmer, William L. Johnson, Matt. Deiterlee and Joseph Lukens, the miller, were in the store room at the time. Lukens escaped through the flume. Dr. Palmer was killed by the falling of the floor, and was horribly burned before his body could be rescued. Deiterlee was slightly burned, and Johnson badly burned about the head, neck, face and hands. They had been wedged in by the fallired mass, and were unable to extricate themselves from the burning debris until the increasing heat gave them unnatural strength, when they got away, more dead than alive. Lukens was so frightened as to be unable to render them any assistance. In addition, he was in bad health, and Dr. Palmer had called to treat him professionally. The loss to Fisher Allison was about \$6,000, and to the customers of the mill about \$1,500. There was no insurance on the mill and the customers made no claim against Mr. Allison for damages. The mills were rebuilt the following Fall, by Fisher Allison, his son, Joseph F., the present county treasurer, becoming a partner in their re-erection and subsequent management.

Elkhorn Grove Post-office is the only post-office in the township.

South Elkhorn Grove Methodist Church was organized in 1845. The society was organized and they had preaching in the Summer of 1838. Father McKean, who was on this circuit, preached the first sermon in 1836.

The old Centre school house was built in 1835, and the society worshipped in that until the church was built. The church was commenced in 1845, and completed at a cost of about \$600, the building committee being Messrs. Mc-

Namer, Hawes and Steffins.

The Elkhorn Grove Mutual Fire Insurance Company was organized in the Town of Elkhorn Grove, Carroll County, April 17, 1769, electing nine directors for the term of one year as follows: Henry Smith, M. Z. Landon, Lewis Reynolds, Naaman Woodin, A. H. Healy, Joseph Steffins, John H. Haws, William Lowry and Fisher Allison, they choosing from their number Henry Smith, president; William Lowry, secretary, and Joseph Steffins, treasurer. The present officers are: M. Z. Landon, A. H. Kealz, Lewis Reynolds, William Lowry, Aaron Huff, Joseph Snook, Hiram McNamer, Naaman Woodin and L. S. Thorp, directors; Miles Z. Landon, president; L. S. Thorp, secretary; Naaman Woodin, treasurer; William Lowry, agent. The company has issued sixtynine policies, covering an insurance of \$101,941.01, up to January 5, 1878, and have sustained one small loss of \$350, which was promptly paid. The total cost to the policy holders, in fees and assessments, has not exceeded \$8.00 as an average, an exceedingly favorable commentary on the wisdom of our state legislature in enacting a law enabling the citizens of the towns to organize themselves as an insurance company.

Fremont, in this township has one store, a blacksmith shop, and a few

scattering houses.

### BIOGRAPHICAL DIRECTORY.

#### ABBREVIATIONS FOR TOWNSHIP DIRECTORY.

Co	company or county
farm	company or county
I. V. I	Illinois Volunteer Infantry
I. V. C	Illinois Volunteer Cavalry
I. V. A	Illinois Volunteer Artillery
mkr	maker

P. O	
prop	proprietor
S or Sec	
st	
supt	
treas	treasurer

#### MOUNT CARROLL CITY.

A BBOTT J. W. blacksmith.

Abbott T. J., R. R. hand.

Ackerman Daniel, laborer.

Ackerman John, Sr., teamster.

Adair John M. clerk in State Legislature.

Aikins B. F. laborer.

Aikins Eli, mason.

Albion Nicholas.

Albright Abraham, drayman.

Albright Jacob, mason.

Albright S. John, harness maker.

ALLISON JOSEPH F. County Treasurer; born near Toronto, Canada, October 19, 1838; came to the States in infancy; came to Carroll Co. in 1840, and has lived here 37 years; one of the early settlers; was in the army during the Rebellion—in 15th Regt. I. V. I., Co. H; was wounded at Hatchee River, Tenn., and at Champion Hills, Miss.; was in battle Pittsburg Landing, siege Vicksburg, Corinth and Atlanta; was elected Circuit Clerk, 1868; was elected Treasurer of Carroll Co., 1873, and re-elected, 1875 and 1877; married Miss Hattle A. Dodge, from Rockford, Winnebago Co., Ill., Sept. 28, 1866; they have two children, Cora Frances, born June 15, 1870; Waite Fisher, Aug. 10, 1873.

ARB GEORGE D. Brickmaker, born in Fulton Co., Penn., Feb. 26, 1839; lived there 14 years, and came to Mt. Carroll, 1854; worked for J. Hallett & Bro. making brick; drove stage for J. F. Chapman, from here to Polo, Freeport and Savanna; learned milling business; has

been foreman in brickyard, J. Hallett, many years; married Mary E. Abbott, March 5, 1861; she was born in Franklin Co., Pa., May 26, 1841; they have five children: John W., born Dec. 20, 1861; Mary C., Nov. 21, 1863; Ellen E., Oct. 15, 1865; Anna May, March 5, 1869; George Warren, July 14, 1874.

Arb John, laborer.

Armour V. lawyer.

ASHWAY HENRY, Born in Franklin Co., Penn., Feb. 26, 1826; lived there 25 years; was engaged in mercantile business and dealing in stocks; came to Carroll Co. Fall of 1853; engaged in hotel business; run stage line from Freeport to Savanna; has been largely interested in lands in this and adjoining counties in Iowa, also in raising and dealing in stock; has been engaged in banking business for the past 15 years, and has been connected with the First National Bank since its organization, and its present vice president.

Austin C. D. painter.

BAILEY R. G. attorney.

BAILEY ANSEL, Retired; born Warren Co., N. Y., May 4, 1821; lived there 17 years, and six of them in family came by team all the way here, and arrived Nov. 15, 1839; one earliest settlers; Savanna was the only town in the county; squatted on unimproved land, none of the land being surveyed into sections; entered land from government; he owns 325 acres in Fair Haven and 80 acres in York; used to haul grain to Chicago, and has sold

wheat at 25c and 35c in trade; beef \$1.00 per cwt.; hogs \$1.50; has held office Commissioner of Highways, school offices, Alderman, and was elected Mayor of Mt. Carroll; his first wife was Catherine Balcoom from N. Y.; his present wife was Mrs. Antonette Stevens, formerly Antonette Miller, from Bradford Co., Pa.; she has two children; he has four children: Mrs. Anna Graham, Mrs. Ettie Masters, Charlie, Nora, Myrtie A., Maggie M.

Baird John, Jr., laborer.

Erie Co., Pa., Sept. 30, 1813, twenty days after Commodore Perry's victory on Lake Erie; lived in Penn. thirty-seven years; engaged in farming and hotel business; came to Carroll Co. Nov. 1852; came to Chicago on steamboat "Hendrik Hudson;" engaged in mercantile business some years and kept hotel thirteen years; is engaged quite extensively in culture of small fruits and grapes; raised from 7,000 to 8,000 pounds of grapes this year; he held commission of Captain, under Gov. Porter, of Penn. State Militia; holds office Collector this town; married Sarah A. Neeley, from Erie Co., Penn, in 1841; she died, 1870; has three children, Hattie, W. Henry, John N.; lost one daughter.

Baird W. H. veterinary surgeon.

BAWDEN COLLAN, Carriage Making; born in County Cornwall, England, March 30, 1839; came to this country, 1846; came to this state, town of Elizabeth, Jo Daviess Co., and lived there fourteen years; came to this Co. 1860; enlisted in the army in 1862, in 92d Regt., I. V. I.; entered the musical service and was appointed chief musical service and was appointed chief musician and leader of cornet band; was with the regiment all through the service and never had a furlough; married Miss Anna Kneal, from this Co., Feb. 27, 1872; she was born Sept. 3, 1847; they have two children, Grace Maria, born Feb. 17, 1873; Arthur Collan, Dec. 29, 1875.

Beardsley George, farmer. Beardsly O. S. distiller.

Goods and Clothing; born Franklin Co., Penn., August 18, 1849; came to this Co. at early age, and has lived here twenty-seven years; has been engaged in business here for past eight years; married Miss R. H. Lumm, from Sterling, Whiteside Co., Sept. 24, 1871; they have three children, Jessie R., Roy and Bessie. Chas. E. Beaver, of Beaver Bros. Dry Goods and Clothing, was born in Carroll Co., May 30, 1855; has lived in this Co. twenty-two years; engaged in business in 1876; married Miss Addie Montgomery, from Lancaster Co., Penn., Dec. 7, 1876; they have one daughter, Edna G., born Sept. 10, 1877.

BEAVER JACKSON, Father of the above; was born Franklin Co., Penn; came to this Co., 1851; he was in army, 34th Regt. I. V. I., Co. I; was slightly wounded at battle of Shiloh; died, 1868; his wife, Mrs. Hannah Beaver, died here the same year.

BECKER DAVID. Marble Works; born Trenton, Oneida Co., N. Y., March 1, 1803; he lived there and in Jefferson Co. for twenty-two years; then moved to Penn. for fifteen years; came to Illinois, to Carroll Co., in 1842; one of the early settlers and the first person that settled in the Town of Rock Creek, and he gave the name to that town, and entered land from the government; he was appointed Postmaster under President Van Buren; used to cart his grain to Chicago, as there was no market; he has bought corn at ten cents a bushel and carted to Galena market; he has been married three times; his first wife was Polly Herrick; they had one child; his second wife was Fanny Benham; they had six children; married his present wife, Lucy E. Lowell, from Iowa, in 1868; died Dec. 26, 1877.

BECKER E. T. E. Attorney at Law; born Bradford Co., Penn, April 28, 1833; lived there ten years; removed to Illinois, to Carroll Co., July, 1843; has lived here over thirty-four years; one of the early settlers; only few here now that were here when he came; has been engaged in practice of his profession here for ten years; held office Town Clerk, Justice of the Peace and Road Commissioner; enlisted in 92d Regt. Illinois Mounted Infantry, Co. I, and was unanimously elected its Captain; he was in battle Chicamauga and in number of fights and skirmishes; has held office Deputy Collector of Internal Revenue; holds office Justice of the Peace; married Miss Sarah C. Osworth, from Bradford Co., Penn., Dec. 29, 1867; they have two children, Ola, born Nov. 27, 1868; Sarah C., Oct. 10, 1874.

in Carroll Co., Aug. 12, 1853; he received his education here and studied dentistry for two years, Dr. Dean being his preceptor; he went to Utah and California in 1871, and practiced his profession in both places; returned in 1874, and resumed his profession here; his mother, Mrs. Sophia Beeler, daughter of Daniel Christian, one of the early settlers, was born in Washington Co., Md.; came to this Co., 1838; she married Abraham Beeler, from Washington Co., Md. Nov. 26, 1846; he was in army; Quartermaster; afterwards Paymaster; rank of Major; he was killed Oct. 27, 1864, by Guerrillas on Missisippi River, at Randolph, below Memphis; they attempted to capture the steamer "Belle of St. Louis," but owing to the

bravery of Majors Beeler and Smith the steamer and passengers were saved; they have five sons, all living.

Beltzer Jacob, laborer.

Berkley Thomas, wheel-wright.

Stocks Raiser; born Franklin Co., Penn., April 16, 1829; lived there twenty-two years; came to Carroll Co., April, 1851; was engaged in teaching and picture business; was in drug business for eight years; he is now engaged farming and stock raising, giving special attention to raising hogs, and has some of the finest in the Co.; owns farm of 100 acres; has held office of School Trustee; married Miss Eliza E. Goes, from Bradford Co., Penn., June, 1856; they have two children, Clayton G., born Feb., 1859; Harry, Nov., 1860.

BLAKE H. C. Wagon Maker and Blacksmith; born Holland, Vermont, April 15, 1832; lived there thirty-one years; came to Mt. Carroll, 1862; run 'bus line and stage line to Polo six and one half years; has been engaged in his present business for past seven years; has held office of Assessor for three years; was Vice President and acting President of Agricultural Society for three years, and was elected its President in 1876; married Annah M. Holmes, from Vermont, June 6, 1854; they have five children, Hattie, Ella, Dennison, Mary Jane, Charles; lost one son, George F.; lost one girl, Birdie.

Blake J. G. retired merchant.

Blessing John, cooper.

Blough Henry, retired.

BLOUGH NOAH. Dealer in Harness, Saddlery Hardware, Trunks; born in Elkhart Co., Ind., April 13, 1850; came to Carroll Co. in 1856; lived on farm until 18, and then apprenticed himself to Harness-making business; in 1871 he started a small shop, and by industry and good management his trade steadily increased, until now he is the oldest house in his line here and does the leading Harness and Saddlery Hardware business in this Co; married Miss Mary Sheller, daughter of Samuel Sheller, of Cherry Grove, Oct. 10, 1874; they have one little girl: Maud, born Sept. 18, 1875.

Bowen Job, shoemaker.

Bowman J. H. grain speculator.

Boyers Simon.

Brown J. S. blacksmith.

Brotherton W. A. painter.

Browning W. F. telegraph operator.

**BUCHER GEO. F.** Agent for Champion Mower and Reaper; born in Wayne Co., Ohio, Nov. 16, 1846; when two years of age removed to Jo Daviess Co., and lived there until 1864; enlisted in the army, in

the 62d Regt., I. V. I., Co. E, and was detailed to Transfer Department, Springfield; came to Carroll Co. in 1864; married Miss Flora B. Strickland, from Bradford Co., Penn., Oct. 4, 1870; they have two children: Fanny N., born Sept. 2, 1871; Florence D., Sept. 6, 1873.

BUCHER JACOB, Farmer; born in Switzerland, June 28, 1825; came to this country when four years of age; came to Jo Daviess Co. Spring of 1845; walked there from Chicago; was in the Mexican War, 2d Regt. O. V., Co. D; was escorting provision trains at the battle of Buena Vista; owns a farm of 612 acres in Jo Daviess Co.; married Catherine Geitgey, from Wayne Co., O., March 15, 1840; they have six children: Adam, Simon, Joseph, Louisa D., Mary and George.

Buck George, butcher. Buckwalter William, laborer.

### CAMPBELL G. D. clerk.

Campbell R. H. clerk.
Campbell S. J. hardware.
Carley Charles, blacksmith.
Carley Fred, blacksmith.
Carley Geo. blacksmith.
Chapman A. tinner.

CHAPMAN J. F. Proprietor of Chapman House; born in Winchester, Va., Feb. 15, 1817; removed to Fayette Co, Pa., at an early age; lived there 20 years; lived in Iowa, in Marion and Linn Counties, and knew every man in latter Co.; lived in Jo Daviess Co., and kept hotel for 9 years at Elizabeth; came to Mt. Carroll in 1854; was engaged in dry goods business; was mail contractor for eight years; ran stage line from Savanna to Freeport, and from Galena to Polo; has held office of Supervisor for several terms, also Mayor of this city; he represented this district in State Legislature in 1862-3; married Sarah A. Walling, from N. J., in 1837; they have three children: Mrs. Mary L. Irvine, Mrs. Alice E. Miller, and Amos T. Chapman; lost two children, one son and one daughter.

CHRISMAN LEWIS, Real Estate and Loan Agent; born in Phoenixville, Chester Co., Pa., March 27, 1826; lived there 24 years; came to Ill., to Carroll Co., May 8, 1850, 27 years ago; he taught school, and clerked in store for 6 years; he has been engaged in insurance business for 20 years; was special agent of the Ætna Insurance Co. 4 years, and of the Ætna Insurance Co. 8 years, for Ill. and Southern Wis.; he represented 16 companies at one time; married Hannah M. Pyle, from Phoenixville, Chester Co., Pa., April 18, 1853; they have two children: Willard W., born Oct. 28, 1857; Mrs.

Mary E. Moore, March 3, 1855; she was married Nov. 28, 1876.

Christian J. B. jeweler.

Christie Geo. jeweler.

Clemmer Benj. cigar maker.

Cluck B. E. blacksmith.

CLUCK JACOB A. Blacksmith; born Perry Co., Pa, and moved to Altoona, Blair Co., where he learned his trade; was in the army; enlisted in 125th Regt., Pa. V. I.; was in the battles of Antietam and Chancellorsville; came to Mt. Carroll in 1866, and has been engaged in business five years; married Susan Boyers, of this Co., Sept. 26, 1867; they have two children: Howard A., born Sept. 7, 1868; Elsie V., June 30, 1870.

Cluck J. H. blacksmith.

Cole A. H. land speculator.

Cole Birney.

Cole J. S. clerk.

Cole P. B. wagon maker.

Coleman John, grain buyer.

Cormany Wm. harness maker.

CORMANY JAS. W. Dentist; born in Lancaster, Fairfield Co., Ohio, Feb. 16, 1849; came to Ill., Carroll Co., Sept., 1859; received his education here, and studied Dentistry in 1864–5; was engaged in drug business for H. Bitner 5 years; in 1871 went to Cincinnati, entered college and graduated; received second diploma from Miami Medical College, in 1873; practiced medicine one year in Ft. Scott, Kas.; went to Cal. in 1875 and remained 18 months; returned here and resumed his profession in dentistry, in April, 1877.

Cotton S. C. grocer. Craig Adam, farmer. Craig Gilbert, drayman. Craig J. H. drayman.

CRUMMER JOHN, Retired; born Feb. 23, 1815; moved to Penn. in 1830; came to Jo Daviess Co., 1836, 41 years ago; was one of the early settlers there; he was licensed as Minister in the M. E. Church, and was appointed and served as Pastor in Plattsville, Mineral Point and Milwaukee, Wis.; also in Sycamore, Rockford, and to other churches in this state; in 1849 he crossed the plains with four yoke of oxen and went to California; preached there; returned in 1851 to Galena; owns farm of 86 acres; has held the office of Supervisor some years, and was Town Collector two years; married Miss Mary S. Kellogg, from Wis., in 1841; they have six children: Wilber F. is Co. Clerk of Jo Daviess Co.; he enlisted at 18 in the 45th Regt. I. V. I.; was wounded before Vicksburg; John, Mrs. Delia Thomas, Mary E. Halderman, Ada and Hattie; they have lost one son, Wellington, who was drowned.

### DAVIS JOHN, laborer.

Davis N. M. miller.

Davis T. D. city clerk and deputy collector.

Deeds J. H. horse engineer.

Deitrick A. clerk.

**DEITRICK J. F.** Street Commissioner; born in Sharpsburg, Washirgton Co., Md., June 27, 1833; lived there 17 years, and came to Carroll Co., Ills., 1850, 27 years ago; he engaged in farming; he learned the marble business, but it did not agree with him and he gave it up; he owns and is engaged in quarrying stone; has held the office of Street Commissioner three years; married Miss Sarah A. Smith, from Md., in Nov., 1855; they have six children: Mary, Jacob, Emma, Ida, Joseph, Eleanor.

Dodson John, laborer.

Doughty John, drayman.

Downs James, laborer.

Dumbleton J. W. laborer.

EACKER MRS. EVALINE, Born in Montgomery Co., N. Y., and lived there 15 years; moved to the State of Wis.; came to Carroll Co. in 1860; married L. B. Eacker, from Chautauqua Co., N. Y., July 4, 1851; they have three children: Mary Margaret, Henrietta Josephine, Lewis E.

Edwards Evander, laborer.

Edwards Harmon, laborer.

Builder; born in Bedford Co., Penn., April 11, 1817; lived there 21 years; went to Franklin Co. and learned the carpenter trade; came to this Co. and state April 28, 1851; was twenty days on the way; has been engaged in building since he came; there is only one carpenter here that was here when he came; married Elizabeth Seavalt, from Franklin Co., Penn., Oct. 15, 1840; they have six children: Mrs. Mary C. Crouse, living in Stephenson Co., who has four children; Mrs. Annie R. Rinedollar, Carroll Co.; Mrs. Sarah A. Moore, Red Oak, Iowa, who has four children; Mrs. Samantha A. Pierce, Kane Co.; William A., and David C., who married Mary Drummond, and has two children; one son, John Calvin, died in Penn. in 1850.

ELY PROF. J. H. Born in Bradford Co., Pa., March 23, 1840; lived there 18 years, and came to Carroll Co. in 1858; edneated himself through his own efforts, and engaged in teaching; he studied medicine and graduated and practiced his profession a short time, and then resumed teaching; has taught 2 years in Savanna, 4 years in Shannon, a number of years in Milledgeville, and 3 years here; has been engaged in teaching 20 years, and is the oldest teacher in Carroll Co.; married Miss Emma E. Lynk, from Green Co., N.

Y., June 19, 1863; they have five children: Ara, Rosa, Anna, George and Frank.

Ely Leander, laborer.

Ely Samuel, horse doctor.

Ensinger Fred, laborer.

Everhart Jacob.

Eymer E. O. glove maker.

Eyler Sol. laborer.

## FARMER C. C. police magistrate.

Feaser Emanuel, farmer.

Ferrin Joseph, retired farmer.

Ferrenberg Andrew, laborer.

Pastor Lutheran Church; born Eric Co., Pa., July 25, 1847, and lived there 17 years; entered Wittemberg College, Springfield, Ohio; studied four years and graduated in Theological Department, 1869; his first pastorate was in Minersville, Pa., and was ordained by East Ohio Synod, 1871; his second pastorate was at Boliver, Ohio; received call to his present charge in this city, Sept., 1875; married Miss M. A. Evans, from city of Erie, Pa., May 20, 1869; they have one son, Frank, born Oct. 23, 1870, and lost one son, John B., in infancy.

Fisher Elhannan, teacher.

Fisher Evan, shoemaker.

Fisher G. W. boot and shoemaker.

Fisher H. G. blacksmith.

FLETCHER NELSON, Attorney; born in Bradford Co., Pa., Aug. 8, 1818; lived there 19 years; went to N. Y. State, and came to this state and Co. in 1839, and has lived here 38 years; one earliest settlers; there are only few living here now that were here when he came, and not a house here; then went East in 1856; returned in 1858; he has practiced his profession here for 20 years; he has held office School Commissioner and County Superintendent of Schools for eight years, and also was Justice of the Peace for 16 years, and holds office of City Treasurer; married Sarah B. Browning, from Pa., July 7, 1858; she was born in England.

Forbes J. C. marble cutter.

FRASER DON 'R. Local Editor Carroll County Mirror; born Pictou, Nova Scotia, Nov. 29, 1844; lived there until six years of age; came to Ills. and to Carroll Co. 1851; was in the army during the rebellion, enlisted at the age of 17 in Co. I, 92d I. V. I.; he was in battles Chicamauga, Sherman's Atlanta Campaign; was in Kilpatrick's raid around Atlanta; was taken prisoner at Vining Station, Oct. 1864, and taken to Alabama, and enjoyed the hospitalities of Castle Morgan and Andersonville; escaped four times and was re-captured each time; re-

mained prisoner until close of war; went to lowa in 1867; practiced law in Brooklyn for some years; was editor of the Brooklyn Free Trader four years; held office Justice of the Peace for four years; married Miss Julia W. Horigan, of Tolland, Mass., May 20, 1868; they have two children, Belle H., born March 8, 1873; Fern C., Nov. 7, 1875.

Frederick Samuel, laborer.

Frost J. E. sewing machine agent.

Furlong M. hardware salesman.

GANSON O. B. restaurant and confec-

Geistwhite Henry, plasterer.

Goldsmith Henry, merchant.

Geltmacher A. sewing machine agent.

Gelwicks John C. farmer.

GLASS JOHN F. Livery and Boarding Stable; born in Bedford Co., Pa., Aug. 22, 1845; came to Carroll Co. Nov. 29, 1854; engaged in farming for some years; owns farm of 160 acres; engaged in livery business in Jan., 1875, and also is proprietor of 'bus line to and from depot; married Hattie H. Baird, daughter of Captain Wm. P. Baird, Jan. 30, 1877.

Goodman H. S. salesman,

Gordon Wm. marble cutter.

Graham A.

Graham D. M. salesman.

Green A. M. clerk.

GREEN URIAH, Capitalist; born in Mercer Co., Pa., Sept. 23, 1816; lived there 19 years; moved to Mich.; came from there to Jo Daviess Co. on foot, with his knapsack on his back; one of the earliest settlers; only few houses between Cherry Grove and Galena; came to Carroll Co. in 1841, and has lived here 36 years; but few living that were here when he came; engaged in farming and stock raising; has carted his grain to Chicago, and has sold wheat at 37 cents a bushel, and dressed hogs at \$1.50 per cwt.; came to City of Mt. Carroll in 1873; has held offices of School Trustee and School Director, and holds office of Director of First National Bank; married Miss Almeda Herrington, in this Co., Sept. 27, 1841; she was born in Canada, March 13, 1821, and came to Carroll Co. in 1838; they have five children: Stephen, born July 30, 1842; Nancy V., June 11, 1844; Annic, Oct. 21, 1846; Adaline M., Nov. 23, 1853; Marion D., June 12, 1858; lost five children.

Greely D. M. physician.

GREENLEAF, LIEUT. F. W. U.S. Navy; born Piscataquis Co., Maine, April 28, 1847; removed to Minnesota; lived there 10 years; entered the Naval Academy at Annapolis, Md., 1863; spent 4

years there, and graduated June, 1867; has been promoted from Midshipman to Ensign, Master, and Lieutenant; has cruised to South America, Africa, West Indies, China and Japan; married Miss Mary I. Hostetter, daughter of the late Dr. John L. Hostetter, Oct. 31, 1872; they had one child, John Hostetter Greenleaf; born March 22, 1876, and died July 23, 1877.

Griffith H. J. clerk. Grim Otis, laborer.

GROSS JOHN C. Dealer in land; born in Dauphin Co., Pa., Nov. 9, 1819; lived in that state 24 years; in 1844, removed to Bureau Co., Ill.; was engaged in farming 8 years; came to Carroll Co. in the Spring of 1861, and engaged in farming, and also dealing in lands in Iowa and Neb.; married Elizabeth Eberly, of Cumberland Co., Pa., in 1842; they have seven children, five sons and two daughters.

GROVE J. S. Druggist; born in Mt. Carroll, Oct. 9, 1845, and has lived here over 32 years; received his education here in this town; was engaged in tarming until 1870, when he engaged in drug business with his father; has held offices of Township Treasurer and City Alderman; married Miss Mary Smith, of this city, Jan. 6, 1869; they have one son, Orion M, born Dec. 16, 1870.

# HALL J. S. Photographer.

HALDERMAN N. Grain and Stock business; born in Montgomery Co., Pa., May 1, 1811; lived there 29 years; came to Carroll Co., Ills., in the Spring of 1841, 36 years ago; was one of the earliest settlers here; only a few here now that were here then; no town here, only woods; in April, 1842, the foundation of mill was laid, and it was in operation Nov. 15,1842; previous to this, in 1841, he had a shanty built for family of mill; he has held the office of Treasurer of Carroll Co. twelve years, and was the first Mayor of this town; married Elizabeth McCoy, from Norristown, Pa.; they had four children: Herbert, Rebecca, Hattie, Edward; lost one son and one daughter.

Hollinger George, Sr., painter.

HALLETT MRS. ANN. Formerly Miss Ann Emmert; born in Cumberland Co., Pa., and removed to Md. at an early age; she came to this state with her parents, to Carroll Co. in 1840; they were among the earliest settlers here; her father, David Emmert, Esq., was engaged in business here with N. Halderman, Esq.; she married B. H. Hallett Feb. 5, 1852; he was born in Mo., and came to this Co. in 1847; engaged in the business of Manufacturing Brick, Building and Contracting; died Jan. 11, 1873; she has three children; Charles F., D, Frank, Millard E.

HALLETT JAMES. Brick Manufacturer; born in Mo., March 25, 1822; moved to this state at an early age; lived in Shellsburg, Wis., three years; came to this state, near Galena, in 1830; lived there 17 years; came to Mt. Carroll in April, 1847, and has lived here over 30 years; but little improvement here when he came, and not many living here now that were here then; he and his brother commenced making brick and contracting for building; the most of the brick used in building in this town and through the Co. was of their manufacture; they built the Court House and many other buildings; he has Brick Works here, in Ogle Co. and in Jo Daviess Co.; has held the office of Supervisor some years; was one of the original Trustees of the Seminary; married Miss Amanda M. F. Lindsey, from Va., in Sept., 1848; they have four children: Russell B., William P., J. Walter, and Reuben C.

Hallett R. B. brick manufacturer.

Hallett Walter J. student.

Hallett William, clerk in drug store.

Harris Lewis, clerk.

Hastings Joseph, carpenter.

HAWK R. M. A. County Clerk; born in Hancock Co., Ind., April 23, 1839; lived there about 7 years; came to Carroll Co., Ills., June 4, 1846, and has lived here over 31 years; was in the army during the rebellion; enlisted in Co. C, 92d Regt. I. V. I.; was elected Lieut., promoted to Capt. and brevetted Major; was wounded April 12, 1865, at Parrot Creek, near Raleigh; was in the battle of Chicamauga, and about 40 other fights and skirmishes; was elected Clerk of Carroll Co. in Nov., 1865, and has been elected at every succeeding term without opposition; married Miss Mary G. Clark, from Eureka, Woodford Co., Ills., July 20, 1865; they have three children: Henry C., Hannah G., Egbert B.; lost one son, Robert M.

Haynes Jeremiah, farmer.

Heagy A.

Hemer Elias.

Hensal W. E. stock buyer.

Hensel John, saloon.

Hewitt D. M. laborer.

Highbarger Adam, carpenter.

Hoffman D. P., carpenter.

HOLLINGER 1. V. Publisher and Editor Carroll Co. Herald; born Cumberland Co., Pa., June 26, 1838, and came to Ills., to Mt. Carroll, in 1844; learned the printing business in Journal office at Freeport; he worked on the Mt. Carroll Tribune, edited by Dr. J. L. Hostetter, which was printed in Freeport and was the first paper printed for Carroll County; he was engaged on the Carroll Co. Republican, the first paper printed here; he, in connection with A. Windle, established

the Carroll Co. Mirror, March 21, 1860, and was connected with that for 12 years; was in the army during the rebellion, 146th I.V.I., Co. A; in connection with F. J. Sessions, bought out the Carroll Co. Herald, 1876; married Miss L. Annie Dresbach, from Cumberland Co., Pa., in 1867; they have one child, John D. Hollinger, born June 11, 1875.

Hollingsworth H. carpenter.

Hollister J. W. cigar maker.
HOLMAN CHARLI

Dealer; born Chester Co., Pa., Jan. 26,1829; lived there 26 years, and came to Carroll Co., to this town, 1855, and has lived here 22 years; was engaged as carpenter 8 years, farming 12 years, and is engaged in furniture business; owns farm 240 acres two miles west of town; holds office of Supervisor of this town; married Miss Sarah Ann Cook, from Chester Co., Pa., May 3, 1855; they have three children—sons: Charles Newton, William T. Sherman, Edwin Cook; lost one son, Horace.

HOLMES F. W. Egg and Fish Dealer; born Orleans Co., Vt., Sept. 14, 1821; lived there 23 years; went around Cape Horn to California, and was there 8 years; engaged in milk business; had a ranche and 75 cows; also engaged in teaming and mining; came to Carroll Co. in 1864, and has been engaged in farming, grocer, and runs fish and egg wagon; married Louisa Davis, from Lower Canada, Dec. 24, 1861; they have two children, Annie L., born Aug. 5, 1869; Minnie G., Feb. 14, 1877.

Hoover Henry, laborer. Hoover Jeremiah, laborer. Hoover John, drayman.

Hoover Joseph, laborer.

Hoover William, laborer.

Horn Oscar, clerk.

Horning S. G. wagon maker.

HOSTETTER E. Livery and Sale Stable; born Manheim, Lancaster Co., Pa., was engaged in farming and stock business; came to Carroll Co. in August, 1873; has been engaged in farming one mile east of town, also in the grocery trade here; then engaged in livery business and shipping horses east; has good stock and does the largest livery in Mt. Carroll.

HUGHES WM. D. Publisher Carroll Co. Mirror; born Manchester, Lancashire, Eng., Nov. 25, 1832; lived there 23 years; came to this country, 1856; lived in Rome, N. Y., 6 years; was in army during rebellion; enlisted Co. B, 146th N. Y. V. I.; was all through Peninsula Campaign, and was in number of severe battles; was wounded at Chancellorsville, and also on the Weldon R. R.; came West in 1865, and settled in Morrison, Whiteside County; came to Mt. Carroll in 1871, and bought out the Mirror in 1875; it is

the oldest paper in the county; married Miss M. M. Fritcher, from Montgomery Co., N. Y., April 5, 1864; they have two children: Jane Annie, born Oct., 1866; Frank Woodruff, Aug., 1869.

Hummell John.

born Northumberland Co., Pa., Dec. 9, 1831, and lived there until 20 years of age; moved to Centre Co. and studied medicine with Dr. John P. Gray, at Bellefonte, Pa.; he studied law with Judge Lynn, and was admitted to the Bar in 1854; practiced law there three years; came to Ills., to Jo Daviess Co., in 1857; practiced law there five years; came to Mt. Carroll in 1862, and has practiced his profession here for 15 years; he represented the Counties of Jo Daviess, Stephenson and Carroll in the State Senate, under the new constitution; married Miss Margaret C. Baker, of Jo Daviess Co. in 1858; she died, 1863; they had three children: Mary Imogene, Belle and Margaret C.; married Mary J. Ginn, from Galena, in April, 1864; they have two children, Jennie E. and John.

Hurly Tim, blacksmith.

TRVINE WILLIAM, salesman.

(Formerly Miss Amanda M. Fitch) born in Delaware Co., N. Y.; lived in that state until 1845; she married Rev. George W. Seaman, Presbyterian minister, from the State of New York, April 27, 1837; they came to Elkhorn Grove, Carroll Co., by their own conveyance; he came under the auspices of the Home Missionary Society and preached until the time of his death, Oct. 1, 1845; they had five children, two sons and three daughters; Mrs. Seaman then removed to Milledgeville, this Co., and established a school, she also established a Sabbath-school and had preaching at her house every two weeks; she married John Irvine, Sr., from Penn., Sept. 4, 1849; he was engaged in mercantile business here for a long time, and died July 21, 1873; they had one son, William Irvine, who resides here.

IRVINE JOHN, Salesman Dry Goods; born Fayetteville, Franklin Co., Penn., May 22, 1831; parents moved to Pittsburg when four years of age and lived there ten years; they came to Ill., to Carroll Co., Sept. 1, 1845; Saturday, the day they came, there was a horse race and a foot race; the census of the town, which was completed the day before, showed the population of the town to be ninety-eight souls, men, women and children; his father being interested in the mill property he went in store; was engaged in mercantile business here nine years; 1859, went to California and was Mining Recorder in Reese River Mining Country;

was appointed Treasurer of Lyon Co. by Gov. Nye, and afterwards elected to the same office by the people; was in California and Nevada six years; returned, 1865; married Miss Mary L. Chapman, from Ind., in Nov., 1856; they have three children, Ida M., Frank C., Nellie A.

JACOBS T. T. Groceries; born in Ireland, Jan. 31, 1805; came to Montreal when seven years of age; from there he moved to Grand Isle, Vermont; removed to N. Y., 1820, to Cumberland Bay near where the battle of Plattsburg was fought; lived at Champlain and Rouse Point; came to Ill., to Carroll Co., in Sept. 24, 1845, and has lived here thirty-two years; one of the early settlers; only few people here then and not many living here now that were here when he came; he went in mercantile business here in 1850, and had some goods hauled from Chicago by team; he was the first regular cabinet maker in this town; has held office Justice of the Peace and was the first Acting Treasurer of this Co. after it was organized into townships; married Miss Mary Cassell, from Burlington, Vt., April 2, 1829; she was born April 17, 1807; they have been members of M. E. Church over fifty years; they have three children, Mrs. Helen M. Petit, Mrs Mary E. Lichty, Mrs. Ann E. Reynolds; lost three boys in infancy.

Jessen Otto, hardware.

JONES A. Proprietor Jones Hotel; born Herkimer Co., N. Y., May 12, 1832; 'lived there thirty-three years; his father was one of the first cheese manufacturers in that Co.; came to Carroll Co., 1865, and built and operated the first cheese factory in this Co.; was elected Justice of the Peace Town Freedom; married Cyrena L. Claus, from Fulton Co., N. Y., Feb., 1863; they have two children, John B., born Oct. 8, 1861; Kate, May 9, 1868.

Jones Aaron, laborer. Julson Lewis, painter.

# KALLENBACH CHARLES, physician.

KARN MATTHIAS, Builder and Contractor; born Wurtemburg, Germany, March 16, 1832; came to America when five years of age; lived in Franklin Co., Penn., until 1853, and learned the carpenter's trade; moved to Virginia and lived there eight years; came to Carroll Co. 1861; he has helped build all the churches in this city; he and John C. Rinedollar built the County Poor House; holds office of City Alderman; married Martha J. Windle, from Penn., Feb., 1861; they have six children, Mary L., Carrie B., Armenia I., Elizabeth, Roy Norman, Alec.

Keiter John, clerk. Keiter Lewis, clerk. Keller Harvey C. H. Kennedy M. farmer.
Kennedy William, farmer.
Kessel George, laborer.
Kiner F. F. minister.
King Wm. laborer.
Kinney Geo. laborer.
Kinney Jos. retired merchant.
Klersy Jos. tailor.
Knadler Reuben.
Kneal A. S. clerk.
Kolp John E.
Kromer Heman, laborer.

### AURIMORE JAS. retired merchant.

born in Yorkshire, England, Sept. 11, 1816; lived there 24 years, and came to America in 1840, on the ship "Fairfield," and was 35 days on the way; he came to Pittsburg, and was coal, mining 2 years; then came to Carroll Co., Ill., and only had three sovereigns when he got here; engaged in farming; paid government price for his land, and \$200 for improvements on it; by industry and good management, he now owns 500 acres of land; married Ellen Lodge, of Yorkshire, England, Dec. 21, 1837; she died June 10, 18—; married Rosamond Watson, from Wensleydale, England, Dec. 10, 1839; they have four children: Thomas, born Dec. 29, 1848; William, Feb. 4, 1851; Arthur, Jan. 24, 1859; Ann, Oct. 18, 1841; lost four children.

Lautenschlager Geo. tailor.

Lee E. O. teacher.

Lee Josiah, farmer. Lepman B. merchant.

Lepman Lewis, clerk.

Lepman Henry, merchant.

Lewis Jacob, clothing merchant.

Liberton Wm. J. minister.

LICHTY, ABRAM H. Insurance, Real Estate, and Loan business; born Stark Co., Ohio, on Dec. 25, 1830: came to Mt. Carroll, Carroll Co., Ill., in Spring of 1851; in 1852, engaged in the drug business in company with Dr. J. L. Hostetter; in Spring of 1854, he bought out the doctor and continued the business until July, 1873, since which time he has been in real estate and loan business; was appointed assistant U. S. Assessor, Sept., 1863, for the 10th Division of 3d District of Illinois; re-appointed, 1865, holding office until district was consolidated.

Lichty Wm. H. groeer.

IOHR JACOB, Grocery, Flour and Feed Business; born in Miffin Co., Pa., June 10, 1819; lived there 36 years; came to Jo Daviess Co. Nov. 17, 1855; snowed very hard the day they came; was engaged in farming, and lived there 12 years; came to Carroll Co. in 1865 and bought farm; was farming and stock raising; owns farm of 125 acres, Town of Salem; he has recently engaged in flour and feed business; married Margaret Emerich, from Pa., in 1840; they have five children; lost two sons in the army, Co. B, 45th I. V. I.; they were wounded in battle of Shiloh; one died in St. Louis, and one in Columbus, Ky.

Loveland Geo. C. merchant.

Ludwick Geo. farmer.

born in Frederick Co., Md., Nov. 9, 1822; lived there 22 years; came by team from there; started June 13, and arrived here July 28, 1844; seventeen of them came together; only few here then; worked at carpenter's trade 7 years; bought land, and went to farming and stock raising for about 18 years; owned 700 acres of land, but has sold most of it; owns 150 acres yet; has held offices of School Director and City Alderman; married Miss Julia Ann Lighter, Oct. 31, 1843; she was born in Cecil Co., Md., Sept. 29, 1835; they have five children: Marcellus L., Wellington R., George R., Mrs. Retta E. Miller, Brinton McLellan; lost five children.

McAFFEE E. M. physician.

McCally J. D. D. poultry merchant.

McClure A. laborer.

McCrea Jas. barber.

McCrea John, barber.

McCrea Jos. laborer.

McGraw T. J. harness maker.

McKinney Chas. merchant.

McKinney O. F. merchant.

McLaughlin Daniel.

McLaughlin Jos. teacher.

McLaughlin Wm. blacksmith.

Maberly Edw. painter.

Maberly Fred, painter.

Marshall J. D. laborer.

Maberly T. B. painter.

MARK MRS. CAROLINE, born in Va.; removed to Md., and came to Carroll Co. about 1840; one of the early settlers; she married Jas. Mark, who was born in Scotland, in 1814, and came to America in 1837; came to Carroll Co. in 1838, with only 75 cents when he got here, and when they were married, Mrs. Mark had \$20; that was all they had; he entered some land from government and engaged in farming and stock raising; became one of the most extensive stock men in this Co., and one of the largest land owners; he was elected President of the

First National Bank when first organized, and held that position until his death, Feb. 19, 1869.

Masters David, laborer.

Masters D. H. laborer.

Medler C. saloon.

Meisner M.

Mellendy N. H. retired.

Mertz Wm. J. blacksmith.

METCALF SAMUEL G. Retired; born in Royalston, Mass., April 1, 1814; lived there 38 years; engaged in farming and chair business; went to Genesee Co., N. Y., and was there 2 years; came to this Co. and state in the Fall of 1854; was engaged in farming, and also in loaning money; has lived in this Co. 23 years; in 1869 his health failed him and he has been unable to do anything since; married Sarah K. Chaddock, from Middlebury, Genessea Co., N. Y., Oct. 12, 1847; she was born May 30, 1821; they have one son, Henry Samuel, born in Leroy, N. Y., July 14, 1853, now in his third year in Beloit College.

MILES O. P. Cashier of First National Bank; born in Chester Co., Pa., June 3, 1832; lived there 22 years, and came to III., to Carroll Co., in 1854; was engaged in keeping books in mill, and afterwards purchased an interest in it; is still connected with it; in 1859 he was elected Treasurer of Carroll Co., and held that office for 14 years; has also held various town offices; was elected Cashier of the First National Bank; married Miss Hannah P. Shirk, from Franklin Co., Penn., Oct. 15, 1859; they have seven children: Joseph, Chas. K., Jacob H., A. Judson, Jessie F., Susan R. and Mary D.; they have lost two children.

MILLER BENJ. P. Physician and Surgeon; born in Greensburg, Greene Co., Ky., June 4, 1820; lived there 15 years; came to Galena, III., and lived there 2 years; removed to Chicago, and was there 7 years; studied medicine, and graduated in year 1844; went to Cal. in 1850; came to Mt. Carroll in 1851, and has practiced his profession here 26 years; is the oldest physician here; while in Cal. he received the appointment of Surgeon of Regiment in Indian campaign; has held office of City Alderman; married Miss A. Eldridge, from near Ticonderoga, N. Y., in 1847; they have five children: Frank C., Clara, Jas. B., Mina D. and Benj. G.; have lost five children.

Miller D. R. clerk in bank.

Miller J. W. wagon maker.

Miller J. S. merchant.

Mitchel Samuel, retired.

Mooney Jas. laborer.

Moore Chas, laborer,

MOORE GEO. R. Druggist; Books and Stationery.

Moore G. W. sailor.

Moore Seeborn, wheel-wright.

Moore Warren, laborer.

Moore W. H. laborer.

Mowry Joseph, furniture maker.

Mower E. confectionery.

Mullen D. laborer.

Muma D. glovemaker.

NASE MAJOR ADAM, Collector of Internal Revenue caster Co., Pa., Aug. 12, 1825; lived there about 21 years; went to Cincinnati, and to Burlington, Iowa; came to Savanna, Carroll Co., in 1851; in the Fall of 1858 was elected Sheriff of this Co., and moved to Mt. Carroll on the 19th of April, 1861; enlisted in the 15th Regt. I. V. I., and was elected Captain of Co. K; was in some very severe battles; was wounded and taken prisoner April 6, 1862, at the battle of Shiloh; had his leg amputated at Memphis; was taken to Jackson, Miss., and then to Vicksburg, where he was paroled about Oct. 1; came home and got an artificial leg, and returned to his regiment and reported for duty in Dec. of same year; was promoted to Major, and was with his Regt. until the fall of Vicksburg; resigned in Aug., 1863, and went in the recruiting service until troops were no longer wanted; was elected Clerk of the Circuit Court in 1864; was elected to the State Legislature in the Fall of 1868; in 1870 was appointed Assistant Assessor of Internal Revenue; July 11, 1872, was appointed to his present position, Collector of Int. Rev.; married Miss Rebecca J. Hastings, from Cumberland Co., Pa., in Dec., 1851; they have two children: Frank P., born Oct. 19, 1857; Hattie M.; have lost three children.

Nelson A. B. express agent.

NELSON DAVID, Merchant in Dry Goods and Groceries; born in York Co., Pa., Nov. 9, 1814; moved to Ohio at the age of seven, and lived there 30 years; was engaged in the Tanning Business 17 years; came to Carroll Co. in April, 1851; clerked in the store of John Irvine, Sr., nine months, and in 1852 engaged in mercantile business with Adam Bowen, and continued for twelve years; after being out of business two years he engaged in it again, and has continued ever since; married Catharine A. Bowen, from Pa., in Sept., 1839; they have seven children: Adam B., Valentine S., John W., Margaret E., Emma J., Ahiman V., and Charlie D.

Nohe Carl, brewer.

Nohe F. W. clerk.

Nohe J. T. harnessmaker.

Nymen A. H. shoemaker.

O'BRIEN JAMES, laborer.

O'Brien H. W. laborer.

O'NEAL JOHN S. Manager Joint Stock Co. Store; born in Mt. Carroll, July 27, 1841; he received his education here, and has lived in this Co. 36 years, except four years which he spent in Albany, Whiteside Co., in the employ of the R.R.; he is among the earliest, if not the carliest, native-born citizens in this county; married Miss Sarah J. Mills, from Albany, Whiteside Co., in March, 1868.

Oakes A. tinner.

Olney J. G. explorer.

PALMER DANTEL, Boots and Shoes; born in Northampton Co., Pa., Aug. 26, 1832; lived there 24 years; learned the trade of shoemaking; came to Mt. Carroll June 17, 1856, and has lived here 21 years; has been engaged in business here over 20 years, and is the oldest house exclusively in this business here; married Miss Catherine Price, from Cumberland Co., Pa., in July; they have four children; Aaron, Edgar, Reuben and Cora; lost one son, Willie.

Palmer Frank, tinner.

Patch B. L. county judge.

PATTON JOHN, Contractor and Builder; born in Bedford Co., Pa., Dec. 14, 1819; lived in that state 28 years, and learned the carpenter's trade; in company with about 30 others, he came to Carroll Co., Ills., and arrived here June 11, 1848; they were 42 days on the way, and for three weeks it rained every day; he engaged in building, and is the only builder here in business that was here when he came; has held school offices, and once City Alderman; married Harriett E. Smith, from Franklin Co., Pa., Dec. 31, 1846; she died July 14, 1863; he has seven children: Eliza Jane, John W., Harriet R., Joseph W., Royal E., Minnie and George O.; lost two children.

Patten John W. carpenter. Patten Joseph, carpenter.

Patterson James, clerk.

Patterson Robert, laborer.

PATTERSON WILLIAM, Lumber Dealer; born in Franklin Co., Pa., Oct. 18, 1826; lived there until he was 18, and then, in company with three families, twelve persons, came here by team, and were six weeks on the way; arrived here in Nov., 1844, 33 years ago; it was all government land around where the depot now stands; he raised a crop of wheat on the land where the south part of town now stands, from Dr. Miller's south; engaged in the lumber business in 1866, and are the only lumber dealers here; married Elizabeth Warfield, Jan. 1, 1850; they have

three children: James F., William F., and John A; lost two sons and 1 daughter.

Peterson Andrew.

PHILLIPS ANDREW, Meat Market; born in Germany, Nov. 30, 1833; lived there 21 years, and came to this country in 1854; went to Ohio, and lived there seven years; came to Carroll Co. in 1861, and engaged in the Butchering Business; married Miss Mary S. Bauer, from Germany, in 1856; they have six children (lost one), Joseph A., John G., Charles F., Ida I., Daniel Milton, and Bessie L.

Phillips Augustus, laborer.

Phillips B., butcher.

PHILLIPS CHAS. Stock Dealer; born in Germany, Sept. 22, 1833; came to this country in 1850; lived in Ohio three years, and came to Carroll Co. in Dec., 1854; had nothing when he came; was engaged in Butchering from 1856 to 1871, fifteen years, and is now engaged in Stock Raising and Shipping; owns a farm of 100 acres; also a store and other city property; has held the office of Alderman four years, and holds the office of Mayor of Mt. Carroll; his first wife was Mary E. Fenninger, of Ohio; she died in Oct., 1864; they had four children; married Harriet Siefert, from Jo Daviess Co., in 1866; they have 5 children, 2 sons and 3 daughters.

Phillips Leo, butcher.

Pierce W. A. J. cattle dealer. —

Pine Isa J. laborer.

Potter J. W.

Pratt A. L. hotel, Pratt House.

Preston Charles, farmer.

PUFFENBERGER SAMUEL. Retired; born in Washington Co., Md., in 1802; lived there about 38 years, and came to the Town of Salem, Carroll Co., in 1844; there were only a few houses here when he came; entered 160 acres of land from the government; has held several town offices; married Catharine Shemmel, from Md., in 1821; they have seven children, three sons and four daughters, all living in this Co. except one: John, Samuel, Daniel, Elizabeth, Mary, Ruann and Ellen; have lost three children.

Pulley George A. shoemaker.

Pulley John, shoemaker.

Puterbaugh George, painter.

PYLE T. C. Ice Dealer; born Chester Co., Penn., Aug 2, 1830; moved to Maryland at early age and lived there until he came to Carroll Co., 1843; there was not much improvement here when he came; he was engaged in broom business two years; has been in ice business six years; married Margaret Rinedollar, from Franklin Co., Penn., April, 1854; they have three children, Sarah E., Mary E., Nancy J.; lost one son.

# R OBBE W. P. constable.

Rea George, carpenter. Renner H. miller.

Reynolds O. F. retired grocer.

Rickert H. L. carpenter.

Rinedollar E. carpenter.

RINEDOLLAR JOHN C. Furniture Manufacturer and Dealer; born Franklin Co., Penn., Oct. 9, 1823; lived in that state twenty-eight years, and learned trade of carpenter and joiner; came to Carroll Co. in 1851, and was engaged in the building business for some years; he and Mr. M. Karn built the County House, and he helped build M. E. Church; has held office of Alderman; was in the army, 146th I. V. I., Co. A; they stopped the war and came home; he engaged in furniture business; married Nancy Adair, from Franklin Co., Penn., May 13, 1847; they have had three children, Nancy Jane, born May 23, 1848; Thomas H. and John C., twins, Oct. 3, 1850.

RINEDOLLAR MARK. Black-smith and Carriage Maker; born Franklin Co., Penn., Oct. 31, 1831; lived there twenty years, and learned his trade there; they left Penn., his father, mother and brother; on their journey his father was killed at Pittsburg by falling through the hatchway of the steamer "Silas Wright," the rest of the family arrived here in June; he enlisted in 15th I. V. I., Co. K, and was detailed to Gen. Hurlbut's headquarters; married Miss Ann R. Eiser, from Franklin Co., Penn., Aug. 11, 1864; after the war he started his business again; he bought out bakery and restaurant and engaged in that business five months and then established his old business again.

RINEDOLLAR NELSON, M.D. Physician and Surgeon; born London, Franklin Co., Penn, Oct. 12, 1838; lived there ten years; came to Carroll Co., Mt. Carroll, 1848, and has lived here twentyeight years; served thirteen years in drug business; enlisted in 92d I. V. I., Co. I, and served eighteen months, and was discharged from Volunteer Service and en-listed in Regular Service as hospital steward and served eighteen months; was in battles Chicamauga, Triune and Franklin, and was in number skirmishes and fights; upon his return studied medicine and graduated at Chicago Medical College, class of 1869; has held office of Examining Surgeon of Pensions for past three years; also is Examining Physician for a number of Life Insurance Com-panies; married Miss Susan E. Austin, from this Co., May 6, 1869; they have one son, Flavie Rinedollar, born Sept. 16, 1870

RINEWALT MRS. MAR-GARET M. Was born in Philadel-

phia, Penn.; lived there thirty-six years; came to Ill., Carroll Co., 1853, and has lived here twenty-four years; married John Rinewalt, April 13, 1854; he was from Chester Co., Penn., and came to this Co. in 1842; was one of the early settlers; he was engaged in business with N. Halderman; they built the mill; they laid out three additions to the town and continued business until 1850; he died March 28, 1863; they had one son, John M. Rinewalt, born Aug., 1856.

Rising J. J. Pratt House.

ROSENSTOCK C. Contractor and Builder; born Germany, Sept. 6, 1822; came to America, 1839; served apprenticeship to carpenter trade and worked nine years; came to Carroll Co., 1855; engaged in building, and has helped erect most of buildings, dwellings and stores here; married Sarah McGee, Sept. 28, 1843; she was born in Maryland, March 6, 1823; they have eight children, three sons and five daughters, William H., Wickliff, Winfield S., Ann E., Mary J., Susan B., Kate E., Sarah J.; lost one son.

Routh Henry, laborer. Rupright Benjamin, Sr. laborer. Rupright Benjamin, Jr. laborer. Rupright George, carpenter. Russel J. P.

SAGER HARRY C. confectioner.

Sager John, city marshal. Salsbury Samuel, laborer.

- SAMPSON REV. J. H. Pastor First Baptist Church; born LaSalle Co., Ill., Nov. 21, 1846; lived there seventeen years; then went to Iowa and was engaged in teaching and pursuing course of studies; he took his college course at University of Chicago, and graduated at Union Theological Seminary, same city; he was ordained at Mokena, 1871; received call First Baptist Church, Mt. Carroll, July, 1875; married Miss Hattie Gray, from Bellevue, Ohio, Feb. 15, 1876.
- born Lancashire, England, Jan. 20, 1816; lived there thirty-three years; engaged in calico printing; came to America, 1849, came to Jo Daviess Co.; went with three others to California by team, four months on way, and from there to Australia; engaged in mining; returned to Ill., and again went to California, and returned in 1854; came to this Co., 1860; engaged in farming; married Margaret Thomas, from Wales, England, Dec. 1, 1859; they have nine children, Emma Jane, Anna Mary, Ruth Hannah, Sarah Elizabeth, Eliza Ann, William Thomas, John Albert, Wavey May, Mabel.

Schnau R. W.

Schamel Abram. Schamel Henry. Schamel Jerry, laborer. Schamel Josiah, mason. Schamel Lewis, drayman.

SCHICK JONES, Furniture Business; born Chester Co., Penn., Dec. 19, 1838; lived there twenty-two years; came to Carroll Co., 1861; enlisted in the army, 92d I. V. I, Co. I, commanded by Captain Becker; was in battle Chicamauga and in eighteen engagements and number fights and skirmishes and never lost a day; was honorably discherged; married Miss Lizzie Feezer, from this Co., Feb. 26, 1869.

Seifert Henry.

- SESSIONS FRANK J. Editor Carroll County Herald; born Fairview, Jones Co., Iowa, Feb. 18, 1853; lived there twenty-two years, except two years spent in State N. Y.; he was educated and graduated at Cornell College, Mt. Vernon, Iowa; he was engaged in journalism in Iowa, Cedar Rapids Republican and Cedar Rapids Times; he came to this Co. Dec., 1876, and associated with I. V. Holling, publishing Carroll County Herald.
- SEYMOUR P. Born Bradford Co., Pa.; Feb. 25, 1809; lived there 36 years, and came to Carroll Co. May, 1845; engaged in farming in Town of Salem; has lived here over 32 years; owns farm of 211 acres in Salem; has held office of County Surveyor; was member of Building Committee when Court House was built; married Miss Laura M. Belding, from Jefferson Co., N. Y., Sept. 16, 1832; they have five children: Mrs. Sophia Wheeler, N. Y. City; John W., Centralia; Mrs. Viola McAffee; Mrs. Lilly McAffee; Imogene.

Shaner H. G. mason.

SHAW JAMES, Attorney at Law; born in Ireland, May 3, 1832, and came to this country in infancy; came to Ill. and to Cass Co.; studied law and graduated at Illinois College, at Jacksonville, and after-ward finished reading law with F. Sacket, of Sterling, Whiteside Co.; came to Mt. Carroll in 1860, and has practiced his profession here 17 years; he held office of Assistant State Geologist for three years and made survey of many of the counties of Northern Ills., and was elected to Legislature, 1870; he represented this District in the 27th, 28th and 30th Assemblies of this state, and is at present Speaker of the House; he was Presidential Elector in the Electoral College, 1872, and is a member of the State Republican Committee; he is the author of a work now being published by the Smithsonian Institute, Washington, entitled "Monograph of Antiquities," Mound Builders of Rock River and Northern Ills.; married Miss Jennie Harvey, of Wheeling, W. Va., in June, 1859;

they have three children, Undine, Hoyt and Effie.

Shay John, laborer. Sheldon H. E. druggist.

Sheldon Henry, clerk.

HELDON ISAAC P. Merchant; born Otsego Co., N. Y., Nov. 10, 1808; SHELDON lived there 38 years; engaged in farming also mercantile stock business; came to Carroll Co., 1846-31 years ago; he commenced business here Feb. 23, 1846; has been engaged in milling business, tanning and distilling and farming; he married Miss Percy D. Barber, from Otsego Co., N. Y., in 1856; they live in the first house built in this town.

Shilling D. laborer.

Shilling George, laborer.

Shilling Harry, laborer.

Shilling L. H. laborer.

Shilling William, laborer.

Shilling William W. wheel-wright.

SHIMER FRANCES A. WOOD, was born in the town of Milton, Saratoga Co., N.Y., August 21, 1826; parents were Jesse and Rebecca Wood; mother's maiden name was Bryant; began school life at the age of 21/2 years; was sent away to school at the age of 8 years; mother died when Frances was 10 years old; began teaching when fourteen; taught and studied at intervals, graduating at the age of 23; was educated at Stillwater Academy, and at the State Normal School, at Albany, N.Y., taught in New York State 2 years; health failing, sought change by coming West in Spring of 1853; at the age of 26, opened upon what is likely to prove a life mark -the Mt. Carroll Seminary; May 11, 1851, married at the age of 31, to Henry Shimer.

SHIMER, HENRY, A.M., M.D. Born at West Vincent, Chester Co., Pa., on Sept. 1, 1828; lived on farm with father, teaching winters, after he was 18 years of age, and in the Summer farming and working as a mason; in the Spring of 1854, March 28, he started West, and arrived in Mt. Carroll, Ill., in April following, and has resided here since, except when on exploring trips, which have extended from Minn. to Texas, travelling on two different occasions over 1,000 miles each, on foot, and on four others over 300 miles each, beside several lesser trips, making in all over 4,000 miles travelled on foot, thus having opportunity of examining the country carefully, with a view for a permanent location, and finally concluding that Mt. Carroll possessed more elements desirable for a home than were to be found elsewhere; after four years spent in travelling and working at his trade, he married Miss Frances A. Wood, Preceptress of Mt. Carroll Seminary, Dec. 22, 1857, and engaged in teaching in that institution institution, and pursuing the studies of

mathematics, natural sciences, and medicine, and finally graduated at the Chicago Medical College, on March 1, 1866, since which time he has been engaged in the study and practice of medicine, lecturing on, and teaching natural sciences in the Seminary; the doctor is an enthusiast in all he undertakes, and a close student, devoting the time which most men, less ardent, would require for rest, in the interests of a large and growing practice, to his favorite sciences, as his ample specimens in geology, mineralogy, ornithology, entomology and botany, attest; being him-self a taxidermist, he has prepared over 1,000 birds of the different varieties found in this locality, with some rare ones of foreign places; a few hours spent in examining the doctor's cabinet of specimens will amply repay the lover of science.

Shirk Jacob, miller.

SHIRK J. M. Shirk, Miles & Co., Mt. Carroll Flouring Mills; born Franklin Co., Pa., Nov. 10, 1833; lived there 20 years, and came to Ills. to Carroll Co., June 5, 1854, and has lived here 23 years, and has been connected with Mt. Carroll Mills ever since he came; it is the oldest manufactory in Mt. Carroll; he has held office City Alderman for several years; married Miss Cordelia M. Rahn, from Franklin Co., Pa., Oct. 14, 1857; they have five children, Clara G., Susie R., Zelle F., Charles T., Carroll Lee; they have lost three children, Owen M., Hattie B., Cordelia Mary.

Shoemaker Amos, retired farmer.

Slifer Thomas, baker and confectioner.

Smith Aaron, teacher.

Smith A. F.

Smith A. H. assessor.

SMITH C. B. Attorney at Law; born Addison Co., Vt., Sept. 20, 1826; lived there 12 years; removed to N. Y. State; was educated at North Granville Academy, Washington Co., N. Y.; taught school for 12 years; studied law with F. Sacket, of Sterling, Whiteside Co., Ills.; commenced the practice of law here in 1858, and has been here 20 years; he has avoided politics and devoted his time to his profession; married Miss Sarah H. Fields, at ression; married Miss Sarah H. Freids, at Columbus, Wis., Sept. 30, 1851; she was from Chittenden Co., Vt.; they have four children living: Mrs. Lizzie L. Brown, born April 9, 1853; Fred S., Sept. 23, 1860; Carrie P. and Carlos E., twins, June 5, 1865; they have lost three children: Fanny, born July, 1857, died Feb., 1864; Byron P., Sept. 22, 1862, died Sept. 14, 1874: Jennie D. Dec. 1854. Sept. 14, 1874; Jennie D., Dec., 1854; died in infancy.

Recorder; born York Co., Pa., Dec. 29, 1838; lived there 21 years, and came to Dixon, Ill., in 1860; came to Carroll Co. Fall of same year; enlisted in the army in

Co. H, 55th I. V. I.; was wounded in left shoulder in battle of Shiloh; has held office of Town Collector; was appointed Deputy Clerk Circuit Court, under J. F. Allison, 1870; was elected Circuit Clerk in 1872, and was re-elected as independent candidate in 1876, there being three other candidates in the field; has been married twice; his first wife was Miss Catharine Teitge, from Pa.; she died April, 1873; they had four children: Jennie M., born May 1, 1864; Benjamın Lester and William Leslie, twins, Aug. 1, 1865; Harry Oliver, April, 1873; married Miss Etta J. Cooper, Oct. 27, 1875; they have one child, George Porter, born May 18, 1877.

Smith H. T. farmer.

Franklin Co., Pa., April 4, 1825; lived there 23 years, and came by team from there to Carroll Co.; 32 of them came together and were 42 days on the road; came here in 1847; they had to carry the women and children through sloughs on their backs, and after passing through streams would have to unload their wagons to dry clothes; came here in 1847—there was little improvement here then; married Lydia A. Lightner, from Franklin Co., Pa.; she died 1863; had three children, Joseph H., John W., lost one daughter, Mary Catharine; married Miss Mary E. Haynes, of Ohio, Jan. 1864; they have two children, Norman Curtis, Charles Perkins.

Dealer; born Washington Co., Md., Oct. 15, 1838; lived there seven years, and came to Carroll Co. in 1846, and has lived here 31 years—not many people here when they came; has been engaged in business 12 years; held office Town Clerk for 12 years; also holds office Justice of the Peace; married Miss Angeline Edwards, from Ohio, Dec. 13, 1860; they have three children, Emma Florence, Charles Irva, Lavertie; lost one daughter, Mary Addie.

Smith J. H. painter.
Smith Joseph P. wheel-wright.
Smith Samuel, teamster.
Smith W. C. insurance agent.

Snyder B. laborer.

Pa., Oct. 20, 1827, and lived there for 18 years; he prepared for the ministry at an early age, before reaching his 19th year; received his license in Pa. as minister in the Church of God; his first pastorate was in the State of Ohio, and he was pastor of churches in Md. and Pa.; then spent five years in study and perfecting his education, and could read five different languages; commenced preaching again; in his church, opposite Harrisburg, Pa., a revival commenced which spread all through that part of the state; he was


pastor of church in Decatur, also in Mt. Carroll for seven years, and held successful revival meetings in Shannon, in this Co., and elsewhere; married Miss Regina Driesbach, from near Harrisburg, Pa., in 1854; they have five children—four daughters and one son.

Spaight Henry, laborer.
Sprecher William, retired merchant.
Squires Thomas, hardware.
Stanton George A. laborer.
Stevens J. H. janitor.
Stitely George, clerk.

STITELY GEO. W. Mason and Plasterer; born in Carroll Co., Md., June 1, 1828; lived in that state 18 years; learned his tra le there, and also learned the Cooper's Trade; came to Carroll Co. in Nov., 1855, and engaged in plastering, and has been engaged in it longer than any one here now in the business; married Mary M. Buser, from Washington Co., Md., Feb. 19, 1850; they have seven children: William H., Winfield S., George J., Katie, Elias T., Della M., Charles II.; lost two little girls.


Stitely Scott, painter. Stitely William, clerk. Stober C. C. barber.

STOWELL J. M. Hardware and Agricultural Implements; born in Salem, Mass., Oct. 13, 1828; at the age of seven his parents removed to Cattaraugus Co., N. Y., and lived there for 12 years; went to Buffalo when quite young, at the age of eighteen, and was engaged one year in a wholesale grocery house, and then was engaged in the wholesale dry goods business three years; in the Spring of 1854 he went to California with a party of engineers, and engaged in railroading; after nine months' service was promoted to Civil Engineer, which position he held until the road was completed; in 1856 he returned to the States; came to Carroll Co. in the Spring of 1857, and engaged in the hardware and agricultural implement business, associated with Mr. Blake; they carried on the business for 13 years, until 1870, when he bought the interest of his partner, and has conducted the business himself; in connection with Mr. Hadley he built a cheese factory in the Town of York, and they will build two more during the coming season; he was appointed Deputy U. S. Marshal in 1860 for taking the census of this Co.; was elected to represent this district in the State Legislature in the Fall of 1876; owns a farm of 400 acres in Dacotah; married Miss Louise McCully, in Freeport, Aug. 11, 1857; she was from Ohio; they have seven children: Charles C., Frank W. C., E. Everitt, J. Burt, Roy, John M., Jr., and Alma L.



mo Augher

EDITOR CARROLL COUNTY MIRROR
MT CARROLL



strickler benjamin, Retired; born in Lancaster Co., Pa., Jan. 26, 1809; lived in that state until 1854, when he moved to Carroll Co.; bought the hotel opposite the Court House; after conducting it for 18 months, he sold it to Mr. Pratt, and built his present house, and engaged in farming; owns 124 acres of land; married Elizabeth Strack, Feb. 3, 1831; she was born in Lebanon Co., Pa., June 16, 1812; they have five children, two sons and three daughters: William, living in Grundy Co., Iowa; Samuel, in the jewelry business, Sparta, III.; Sue, Elizabeth, and Lovina; lost one son in the army, Co. K, 15th Regt., I. V. I., under Capt. Nase; died at Rolla, Mo.

Strickler Charles, clerk; lives with father. Strickler D. B.

Strickler J. B. laborer.

Wildey, Grocers; born in Herkimer Co., N. Y., May 23, 1835; lived in that state 21 years; came to Carroll Co. in 1856; was in the army; enlisted in Co. C, 92d Regt., I. V. I.; served 21 months, and was transferred to a U. S. colored regt.; served 21 months, and held commission as Licut. and Adjutant; was in the battles of Chicamauga, Nashville, Chatanooga, and others; has been engaged in business 11 years; they also manufacture lime; owns a stock farm of 160 acres in Woodland Tp.; has held the office of City Alderman; married Miss Antoinette Chase, from the State of N. Y., Sept. 1, 1858; they have two children: Frank. J., born Feb. 1, 1863; Fred E., Feb. 14, 1867; lost one daughter, Adella Louise, Oct. 20, 1872.

Stuart A. W. egg dealer.

stuart luther L. Egg Packer and Dealer; born in Susquehanna Co., Pa., Aug. 3, 1816; moved to Vermont and lived there 17 years, and then to Ohio; came to Carroll Co. in 1856, and was interested in farming until 1872; in 1872 he commenced packing and shipping eggs; he and his son put down 7,000 dozen the first year; they were the first in this Co. to put eggs down in solution, a superior method of their own invention; they contract their eggs in this state and Iowa; their business has increased every year, and last year they put down 60,000 dozen, and are doing the leading business in this part of the state; married Hannah Black, from Bradford Co., Pa., in 1843; they have two children: Arthur W., born in Pa., March 27, 1845, married Jennie W. Weir, from Pa., in Dec., 1868; Mrs. Annie M. Bowman.

Sutton C. cooper. Sutton G. P. sheriff. Swartz John, mason. Swartz Oliver, mason. SWEATT J. B. Agent W. U. R. R.; born in St. Lawrence Co., N. Y., Oct. 26, 1845; lived there 11 years; lived in N. II. 9 years; went to Poughkeepsie and entered Eastman's Commercial College; after graduating, spent one year in Boston; came West in 1866; was in Iowa four years; came to Mt. Carroll and has been engaged with the W. U. R. R. since 1870; married Miss Arletta Olin, from St. Lawrence Co., N. Y., in Dec., 1868; they have two children: Ada L., born March 2, 1871, and J. Byron, Jr., June 7, 1873.

TATE S. A. deputy sheriff.

Taylor James, laborer.

Tipton D. C. laborer.

TOMKINS R. J. Postmaster; born in Philadelphia, Jan. 21, 1809; lived there 19 years; removed to Cincinnati; went to Galena in 1838, and came to Mt. Carroll in 1846; was one of the earliest settlers; was engaged in the mercantile business, and was the first person to make a market for produce in this town, and people came here from several counties to trade; has held the office of Supervisor for two terms; was appointed P. M. by President Lincoln, in 1860, and has held the office ever since; married Julia Hunt, daughter of Col. Hunt, at Green Bay, Wis.; she was one of the early settlers there, being born in the fort; they have five children: James, Henry, Lewis, Mary and Susan.

TOMKINS CAPT. J. S., U. S. A. Son of the above, was born near Galena, Oct. 20, 1844, and came to this Co. in 1846; resided here until 1861, when he entered the Naval Academy, and resigned in 1864; entered the 12th U. S. Inf. in Jan. 1865; was appointed 2d Lieut.; appointed 1st Lieut. May 26, 1865; was transferred to the 30th U. S. I. and promoted to Capt. July 30, 1868; has served in Va. during the reconstruction, on the Western frontier and in Texas; married Miss E. Frances, daughter of the late Osgood Eaton, Esq., of Boston, Mass., in June, 1868.

Tomlinson Escott, farmer.
Tomlinson J. L. retired farmer.
Tomkins L. H. assistant postmaster.
Trail Frank, farmer.
Trail James, farmer.

VANDAGRIFT B. 'bus line.

VANDAGRIFT THOS. H. Clerk in Store and owns a Livery Stable; born in Sangamon Co., Ill., March 10, 1820, nearly 58 years ago, and is one of the oldest, if not the oldest, native-born citizens in the state; came to Carroll Co., in 1850; engaged in farming some years; came in town and went in the dry goods and gro-

cery trade, and also in the grain and stock business; has held the offices of Justice of the Peace and Collector of the Town; he was the first Supervisor of the Town of Woodland; married Jane Hall, from Sangamon Co., formerly of Ohio, June 6, 1841; they have six children, three sons and three daughters; lost one son.

Vanderheyden Jacob, horse breaker. Vandtripe Isaac, glove maker.

VAN PATTEN A. Physician; born in Syracuse, N. Y., Feb. 12, 1843; he received his education in that state; he studied medicine and graduated at Hahnemann Medical College, Chicago, in 1874; married Miss Martha Weller, from Onondaga Co., N. Y., in 1865; she died July 3, 1873; they had one child, Frank, born Feb. 21, 1867; he married Miss Jennie Mackay, daughter of Duncan Mackay, one of the early settlers of this Co., Oct. 7,1874.

MARFIELD CHARLES, farmer.

Warfield John H. laborer. Warfield Wm. farmer. Waters S. W. laborer. Watson Frank, laborer. Watson M. shoemaker. Watson Reuben, laborer.

WELTY JOSEPH H. Carpenter and Builder; born in Washington Co., Ringgold's Manor, Maryland, May 28, 1817; lived there 24 years, and learned the carpenter's trade; came to III., to Mt. Carroll, in 1842, and has lived here 35 years; one of the earliest settlers; there was only one house built here at that time, and he has seen every house built in this town but one, and helped build many of them; there are only a few people here now that were here when he came; there were only three young women here then; he knew every man, woman and child here for many years; married Miss Lucy Ann Weaver, March 2, 1851; she was born near Canton, Stark Co., Ohio, Sept. 11, 1826; she came to this state in March, 1851; they had two children: Harriet Elizabeth, born Jan. 10, 1854, died June 2, 1860; Laura Ann, born July 20, 1856, died Jan. 25, 1862.

Wherritt G. M. salesman.

WHERRITT JOSEPH M. Tailor; born in Washington Co., Md., Aug. 8, 1817; lived there 27 years; then came to Ill., to Carroll Co.; arrived here May 1, 1846; only few houses here when he came; he engaged in business here with Mr. Moore, and has continued the business

for many years; he has held office of Township Collector for three years, and was elected Sheriff of this Co. in 1862, and was acting Sheriff during the term of his successor; married Caroline Flook, from Washington Co., Md., Aug. 17, 1837; they have two children: George M., salesman for C. P. Kellogg & Co., Chicago; Joseph M., clerk in store, Iowa; lost four children, two sons and two daughters.

WILDEY W.M. H. (Strong & Wildey) Groceries and Provisions; born in Springville, Erie Co., N. Y., April 19, 1839; lived there and in Buffalo 14 years; came to Chicago in 1855, and was engaged in drug trade and was with mechanical bakery 6 years, until breaking out of the war; he enlisted in 19th Regt., I. V. I.; was employed as scout from Gen. Turchin's headquarters for 18 months; was severely wounded at battle of Stone River; received commission of First Lieutenant from President Lincoln; was in battle of Nashville, after which he was promoted to Captain; was in many skirmishes, and in service 4 years and 9 months; came to Carroll Co., and engaged in business Feb. 17, 1866; has held offices of Supervisor and City Alderman; married Miss Emily Vale, from Chicago, April 24, 1867; she was born in England; they have three children: Emily May, Alice Vale, Baby (little girl).

WILSON HARVEY, Livery and Boarding Stable; born in Ohio, Nov 12, 1818; lived there and in Ind.; removed to Wis. in 1837; engaged in lead mining some years; came to Carroll Co. in 1850 and engaged in farming and stock raising; they owned 1,000 acres land; married Eliza Wilkins, in Jo Daviess Co., in Oct., 1842; she was from St. Louis; they have seven children: Sarah A., John, Henry, Martha, Elizabeth, William and Libbie; have lost six children.

Wiler Adam, mason.
Windle John, laborer.
Winelander John, bakery and confectionery.
Winter Geo. watch maker.
Wolf John, cattle dealer.
Wolford W. E.
Womer David, laborer.
Wood H. laborer.
Wood Jacob, laborer.

 $Y^{
m OUTZ}$  SAMUEL, retired.

Wood Lyman, laborer.

Young E.S.

#### CARROLL TOWNSHIP.

A CKER CONRAD, farmer; Sec. 6; P.O. Mt. Carroll.

Airhart J., Sr. farm; S. 5; P. O. Mt. Carroll. Airhart J., Jr., farm; S. 5; P. O. Mt. Carroll Anderson ——.

Apple C. farmer; Sec. 25; P. O. Mt. Carroll. Armatage Geo. laborer; P. O. Mt. Carroll. Armatage Sam'l, laborer; P. O. Mt. Carroll. Ashby J. S. farm; Sec. 33; P. O. Mt. Carroll.

BAGGS JOSEPH, laborer; Sec. 6; P. O. Savanna.

BAKER ANDREW, Farmer; Sec. 29; P. O. Mt. Carroll; born in Lancaster Co., Pa., July 10, 1831; lived there 23 years; is a carpenter by trade; came to Carroll Co. in May, 1854, and has lived here 23 years; engaged in farming; has sold wheat at 30 cents a bushel, corn at 10 cents a bushel; owns 163 acres land; has held offices of Commissioner of Highways and School Director; married Miss Anna Harnish, from Lancaster Co., Pa., Aug. 24, 1853; have four children: Celia A., Lizzie D., Maria and Anna; lost three children. Balcom S. H. laborer; P. O. Mt. Carroll.

Bancroft J. farm; Sec. 34; P. O. Mt. Carroll, Bashaw F. farm; Sec. 33; P. O. Mt. Carroll.

BASHAW HENRY, Farmer; Sec. 20; P. O. Mt. Carroll; born in Canada, Aug. 1, 1840; moved to Vt. and lived there 5 years; came to Carroll Co. in 1853, with his parents; is engaged in farming, and has lived here 24 years, except three years in army, 92d I. V. I., Co. I, under Capt. Becker; was in 18 general engagements; was hit with a bullet, and had ten or fifteen bullets go through his clothes; married Annie M. Sisler, of this Co., in Dec., 1868; they have two children: Edith May and Barton Webster.

Bashaw J.A.H. farm; S.18; P.O.Mt. Carroll.

BASHAW PETER, Farmer; Sec. 18; P. O. Savanna; born in St. Mary Co., Lower Canada, April 1, 1897; came to the United States when ten years of age; came to Carroll Co., July 1, 1838; they were among the earliest settlers in this Co.; entered land from government; has sold wheat at 30 cents a bushel, corn at 15 cents, and no market for it; they have hauled grain to Chicago with ox team, and sold barley for 30 cents a bushel, being two weeks on the trip; owns 400 acres land; has held office of School Director; married Lydia E. Ripley, from N. Y., in Sept., 1851; they have six children: Alice, Dora, Sherwood, Effic, Martin and Annic May; lost one daughter.

Bashaw T, farm; Sec. 10; P. O. Mt. Carroll.

BASHAW WM. Farmer; Sec. 18; P. O. Savanna; born in Canada East, in 1825; lived there 13 years, and came to the United States in 1838; cáme by team through Mich., Ind., and Ill., to Carroll Co., and was 6 weeks on the way; there was only one house in Dixon, and not a house between there and Cherry Grove, on the road; there are very few now living that were here when they came; entered land from government, and has lived on his present farm over thirty years; owns 440 acres of land; has held offices of School Director and Overseer of Highways; married Miss E. Thomas, from Canada East, near Montreal, June 4, 1855; they have six children: Medora, Mary, William, Sarah, U. S. Grant, and Charles; lost one girl.

Benson O. farm; Sec. 36; P. O. Mt. Carroll.
Berthof J. P. farm; S. 32; P. O. Mt. Carroll.
Bettendorf B. farm; Sec. 6; P. O. Savanna.
Bettendorf J. B. farm; S. 6; P. O. Mt. Carroll.
Bliss L. farmer; Sec. 11; P. O. Mt. Carroll.
Bicklehaupt F.G.farm; S.16; P.O.Mt.Carroll.
Bicklehaupt J. farm; Sec.8; P.O.Mt.Carroll.
Bicklehaupt V. farm; S.16; P.O. Mt. Carroll.
Bicklehaupt Valentine, farmer; Sec. 16;
P. O. Mt. Carroll.

BIGGER THOS. C. Farmer; Sec. 21; P. O. Mt. Carroll; born in Chambersburg, Franklin Co., Pa., Oct. 28, 1849; came to this Co. with his parents when three years of age, in 1852; they engaged in farming; was engaged in publishing business in Chicago and Pittsburg; then resumed farming; owns 120 acres land; married Amanda E. Bush, from Lancaster Co., Pa., July 25, 1876; they have one son, Leander F., born April 29, 1877; his brother, Jas. A., was in 92d I.V.I., Co. I.; killed at Chicamauga, Sept. 25, 1863; his cousin, Leander B. Fisk, was Captain Co. E, 45th I. V. I.; killed before Vicksburg, June 25, 1863; was commissioned Major.

Bigger W. A. farm; S. 21; P. O. Mt. Carroll. Bowman Benj. lives with father; Sec. 18; P. O. Mt. Carroll.

BOWNAN HENRY W. Farmer; Sec. 21; P.O. Mt. Carroll; born in Lancaster Co., Pa., Dec. 22, 1846; lived there 15 years, and came to Carroll Co., March 16, 1861; engaged in farming and stock raising, giving special attention to raising hogs, having now about 300; owns 285 acres land; married Miss Alice Warfield, daughter of Joseph Warfield, Sept. 16, 1872; they have four children: Elmer Curtis, Charlie and Frank (twins), and Harvey.

Bowman J. farm; Sec. 18; P. O. Mt. Carroll. Bowman Simon, Sec. 18; P. O. Mt. Carroll. Bower B. farmer; Sec. 16; P. O. Mt. Carroll.

BRANTHAVER JACOB, Farmer; Sec. 15; P. O. Mt. Carroll; born in Franklin Co., Pa., July 8, 1822; lived there a number of years, and moved to Pittsburg, in 1847; came to Canton, Fulton Co., Ill., in 1849; lived there 16 years, and came to Carroll Co. in 1864; owns 20 acres land; married Mrs. Lydia A. Weed, March 12, 1876; she has two children.

Bristol A. farmer; Sec. 19; P. O. Savanna.

BRISTOL AUGUSTINE, Farmer; Sec. 19; P. O. Savanna; born in Litchfield Co., Conn., Nov. 26, 1839; came to Carroll Co., with his parents, in 1843, when three years of age; they were early settlers, and he has lived here 34 years; he is engaged in farming and stock raising, and owns, together with his brother, Augustus, 450 acres land; married Miss Mary Ann Fish, daughter of John Fish, May 3, 1873; they have two children, Maud Venice and Laura Bell.

BRISTOL AUGUSTUS, Farmer; Sec. 19; P. O. Savanna; born in Litch-field Co., Conn., Nov. 26, 1839; came to Carroll Co. with his parents when 4 years of age, and has lived here 34 years; is engaged in farming; he owns, in connection with his brother Augustine, 450 acres of land.

BRISTOL ELEXES, Farmer; Sec. 19; P. O. Savanna; born in Dutchess Co., N. Y., March 30, 1805; lived there 28 years; he also lived in Mich. and Conn., and came to Carroll Co. in Oct., 1843; bought a claim, entered land from the government, and engaged in farming; has sold wheat at 45c. a bushel and corn at 16c., trade; has lived here thirty-four years, and was one of the early settlers; owns 200 acres of land in the Town of York; has held the offices of School Director and Roadmaster; married Mary Barlow, from Dutchess Co., N. Y., in Dec., 1829; they have six children: Henry, Hinchliff, Peleg, Augustus, Augustine and Willard.

Bristol George; P. O. Mt. Carroll. Brown W. C. farmer; Sec.33; P.O. Mt. Carroll. Brown W., Jr., farmer; Sec.33; P.O. Mt. Carroll. Buzzby George, laborer; P. O. Mt. Carroll.

CAMPBELL JOHN, Farmer; Sec. 23; P.O. Mt. Carroll; born in Bedford Co., Pa, Sept. 5, 1819; lived there 30 years; himself and wife and one child, with Mr. Shearer's family, came by team to Carroll Co., and arived here June 10, 1850; has lived here 27 years; he engaged in farming and stock raising; he owns a farm of 160 acres; has held office of Commissioner of Highways; married Miss Rebecca Shearer, from Franklin Co., Pa., Nov. 28, 1849; they

have three children: Milford J., Clara J., and Ella May; they have lost six children, five sons and one daughter.

CARNEY JACOB, Farmer; Sec. 21; P. O. Mt. Carroll; born in Lancaster Co., Pa., in 1817, and moved to Franklin Co., in the oil regions; came to Carroll Co., in March, 1856, and engaged in farming in 1857; owns 174 acres of land; has been married twice; his first wife was Jane E. Stewart, from Pa.; married his present wife, Miss Annie M. Seiple, from Franklin Co., Pa., in 1855; they have five children: Adam, Mary Nancy, Jacob, Henry, Jas. S.

Carney J., Jr., farm; Sec.21; P.O. Mt.Carroll. Carrigan Bernard, farm; Sec.7; P.O.Savanna.

CASSELBERRY JOHN, Farmer; Sec. 27; P. O. Mt. Carroll; born in Montgomery Co., Pa., Nov. 11, 1832; lived there 24 years; came to Carroll Co. in the Spring of 1856; engaged in farming; owns 220 acres of land has held the office of Commissioner of Highways; was School Director 9 years; married Emily P. Keech, from Chester Co., Pa.; she died in 1869; they had four children: William N., Annie J., Lorena J., and Charles S.; in Feb., 1873, he married Miss Ellen Barclay, from Ohio; they have two children: Emily C., Mary L.

CHRISTIAN JACOB, Farmer; Sec. 11; P. O. Mt. Carroll; born in Washing-Co., Md., Feb. 13, 1825; came to this Co. with his parents when 11 years of age; arrived in April, 1837; was one of the earliest settlers; there are only very few here now that were here then, over 40 years ago; he owns a farm of 100 acres, and is engaged in farming and stock raising; has held the office of School Director six years; married Miss Susan Hoover, from Frank-Jan. 3, 1833; they have five children: William H., Ida M., Frank H., Charlie E. and George G.; lost one son, Samuel W.; his father, Daniel Christian, came here in 1836; he and four others took up claims of six sections of land; George Christian, brother of Jacob, was formerly Treasurer of this Co., and is now living in Texas.

JOSEPH, Farmer; CHRISTIAN Sec. 12; P. O. Mt. Carroll; born in Washington Co., Md., April 8, 1827; came to Carroll Co. in April, 1838; there were only two families in this town when he came, 39 years ago; Messrs. Preston and Downing, who were engaged in farming; he went to California in 1850, and returned in 1852; was in a store in the Winter of 1852; went to Oregon in 1862; owns a farm of 199 acres, and is engaged in farming and stock raising; married Elizabeth Freed, from Pa., in 1856; she died in May, 1868; they had nine children; he married Mary F Highberger, afterwards Mrs. Mary F. Murker, from Sharpsburg, Washington Co., Md., Nov. 22, 1870; they have one little girl; Mrs. Preston had one son.

Clark J. C. farm; Sec. 17; P. O. Mt. Carroll. Clock D. G. farm; Sec. 35; P.O. Mt. Carroll.

CLOCK GEORGE, Farmer; Sec. 35; P. O. Mt. Carroll; born in Clarkville, Madison Co., N. Y., Jan. 7, 1811; lived there 45 years, and came to Carroll Co. in 1856; has lived here 21 years; owns 180 acres of land; is engaged in farming and stock raising; married Nancy W. Chapman, from North Stonington, Conn., Jan. 22, 1835; she was born Oct. 29, 1814; they have two children: Mrs. Lucinda W. Armour, born Jan. 17, 1836, and Darwin G., Nov. 3, 1846.

COLE JOHN S. Retired; P. O. Mt. Carroll; born in Stanstead, Lower Canada, Nov. 3, 1815; lived there 41 years, and came to the U. S. in 1856; came to Carroll Co. in the same year, and engaged in farming in the Town of Salem; owns a farm of 245 acres; he moved to Mt. Carroll in 1870; his son, Waldo, manages the farm; he has held the office of School Director; married Miss Evaline W. Brown, Jan. 14, 1857; was born in Stanstead, Lower Canada, Feb. 1, 1826; they have three children: Waldo J., Luvia A., and Emma E. Colehour S. P. farm; Sec.11; P.O. Mt. Carroll.

CORMONY SAMUEL, Farmer; Sec. 11; P. O. Mt. Carroll; born in Chambersburg, Pa., March 14, 1814; is a tailor by trade; came to Carroll Co. in 1846, and has lived here 31 years; was one of the early settlers; he engaged in farming and stock raising; he owns 80 acres of land; married Sarah Gates, from Chambersburg, Pa.; they have two children: William and Mary.

Cormony Wm. farm; Sec. 2; P.O. Mt.Carroll.
Countryman H. poorhouse; P.O. Mt. Carroll.
Craig Francis, farm; Sec. 24; P.O. Mt. Carroll.
Croft Chris. lab; Sec. 9; P.O. Mt. Carroll.

Cromer James, lab.; P. O. Mt. Carroll. Cromer Phillip, lab.; P. O. Mt. Carroll.

CROUSE DANIEL, Farmer; Sec. 17; P. O. Savanna; born in Chester Co., Pa., July 17, 1803; lived in that State 53 years; was a tanner and currier by trade for 20 years; came to Carroll Co., in 1856, and is engaged in farming and stock raising; owns 636 acres of land; has held the office of School Director; married Mary Maurer, from Chester Co., Pa., in March, 1830; they have eight children: Elizabeth, Henry M., Davis F., Jacob H., Hannah M., John, Daniel W., and Mary A.

CROUSE JACOB H. Was born in Chester Co., Pa., July 17, 1837; came to Carroll Co. in 1856; is engaged in farming; married Barbara Wetzel, from Pa., Oct. 24, 1872; they have three children: Annie Laura, Paul Oscar and Baby.

Crouse Harrison, farm; S.17; P.O. Mt.Carroll.

CROUSE JOHN, Farmer; Sec. 27;
P. O. Mt. Carroll; born in Chester Co.,

Pa., Nov. 24, 1805; was a tanner by trade; Lept hotel and public house 24 years; lived 11 years in Philadelphia, and 50 years in the State of Pa.; came to Carroll Co. in 1856; engaged in farming; owns a farm of 55 acres; married Catherine Ziegler, from Lancaster Co., Pa., in Feb. 1828; they have six children; Amos L., William, Cyrus S., Charles J., Matilda G. and Emma; they have lost three children

Cummings Alb't, farm; S.11; P.O.Mt.Carroll.

CUMMINGS HOLLIS, Farmer; Sec. 14; P. O. Mt. Carroll; born in Concord, Essex Co., N. H., April 2, 1820; removed to N. Y. State, and came to Carroll Co. in Feb., 1839, and has lived here over 38 years; he was one of the early settlers; there are only a few here now who were here when he eame; bought land at government price; his father used to cart grain to Chicago; owns a farm of 100 acres; has held the office of Roadmaster; married Emily M. McNamer, from Owensboro, Ky., July 4, 1850; they have six children: Annic M., Olive S., John R., Norman H., Cora May, and Willie D.

Sec. 11; P. O. Mt. Carroll; born in Cleveland, O., and then moved to Cincinnati; came to this Co. in 1843; married Renel Cummings, from Vermont, Aug. 14, 1851; he was a carpenter and cabinet-maker; they went to Chatfield, Minn., and lived there 10 years; returned to this Co. and engaged in farming, the culture of small fruit, and making eider and vinegar; she has three sons and one daughter. Mrs. Clarissa Cummings was born in N. H., Sept. 10, 1798; came to this Co. in 1838; she married Jonathan Cummings, from N. H.; he was born July 7, 1794, and died Jan. 27, 1874; they had five sons and five daughters.

Cummings Rosco, farm; S.14; P.O.Mt. Carroll.

DAUPHIN VICTOR, farmer; Sec. 5; P. O. Mt. Carroll.

DAY BENJAMIN S. Farmer; Sec. 24; P. O. Mt. Carroll; born in Windsor Co., Vt., March 6, 1814; lived there 25 years; came to Carroll Co. in May, 1839; he was one of the earliest settlers, and has lived in this town 38 years; there were only several cabins on Preston's Prairie when he came; entered land from the government; owns 120 acres of land; married Emerence Downing, Jan. 5, 1842; she was born in South Hadley, Mass., Nov. 5, 1814, and came to Princeton, Ill., Sept. 28, 1836; was five weeks on the way; came from Chicago to Princeton with an ox-team; they got out of flour in the Winter, and they punched holes in a tin pan and grated the corn into meal; one neighbor would use it and then another, until it was used up; they have three children: Wilson C., Julia Lestina, whose profession is teaching, and S. Preston, telegraph operator in Wis.

Day Wilson C. farm; Sec.24; P.O. Mt. Carroll, Delavergne A. J. farm; Sec.30; P.O. Savanna.

DELAVERGNE BENJAMIN, Farmer; Sec. 30; P. O. Savanna; born in Dutchess Co., N. Y., Feb. 14, 1830; lived there 24 years; came to Carroll Co. in 1854, and has lived here 23 years; engaged in farming and stock raising; owns 300 acres of land; has held the office of School Director; married Mary Myers, from N. J., Sept. 18, 1864; they have six children: Ida, Eva, Harriett, Mary, Ella and Addie. Andrew Delavergne was born in Dutchess Co., N. Y., Sept. 27, 1832; came to this Co. in 1854; owns 59 acres; married Emeline Lawrence, from Jo Daviess Co.; have one child, Emma.

Dennis C. S. farm; Sec. 7; P. O. Mt. Carroll. Divine Charles, laborer; P. O. Mt. Carroll. Doty Timothy, farm; Sec. 30; P. O. Savanna. Doty William, farm; Sec. 30; P.O. Savanna. Downing Harry, farm; S.15; P.O. Mt.Carroll. Downing Nathan, lab; Sec. 15; P.O.Mt.Carroll.

DOWNING SUMNER, Farmer; Sec. 15; P. O. Mt. Carroll; born in Hampshire Co., Mass., May 15, 1817; at the age of 21 he came to Carroll Co., and arrived here May 17, 1838; was one of the earliest settlers; there are only very few here now that were here almost 40 years ago, when he came; he and his father took up this claim of 320 acres, and engaged in farming, and he has continued it ever since; he has lived here on his present farm 38 years; owns 200 acres of land; he was elected Sheriff of this Co., and served two years; was the second Sheriff ever elected here; he called the first Court ever held in the old stone Court House; he held the office of Assessor two years, Collector three years, and Commissioner of Highways; married Isabel Thompson, of Green Co., N. Y., March 10, 1842; they have one child, Harvey L., born April 6, 1844, and have lost one son, Norman S., Oct. 9, 1864. Abner Downing, his father, was born in Conn., and came to this Co. in 1837; married Emergence Preston, of Mass, they ried Emerence Preston, of Mass.; they have both passed away, and have three sons and two daughters living. Nathan Downing was born in Mass., Oct. 23, 1812, and came here in Dec. 1836; he has lived in Kan. and Mo.; married Rachel Cochran, from Me., in Feb., 1836; they have six

Dumbaugh Jos. retired; lives Mt. Carroll. Dupuis A. farmer; Sec. 20; P. O. Savanna.

EDGERLY B. Sec. 35; P. O. Savanna.

EDGERLY FERNANDO C. Farmer; Sec. 32; P. O. Savanna; born in Cambridge, Vt., May 2, 1824; lived there 16 years; went to Boston and engaged in ship building; came to Carroll Co. in Oct. 1844; there was three inches of snow on the ground, and they came across the creek on the ice; there was little improvement, and engaged in farming and stock raising; he owns 500 acres of land; been married twice; first wife was Harriet Holland, from the State of N. Y.; second wife was Mrs. Sarah Benafield, formerly Sarah Hicks, from Ky.; she died June 10, 1872; he has one son, Aaron Edgerly, and lost one son, Norman.

EMMERT GEORGE, Retired; Sec. 12; P. O. Mt. Carroll; born in Washington Co., Md., Feb. 10, 1809; lived there 35 years; came from there to Carroll Co. by team, being six weeks on the way; arrived here in Oct., 1844; there was very little improvement here then of any kind, 35 years ago; bought a claim and paid government price for land, and engaged in farming; married Catherine Stouffer, from Franklin Co., Pa., in 1831; they have nine children, four sons and five daughters.

Emmert Henry, poor house; P.O. Mt. Carroll. Engleking H. farm; Sec. 5; P.O. Mt. Carroll.

FERRIN A. P. O. Mt. Carroll.

Ferrin H. N. farm; Sec. 23; P.O. Mt.Carroll.

FISH JOHN, Farmer; Sec. 18; P.O. Mt. Carroll; born in Cortland Co., N. Y., April 12, 1814; lived in Pa., Canada and Mich., and came to Carroll Co. in 1839; came by stage and on foot; he was one of the early settlers here, and there are only a few now living that were here when he came; he engaged in wood and lumber on the river; bought a claim and entered land from the government; in 1849 crossed the plains to Cal., and engaged in mining; returned in 1852; has crossed the plains three times; he also went to Idaho; returning from Cal., he and E. Jacobs and eight others bought a bungo for \$100, and on it they crossed Lake Nicarauga, Central America, encountering a terrible storm in which all had a narrow escape from being lost; he is a great hunter and excellent shot; married Miss Jane Armitage, of Chicago, in Nov., 1852; they have two children, Mary Ann and Ella; lost one son, Elmer Ellsworth.

Flaharty D. farm; Sec. 20; P. O. Mt. Carroll. Flink And. farm; Sec. 36; P. O. Mt. Carroll. Flink Nels. farm; Sec. 36; P. O. Mt. Carroll. Flink Perry, farm; Sec. 36; P. O. Mt. Carroll.

FRANCIS H. G. Farmer; Sec. 11; P. O. Mt. Carroll; born in Burlington, Vt., in 1802; lived there 14 years; moved to St. Lawrence Co., N. Y., and lived there 20 years; came to Carroll Co. by team; is one of the few earliest settlers now living

that came here forty years ago; bought a claim and paid government price for land; engaged in farming; owns 202 acres of land; married Nancy Osborn, from Ind., in 1856.

Fritz Geo. W. farm; Sec.16; P.O. Mt. Carroll.

FOLRATH JOHN P. Farmer; Sec. 9; P. O. Mt. Carroll; born in Germany, Sept. 30, 1830; lived there 20 years; started to America Nov. 24, 1850, and was on the ship 84 days; arrived in Franklin Co., Pa., in March, 1851; lived there six years, and came to Carroll Co. in 1857; is engaged in farming; owns 120 acres of land; has held the office of School Director since the District was organized, 11 years; married Catherine Meister, from Franklin Co., Pa., Aug. 15, 1855; they have eight children: Amanda E, Margaret, Mary E, William H., Emma, Samuel, Dora, and Hiram.

FULBATH ADAM, Proprietor of Fulrath Mills; Sec. 3; P. O. Mt. Carroll; born in Germany, April 22, 1838; he lived there 14 years, and came to America in 1852; lived in Franklin Co., Pa., and in Ohio 4 years; came to Carroll Co. in 1859; was engaged in farming until 1874, when he became proprietor of "Pleasant Valley Mills," now Fulrath Mills; he does a large business, both in custom trade and merchant work; it is one of the oldest mills in the Co.; he has held the office of Assessor four years, and Commissioner of Highways, Pathmaster and School Director many years; married Miss Hannah Smith, from Pa., March 13, 1863; they have six children: William, Wesley, George, Cora, Addie, and Jacob; lost one son, Benjamin.

Fulrath G. farmer; Sec. 6; P.O. Mt. Carroll.

FULRATH GEO. H. Farmer; Sec. 7; P.O. Savanna; born in Hesse Darnstadt, Germany, in 1842; came to America in 1849; lived in Franklin Co., Pa., 8 years; came to Carroll Co. in 1857; went to Cal. in 1864; was in the employ of Wells & Fargo for 8 years; drove stage on Carson City, Strawberry Valley and Donner Lake route, to Virginia City, Nev.; he went by the name of "Honest Dutchman;" robbers attacked his stage, with eighteen passengers, at "Devil's Gate," and got \$75,000 in gold coin, and then released them; he returned to this Co. and engaged in farming; owns 120 acres land; has held offices of School Director and Roadmaster; married Miss Rachel A. Irvine, from Lancaster Co., Pa., in March, 1871; they have four children: Lewis H., Lilly May and Laura May (twins), and Charlie.

Fulrath John.

GEPHART PAUL, laborer; Sec. 9; P. O. Mt. Carroll.

Getz Geo. farmer; Sec. 5; P. O. Mt. Carroll. Gibe Jesse, laborer; P. O. Mt. Carroll.

GILL JOHN A. Farmer; Sec. 36; P. O. Mt. Carroll; born in Franklin Co., Pa., Dec. 11, 1824; lived in that state 40 years; carpenter by trade; came to this Co. in 1864 and engaged in farming; owns farm of 80 acres; married Elizabeth Sharp, from Franklin Co., Pa., in 1851; they have five children: Mary R., Emelinda, Thomas A., Ross S. and Anna.

Gilogly W. D. farm; Sec. 6; P. O. Savanna. Ginter J. farmer; Sec. 25; P. O. Mt. Carroll. Glass G. E. farm; Sec. 24; P. O. Mt. Carroll. Glass J. H. farm; Sec. 24; P. O. Mt. Carroll.

GROVE G. W. Farmer; Sec. 12; P. O. Mt. Carroll; born in Franklin Co., Pa., Oct. 26, 1805; came to Carroll Co. in Oct., 1842; came the overland route, by twohorse team, and was 41 days coming; only one house between here and Elkhorn Grove; pre-empted 80 acres land, and bought a claim at Arnold's Grove; in Fall of 1844, he went back to Pa., with the same wagon and horses, and carried his brother-in-law and his wife, and his wife's brother, for \$15 apiece to Franklin Co., and were 35 days on the road; returned in the following Spring, by team, with 28 others: engaged in carting flour to Galena, Freeport and Savanna; went to farming; owns farm 53 acres, and is interested in drug business, with his son; married Nancy Strickler, from Franklin Co., Pa., in Nov., 1836; four children: Mrs. Mary A. Moyer, Mrs. Lizzie E. Day, John S. and Joseph M.; also two adopted children; Reuben G. and Elsie B.

Gutending Daniel, poor house.

HARNISH B. W. laborer; Sec. 21; P. O. Mt. Carroll.

HARNISH HENRY, Farmer; Sec. 14; P. O. Mt. Carroll; born in Lancaster Co., Pa., July 23, 1843; came to Ill., to Carroll Co., Nov. 2, 1853, and engaged in farming; has lived here 24 years; has been engaged in lumber and stock business for three years in Mt. Carroll, but has now resumed farming and stock raising; owns farm of 130 acres; married Miss Lizzie Warfield, Dec. 24, 1865; she was born in Ogle Co., Ill.; they have four children: Alvin Elmer, born Oct. 5, 1866; Ettie M., July 15, 1868; Bertha A., July 20, 1874; Lizzie M., May 12, 1877.

Harnish M. G. farm; S. 14; P.O. Mt. Carroll. Harnish M. farm; Sec. 14; P.O. Mt. Carroll. Harrison Albert, laborer; P. O. Mt. Carroll. Hartman A. farm; Sec. 12; P.O. Mt. Carroll. Hartman B. F. lives with father; Sec. 12; P. O. Mt. Carroll.

Hartman H. farm; S. 12; P. O. Mt. Carroll.

HARTMAN JACOB, Farmer; Sec. 11; P. O. Mt. Carroll; born in Union Co., Pa., Feb. 27, 1826; lived there 28 years, and moved to Ill., Jo Daviess Co., in 1854;

lived there 11 years; came to this Co. in 1865; engaged in farming and stock raising; owns 240 acres land; his barn for stock and grain is one of the largest and most complete in the Co.; has held offices of Justice of the Peace, Assessor, Collector and School Trustee; married Lydia Hoy, from Centre Co., Pa., Dec. 10, 1850; they have seven children: Wm. B., Luther M., Elmer V., Mattie E., Katie E., Mahala S., Jemima E.; lost four.

Hartman W J. lives with father; Sec. 12; P. O. Mt. Carroll.

Haynes G. farm; Sec. 15; P. O. Mt. Carroll, Haynes J. farm; Sec. 15; P. O. Mt. Carroll,

HAYNES JACOB H. Farmer; Sec. 22; P. O. Mt. Carroll; born in Pickway Co., Ohio, Dec. 22, 1835; lived there 17 years, and came to Carroll Co. in 1853; is engaged in farming; has lived here 24 years; owns 95 acres land; married Barbara Ann Smith, from Franklin Co., Pa., Oct. 15, 1857; they have two children: Charles and Mary Elizabeth.

HAYNES SAMUEL, Farmer; Sec. 15; P.O. Mt. Carroll; born in Washington Co., Md., July 3, 1810; lived there 25 years; moved to Ohio and lived there 20 years; came to Carroll Co. Dec. 2, 1854, and has lived here 23 years; bought the farm on which he now lives; owns 160 acres land; married Miss Rebecca Bachtel, March 21, 1833; she was born and raised in Frederick Co., Md.; they have nine children: William H., Jacob H., Lorenzo T., Joseph S., George E., Lyman A., Mrs. Mary E. Smith, Mrs. Jerusha A. Bashaw, Flora A. Heckler J. Y. Sec. 21; P. O. Mt. Carroll.

Hess J. L. farm; Sec. 24; P. O. Mt. Carroll. Holy Aug. farm; Sec. 7; P. O. Mt. Carroll. Holy Geo. farmer; Sec. 16; P.O. Mt. Carroll. Homedew C. farm; S. 34; P. O. Mt. Carroll.

HORR JACOB, Farmer; Sec. 8; P. O. Mt. Carroll; born in Hesse Darnstadt, Germany, July 25, 1825; lived there 21 years, and came to America in 1846; lived in Pa. 7 years; lived in Ohio, and came to Carroll Co., Ill., in 1857; worked Mr. Preston's farm 6 years; then engaged in farming; owns 150 acres land; married Eliza Pfeiffer, from Hesse Darnstadt, Germany, in 1855; they have five children: Jacob H., George, John, Eliza and Anna. Hoy H. farmer; Sec. 23; P. O. Mt. Carroll. Hurshmiller J., Jr., Sec. 8; P. O. Mt. Carroll.

RVINE GEORGE, laborer; Sec. 15; P. O. Mt. Carroll.

JACOBS JOHN T. farmer; Sec. 5; P. O. Mt. Carroll.

Jacobs J. S. farm; Sec. 28; P. O. Mt. Carroll. Jacobs M. C. farm; Sec. 28; P. O. Mt. Carroll. JACOBS NATHAN E. Farmer; Sec. 28; P. O. Mt. Carroll; born in Windsor Co., Vt., Aug. 1, 1810; lived there 10 years, and in New York State 12 years; moved to Ohio and lived there 25 years, in Huron, Clark and Centre Counties; came to Carroll Co. May 1, 1857, 20 years ago; has been engaged in farming; married Margaret Brunk, from Franklin Co., O., Sept. 3, 1839; they have six children: Elijah, Emeline, Susan, Mary, Eliza, and Hannah.

Jacobs Wm. C. farm; S. 5; P. O. Mt. Carroll.

JEFFERS J. J. Farmer; Scc. 35; P. O. Mt. Carroll; born in Chester Co., Pa., Jan. 30, 1812; is a carpenter by trade; lived there 31 years, then lived in Wilmington, Del., 7 years; came to Carroll Co. in Oct., 1851; engaged in building and contracting 5 years in Mt. Carroll; he built the first building for the Seminary, the Baptist Church and many others; owns farm of 160 acres; married Eliza Connor, from Chester Co., Pa., Sept. 17, 1836; they have four children: Mrs. Mary E. Ferrin, Mrs. Esther Farmer, Mrs. Caroline Sciple, Annie; lost one, Lydia.

Johnson R. farmer; Sec. 29; P. O. Savanna. Johnson Wm. laborer; S.21; P.O. Mt. Carroll. Jones J. H. laborer; Sec. 3; P.O. Mt. Carroll.

KEECH JOHN H. farmer and teacher; Sec. 27; P. O. Mt. Carroll.

KEECH JOHN N. Farmer; Sec. 27; P. O. Mt. Carroll; born in Chester Co., Pa., June 1, 1806; after receiving his education, engaged in teaching 8 years in the country, and then 8 years more in county town; came to this state and Co. in May, 1850; is engaged in Farming and Stock Raising; has held office of Associate Justice of Peace for past 10 years; was the first president of Carroll Co. Agricultural Society for 3 years; has been Commissioner of Highways; also, School Director of 12 years; owns 200 aeres land; married Jane B. Connor, from Chester Co., Pa., Oct. 31, 1832; they have two children: John H., born July 4, 1844; married Miss Maria E. Kneal, of this Co., Oct. 23, 1877; Henrietta J.

Keiser A. farmer; Sec. 25; P. O. Mt. Carroll.

KENYON GEORGE C. Farmer; See. 29; P. O. Mt. Carroll; born in town of Mt. Carroll, Carroll Co., Oct. 11, 1849, and has lived here 28 years on this farm; is engaged in farming and raising fine stock; owns farm of 164 acres; has one of the finest and most complete barns for grain and stock in this Co.; married Miss Susan Warfield, daughter of Jos. Warfield, Jan. 5, 1871; they have four children: Amy A., Ethel B., Roy A. and George; his father and mother came here from N. Y. in 1843, and were early settlers; they had nine children; two were in the army;

one of them died at Mound City; one taken prisoner, and was in Andersonville Prison 7 months.

Kenyon N. farmer; Sec. 34; P. O. Mt. Carroll. Kenyon P. retired; Sec. 29; P. O. Mt. Carroll. Kessler J. farmer; Sec. 16; P. O. Mt. Carroll. Kessler J. F. farm; Sec. 16; P. O. Mt. Carroll, Kessler J., Jr., farm; Sec. 16; P.O. Mt. Carroll.

KINNEY JOHN, Farmer; Sec. 10; P. O. Mt. Carroll; born in Cortland Co., N. Y., Dec. 21, 1813; lived there 26 years; then took passage on canal to Buffalo, and came in the steamer "New York" to Detroit; arrived in this Co. May 18, 1839, at 10 o'clock A. M., and planted corn all day; bought land and went to farming, where he now has lived for 21 years; owns farm of 200 acres here; owns farm of 200 acres in Kansas, and 108 acres in Nebraska; married Mrs. Jane B. Petty, from Pa., in March, 1856; she had three sons and one daughter.

Kinney T. farmer; Sec. 28; P. O. Mt. Carroll. Kline J. shoemkr; Sec. 21; P. O. Mt. Carroll. Knadler Peter, poor house; P. O. Mt. Carroll.

KNEAL STEPHEN, Farmer; Sec. 14; P. O. Mt. Carroll; born in Isle of Man, Feb. 28, 1817; came to America in 1837; came to Ill., to Carroll Co., in Nov., 1840, and has lived here 37 years; one of the early settlers; he was wagon-maker by trade, and was about the first one in this Co.; then engaged in farming and stock raising; owns farm of 200 acres; married Miss Jemima Downing, May 18, 1843; she was born in South Hadley, Mass., Oct. 12, 1819, and came to this Co. in 1837; they have six children: William L., born Feb. 20, 1844; Adelaide L. Harrish, Oct. 7, 1845; Anna B. Bawden, Sept. 3, 1847; Maria E. Keech, Aug. 12, 1849; Adelbert S., July 15, 1854; Lewis E., Aug. 18, 1858.

Kneal Wm., Sr., farm; S. 26; P.O.Mt.Carroll. Kneal Wm., Jr., farm; S. 26; P.O.Mt.Carroll. Kramer J. farmer; Sec. 35; P.O. Mt. Carroll. Kroft Chris. laborer; Sec. 9; P.O. Mt.Carroll.

AKE J. W. Superintendent Carroll Co. Infirmary; P. O. Mt. Carroll; born in Essex Co., N. Y., July 12, 1828; lived in N. Y. 34 years, and came to this Co. in 1862; he was appointed to his present position by the Board of Supervisors in 1873; the County Farm consists of 160 acres, located one mile from town; married Miss Emily C. Jenks, from N. Y., March 12, 1857; they have three children: Helen M., Hattie A., Walter H.

LAMBERT JOHN, Farmer; Sec. 17; P. O. Mt. Carroll; born in Yorkshire, Eng., May 25, 1819; lived there 23 years, and came to America in 1842; lived in Penn. 12 years, engaged in coal mining; came to Carroll Co. in 1850; entered 40 acres from government; he sold two thirds of 16 acres of corn for \$16, and two cows and two fat hogs for \$25, in the Winter of 1850; he now owns 113 acres of land; has held office of School Director 12 years, and Postmaster 8 years; married Mary Watson, from England, Nov. 3, 1842; they have eight children: Annie, Sarah J., Mary E., Lonisa, Rosamond, Hannah, John, Ella N., lost three children.

Leonard P. M. laborer; S.21; P.O.Mt.Carroll.

CCLAY WILLIAM, farmer; Sec. 5; P. O. Mt. Carroll.

McNamara E. farm; Sec. 5; P. O. Mt. Carroll.

MALONEY JAS. S. Farmer; Sec. 28; P. O. Mt. Carroll; born in Newcastle Co., Del., Dec. 15, 1832; at age of 7, moved to Cecil Co., Md.; came to Carroll Co. with his parents; arrived here April 16, 1846; but little improvement here then; engaged in farming and stock raising; owns 188 acres of land; has held office of School Director about 14 years; married Miss Francis V. Bashaw, from Canada, Sept. 22, 1853; they have seven children: William P., Luther H., Cora E., Florence A., James S., Bina D., Eva Grace; lost one daughter, Mabel Ellen

Maloney W. P. farm; Sec. 28; P.O.Mt.Carroll. Margeleth Chas. Sec. 10; P. O. Mt. Carroll. Margeleth J. J. preacher; Sec. 10; P. O. Mt. Carroll.

Markley D. farm; Sec. 22; P. O. Mt. Carroll. MARKLEY MICHAEL, Farmer; Sec. 22; P.O. Mt. Carroll; born in Fayette Co., Pa., Oct. 18, 1821; lived there and in Ohio 15 years; came to Fulton Co., Ill., in 1836; came to Carroll Co. in 1850; run Jacob's Saw Mill 5 years; has been en-gaged in farming 20 years; owns 140 acres land; has held offices of Commissioner of Highways and School Director; married Mary E. Petty, in Nov., 1861; she was born in England, and came to America in 1842; she taught school 15 years; they have three children: Jennie B., born July 7, 1863; John M., Dec. 29, 1865; Wm. S., Oct. 19, 1867.

Markley P. carpenter; S.10; P.O. Mt.Carroll. Meisters Daniel, lives with father; Sec. 9; P. O. Mt. Carroll.

Meisters G., Sr., farm; S.9; P.O. Mt. Carroll. Meisters G., Jr., carpenter; Sec.10; P.O. Mt. Carroll.

Melon B. farmer; Sec. 6; P. O. Savanna.

Mellon Pat. farmer; Sec. 6; P. O. Savanna.

MERCHANT VAN BUREN, Farmer; Sec. 28; P. O. Mt. Carroll; born-in Schoharie Co., N. Y., Aug. 10, 1829; learned the trade of harness maker; lived there 27 years, and came to Carroll Co. in 1850; engaged in farming; owns farm of 71 acres; he was in army, in 92d I. V. I., Co. I, under Captain E. T. E. Becker;

married Miss Lestina Ann Bancroft, from Ind., Oct. 31, 1861; they have six children, two sons and four daughters.

METZ DANIEL W. Farmer; Sec. 8; P. O. Mt. Carroll; born in Franklin Co., Pa., Aug. 28, 1834; lived there 20 years, and came to Carroll Co. in 1862; is engaged in farming and stock raising; owns 153 acres land; married Miss Rebecca Branthaver, from Jackson Hall, Franklin Co., Pa., March 3, 1863; they have five children: Emma May, Clara Belle, Weschy L., Daniel Webster, Harvey Franklin. Miller J. A. farm; S. 21; P. O. Mt. Carroll. Mitchel G. W. farm; S. 36; P.O. Mt. Carroll. Mitchel J. laborer; S. 11; P. O. Mt. Carroll. Moyer D. K. cigar maker; Sec. 12; P.O. Mt. Carroll.

Musselman A. farm; S. 29; P.O. Mt. Carroll.

MYERS GEO. Farmer; Sec. 34; P. O. Mt. Carroll; born in Monmouth Co., N.J., Jan. 11, 1824; learned carpenter's trade; came to Carroll Co., Ill., in 1862; worked at his trade one year; has been engaged in farming and stock raising 14 years; owns farm of 80 acres; married Miss Almira Carson, Feb. 17, 1850; she was born in Bristol, Berks Co., Pa., Feb. 20, 1830; they have three children: Henry, Anna M. and Lydia E.; have lost two children.

Myers Geo., Jr., laborer; P.O. Mt. Carroll. Myers H. farmer; Sec. 34; P.O. Mt. Carroll. Myers N. laborer; Sec. 19; P. O. Mt. Carroll.

NEICE DANIEL, farmer; Sec. 25; P. O. Mt. Carroll.

Nelson A. farmer; Sec. 2; P. O. Mt. Carroll. Newell H. farm; Sec. 26; P. O. Mt. Carroll. Newell M. farm; Sec. 26; P. O. Mt. Carroll. Newell S. D. farm; S. 26; P. O. Mt. Carroll. Neuschwanger C. farm; S. 4; P.O.Mt. Carroll.

NEUSCHWANGER JNO. Farmer; Sec. 4; P. O. Mt. Carroll; born in Saxe, Germany, July 2, 1828; lived there 19 years, and came to America in 1847; came to Galena in 1848, and worked at his trade of carpenter; came to Carroll Co. in 1870; owns 120 acres land; married Barbara Baer, from Byrne, Germany, in 1849; they have two children: Christian and Elizabeth; lost five children; Christian was born July 22, 1852, in Jo Daviess Co.; came to this Co. in 1870; married Matilda Sonder, Dec. 2, 1875; they have one daughter, Hattie.

Nicholas P. farm; Sec. 8; P. O. Mt. Carroll. Nipe Geo. farmer; Sec. 29; P. O. Mt. Carroll.

OBERHEIM LEWIS, farmer; Sec. 3; P. O. Mt. Carroll.

**OBERHEIM DANIEL L.** Blacksmith and Farmer; Sec. 3; P. O. Mt. Carroll; born in Centre Co., Pa., March 6, 1843; came to Jo Daviess Co. in 1849;

lived there 20 years; learned blacksmith trade; came to Carroll Co. in 1869, and is engaged in blacksmith business; owns 20 acres land; married Miss Catharine Erlewine, from Jo Daviess Co., in 1862; they have two children: Emma Julia and John Wesley; lost two sons: Lewis and David Allison.

Oberheim John:

Oberheim Wm. W. farmer; Sec. 11; P. O. Mt. Carroll.

O'NEAL FELIX, Farmer; Sec. 22; P. O. Mt. Carroll; born in Greene Co., N. Y., July 5, 1824; lived there 14 years, and came to Ill., to Carroll Co.; they started June 15, and were four weeks and one day on the way; arrived here in July, 1839, and has lived here 38 years; there were no improvements of any kind here then; he has hunted cattle all over where Mt. Carroll now stands; helped to erect the first lime kiln in Carroll Co., and they burned and delivered the first lime used here in building for many years; they used to haul their grain to Chicago and Galena; the first Winter they came here they got out of flour, and they ground their corn in a coffee mill, and when they were that out, they punched holes in the bottom of a tin pan and grated the corn into meal; when the pan was used up and they could not afford another, they boiled the corn whole; when they took their first grist to mill, it took two weeks before they could get the meal, and then very coarse; owns farm of 170 acres; has held office of Town Collector several terms; married Cornelia M. Norton, from Ohio, in Oct., 1853; they have four children: Robert S., Cora B., Lewis and Nellie L.; lost four children in infancy.

O'Neal J. farm; Sec. 10; P. O. Mt. Carroll. O'Neal O. D. farm; Sec. 22; P.O. Mt. Carroll. Orcott T. broom maker; P. O. Mt. Carroll.

PETTY WILLIAM, farmer; Sec.14; P.O. Mt. Carroll.

PETTY JOHN B. Farmer; Sec. 15; P. O. Mt. Carroll; born in this town and Co., Oct. 23, 1843, and is among the earliest native-born settlers in this town; has lived here 34 years; owns farm of 135 acres land; is engaged in farming and stock raising; has held office of School Director; married Miss Maggie Devine, Feb. 26, 1867; she was born in Bradford Co., Pa., March 19, 1849; they have two children: Elsie V., born Dec. 3, 1868; Howard B., Nov. 29, 1874.

PETTY JAS. H. Farmer; Sec. 15; P. O. Mt. Carroll; born in Pittsburg, Pa., July 29, 1841; came to Carroll Co., Ill., in Spring of 1843, with his parents, and has lived here 34 years; is engaged in farming and stock raising; owns 160 acres land; married Miss Susan Smith, May 2, 1871;

she was born in this town and Co.; they have three children: Mary Ellen, born May 27, 1872; Irvie A., Aug. 13, 1874; Chas. W., Nov. 21, 1876.

Pool Wm. poor house; P. O. Mt. Carroll.

PRESTON SAMUEL, Farmer; Sec. 14; P. O. Mt. Carroll; born in Hampshire Co., Mass., Nov. 22, 1818, in the same house in which his father and grandfather were born; at the age of 17 came to Ills., to Bureau Co., and came to Carroll Co. in 1836, his father having come the year previous; they took up land, though the townships were not surveyed; they made the first claim on the Township, though two persons made claims the same day; his father returned to Bureau Co., and left Princeton to return here Dec. 19, 1836; while on their way they encountered the severe storm in the Winter of 1836, the most severe ever known; there was not a house in Dixon then; Mr. Preston has taken an active part in the interests of this Co., and has held office of Supervisor 6 years, Commissioner of Highways, and President of Carroll Co. Agricultural Society; owns 260 acres of land; married Sarah A. Garret, from Bureau Co., Dec. 11, 1844; she was born in Washington Co., Ohio, April 16, 1824; they have five children: Ellen E., born June 7, 1846; Harriet A., June 6, 1851; Ann M., Dec. 16, 1854; Arthur G., April 26, 1858; Laura, Sept. 8, 1865. Lieut. Samuel Preston was born April 2, 1759; was Lieut, in Revolutionary War, and died Dec. 12, 1806; married Jemima Ingraham; she was born April 3, 1758; Emerence, wife of Abner Downing, was born July 2, 1782, and died May 20, 1859; Jemima was born Aug. 24, 1783, married Wm. Collins, and died June 5, 1827; her daughter married Rev. Mr. Rice, owner and principal of Poughkeepsie Seminary; Tryphena was born Feb. 28, 1785; she married Asahel Brewster; Tryphosa was born Sept. 16, 1786; she marphosa was both Sept. 10, 1750; she married H. Loomer; Cyrus was born March 1, 1789, and died April 10, 1824; Samuel, Aug. 20, 1790, died Aug. 16, 1850; Hadassa, May 23, 1792; John, Nov. 23, 1795; Sumner, Feb. 14, 1800, died 1876.

REBER MARTIN, farmer; Sec. 4; P. O. Mt. Carroll.

Rhodes A. laborer; S. 13; P. O. Mt. Carroll. Richardson H. laborer; S. 7; P. O. Savanna. Roberts H. laborer; Sec. 8; P.O. Mt. Carroll. Runyon H. farm; Sec. 22; P. O. Mt. Carroll.

SAUNDERS DAVID, laborer; P. O. Mt. Carroll.

Shannon W. farm; S. 27; P. O. Mt. Carroll.

SHEARER DANIEL, Farmer; Sec. 14; P. O. Mt. Carroll; born in Franklin Co., Pa., Dec. 30, 1833; lived there and in Bedford Co. 17 years; came with his par-

ents to Ill., to Carroll Co.; they came by team, and were five weeks on the way; arrived here June 11, 1850; is engaged in farming and stock raising; owns farm of 118 acres; has held office of School Director; has three brothers and three sisters; his father died in the Spring of 1857, and his mother died in Sept., 1871; they were born in Pa.

Shoemaker B. laborer; Sec. 34; P. O. Mt. Carroll.

Shoemaker D. W. laborer; Sec. 34; P.O. Mt. Carroll.

Shoemaker M. A. laborer; Sec. 34; P.O. Mt. Carroll.

Shout C. carpenter; S. 16; P. O. Mt. Carroll. Smith Aug. laborer; P. O. Mt. Carroll.

Smith D. E. laborer; S. 7; P. O. Mt. Carroll. Smith J. P. farm; Sec. 16; P. O. Mt. Carroll.

SMITH MRS. MARGARET A.
Sec. 8; P. O. Mt. Carroll; born in Franklin Co., Pa., and came to Carroll Co. with
her parents when 15 years of age; has
lived here 21 years; married Wm. W.
Smith, Feb. 27, 1858; he was born in
York Co., Pa., July 12, 1830, and came to
Carroll Co. in 1853; engaged in farming
and stock raising, and was a man of
energy and influence; died June 5, 1877;
she has eight children: Dora Belle,
Mary E., John W., Geo. W., Albert E.,
Chas. E., Katie N. and Jennie G.; she
owns 220 acres land; Mrs. Elizabeth
Smith, mother of Wm. W. Smith, was
born in York Co., Pa., Sept. 8, 1798, and is
79 years of age; she lives with her daughter, and is as active as many at the age of
fifty.

Smith T. J. farm; Sec. 4; P. O. Mt. Carroll. Smith W. M. farm; Sec. 4; P. O. Mt. Carroll. Smith W.R. preacher; S.16; P.O.Mt.Carroll.

Farmer; Sec. 9; P. O Mt. Carroll; born in Cumberland Co., Pa., Oct. 23, 1838; was educated in Centre Co.; lived in Pa. 18 years; then came to Ill., to De Kalb Co.; came to Carroll Co. in 1857; commenced teaching at the age of 17, and has taught school 16 winters; is engaged in farming; owns 170 acres land; has held offices of Road Commissioner and School Director many years; married Hannah Meister, from Chambersburg, Pa., Sept. 8, 1858; have seven children: Sumner and Samuel (twins), Bessie, Ellie, Mary, Effie and Frank.

Stewart D. farm; Sec. 18; P. O. Mt. Carroll.

STRICKLER JNO. Farmer; Sec. 13; P. O. Mt. Carroll; born in Franklin Co., Pa., April 8, 1841: came to Carroll Co. with his parents in 1846; they were early settlers; he has lived here 31 years; is engaged in farming; his father died in 1875, and his mother died in July, 1877;

he has three brothers and three sisters; they own farm of 120 acres.

THOMAS HENRY, farmer; Sec. 32; P. O. Mt. Carroll.

Thomas Jos. lives with father; Sec. 32; P.O. Mt. Carroll.

THOMAS CHAS. Farmer; Sec. 32; P.O. Savanna; born in Canada East, March 10, 1816; lived there 41 years; followed farming; came to United States in 1856, and came to Carroll Co. the same year; has lived here 21 years; engaged in farming and stock raising; owns farm of 140 acres; married Miss Armenia Fleming, from Canada East, in Jan., 1841; they have ten children, four sons and six daughters; have lost seven children.

TOMLINSON CHAS W. Farmer; Sec. 11; P. O. Mt. Carroll; born in Ticonderoga, Essex Co., N. Y., May 2, 1819; came to Carroll Co. in 1838; he and his father and Monroe Bailey came together, 39 years ago; he was one of the earliest settlers; made claim in town of York; used to haul grain to Chicago, and sold wheat at 25 to 40 cents a bushel; has held office of School Director; he married Eliza H. Beldin, from Essex Co., N. Y., in 1859; they have two children: Mrs. Annie Kneal and Mrs. Ellen Cushman; his father, Beers Tomlinson, was one of the earliest settlers here; he was Captain in the war of 1812, and was promoted as Colonel.

TOMLINSON BEERS B. Farmer; Sec. 35; P. O. Mt. Carroll; born in Ticonderoga, Essex Co., N. Y., June 8, 1821; lived there 18 years; came to Carroll Co. in Oct., 1839, and is one of the earliest settlers; only few now living that were here when he came; there were only several log houses here then; entered land from government; engaged in farming and stock raising; owns 300 acres land; has held offices of Highway Commissioner and School Director; married Harriet Kinyon, from Warren Co., N. Y., Aug. 23, 1842; they have four children: DeWitt Clay, John B, Daniel K, and Seward W.; lost two children; his father, Beers Tomlinson, was born in Conn., and came to this Co. in 1837; was one of the earliest settlers; he was Captain in the war of 1812, and was promoted to Colonel; died in Aug., 1845.

Tomlinson D.B.farm; S.35; P.O. Mt.Carroll. Tomlinson J. B. farm; S.35; P.O. Mt.Carroll. Tuckey Edward, laborer; Sec. 16; P.O. Mt. Carroll.

WALKER MRS. RACHEL, Sec. 19; P. O. Savanna; born in Duchess Co., N. Y., Jan. 16, 1832; lived there 17 years; married Ward A. Bristol, from Duchess Co., N. Y., in July, 1849; he was engaged in farming; died in 1862;

they had five children: George, Sarah, Mary, Alice and Ward A.; she married Henry Walker in 1868; he was in the war of 1812; was in several battles on lake and on land, and drew peusion during his life; she owns 110 acres of land, and lots in Savanna.

WARFIELD JOSEPH, Farmer; Sec. 12; P. O. Mt. Carroll; born in Washington Co., Md., July 26, 1820; lived there eight years; removed to Franklin Co., Pa., and came to Carroll Co. in May, 1846; bought farm where he now lives; there was not a shrub of any kind on it; has lived here 31 years; engaged in farming and stock raising; owns 189 acres land; has held offices of Supervisor and Commissioner of Highways; married Elizabeth Sword, from Franklin Co., Pa., in Sept., 1811; they have six children, three sons and three daughters; lost three children.

WARFIELD JOSEPH S. Farmer; Sec. 21; P. O. Mt. Carroll; born in Mt. Carroll, Carroll Co., Sept. 14, 1855; has lived here 22 years, his parents being among the early settlers; he married Miss Mildred S. Stevens, from Ontario, Canada, Sept. 24, 1877; owns farm of 70 acres.

Weidman Adam, laborer; Sec. 8; P. O. Mt. Carroll.

Weidman D. farm; Sec. 1; P.O. Mt. Carroll.

WEIDMAN GEO. Farmer; Sec. 8; P. O. Mt. Carroll; born in Hesse-Darmstadt, Germany, Feb. 20, 1836; lived there 21 years, and came to America in 1858; lived in Penn. and Ohio, and came to Carroll Co. in 1859; has lived here 18 years; is engaged in farming and stock raising; owns 205 acres land; married Kate Kramer, from Hesse-Darmstadt, Germany, in Nov., 1860; she was born April 7, 1841; they have eight children: Adam, George, Jacob, Fred, Alice, Annie, Katie and Louise.

Weidmad H. C. Sec. 1; P.O. Carroll Co.

WICKS WILLARD. Proprietor of Cottage Home Garden Nursery; Sec. 12; P. O. Mt. Carroll; born in Jefferson Co., N. Y., Jan. 26, 1827; lived there 17 years: came to Ill., on Fox River, in 1844; came to Carroll Co. in 1850; in 1867 established the Cottage Home Garden Nursery, and has extensive variety of trees, truits and shrubs; owns 16 acres land here, and 200 acres in Dickinson Co., Iowa; married Mrs. F. Mark, from Vt., Dec. 18, 1855; she came to this Co. in 1840; they have one child, Martha L.; Mrs. Mark had two children, John and Mary.

Wilson Chas. farmer; Sec. 32; P.O. Savanna.

WILSON JAS. Farmer; Sec. 29; P.O. Savanna; born in Orange Co., Vt., Feb. 7, 1815; lived there 15 years; went to Mich.; came to Carroll Co. in 1838; one of the earliest settlers; came on foot from Chi-

cago; there was only one house between Elkhorn Grove and Savanna; worked in Powder Mills, and had charge of them; entered land from government and went to farming; has sold good wheat at 30 cents a bushel, and corn at 10 cents; owns farm of 160 acres; has held office of School Director; married Mary Bostwick, from N. Y., in April, 1848; they have four children: Charles, Rosella, Helen and Ida; have lost one child.

Wilson Jas. farmer; Sec. 32; P. O. Savanna. Wilt J. F. laborer; S. 36; P. O. Mt. Carroll. Wolf W. S. farm; Sec. 28; P. O. Mt. Carroll.

WOLFLEY JACOB, Farmer and Carpet Weaver; Sec. 5; P. O. Mt. Carroll;

horn in Lancaster Co., Pa., in Oct., 1810; lived there until 1852, when he came to III, to Carroll Co., and engaged in farming; has lived here 25 years; has also been engaged in carpet weaving many years; owns 125 aeres land; has held office of School Director 9 years, and Road Master; married Matilda Richner, from Northampton Co., Pa., Oct. 5, 1835; has nine children, six daughters and three sons; had two sons in army, William and John.

Wolfley J. farm; Sec. 35; P. O. Mt. Carroll.

YEAGER CONRAD, farmer; Sec. 5; P. O. Mt. Carroll.

ZELLERS GEO. D. farmer; Sec. 21; P. O. Mt. Carroll.



#### YORK TOWNSHIP.

A DAMS JAMES, renter; Sec. 20; P. O. Thomson.

Alexander C. H. farmer; Sec. 14; P.O. Argo. Allen Silas, laborer; Thomson.

Appleton Nathan J. shoemaker; Thomson. Atherton Amasa G. wagon maker; Sec. 3; P. O. Argo.

Atherton Byron, farmer; Sec. 3; P. O. Argo.

ATHERTON CHAS. Sec. 3; P. O. Argo; living with M. F. Atherton; born in Windham Co., Vt., Jan. 22, 1796; came to this Co. in 1845.

ATHERTON L. W. Farmer; Sec. 3; P. O. Argo; born in Essex Co., N. Y., Dec. 3, 1813; came to this Co. in 1845, 32 years ago, and is one of the oldest settlers; owns 140 acres land, valued at \$5,600; has been married twice; first wife was Phœbe A. Belden; she was born in the same Co., in 1815; she died in 1844; he was married again, to Helen, widow of Orin Page; she was born in this Co.; has four children by first wife: Wm. L., living in Cass Co., Neb.; Frances (now Mrs. Orin Philips); Sarah (now Mrs. B. Delano), living in this town; Cornelia (now Mrs. O F. Burlingame), living in Wis.; four children by second wife: May, Elnora, Sylvester and Edwin.

ATHERTON M. F. Farmer; Sec. 3; P. O. Argo; born in Springfield, Mass., Sept. 17, 1817; has been a resident of this Co. since the Fall of 1844, 33 years ago; owns 156 acres land, valued at \$5,460; married Miss Mary Benedict, Oct. 14, 1840; she was born in Essex Co., N. Y., Oct. 9, 1820; they have one son and one daughter: Jane A. (now Mrs. David Smith), born in this Co., June 17, 1848; Geo. B., in this Co., Jan. 6, 1852; was Road Commissioner 9 years, and was the first School Director in this Tp.

Åtherton Ralph B. blacksmith; Thomson. Atherton S. farmer; Sec. 13; P.O. Argo.

BAILEY HERBERT C. farmer; Sec. 2; P. O. Argo.

BAHLEY ELLJAH, Farmer and Stock Raiser; Sec. 1; P. O. Mt. Carroll; born in Warren Co., N. Y., May 25, 1824; came to this Co. in 1839, and is one of the earliest settlers; owns 414 acres land, valued at \$16,540; married Miss Sarah A. Holman, Oct. 30, 1850; she was born in Warren Co., N. Y., Nov. 30, 1831; they have six children: Alice E., born Aug. 17, 1851; Clara E., March 25, 1853; Sylvia E., June 17, 1854; Orson E., Jan. 20, 1856; Bertha E., Nov. 9, 1864; Delana E., Feb. 24, 1872; was Assessor, Highway Commis-

sioner and School Trustee a number of years.

BAILEY JUSTUS, Farmer; Sec. 2; P. O. Argo; born in Warren Co., N. Y., March 21, 1822; came to this Co. in Aug., 1845; owns 80 acres land, valued at \$2,400; married Miss L. A. Melendy, Feb. 21, 1854; she was born in Cambridge, La. Moille Co., Vt., Dec. 2, 1823;; they have seven children: Herbert C., born Sept. 8, 1855; Leslie E., Nov. 3, 1857; Alvan J., Nov. 4, 1861; Earl P., Jan. 12, 1864; Carrie, June 20, 1866; Melvin and Mabel (twins), Nov. 4, 1871; Mr. B. is Supervisor of York Tp.

Bailey W. J. farmer; Sec. 11; P. O; Argo. Bailey Monroe, farmer; Sec. 11; P. O. Argo. Balcom E. W. farmer; Sec. 10; P. O. Argo. Balcom T. farmer; Sec. 10; P. O. Argo. Balcom W. H. postmaster; S.10; P. O. Argo.

Barrett H. S. farmer; Sec.34; P.O. Thomson.

BARRETT HENRY S. Farmer; Sec. 34; P.O. Thomson; born in the Town of West Port, Essex Co., N. Y., October 31, 1831; came to this Co. in May, 1852; owns 282 acres; married Miss Abby E. Safford, Feb. 11, 1867; she was born in Essex Co., N. Y., July 17, 1841; they have two daughters: Cora A. and Mabel R.

BARRETT JOHN, Farmer; Sec. 12; P. O. Thomson; born in Miami Co., Ohio, March 12, 1823; came to this Co. in June, 1853; has been married twice; first wife was Lucy C. Renslow; she was born in Vt.; was married again to Julia A. Potter; she was born in Ind.; they have three children: Philo E., Mary A. and Elmira J.

Bennett E. farmer; Sec. 1; P. O. Mt. Carroll. Bennett G. farmer; Sec. 1; P. O. Mt. Carroll.

**BENNETT JAS.** Farmer; Sec. 21; P.O. Thomson; born in LaMoille Co., Vt., June 8, 1829; has been a resident of this Co. 22 years; owns 400 acres land, valued at \$12,000; married Miss Jane Dunshee, April 29, 1851; she was born in the same Co.. March 17, 1829; have two sons: Wayland, born May 24, 1859; Robert, Sept. 14, 1862.

PEVINS EDWIN, Farmer; Sec. 15; P. O. Argo; born in Warren Co., N. Y., Aug. 30, 1831; has been a resident of this Co. since Nov., 1865; owns 94 acres land, valued at \$3,760; married Miss Julia M. Pentiss, Jan. 24, 1866; she was born in We-tminster, Vt., Aug. 1, 1827; have one daughter, Frances P., born Nov. 14, 1867; was Commissioner of Highways 2 years, and School Director 8 years.

Bevins Franklin C. blacksmith; P. O. Argo. Bert A. farmer; P. O. Thomson.

Birge Alonzo, renter; Sec. 1; P. O. Argo.

RRISTOL C. P. Clerk in Lumber Yard; Thomson; born in Dutchess Co., N. Y., Oct. 20, 1841; came to this Co. April 1, 1854, and has made this place his home ever since; married Miss Cynthia, daughter of A. M. French. Oct. 15, 1867; she was born in Burlington, Vt., Aug. 12, 1843; they have three children; Alice C., born April 27, 1871; Clarence M., Feb. 14, 1874; May L., May 30, 1877; was Collector one term and Police Magistrate one term; served 4 years and 2 months in the late Rebellion—2 years and 7 months in Co. K, 15th I. V. I., and the balance of the time in Co. K, 66th U. S. C. I.

BRISTOL HENRY S. Farmer; Sec. 18; P.O. Thomson; born in Dutchess Co., N. Y., Nov. 29, 1830; has been a resident of this Co. 34 years; married Miss Cyrena, daughter of Wm. Dyson; she was born in Bartholomew Co., Ind., Sept. 3, 1836; they were married April 1, 1855; they have six children: Frederick, Ella, Henry N., Franklin P., Eddie A. and Effie B.

BRISTOL HINCHLIFF, Farmer; Sec. 27; P.O. Thomson; born in Dutchess Co., N.Y., Feb. 15,1834; he came to this Co. in the Fall of 1843; owns 120 acres land, valued at \$3,600; married Miss Betsy A. Bennett, May 22, 1859; she was born in the same Co., Feb. 23, 1840; have four children: Clara M., born May 11, 1860; Willard L., April 4, 1865; Etta O., June 9, 1869; Nellie B., May 14, 1876.

**BRISTOL PELEG**, Farmer; Sec. 8; P. O. Thomson; born in Dutchess Co., N. , Sept. 11, 1837; has been a resident of this Co. 34 years; owns 240 acres land, valued at \$6,000; married Miss Josephine M. Bristol, in Nov., 1861; she was born in the same place, in Sept., 1844; have six children: Alexis A., Eunice M., Seneca A., Augustine M., Esther V., Alta D.; he served seven months in the late Rebellion, in Co. I, 153d I. V. I.

Bristol W. farmer; Sec. 26; P. O. Thomson. Bogue Thos. farmer; Sec.20; P.O. Thomson. Branthaver D. farmer; Sec. 12; P. O. Argo. Branthaver G.W. farmer; Sec.12; P.O. Argo. Brittell E. speculator; P. O. Thomson.

Brown B. B. farmer; Sec. 15; P. O. Argo. Brown Chas. B. farmer; P. O. Thomson.

Brown David, retired; Thomson.

BROWN H. J. Farmer; Sec. 16; P.O. Thomson; born in Ashtabula Co., Ohio, Sept. 10, 1843; has been a resident of this Co. since 1851; owns 180 acres land, valued at \$7,200; married Miss Martha A. Colvin, March 21, 1867; she was born in this Co., March 8, 1845; they have three children: Walter E., born May 15, 1869; Edith M., June 30, 1873; R. Chase, Nov. 13, 1876; he served about twenty months in the late Rebellion, in Co. C, 92d I. V. I. Brown J. W. tailor; Thomson.

BUSH J. S. Farmer; Sec. 36; P. O. Johnson Creek; born in Madison Co., Vt., Oct. 7, 1824; has been a resident of this

Brown W. laborer; Sec. 24; P. O. Thomson.

Co. 22 years; owns 300 acres land, valued at \$12,000; married Miss Alma Esty, Oct. 3, 1852; she was born in Essex Co., N. Y., July 19, 1836; have two sons and two daughters: Clara, born July 17, 1857; Ira, July 25, 1862; Albert, Oct. 2, 1865; Nellie, March 26, 1869; Road Commissioner 3

AIN JOHN, farmer; Sec. 35; P. O. ✓ Thomson.

Cain M. farmer; Sec. 35; P. O. Thomson. Carpenter C. H. farmer; Sec. 10; P.O. Argo. Carpenter J. E. farmer; Sec. 3; P. O. Argo.

CARPENTER JOHN H. Carpenter and Joiner; Sec. 10; P. O. Argo; born in Warren Co., N. Y., Oct. 23, 1828, came to this Co. in the Fall of 1855; owns 200 acres land, valued at \$6,000; married Miss Hannah Kenyon, Jan. 28, 1858; she was born in Warren Co., N. Y., Oct. 31, 1838; they have three sons and one adopted daughter: Sylvester C., born Oct. 1, 1858; Horace G., Sept. 3, 1860; Kellie B., Jan. 26, 1868; Hattie, Feb. 12, 1871.

Carpenter S. B. farmer; Sec. 13; P. O. Argo. Carroll Calvin C. school teacher; Sec. 3; P. O. Argo.

Carroll J. M. farmer; Sec. 3; P. O. Argo.

CARROLL WM. Farmer; Sec. 3; P.O. Argo; born in Fairfax Co., Va., July 11, 1807; came to this Co. in 1835, over 42 years ago, and is one of the oldest settlers now living; owns 135 acres land, valued at \$6,400; married Miss A. L. Christian; they were married March 26, 1840; she was born near Boonsborough, Md., Dec. 22, 1819; they have four sons and one daughter: Emma M. (now Mrs. Rufus Fields), born March 4, 1842; James L., May 28, 1843; Calvin C., Dec. 25, 1847; Wm. A., March 11, 1850; John M., Dec. 31, 1851; was Supervisor one term, and held other offices of trust.

Carroll Wm. A. farmer; Sec. 3; P. O. Argo. Carter Wm. laborer; Sec.17; P.O. Thomson. Chambers J. B. farmer; Sec. 36; P. O. Johnson Creek.

Chapin G. farmer; Sec. 1; P. O. Mt. Carroll.

COCHRAN THOS. Dry Goods and Groceries; Thomson; born in N. Y. City, Feb. 14, 1851; came to this Co. Jan. 18, 1871, and has been following the above business ever since; married Miss Susan, daughter of Noah Green, Jan. 1, 1874; she was born March 7, 1847; they have two children: Mattie, born June 28, 1875; Thomas, Nov. 11, 1877; is Village Trustee. Cole Chas. farmer; Sec. 20; P. O. Thomson.

Feed Mill; Sec 20; P. O. Thomson; born in LaMoille Co., Vt., Feb. 7, 1830; came to this Co. July 11, 1843, and has remained here ever since; married Miss Melissa Taylor; she was born in Wyoming Co., N. Y., August 6, 1834; they have five children: Charles, born Jan. 30, 1855; Albert, Aug. 2, 1857; Annie, Dec. 9, 1862; Edwin, March 19, 1865; Joseph, Sept. 6, 1867; lost two children: Lessic, born June 20, 1860, died Sept. 14, 1862; Edward, born Dec. 9, 1862, died July 22, 1863; was Collector one term, Constable one term, and Postmaster two years.

COLE JOHN, Farmer; Sec. 18; P. O. Thomson; born in LaMoille Co., Vt., March 22, 1831; came to this Co. in Oct., 1849; owns 151 acres land, valued at \$4,983; has been married twice; first wife was Miss Kate Taylor; she was born in Wyoming Co., N. Y., July 31, 1836; they were married April 13, 1856; she died Aug. 30, 1867; was married again to Miss Susie Taylor, Jan. 29, 1868; she was born in Wyoming Co., N. Y., Nov. 24, 1840; one daughter by first wife: Emma; one son and one daughter by second marriage: Kate and Bayard.

Colvin Geo. laborer; Sec. 16; P. O. Thomson. Colvin H. farmer; Sec. 10; P. O. Argo.

COLVIN SAMUEL L. Farmer; Sec. 15; P. O. Thomson; born in Will Co., Ill., Dec. 25, 1835; came to this Co. with his parents when about three months of age, 41 years ago; owns 160 acres land, valued at \$6,400; married Miss Mary Williams, March 5, 1864; she was born in Rutland Co., Vt., Aug. 17, 1843; have four children: James Homer, born Aug. 20, 1866; Joseph, Nov. 19, 1870; Samuel, Sept. 25, 1871; Eva, Jan. 10, 1876; he served 3 months and 15 days in the late Rebellion, in Co. A, 65th I. V. I.

Farm Machinery; Thomson; born in Middletown, Middlesex Co., Conn., Oct. 27, 1814; came to this state and located at Union Grove, Whiteside Co., in 1838; remained there until 1865, and then came to this place; married Miss Mary Bowe; she was born in the same place; no family; have one adopted son, Winfield D. M.

Cone W. D. M. hardware dealer; Thomson. Cushman J. B. windmill mfr; Thomson.

CUSHMAN JOS. Of the firm of J. & J. B. Cushman, Manufacturers of the Eureka Windmill, and Dealers in all kinds of Pnmps; Thomson; born in Randolph, Orange Co., Vt., Jan. 18, 1890; came to this town and Co. in 1853, and has remained here ever since; has been married three times; first wife was Catharine Burt; she was born in Essex Co., N. Y., in 1802; died May 28, 1826; second wife was Persis Philips, of the same place;

born in 1803; she died June 5, 1836; third wife was Martha Drake, of the same place; born in 1810; died in 1861.

DELANA W. B. farmer; Sec. 1; P. O. Argo.

Densmore A. P. farmer; Sec. 13; P. O. Argo. Densmore Edgar B. farmer; Sec. 24; P. O. Johnson Creek.

Densmore John II. farmer; Sec. 24; P. O. Johnson Creek.

Densmore W. L. farm; Sec. 13; P. O. Argo. Dietz Walter, laborer; Sec. 15; P. O. Argo. Dobson J. laborer; Sec. 23; P. O. Thomson. Doty Edw. farmer; Sec. 9; P. O. Thomson. Toyle Thos. farmer; Sec. 4; P. O. Thomson. Dunn Byron H. farmer; Thomson.

DUNN CAPT. S. S. Retired; Thomson; born in Warren Co., N. Y., Sept. 22. 1821; left his home at the age of 18, and engaged in the lumber business on Lake Champlain, Northern Canal, and Hudson River, to N. Y. City, for six years; then came West, and located in York Tp., this Co., in Oct., 1845, over 32 years ago; settled on a farm, and has made this town his home ever since; at the breaking out of the Rebellion, Captain Dunn was one of the first to respond to the call for volunteers; he enlisted Sept. 22, 1861, as private, in Co. F, 52d I. V. I.; on the organization of the company, which occurred the 10th of October, he was appointed First Lieutenant; the first battle he participated in was the battle of Shiloh, which occurred on the 6th and 7th days of April, and on the 8th he was promoted to Captain; he was mustered out of service at Little Ogeechee, Ga, Dec. 18, 1864; he was elected Sheriff of this Co. in 1854; his term expired in 1856; Dec. 15, 1848, he married Miss Martha B. Holman; she was a native of Warren Co., N.Y.; born Feb.15, 1830: she died July 3, 1876, leaving four children: Byron H., born Sept. 18, 1849; Orpha A., March 18, 1851; Ida E., June 28, 1853; Olive M., Aug. 15, 1860.

Dunshee A. T. farm; Sec. 35; P.O. Thomson. Dunshee R. farmer; Sec. 16; P.O. Thomson.

DUNSHEE TIMOTHY, Farmer and Stock Raiser; Sec. 28; P.O. Thomson; born in LaMoille Co., Vt., July 22, 1827; came to this Co. in Nov., 1850; owns 237 acres land, valued at \$11,850; has been married twice; first wife was Miss Mary A. Bruce, born in Vt.; they were married Sept. 4, 1857; she died July 2, 1862; was married again to Celia E. Lathrop, April 25, 1865; she was born in Peoria Co., Ill., Dec. 25, 1840; have one son by first marriage: Chas. J.


Dunshee Wm. G.

Durkee A. G. farm; Sec. 35; P. O. Thomson. Durkee S. farmer; Sec. 36; P. O. Thomson.



F. H. B. McDowell.

LANARK
EDITOR CARROLL COUNTY GAZETTE



P.O. Argo; born in Rutland Co., Vt., Feb. 9. 1815; came to this Co. in 1843; owns 57 acres of land, valued at \$2,180; married Miss Melissa Kenyon, in Dec., 1842; she was born in Warren Co., N. Y., in 1819; they have two daughters: Arozina, now Mrs. Samuel Nettleton, and Daphne, now Mrs. Wm. O. Sperry.

Dyer Albert H. carpenter; Thomson.

Dyson Amos, farm; Sec. 17; P.O. Thomson. Dyson Chas. farm; Sec. 28; P. O. Thomson. Dyson Elijah II.

Dyson Hezekiah, farm; S.28; P.O. Thomson. Dyson Wm. H. farm; Sec.28; P.O. Thomson.

DYSON WILLIAM, Retired; Thomson; born in Tyler Co., Va., Sept. 17, 1813; left there and went to Bartholomew Co., Ind., in 1819, remaining there until 1837; arrived in this town Oct. 29, 1837, 40 years ago, and has made this his home ever since; is one of the oldest settlers now living here; married Miss Lavina Smith, Sept. 17, 1835; she was born in Ind., Feb. 2, 1814; they have five children living: Cyrena J., James H., Elijah H., Nancy L. and William A.; have lost two children: Mary E. and Tilda S.

EDGERLY FRANK, Farmer; Sec. 20; P. O. Thomson.

EDGERLY HEMAN, Farmer and Stock Raiser; Sec. 20; P. O. Thomson; born in the Town of Cambridge, LaMoille Co., Vt., May 15, 1812; came to this Co. in Oct., 1840, and is one of the earliest settlers; owns 350 acres of land, valued at \$14,800; married Miss Emma J. Wilson, June 20, 1846; she was born in Bradford, Orange Co., Vt., Aug. 5, 1834; they have six children: Mary, born May 19, 1847; Asa W., Sept. 14, 1851; Frank, June 13, 1854; Martha J., July 9, 1856; Betsy, Dec. 20, 1862, and Eva A., Oct. 9, 1864.

Edwards E. H. renter; S. 23; P.O. Thomson. Edwards Milo, renter; S. 23; P. O. Thomson. Ellis Chas. farmer; Sec. 17; P.O. Thomson.

FERRIS REUBEN, renter; P.O. Thomson.

FIELD R. R. Farmer; Sec. 24; P. O. Thomson; born in Franklin Co., Vt., Jan. 29, 1835; came to this Co. in Nov., 1854; owns 174 acres of land, valued at \$5,960; married Miss Emma M. Carroll; she was born in this Co., March 4, 1842; they were married March 4, 1861; have two sons and five daughters: E. W., born Dec. 18, 1861; Clara L., Dec. 13, 1863; Lottie A. L., Dec. 1, 1865; Jennie A., Dec. 27, 1868; Geo. A., Aug. 27, 1871; Jessic, Jan. 16, 1873; Lucy E., Jan. 24, 1875.

FINLAYSON D. W. Physician and Surgeon; Thomson; born in Salem Tp., this Co., Jan. 4, 1847; not married; com-

menced the study of medicine under Dr. Shimer, in 1869; graduated March 24, 1875, in the medical department of the University of Michigan; commenced practice in Thomson, Nov. 12, 1875; Wm. Finlayson, his father, settled in this Co. in 1844.

Foster Richard, grain buyer; Thomson. French Asa M. farm; Sec.20; P.O. Thomson. French David C. farm; S.21; P.O. Thomson. French James, lab.; Sec.23; P.O. Thomson. French John, fisherman; P.O. Thomson.

French Jos. farm; Sec. 11; P. O. Thomson. French Lewis N. farm; S.21; P.O. Thomson. French Mortimer; laborer; P.O. Thomson.

FRENCH NORMAN D. son of Jacob and Permelia French; born at Cambridge, Vt., Jan. 1, 1810; came to Fulton Co., Ill., Dec., 1832; soon after went to Jo Daviess Co., and was engaged on the Government Survey under Depu'y U.S. Surveyor, C. R. Bennet, for a number of years, and then settled on his present farm, in 1838, located on Sec. 17, Tp. 23, Range 4, York; Mr. French came to this state with no means, but by industry and economy has amassed a handsome property, having in his home farm a full section, beside other lands lying in other parts; he is extensively engaged in farming and stock raising, superintending all his own business, and this season gathered his 40th crop from the farm where he first settled; has held the offices of Justice of the Peace, Postmaster, County Commissioner, Supervisor and Collector; he collected the first tax levied in Carroll Co., often traveling many miles to get the small sum of ten (10) cents, the entire tax at that time being only about \$200; as noting the change since that time, Mr. French now pays an annual tax on his own property of from five to six times the amount then collected in the entire Co.; he has a property worth \$50,000, clear of all incumbrance; was a member of the 29th Legislature from the 11th Senatorial Dist., comprising the counties of Carroll and Whiteside; Mr. French has always been prominently identified with the growth and public interests of Carroll Co. since its organization; originally a democrat, he became a Free Soiler when that party came into existence; and on organization of the republican party became one of its earliest, staunch and most reliable members; always strictly temperate, for the last 20 years a teetotaler; never used tobacco in any form; married Miss Mary Dunshee, at Cambridge, Vt., Oct. 23, 1849, who died Dec. 11, 1855, leaving two daughters: Jane E. and Mary D.; married Mrs. Harriet L. Hodgkin (nee H. L. Stevens), at Belvidere, May 10, 1859, who died May 23, 1862, leaving one son: Norman Stephen Abe, born May 22, 1860.

FRENCH NORMAN S. Farmer; Sec. 20; P.O. Thomson; born in LaMoille Co., Vt., Oct. 9, 1837; has been a resident of this Co. 27 years; his wife was Miss Mary Helms; she was born in this Co., Sept. 18, 1850; they have two sons and one deather than in learn Sect. 27, 1867, Levi daughter: Jessie, born Sept. 27, 1867; Levi, Jan. 17, 1874; Myra, June 29, 1876. His father, Mason French, was born in Windsor Co., Vt., Nov. 5, 1801, and came to this Co. in 1850.

French Porter, farm; S. 21; P.O. Thomson.

ARDNER FRANK, school teacher; Sec. 10; P.O. Argo.

Garnett Thos. farm; Sec. 32; P.O. Thomson. Garr John, farmer; P.O. Thomson.

GASTON M. L. Farmer and Fish Dealer; Sec. 2; P. O. Savanna; born in Cayuga Co., N.Y., Feb. 19, 1830; came to this Co. in Feb., 1860; owns 80 acres; has been married twice; first wife was Mary A. Russell, who was born in the same place; married again to Harriet Whiting; she is a native of Shiawassee Co., Mich.; had no family by first wife; has one son and one daughter by second: Mary, born Sept. 7, 1867; Frank, March 17, 1870.

Gersinger Geo. laborer; Thomson. Gersinger Geo.L. wagon maker; Thomson. Gersinger Sam'l, wagon maker; Thomson. Gleason DeForrest, farmer; P.O. Thomson. Gleason Edwin, farm; Sec.22; P.O.Thomson. Gleason Gilman, cattle buyer; P.O.Thomson. Gleason John, farm; Sec. 15; P.O. Thomson. Gleason Solon, retired; P.O. Thomson. Godard Levi, laborer; P.O. Thomson.

Graham George, farmer; P.O. Thomson. Graham Joseph, laborer; P.O. Thomson.

Graves T. laborer; Sec. 23; P.O. Thomson. Graves Thad. W. lab; Sec.23; P.O. Thomson. Greeley Bradford, lab; Sec.18; P.O. Thomson.

Greeley Joseph, farmer; P.O. Thomson.

Greeley David, farmer; P.O. Thomson. Green F. M. renter; Sec. 13; P.O. Thomson.

GREEN HORTON B. Farmer; Sec. 11; P.O. Thomson; born in Licking Co., O., Oct. 29, 1852; came to this Co. with his parents in Nov., 1853, and has remained here ever since; he and his brother own 160 acres, valued at \$3,200; he has manufactured about 500 gals, of sorghum this season; married Miss Florence Greeley, Sept. 29, 1875; she was born in Vt., Jan. 3, 1857; have no children.

GREEN JAMES, Farmer; Sec. 19, P. O. Thomson; born in Licking Co.,O., Oct. 10, 1825; came to this Co. in 1852, owns 350 acres, valued at \$17,500; Mrs. G.'s maiden name was Keziah Judson, she was born in Cayuga Co., N. Y., in July, 1830; they were married Nov. 12, 1857; have five children: Helen, Seigel, Ada, James and Ida; Mrs. G. has one son by a former marriage, Benj. P. Jenkins.

GREEN NOAH, Real Estate and Collecting; Thomson; born in Licking Co., O., July 22, 1823; came to this Co. in Sept., 1850; married Miss Emeline Coul-ter, Nov. 6, 1845; she was born in Greenbriar Co., Va.; have family, two sons and two daughters: Susan (now Mrs. Thomas Cochran), Moses, Margaret (now Mrs. G. N. Melendy) and Luther; is Justice of the Peace, Notary Public, and held other offices of trust.

Green Simeon, farmer; Sec. 11; P.O. Thomson. Green S. farmer; Sec. 14; P. O. Thomson. Groharing Wm. farmer; Sec. 13; P. O. Argo. Grim Jos. farmer; Sec. 15; P. O. Argo.

Grinnell H. Y. renter; Sec. 27; P.O. Thomson. Griswold G. B. farmer; Sec. 27; P.O. Thomson.

GRISWOLD EZRA S. Farmer; Sec. 34; P. O. Thomson; born in LaMoille Co., Vt., Feb. 29, 1828; came to this Co. in 1854; has been married twice; first wife was Mary A. Peterson; she was born in Ticonderoga, N. Y., Jan. 8, 1837; they were married March 1, 1860; she died Dec. 7, 1868; he married again to Adeline, her sister, Feb. 2, 1871; she was born in the same place, May 15, 1848; there are four children by first marriage and two by second: Elmer, born Feb. 23, 1862; Harry L., May 11, 1864; Myra D., July 2, 1866;
 Laura M., Aug. 10, 1868; George A., Sept.
 4, 1874; Amy, July 26, 1876; she died Jan. 17, 1877.

HADLEY JOHN H. cheese manufacturer; P. O. Argo.

HALAY JAMES, Farmer; Sec. 9; P. O. Argo; born in Ireland, in 1821; came to the United States 27 years ago, and has been a resident of this Co. 26 years; married Miss Mary Miller; she was born in Ireland; they have one son and one daughter: Mary, born in July, 1857; James J., July, 1859.

Hall Horace, farmer; P. O. Thomson.

Hankinson David, farmer; P. O. Thomson. Hamilton George W. farmer; Sec. 24; P. O. Johnson Creek.

Hamilton John A. farmer; Sec. 25; P. O. Johnson Creek.

**HAMILTON J. D.** Farmer; Sec. 25; P. O. Morrison; born in Stark Co., O., July 29, 1843; has been a resident of this Co. 23 years; his father, Andrew Hamilton, was born in Ireland, in 1808; came to this Co. in 1854 and settled on the place where they now live; his wife's maiden name was Mary Brown; she was born in Columbiana Co., Ohio; she died July 20, 1873, leaving nine children, six sons and three daughters: M. B., G. W., Lacussia, J. D., J. A., R. H., K. V., Permelia A. and Mary E.; left an estate of 320 acres, valued at \$12,800.

Hamilton Robt. farmer; Scc. 25; P.O. Johnson Creek.

Hare Frank, laborer; Sec. 10; P. O. Argo. Haskins Wm. farmer; Sec. 15; P. O. Argo. Hass A, farmer; Sec. 12; P. O. Thomson.

Hawk E. H. farmer; Sec.22; P.O. Thomson. Hawk M. farmer; Sec. 22; P. O. Thomson.

HAYS T. J. Station Agent W. U. R.R.; Thomson; born in Huntington Co., Pa.; has been a resident of this Co. nine years; married Miss Annie L. Young; she was born in Schoharie Co., N. Y.; have two daughters: Helen, born Jan. 16, 1868; Maud, May 15, 1869; served three years in the late Rebellion, in Co. K. 46th I. V. I.

Hecock J. R. laborer; Sec. 10; P. O. Argo. Helms G. laborer; Sec. 20; P. O. Thomson.

P. O. Thomson; born in Essex Co., N. Y., July 10, 1834; has been a resident of this Co. 22 years; owns 230 acres land; married Miss Lucy E. Melendy, in Nov., 1859; she was born in N. H., Oct. 27, 1835; no family; one adopted daughter, Ella, born Jan. 10, 1862; has been Road Commissioner four years, and School Director a number of years.

P.O. Thomson; born in Essex Co., N. Y., May 10, 1814; has been a resident of this Co. about 25 years; owns 100 acres land, valued at \$3,000; married Miss Nellie A. Dunn, in Nov., 1843; she was born in Warren Co., N. Y., Oct. 17, 1819; have six children: Geo. H., Alice, Manley, James, Elpha S. and Asa F.; lost one son, Herman A.

Holland Elias, farmer; P. O. Thomson.

Holland G. J. farm; Sec. 19; P.O. Thomson. Holman H. N. farm; Sec.34; P.O. Thomson. Holman Jas. G. cheese maker; Sec. 34; P.O. Thomson.

Grocer; Thomson; born in Worcester Co., Mass., town of Millborough, Jan. 30,1803; came to this Co. in July, 1844, and is one of the first settlers; married Miss Betsy Balcom; she was born in Warren Co., N. Y.; they have seven children living, three sons and four daughters; have raised family of eleven; was Justice of the Peace and Notary Public about 23 years, and Town Clerk about 22 years.

Holman W. farm; Sec. 34; P. O. Thomson.

Postmaster, and dealer in Agricultural Implements; Sec. 24; Johnson Creek Post Office; was born in the Town of Madrid, St. Lawrence Co., New York, June 30, 1830; came to this Co. in March,

1857; owns 90 acres of land; married Harriet Eley, May 24, 1854; she was born in Lockport, New York, April 6, 1833; they have two sons and one daughter: Frances E., born Feb. 11, 1856; William, born July 1, 1859; Fred., born March 6, 1864; was constable 8 years.

Hook D. farmer; Sec. 34; P. O. Thomson. Horton I. II. laborer; Thomson. Hotchkiss A. farmer; Sec. 13; P. O. Argo. Houghton Samuel, farmer; Thomson. Howe A. C. renter; P. O. Thomson.

I MEL HENRY F. farmer; Sec. 13; P. O. Argo.

Imel Michael, farmer; Sec. 13; P. O. Argo. Imel Silas, farmer; Sec. 13; P. O. Argo.

JAMES E. K. operator; Thomson.

Jenkins Benj. renter; Sec. 19; P.O. Thomson. Jenness Albert M. farm; S.21; P.O.Thomson. Jerry Marshall, R.R. lab.; P.O. Thomson.

JOHNSON ALFRED, Farmer; Sec. 11; P.O. Thomson; born in Germany, in Oct., 1817; came to the U. S. when about 22 years of age; has lived in this Co. about 14 years; owns 120 acres, valued at \$2,400; married Mrs. Mary A. Lamb, in 1846; she was born in Germany, in 1818; has three sons by this marriage and one son by first marriage: George, born April 14, 1844; Henry, July 8, 1850; John, Nov. 7, 1854; Joseph, June 25, 1863.

Johnson Geo. farm; Sec. 11; P.O. Thomson. Johnson Henry, farm; Sec. 2; P.O. Thomson. Johnson J. farm; S. 36; P.O. Johnson Creek.

JUDD CLINTON, Farmer; Sec. 12; P.O. Thomson; born in Portage Co., O., April 21, 1848; came to this Co. in March, 1870; owns 160 acres, valued at \$3,200; married Miss Ella Judd, Dec. 25, 1871; she was born in Berkshire Co., Mass., March 9, 1851; have one daughter: Emma M., born July 15, 1873.

JUDD HOMER, Farmer; Sec. 13; P. O. Thomson; born in Portage Co., O., May 8, 1846; came to this Co. March 15, 1871; owns 220 acres, valued at \$4,400; married Miss Frankie L. Day, July 4,1867; she was born in the same Co., Aug. 27, 1849; they have one son: Clayton O., born in Portage Co., O., July 15, 1869.

Judd Mark, farm; Sec. 13; P.O. Thomson. Judd Orson, farm; Sec. 13; P.O. Thomson.

KENNEDY M. J. laborer; P.O. Argo.

Kennedy W. D. farmer; Sec. 2; P.O. Argo. Kenyon Albert, farm; Sec. 3; P.O. Argo. Kenyon Delancy, mechanic; S.15; P.O. Argo. Kenyon E. R. farm; Sec. 2; P.O. Argo. Kenyon Fred, farm; Sec. 24; P.O. Argo. Kenyon Hiram, farm; Sec. 3; P.O. Argo. Kenyon Kelsey, farm; Sec. 10; P.O. Argo. Kearney D.farm; Sec. 36; P.O. Johnson Creek.

KEARNEY HUGH, Farmer; Sec.25; P.O. Johnson Creek; born in Ireland, Oct. 16, 1810; came to the U. S. in 1835, and to Galena, Ill., in 1839; has been a resident of this Co. 12 years; married Mary A. Riley, in July, 1842; she was born in Ireland, in 1820; have nine children: Frank, Sarah, Peter, Daniel, Mary, Elizabeth, John, Kate and Maggie.

Kearney Jno.farm; S.36; P.O.Johnson Creek. Kearney Peter, farm; S.36; P.O.Johnson Creek.

KNAPP HORACE C. Farmer; Sec. 8; P. O. Thomson; born in Washington Co., N.Y., June 9, 1832; has been a resident of this Co. 19 years; married Miss Mary Arveson in Oct., 1857; she was born Wis.; they have eight children: George, Emma, Ida, Alzeda, Frederick, Clarence, Edward and Nellie.

Kustus Geo. H. farm; Sec. 35; P.O. Thomson. Kustus Henry, farm; Sec. 35; P.O. Thomson. Kustus Wm. farm; Sec. 35; P.O. Thomson.

LAMB CHARLES, laborer; Sec. 31; P. O. Thomson.

LAMB EMORY C. Farmer; Sec. 1; P.O. Mt. Carroll; born in Essex Co., N.Y., Jan. 27, 1819; came to this Co. in July, 1844, and is one of the earliest settlers; owns 168½ acres, valued at \$5,040; married Miss Isabel Spencer, July 26, 1841; she was born in Yates Co., N. Y., Feb. 7, 1822; they have a family of six daughters: Theresa, Susan S., Lucy, Belva, Augusta J. and Laura.

Lambert Thos. farm; Sec.22; P.O. Thomson.

LAMBERT WILLIAM, Farmer; Sec. 26; P.O. Thomson; born in Carroll Tp., this Co., Feb. 4, 1851; owns 160 acres, valued at \$6,400; married Miss Harriett, daughter of Albert Stedman, March 7, 1872; she was born in this Co., April 11, 1853; they have one son, William Albert, born Oct. 17, 1875.

Lasher George, laborer; P.O. Thomson.

**LEAVENS D.** Farmer; Sec. 6; P.O. Thomson; born in Onondaga Co., N. Y., June 5, 1831; has been a resident of this Co. since Feb., 1845; owns 240 acres; married Melissa Potter, in 1854; she was born in the State of N. Y.; they have three children: Norman, Gustus and Amenty.

Lewis Isaac A. farm; Sec. 13; P.O. Thomson.

Thomson; born in Delaware Co., O., Jan. 5, 1834; came to this Co. in Nov., 1852; owns 65 acres, valued at \$2,600; is constable, and was marshal one term; married Miss Elizabeth Powell, May 1, 1862; she was born in Detroit, Mich., in 1846; they have one daughter, Annie, born Feb., 1867.

LEWIS NORMAN, Dealer in Lumber and Stock; P. O. Thomson; was born in Delaware Co., O., Sept. 29, 1837; came to this Co. in 1855, 22 years ago; served 3 years and 1 month in the late Rebellion, in Co. C, 92d I. V. I.; was collector one term, and constable one term; married Miss Alice, daughter of Elijah Bailey, Oct. 9, 1870; she was born in York Tp., this Co., Aug. 17, 1853; have three sons: Frank E., born Aug. 8, 1871; Chester, May 31, 1873; Lewelling, March 21, 1875.

**LEWIS ROYAL S.** Farmer; Sec. 13; P.O. Thomson; born in Jefferson Co., N.Y., April 17, 1828; has been a resident of this Co. since 1858; owns 245 acres; married Miss Abagail Peck, Sept. 7, 1851; she was born in New Haven Co., Conn., Oct. 25, 1830; no family.

Livington Wm. shoemaker; Thomson. Lord Samuel, farm; Sec. 30; P.O. Thomson. Lord Wm. farm; Sec. 30; P.O. Thomson. Long H. S. laborer; P.O. Thomson. Loveley Lewis, R.R. lab.; P.O. Thomson. Lucas John, renter; Sec.14; P.O. Thomson. Lynch John, lab.; Thomson.

M<sup>cGINTZ</sup> J. M. farmer; Sec. 14; P. O. Thomson.

MAGEE THOMAS, Farmer; Sec. 2; P.O. Argo; born in Ireland, June 3, 1838; came to the U. S. with his parents, in 1839; to this Co., in 1854; owns 10 acres, valued at \$1,200; has been school director nine years; married Miss Margaret Noble, in Sept., 1860; she was born in Ireland; they have five children: William N., Louise J., John A., Iva M. and Clara.

Marcoe Flavius, farm; P.O. Thomson.
Marcoe Francis, farm; P.O. Thomson.
Marshall M. H. farm; Sec. 12; P.O. Argo.
Marshall Seymour, farm; Sec.12; P.O. Argo.
Mason Benton, lab.; P.O. Thomson.
Mason Romeo, lab.; Sec. 1; P.O. Thomson.
Mason Samuel, farm; Sec.24; P.O.Thomson.
Melendy Chas. farm; Sec.16; P.O. Thomson.

Melendy Geo. N. farm; S. 29; P.O. Thomson.

MELENDY G. S. Farmer and Stock Raiser; Sec. 20; P.O. Thomson; born in LaMoille Co., Vt., Feb. 11, 1830; came to this Co. in 1852; owns about 1,500 acres; married Caroline Bailey, Dec. 25, 1854; she was born in Warren Co., N. Y., March 4, 1827; they have four sons: Clarence P., born Sept. 13, 1856; Emerson J., Sept. 17, 1858; Harry R., Jan. 28, 1867; Eugene B., Jan. 3, 1870; lost one son, Sherman, born Jan. 5, 1865, died Jan. 25, 1870.

MELENDY J. A. Farmer and Stock Dealer; Sec. 29; P.O. Thomson; born in Cambridge, LaMoille Co., Vt., April 19, 1819; came to this Co. in Oct., 1844; owns about 700 acres, valued at \$35,000; kept the post-office (then called Bluffville) from 1853 until 1859; married Miss Matilda, daughter of Judah and Betsy French, Dec. 29, 1842; she was born in the same place, June 8, 1817; they have two children: Geo. N., born April 15, 1846; Flora, Aug. 8, 1855.

MELUGIN F. E. Druggist; Thomson; born in Lee Co., Ill., Feb. 15, 1846; came to this Co. in Oct., 1868; has been in the above business in Thomson the past four years; served about two years in the late Rebellion, from 1863 to 1865, in Co. I, 89th I.V.I.; married Miss Mary E., daughter of John W. Buckman, Aug. 8, 1865; she was born at Alton, Ill., Feb. 13, 1848; they have one adopted daughter, Lucia, born Nov. 15, 1864.

Merritt Darins, farm; Sec.18; P.O.Thomson. Merritt David, farm; Sec.18; P.O. Thomson. Merritt Samuel, farm; Sec.18; P.O. Thomson. Merritt Wesley, farm; Sec.18; P.O. Thomson. Miller H. F. farmer; Sec. 24; P. O. Johnson Creek.

MINOR R. E. Carpenter and Joiner; Thomson; born in LaMoille Co., Vt., Dec. 26, 1829; came to this Co. in Nov., 1855; married Miss Harriet Sanderson, in Sept., 1871; she was born in Rutland Co., Vt.; they have one son, Burrell, born Aug. 26, 1872; served three years in the late Rebellion, in the 8th I. V. C., and 18 months in the 1st Iowa Regt.

Monk E. R. laborer; Sec. 20; P.O. Thomson, Morgan J.T. blacksmith; Sec. 3; P.O. Argo, Morgan John, wagon maker; Thomson.

Morgan W. J. blacksmith; S. 3; P. O. Argo.

MORRIS JOS. P. Farmer; Sec. 10; P. O. Argo; born in Fayette Co., Ohio, Feb. 3, 1830; came to this Co. in the Spring of 1856; owns 171 acres land, valued at \$6,840; married Miss Jemima Barrett, Oct. 7, 1850; she was born in Miami Co., Ohio; they have six children: Mary E. (now Mrs. Jas. Carpenter), Calista, Silas E., William A., Jennie and John E.

NEARY ANDREW, farmer; Sec. 34; P. O. Thomson

Neary Jno. farmer; Sec. 34; P. O. Thomson. Neary Pat. farmer; Sec. 4; P. O. Thomson. Neary Thos. farm; Sec. 34; P. O. Thomson. Nelson A. renter; Sec. 17; P. O. Thomson. Nelson Geo. renter; Sec. 17; P. O. Thomson. Nelson Wm. renter; Sec. 17; P. O. Thomson. Nettleton Sam'l, renter; Sec. 12; P. O. Argo. Nichols C. B. farm; Sec. 33; P. O. Thomson. Noble Edw. farmer; Sec. 2; P. O. Thomson. Noble P. farmer; Sec. 1; P. O. Mt. Carroll.

OAKLEY THOS, farmer; Sec. 14; P. O. Argo.

**OAKLEY E. W.** Restaurant; Thomson; born in Essex Co., N. Y., Sept. 8, 1836; has been a resident of this Co. 15 years; has been in business in Thomson since 1866, with the exception of four years.

Olds Levi, farmer; Sec. 22; P. O. Thomson.

OHLING H. Farmer; Sec.2; P.O.Thomson; born in East Freisland, Germany, Nov. 6, 1818; came to the U.S. in 1850, and to this Co. May 11, 1866; owns 211 acres land, valued at \$4,220; married Miss Mary Vandeist, Nov. 11, 1854; she was born in the same place, Feb. 25, 1831; no family.

PAGE C. W. farmer; Sec. 24; P.O. Thomson.

Page David, retired; Thomson.

Page M. farmer; Sec. 24; P. O. Thomson.

Page Sylvester, stock raising; Thomson.

PAPE GEO. Farmer; Sec. 21; P. O.

Thomson; born in Yorkshire, England, April 29, 1820; came to the U. S. Feb. 2, 1852; has been a resident of this Co. since April 9, 1853; owns 252 acres land, valued at \$8.820; married Cordelia Wilson, Nov. 21, 1851; she was born in the same place, Sept. 15, 1820; she has two daughters by a former marriage: Annie, born May 8, 1844; Mary J., Oct. 21, 1849; they have one son and three daughters; Sarah, born Feb. 2, 1852; John R., Sept. 23, 1853; Hannah E., Aug. 31, 1856; Dora, Sept. 25, 1865.

Parkhill D. E. farm; S.25; P. O. Thomson. Parkhill J. farmer; Sec. 35; P. O. Thomson. Parsons E. B. farmer; Sec. 2; P. O. Argo.

Patch Chas. farmer; Sec. 12; P. O. Argo. Patch M. J. farmer; Sec. 12; P. O. Argo.

Peterson A. G. farm; Sec.27; P.O. Thomson. Peterson O. farmer; Sec. 27; P.O. Thomson.

PETTIT I. J. Proprietor of York Flouring Mills; P. O. Thomson; born in Green Co., Pa., Oct. 2, 1824; has been a resident of this Co. since 1849; married Miss Helen N. Jacobs, in 1852; she was born in Canada, Sept. 22, 1834; have two sons: J. C., born Sept. 18, 1856; Thos. T. Aug. 9, 1867.

Phillips E. H. farmer; Sec. 11; P. O. Argo.

PHILLIPS EDMUND, Farmer; Sec. 21; P. O. Thomson; born in Warren Co., N. Y., June 27, 1823; came to this Co. in Oct., 1844; owns 180 acres land, valued at \$7,200; married Miss Sarah J. Smith, May 22, 1855; she was born in the same place; have three children: Florence, born April 22, 1856; Jeannette, April 24, 1858; Edward S., June 1, 1861.

Phillips H. E. farmer; Sec. 11; P. O. Argo. Phillips H. M. farmer; Sec. 15; P. O. Argo.

PHILLIPS HENRY, Farmer; Sec. 24; P. O. Johnson Creek; born in Warren

Co., N. Y., July 8, 1839; has been a resident of this Co. 26 years; owns 80 acres land, valued at \$3,200; married Caroline Irwin, Sept. 8, 1860; she was born in this Co., July 8, 1845; have seven children: Willis L., born Sept. 8, 1862; Frank G., Aug. 13, 1864; Alonzo E., March 7, 1866; Nettie E., Sept. 18, 1868; Charley W., May 9, 1870; Walter F., Aug. 13, 1872; Orin B., March 15, 1876.

Phillips Horace, butcher; Thomson.

Philipps L. renter; Sec. 9; P. O. Thomson. Phillips Wm. O. renter; Sec. 2; P. O. Argo. Pierson Jno. laborer; P. O. Thomson.

Potter Albert, farmer; Thomson.

Potter Luther, laborer; Thomson.

Potter Randolph, farmer; Thomson.

Powell J. farmer; Sec. 14; P. O. Thomson.

Powell Thos. farmer; P. O. Thomson.

PRATT MRS. LAURA, Sec. 25; P. O. Thomson; Widow of Israel Pratt, who was born in Johnstown, Licking Co., Ohio, Aug. 22, 1825; he came to this Co. in 1852; Mrs. P.'s maiden name was Dunnell; she was born in York Co., Me., July 13, 1833; they were married Aug. 21,1869; he died Dec. 29, 1874; Mr. P. was first married to Rebecca Ashbrook, of Johnstown, Ohio; she was born May 7, 1826; died Feb. 16, 1838; he left four children: Wm. A., Clinton E., Cora C. and Edward A.; they own 555 acres land, valued at \$27,500; Mr. P. was Supervisor 8 years.

RAWLINS THOS. farmer; Sec. 14; P.O. Argo.

REID JAS. Farmer; Sec. 14; P. O. Thomson; born in Ireland, in 1823; came to the U. S. in 1850, and to this Co. in 1856; owns 100 acres land, valued at \$1,000; not married.

Renslow B. laborer; Sec. 23; P.O. Thomson.Renslow P. farmer; Sec. 24; P.O. Thomson.Rhodes Edgar, farmer; Sec. 25; P.O. Johnson Creek.

Rhodes Edwin, farmer; Sec. 25; P. O. Johnson Creek.

RHODES JOS. Farmer; Sec. 25; P.O. Thomson; born in Columbiana Co., Ohio, Sept. 10, 1818; has been a resident of this Co. since 1860; married Miss Mary Combs, May 5, 1835; she was born in the same Co., May 5, 1818; she died Nov. 11, 1875; have eight children living, and had four sons in the late Rebellion; T. H. served from the commencement until the close; T. O., about four years; James W. enlisted in 1862, and was killed at Nickle Gap, near Ringgold; Alexander served about three years; Edward and Edgar (twins), Frances P. (now Mrs. C. C. Bowen), R. J. (now Mrs. Jas. Holman), and Martha M.

Rice Alonzo, blacksmith; Thomson.

Rice Levi, blacksmith; Thomson. Roberts Thos, laborer; Thomson.

ROGGENDORFF JNO. Farmer; Sec. 2; P. O. Thomson; born in Germany, Oct. 8, 1828; came to the U. S. in May, 1853, and to this Co. 24 years ago; owns 400 acres land, valued at \$8,000; married Mary Long, Nov. 7, 1856; she was born in Germany, July 28, 1829; have six children: Charles, Albert, Maggie, Dennis, Mary and Lida.

Rose J. C. farmer; Thomson.

SANDERS DAVID, farmer; P.O. Thomson.

SAUNDERS M. L., M. D. Physician and Surgeon; Thomson; born in Boone Co., Ky., April 15, 1847; commenced the study of medicine at the age of 17, under Dr. M. H. Harding, of Lawrenceburg, Ind.; attended the Hudson Medical College of Ohio, and graduated; March 4, 1865; he commenced practicing in Thomson in May, 1866; married Miss Hattie Young, Oct. 17, 1872; she was born in Elkhorn, Wis.; they have two daughters: Carrie E. and Mary B.

Sheridan James.

Sheridan Pat'ck. farm; Sec.8; P.O.Thomson. Sherman George, lab; Thomson.

Shoemaker B. lab; Sec. 10; P.O. Argo.

Farmer; Sec. 28; P.O. Thomson; born in Preble Co., O., Feb. 21, 1815; came to this Co. in May, 1839, and is one of the oldest settlers; owns 335 acres, valued at \$10,500; married Miss Sophia Smith, Dec. 28, 1837; she was born in Me., Aug. 5. 1817; they have seven children living: Rosanna, William A., Louisa J., John I., Mary S., Serena L., and Cornelius D.; lost three children.

Shoemaker J. I. farm; Sec.28; P.O. Thomson.

Druggist (successor to F. E. Melugin); Thomson; born in this Tp. and Co., Nov. 11, 1845; keeps on hand a full stock of drugs, medicines, books, stationery and all articles kept in a first-class drug store; has been engaged in business in Cal. the past four years.

Shores J. farm; Sec.25; P.O. Johnson Creek.

SLAYMAN JACOB. Farmer; Sec. 15; P.O. Thomson; born in Franklin Co., Penn., Sept. 17, 1824; has been a resident of this Co. 18 years; owns 90 acres; married Miss Martha Litchty, Nov. 26, 1850; she was born in Stark Co., O., Jan. 27, 1829; they have one son, Willie U., born Dec. 30, 1864.

Smith Edward, farm; Sec. 14; P.O. Argo.

Smith James, lab.; Thomson.

Smith Miles, farm; Sec. 16; P.O. Thomson. Smith Orlander, renter; Sec 11; P.O. Argo.

Smith S. D. renter; Sec. 21; P.O. Thomson.

SMITH S. B. Merchant and Dealer in Groceries, Crockery, Wooden and Willow Ware; Thomson; born in the town of Waterbury, Washington Co., Vt., Sept. 30, 1841; came to this Co., Nov. 10, 1861; has been in business here since 1868; married Miss Elsie Burt, May, 18, 1870; she was born in Essex Co., N.Y., April 5, 1849; they have one daughter, Ida May, born Feb. 16, 1875; lost one son and one daughter: Hattie, born June 2, 1872, died Oct. 28, 1873; Ernest, born June 13, 1874, died Nov. 29, 1875.

Smith Warren, farm; Sec.16; P.O. Thomson. Southerburg O. farm; S. 23; P.O. Thomson. Sperry Wm. O. lab; Sec. 1; P.O. Argo.

Spires Henry, blacksmith; Thomson.

Spires Thos. blacksmith; Sec. 15; P.O. Argo. Spires Thos. J. renter; S. 13; P.O. Thomson. Stage Peter P. farm; Sec. 4; P.O. Thomson. Stage Wm. farm; Sec. 4; P.O. Thomson.

Starks George, clerk; Thomson.

Starks Harry, barber; Thomson.

Restaurant; Thomson; born in Warren Co., N.Y., April 1, 1846; came to this Co. in Feb., 1869; has been in business here for the past three years, and has the leading trade in his line; not married; is village trustee.

Dealer in Dry Goods, Groceries, Boots, Shoes, Drugs, Medicines, etc.; Thomson; widow of Dr. N. Stephenson; he was born in Richfield, Summit Co., O., in 1818; came to this Co. in 1852; was a graduate of New York Medical University; was surgeon of the 92d I.V.I.; also examining physician for war pensioners of Carroll Co.; Mrs. S.'s maiden name was Hughes; she was from N. Y. City; they have three sons and two daughters; the Dr. left one son by a former marriage.

Stephenson Wm. druggist; Thomson.

St. Orrs Calvin, lab; Thomson.

St. Orrs Martin, farm; P.O. Thomson.

Straub Michael, farm; Sec. 19; P.O. Thomson. Strong Elijah, farm; Sec. 32; P.O. Thomson. Stumphy John, farm; Sec. 2; P.O. Thomson.

SWENSON GUSTUF, Furniture Dealer; Thomson; born in Sweden, April 12, 1839; came to the U. S. and to this Co. in 1868; married Miss Stina Speek in June, 1870; she was born in Sweden; they have three children: Hilmer, born April 10, 1873; George, June 2, 1875; John, June 24, 1876; lost one son, Robert, born, 1872, died June 12, 1874.

Sweet George, blacksmith; Thomson.

TATE W. G. Harness Maker; Thomson; born in Blair Co., Pa., Nov. 30, 1840; came to Freeport, Ill., in 1854, and to this place in 1867, and has been in the harness business ever since; served two years and five months during the late Rebellion in Co. B, 1st Ia. V.C.; married Miss Orpha A., daughter of Capt. S. S. Dunn, May 18, 1870; she was born in Mt. Carroll Tp., this Co., March 18, 1851; have three children; Etta, born July 8, 1871; Bruce, Dec. 8, 1873; Beatrix, July 29, 1876.

Taylor Almon, farm; P.O. Thomson.

TAYLOR ALONZO, Farmer; Sec. 1; P.O. Thomson; born in the Town of Gilsom, Cheshire Co., N. II., Oct. 18, 1808; came to Cook Co. in 1835, and to this Co. in 1852; owns 360 acres; married Miss Diana Barber, Dec. 8, 1831; she was born in Franklin Co., Mass., Dec. 8, 1800, and died Feb. 27, 1870; have 6 children, 3 sons and 3 daughters: Melissa (now Mrs. Geo. Cole), Joseph, Susanna (now Mrs. John Cole), Frederick M., Almon, and Ida; lost 1 son, Alonzo, and 3 daughters: Laura, Kate and Jane.

Taylor Fred. U. lab; Sec. 32; P.O. Thomson. Taylor John H. carpenter; P.O. Thomson. Taylor Jos. B. lab; Sec. 32; P.O. Thomson. Taylor M. F. farm; Sec. 24; P.O. Thomson. Tigh K. farm; Sec. 19; P.O. Thomson. Tigh Ned, farm; Sec. 2; P.O. Thomson. Tomlinson DeF. farm; S. 1; P.O. Mt.Carroll. Treadway A.J. laborer; S.19; P.O. Thomson. Tuttle F. farmer; Sec. 12; P. O. Argo.

VALLETTE EDWARD, clerk; Thomson.

VALLETTE J. O. Merchant; Thomson; born in Berkshire Co., Mass; came to the state, DuPage Co., in 1839; remained there until 1866, and then came to this place; married Miss Clarinda A. Walker, in March, 1836; she is a native of Livingston Co., N. Y.; they have two children, one son and one daughter: Eva and Edward D.

VAN VEGHTEN HERMAN, Farmer; Sec. 13; P. O. Argo; born in Ticonderoga, Essex Co., N. Y., April 3, 1828; came to this Co. in 1849; owns 80 acres land, valued at \$4,000; not married; served one year and six months in the late Rebellion, in Co. K, 15th I. V. I.

WALLACE JOSEPH A. butcher:

Warfield G.W. farm; Sec.23; P.O. Thomson. Warfield H. farmer; Sec. 23; P.O. Thomson,

WELCH CHAS. Farmer and Stock Raiser; Sec. 10; P. O. Argo; born in Saratoga Co., N. Y., Jan. 28, 1828; came to this Co. in the Spring of 1867; owns 211 acres of land, valued at \$7,385; married Miss Lyda P. DeGroff, July 1, 1848; she was born in the same Co., April 26, 1831;

they have ten children: Mary, born May 20, 1849; John, June 26, 1852; Elisha, April 11, 1855; Lucinda, July 14, 1859; Cornia, March 13, 1862; Lydia, March 12, 1867; Charles, Jan. 16, 1870; Edgar, Aug. 21, 1872; Betsy, May 17, 1875; Frank, Oct. 16, 1877; lost one son, Howard.

Welch Elisha, farmer; Sec. 10; P. O. Argo. Welch Jno. farmer; Sec. 10; P. O. Argo. White Lafayette, restaurant; Thomson.

Whitney J. farmer; Sec, 11; P. O. Thomson. Williams Eliazer, laborer; Thomson.

WILLIAMS HENRY C. Cattle Buyer: P.O. Thomson; was born in Rutland Co., Vt., April 9, 1844; came to this Co. in 1856; owns 240 acres; married Miss Sarah Miley, Dec. 25, 1871; she was born in Licking Co., Ohio; they have one

son and one daughter: Alma, born Sept.,

1873; Hazen, born June, 1877; served 18 months in the late Rebellion, Company C, 92d I. V. I.

Williams H. H. farm; S. 11; P.O. Argo. Williams P. farmer; Sec.19; P.O. Thomson. Willie Alonzo, farmer; P.O. Thomson. Willis J. farmer; Sec. 2; P.O. Thomson.

WILT JEREMIAI, Farmer; Sec. 23; P.O. Thomson; born in Franklin Co., Pa., Nov. 4, 1825; has been a resident of this Co. 12 years; owns 125 aeres land; married Miss Rebecca Gordon, June 6, 1850; she was born in the same place; have eleven children: Calvin B., John F., Mary E., Annie K., Susan E., Martha R., Francis J., Joseph B., Jeremiah C., Jacob and Samuel B.

Wingate D. E. cattle buyer; Thomson.



### SAVANNA TOWNSHIP.

A LLEN SAMUEL, laborer; Savanna.

Anderson Paul, stone mason; Savanna. Appleby John, laborer; Savanna. Armstrong Guy S. merchant; Savanna.

ATKINS JAS. C. Grocer and Confectioner; Savanna; born in Madison Co., Ill., March 15, 1838; came to this Co. in 1845, and was among the earliest settlers; married Miss M. C. Oman, of Janesville, Wis., Feb. 17, 1864; they have one son, Henry O.; Mr. A. served about two years in the late Rebellion, Co. C, 45th I. V. I.; he was wounded at Ft. Donelson.

## BAGGS HENRY, farmer; Savanna.

Bartlett Chas. teamster; Savanna.
Bartlett Ed. teamster; Savanna.
Bartlett Enoch, stone mason; Savanna.
Bennett Eli, farmer; Savanna.
Bennett L. D. farmer; Savanna.
Bennefield J. F. farm; Sec. 4; P.O. Savanna.
Bemis L. W. real estate agent; Savanna.
Berry Ed, laborer; Savanna.
Berry Wm. laborer; Savanna.
Benjaman Henry A. fisherman; Savanna.
Benjaman John, fisherman; Savanna.
Blineberry Geo. A. carpenter; Savanna.

Blineberry Geo. W. carpenter; Savanna.

BOWEN D. L. Contractor and Builder; Savanna; born in Herkimer Co., N.Y., Oct. 20, 1816; left there at the age of 17; moved to Ill., to Carroll Co., in 1835; was one of the earliest settlers, there being but three families in the neighborhood when he came—Aaron Pierce, Geo. Davidson and Wm. Blundle, none of whom are living in the Co.; has made his home at Savanna for over 42 years, and there are very few persons now living in this Co. who were here when he came; he married Miss Sila, daughter of Aaron Pierce, she now being the oldest settler in Carroll Co., coming here with her parents in 1828; Mr. Bowen is the architect and builder of the beautiful High School Building of this town, also of the Methodist and Congregational Churches, and many other buildings; he owns and runs planing mill, across the river, at Sabula, Iowa; was on the first jury ever empaneled in Carroll Co.; has held the office of County Commissioner and other offices of trust; they have four children, three sons and one daughter: L. W., Emma L., A. P. and Frank.

Bowen L. S. merchant; Savanna.

BOWMAN JOHN S. Farmer; Sec. 14; P. O. Savanna; born in Lebanon Co., Pa., May 9, 1849; came to this Co. in 1861; owns 80 acres land, valued at \$1,000; married Miss Salenna, daughter of W. L. B. Jenks; she was born in this Co., in March, 1849; they were married Jan. 29, 1872; have two children: Wm. D. and Annie Bell.

Bristol Geo. W. clerk; Savanna. Brobeck E. fisherman; Savanna. Brown John, teamster; Savanna. Brown Wm. blacksmith; Savanna.

CABLE GEO. laborer; Savanna.

Campbell Jas. R. R. conductor; Savanna. Chambers F. A. hotel clerk; Savanna.

CHAMBERS FRED, Proprietor and owner of the Chambers House, Savanna; was born in Kent Co., Eng., Dec. 10, 1820, and with his parents emigrated to Mina, Chatauqua Co., N. Y., when quite young; when about 20 years old. he started West, landing in Chicago in May, 1840, Galena, Ill., being his destination; for want of conveyance, he left Chicago on foot, and on the way stopped over night at the Pierce House, Savanna; next morning he chanced to see the landlady chopping wood to prepare breakfast, and, volunteering his services, accidentally almost cut his foot entirely off; by this he was disabled for three months from further pursuit of his journey, and was fixed for the future as a permanent resident of Savanna. In Dec., 1846, he married Miss Laura M. Strong, anative of Crawford Co., Pa.; they have two sons and three daughters living: Jessie E., Fred A., William E., Mabel and Emma; after laboring for some time as a day hand, he embarked in business as a merchant, grain buyer, and also in the manufacture of powder; while in this latter business, his powder mill blew up three times, and his escape from being blown up with it was narrow.

Chapin Lewis, laborer; Savanna.
Chapin Lorin, laborer; Savanna.
Chapman H. farm; Sec. 28; P. O. Savanna.
Chipman Jas. M. drayman; Savanna.
Church C. H. farmer; Savanna.
Church Geo. farmer; Savanna.
Clark Ira, drayman; Savanna.
Clift J. R., R. R., carpenter; Savanna.
Coates A. laborer; Savanna.

cooley J. A. Butcher; Savanna; born in Chatauqua Co., N. Y., Aug. 23, 1832; came to this Co. in 1853; since com-

ing here, he has been engaged in grain, stock and butcher business; married Miss Frances, daughter of Henry B. Harmon, one of the oldest settlers of the Co.; she was born in Mass., April 26, 1837; they were married Jan. 6, 1855; they have five children living, having lost two: Henry E., John A., Elmer, and Charles A. and Mary E. (twins); deceased, Clara and Calley; was School Director four years, Commissioner of Highways two years, and School Trustee two years.

COOLEY CAPT. STOUGHTON, Retired; Savanna; born in Chatauqua Co., N. Y., July 9, 1822; he removed to Ohio in 1840; remained there about four years; came to this Co. in 1851; was engaged in steamboating on the Ohio and Mississippi Rivers about 11 years; was captain on the "W. F. Cnrtis;" also built the steamboat "Tensas;" married Miss Clara May, Oct. 18, 1842; she was born in Washington Co., Pa.; they have five sons: W. W., now captain of the "Tensas," navigating the Mississippi and tributaries; R. Emmett, engineer on "Tensas;" L. V., clerk on "Tensas;" Stoughton and Gilbert, attending school.

Cross J. C. clerk; Savanna.

Curran Pat. section foreman W. U. R. R.; Sayanna.

## ANIELS CLARK, fisherman; Savanna.

DANIEL JACKSON C. Retired; Savanna; born in Wilson Co., Tenn., March 15, 1815; moved to Jo Daviess Co. in 1846, and to this Co. in Feb., 1870; is Justice of the Peace; married Mrs. Nancy Turner, widow of George, June 26, 1829; she was born in Adair Co., Ky., March 22, 1814; they have three daughters: Sarah A. (now Mrs. John Westfall); Amanda V. now Mrs. Chas. Morse); Lucy M. (now Mrs. Thos. Jenks.)

Davis Benj. farmer; Sec. 25; P. O. Savanna. Davis D. laborer; Savanna.

**DE WOLF FRANK C.** Proprietor Planing Mill; Savanna; börn in Moline, Rock Island Co., Nov. 19, 1849; came to this Co. in 1851; has remained here ever since; married Miss Frances Rose, who was born in this Co.; they were married March 22, 1874; have one son, Charles R., born March 5, 1875.

Dohoney Michael, R.R. pile-driver engineer; Savanna.

Doty Jos. farmer; Sec. 1; P. O. Savanna. Dow Rev. John, preacher; Savanna.

DUPUIS M. Lumber Dealer; Savanna; born in Canada, Nov. 3, 1813; left there and went to Gratiot Grove, Wis., in 1832; remained there about one year, and then removed to Galena, Ill.; Mr. D. served in the Black Hawk War; came to this Co. in May, 1845, and has remained here ever

since; has been engaged in the lumber business at Savanna since 1847, and is one of the oldest settlers; married Miss Sarah A. Woodruff, from Marlborough, Mass.; they were married March 29, 1851; have four sons and three daughters: Thos. F., M. W., Sarah Denise, Eber, Jeannette, Mary S. and Newton; Mr. D. was the first Mayor of Savanna; was Supervisor three terms, Town Clerk one term, and School Director three terms.

Dunn L, laborer; Savanna.

Dyer N. C. miller (wood); Savanna.

## ELLIOTT ISAAC, blacksmith; Savanna.

Elliott Jas. L. laborer; Savanna.
Ellis Wm. laborer; Savanna.
Ellithorpe Volney, laborer; Savanna.
English Jas., R. R. laborer; Savanna.
English Jas., Jr., R. R. laborer; Savanna.
Evert Fred. carpenter; Savanna.
Eymer Erastus D. laborer; Savanna.

FINK JOHN, student; Savanna.

Fink J. E. lawyer; Savanna. Fitch F. W., R. R. agent; Savanna. Fox Matt. R. R. switchman; Savanna. Frazier Wm. R. R. watchman; Savanna.

FUNK MILTON. Farmer; Sec. 24; P.O. Savanna; born in Pickaway Co., Ohio, May 18, 1835; came to this Co. in Aug., 1861; owns 80 acres land, valued at \$1,600; married Mary Corney, who was born in Mifflin Co., Pa., March 22, 1842; they were married Dec. 24, 1863; they have five children: Ellen, Robert, Viola, Mina and Walter.

Fuller J. W. farmer; Sec. 11; P.O. Savanna.

FULLER JNO. Retired: Savanna; born in Kennebec Co., Maine, Nov. 21, 1812; came to Ill., to Tazewell Co., in Dec., 1836, and to this Co. in March, 1837; has remained here ever since, and is one of the oldest settlers; married Miss Sarah Ashby; she was born in Canada, Sept. 20, 1823; they were married in Jan., 1840; have seven children living: Angeline, John W., Franklin, George, Orrin, Minnie, and Alice; Mr. F. is Trustee of the M. E. Church at Savanna, and has been for about ten years.

Savanna; born in Switzerland, Nov. 26, 1830; came to the U. S. and to N. Y. in 1853; to this Co. in 1856; carried the U. S. mail between Savanna and Freeport two years; married Miss Caroline Washmund, Aug. 31, 1858; she was born in Mecklenburg, Germany, July 24, 1841; have two daughters: Mary and Clarabell.

Gilbert B. H. clerk; Savanna.

Gilbert L. laborer; Savanna. Gorman M. L. railroad engineer; Savanna. Grayless James, laborer; Savanna.

Proprietor of Savanna Times; Savanna; born in Penobscot Co., Me., May 3, 1822; came West in 1851, and located in Shakopie, Minn.; remained there until 1863, and then removed to Davenport, Iowa; removed to Racine, Wis., in 1865, and remained there until 1867; then came to Savanna; he took charge of the Times in 1875; has been Justice of the Peace and School Director about six years; in 1846, he married Miss Frances J. Foss; she is a native of N. H., born Aug. 13, 1824; they have five sons and one daughter: Frederick W., Henry H., Ada E., Oliver W., Frank S. and Edward P.

Greenleaf O. W. printer; Savanna. Griffiths G. foreman R. R. car shops; Savanna. Groath C. farmer; Sec. 3; P. O. Savanna. Gunn L. laborer; Savanna.

Gunther Matt, stone-mason; Savanna.

# HAAS GEORGE, Sr., gardener; Savanna.

HAAS GEO. Furniture Dealer; Savanna; born in Lehigh Co., Pa., Nov. 13, 1832; he came to Jo Daviess Co., Ill., in 1843, and to this Co. in 1865; has been in the furniture business here for the past 12 years; his wife's maiden name was Phæbe A. Miller; she was born in Jo Daviess Co., Ill., July 19, 1846; they were married July 19, 1865; he has two children by former marriage, and three children by present marriage.

Hall Fred, laborer; Savanna. Hall J. H. laborer; Savanna. Hammond John, school teacher; Savanna.

Hammond John, school teacher; Savanna.

HAMMOND ROBERT, Farmer; Sec. 36; P. O. Savanna; born in Monaghan Co., Ireland, in 1815; came to the U. S. and to St. Louis in the Fall of 1848; remained there until the Spring of 1849, and then removed to Galena, Ill., and to this Co. in 1861; he owns 648 acres, valued at \$16,200; he married Miss Sarah McKnight, Sept. 7, 1848; she was born in the same Co., in 1827; they have six sons and one daughter: John, born July 29, 1849; Robert, May 6, 1852; Emily, Oct. 12, —; Alexander, Dec. 19, 1857; William, March 6, 1859; David, June 26, 1861; Albert, June 17, 1865. Hammond R., Jr.; farm; S. 36; P.O.Savanna. Harkerson Geo. farmer; P. O. Savanna. Harkins Patrick, railroad laborer; Savanna.

Hartsaugh Henry, teamster; Savanna. Hartsaugh Joseph, teamster; Savanna.

Hartsaugh William, teamster; Savanna.

Hatfield A. D. farmer; Sec. 11; P.O.Savanna. Hatfield F. farmer; Sec. 11; P. O. Savanna. Hefflebower S. railroad laborer; Savanna. Hibbard R., W. U. tel. operator; Savanna. Hicks H. C. plasterer; Savanna. Hicks Seth, plasterer; Savanna. Hoffman A. laborer; Savanna. Hoffman Charles, laborer; Savanna. Holland A. merchant's clerk; Savanna. Holland B. J. merchant; Savanna. Holland B. J. merchant; Savanna.

HOWE C. L. Merchant; P. O. Savanna. Hubble Calvin, quarryman; Savanna. Hubble James, renter; Savanna. Hullet John, laborer; Savanna. Hushmiller George P. farmer; P. O. Savanna.

DEN WILLIAM H. farmer; Sec. 26; P. O. Savanna.

P. O. Savanna; born in London Co., Va., Jan. 19, 1824; came to this state, to Hancock Co., in 1846; to this Co. in August, 1848; owns 176 acres, valued at \$4,300; married Miss Sarah Bostwick, who was born in Orleans Co., N. Y., May 29, 1828; they were married March 27, 1847; have a family of six children, two sons and four daughters: Julia V., Leona I., William V. Louella, Minnie G. and Douglass.

TENKS F. M. merchant; Savanna.

Jenks Thomas, farmer; P. O. Savanna.

JENKS W. L. B. Farmer; Sec. 11; P. O. Savanna; born in Beverly, Randolph Co., Va., Aug. 13, 1815; he came to this state and to Rock Island in Dec., 1836, and to this Co. in 1838; is one of the oldest settlers; kept tavern from that time until 1850; in 1852 he commenced steamboating on the Mississippi River, which he continued at, off and on, until 1861; owns 735 acres of land in this township, valued at \$26,600; has been married three times; has 6 children: Alonzo, Salenna, William, Thomas, Brown and George; he was the first county treasurer of this Co., and was postmaster under Taylor's administration.

Jensen S. railroad laborer; Savanna. Johnson G. W. physician; Savanna. Jordan N. W. railroad fireman; Savanna.

KELLER CHARLES F. brewer; Savanna.

KEARNEY FRANK, Farmer; Sec. 14; P. O. Savanna; born in Jo Daviess Co., Ill., March 16, 1844; came to this Co. in 1858; owns 228 acres, valued at \$6,840; married Miss Helen Gray, who was born in N. Y., March 18, 1842; they were married in May, 1866; have five children, Myrtle, Reuben H., Nellie, May and Franklin; was school director one term, and is

now road commissioner; he served three years in late Rebellion, in Co. C, 92d I.V. I.

KELLER JOS. Proprietor Eagle Brewery; Savanna; born in Prussia, Germany, in 1812; came to the U. S. in 1842; his brewery was started in 1868; he manufactures about 2,000 barrels of beer per year; he ships his beer principally to Mt. Carroll, Shannon, Lanark, Thompson, Hanover, Elizabeth, and a considerable amount to Iowa.

Keller Lewis, laborer; Savanna.

Kellogg A. farmer; Sec. 35; P. O. Savanna. Kellogg Charles, druggist; Savanna.

Kellogg F. E. farmer; Sec. 35; P.O. Savanna. Kellogg G. W. farmer; Sec. 25; P.O.Savanna. Kelly Thomas, laborer; Savanna.

Kitching W. miller, Savanna Mills; Savanna.

## T AW THOMAS, Savanna.

LAW WM. B. Proprietor Blue Glass Billiard Hall; Savanna; born in the Co. Fermanaugh, Ireland; came to the U.S. and to this Co. in 1869; married Miss Sarah J. Law; she was born in this Co.; they were married in Feb., 1871; they have one son, William George, born Nov. 25, 1871.

LAW W. T. Merchant; Savanna; born in Carroll Co., Ill., Sept. 12, 1848; has been engaged in the grocery business here for the past 7 years; married Miss Elizabeth E. Irwin, Sept. 14, 1871; she was born July 12, 1852; have three children, two sons and one daughter: Irwin H., Annie, and baby not yet named.

Lawson John, merchant tailor; Savanna. Lines John, railroad engineer; Savanna. Lister Jos. sewing machine agent; Savanna. Lister Morris, blacksmith; Savanna. Longway Julius, laborer; Savanna.

Loop W. F. farmer; P. O. Savanna. Loops Edward, railroad laborer; Savanna.

LORD GEORGE W. Farmer; Sec. 11; P.O. Savanna; born in Savanna Tp., Sept. 9, 1845; his father, Nathan K., came to Savanna, Oct. 15, 1835; he entered the land they now live on, and was driven twice from Savanna to Galena by Indians, and always lived here until his death, which occurred Oct. 22, 1875; born in Crawford Co., Pa., and came out on the first boat ever run on the Eric Canal; George W. served eight months in the late Rebellion, in Co. D, 153d I. V. I.; he married Cordelia M. Humphrey, Nov. 4, 1869; they have four sons: Charles, born Aug. 25, 1870; John, July 31, 1872; William H., Sept. 28, 1874; George W., Jr., Sept. 4, 1876.

Lord Wm. farmer; Sec. 11; P. O. Savanna. Lucas Wm. railroad laborer; Savanna. Lyttle J. G. jeweler; Savanna. MCCRACKEN J. M. B. steamboat captain; Savanna.

McGrail Jos. railroad machinist; Savanna. McGrath Jno. railroad switchman; Savanna. McRae Daniel, teamster; Savanna.

McRae John, barber; Savanna.

McRae Wm. railroad car repairer; Savanna.

Maberly E. H. painter; Savanna.

Machen George N. merchant; Savanna. Machen Wm. farmer; P. O. Savanna.

Mahood Geo. school teacher and town officer; Savanna.

Manning George, bar-tender; Savanna. Markey Peter, railroad switchman; Savanna. Markwell S.A. railroad car repairer; Savanna.

MASTIN GEO. C. Principal of High School; Savanna.

Meares Owen, laborer; Savanna. Meares P. H. blacksmith; Savanna. Mears Thomas, laborer; Savanna.

MERRILL J. W. Attorney at Law; Savanna.

Michael Martin, fisherman; Savanna.

Miller Conrad, farmer; P. O. Savanna.

Miller George E. physician; Savanna.

Mitchel W. M. fisherman; Savanna.

Mogan Anthony, railroad laborer; Savanna.

Mogan Daniel M. fisherman; Savanna.

Monetay Chris. fisherman; Savanna.

Moorehead Stuart, renter; Savanna.

MORSE CHAS. Proprietor Sash and Blind Factory; Savanna; born in Broom Co., N. Y., June 9, 1851; came to this Co. in May, 1873; married Miss Amanda Daniel; she was born in the town of Stockton, Jo Daviess Co., Ill., Nov. 12, 1852; they were married March 22, 1876; has one son, De Forrest, born Jan. 22, 1877.

Morse Russel, lumberman; Savanna.
Mullen Patrick, railroad laborer; Savanna.
Mullen Wm. railroad laborer; Savanna.
Myers Godfrey, Savanna.
Myers Smith, farmer; Sec. 12; P. O. Savanna.

( )MAN H. merchant; Savanna.

ORR JOHN, Police Magistrate; Savanna; born in Franklin Co., Mass., Feb. 27, 1814; came to this town and Co. in Oct., 1836, and is one of the oldest settlers now living; married Miss Susan Bennet; she was born in Franklin Co., Vt., in Sept., 1816; they were married in Feb., 1835, at her home in Vt.; they have no family; lost one daughter.

Osborn James, harness maker; Savanna. Owen C. H. car inspector; Savanna.

Owens Nelson, railroad fireman; Savanna.

PATTERSON SAMUEL, laborer; Savanna.

Pease M. S. carpenter; Savanna.

Pease W. S. carpenter; Savanna. Pulford B. druggist; Savanna.

Pulford Charles, merchant; Savanna.

Pulford Jas. railroad car repairer; Savanna. Pulford Jerry, railroad laborer; Savanna.

Pulford Sam'l, steamboat engineer; Savanna.

UINN PATRICK, railroad laborer; Savanna.

# R AE JOHN, farmer; P. O. Savanna.

Ramond Moses, Jr., laborer; Savanna. Ramond Moses, Sr., laborer; Savanna. Raymond Joseph, laborer; Savanna. Reaugh Alfred, blacksmith; Savanna. Redig Jacob, shoemaker; Savanna.

Rhodes H. C. lumberman; Savanna.

RHODES CAPTAIN J. B.; Savanna; born in Columbus Co., O., in Nov., 1817; came to Savanna in July, 1841, where he first engaged as a clerk in the store of J. W. White, with whom he remained seventeen months and a half, or until about March 1, 1843; then engaged in the sheep trade—going to Ohio and bringing out a large drove; after disposing of his sheep interest, upon which he made a reasonably fair profit, he re-engaged as a clerk for eight months, with White's successor in business, and then became a partner; the partnership continued one year, when Captain Rhodes bought out the interests of his partners and became sole proprietor for six years; selling out at the end of that time, he remained out of business two years, and then formed a partnership with W. L. B. Jinks, with whom he remained in business until 1852, when he sold out and engaged in steamboating, buying an interest in the steamboat "Martha No. 2," and has remained in that business ever since; during these years, Captain Rhodes was called twice to serve the people of the Co. in an official capacity, being elected Sheriff in 1846, and again in 1848; since his settlement here in 1841, he has been closely identified with the interests of the town of his home and the Co. at large; in March, 1846, married Miss Mary Jane Pierce, the first white child born in the territory now embraced in Carroll Co., who was born in the old Indian council house; Mrs. Rhodes died Nov. 14, 1877.

#### RHODES WM. P. Lumber Dealer; Savanna.

Richardson Robert, blacksmith; Savanna. Rickard J. railroad engineer; Savanna. Ritchey William, laborer; Savanna. Robinson J. R. steamboat clerk; Savanna.

Rodee I. M. railroad carpenter; Savanna, Rourke Jerry, railroad laborer; Savanna.

Runyan Joseph, laborer and boarding-house proprietor; Savanna.

Russell Charles, laborer; Savanna.

#### CARTWELL HOMER, farmer; Sec. 12: P. O. Savanna.

Sattler Peter, carpenter; Savanna. Sattler William, laborer; Savanna.

School Fred, retired merchant; Savanna.

Shadle Levi, laborer; Savanna.

SHEPARD MARTIN, Farmer; Sec. 36; P.O. Savanna; born in the Town of Butler, Wayne Co., N.Y., Feb. 23, 1835; came to Carroll Co., in July, 1848; owns 600 acres: manufactured 2,500 gallons of molasses this Fall; married Miss Adelia J. Bennett, May 10, 1854; she was born in Essex Co., Vt., June 12, 1835; they have four sons and four daughters: Addie R., born Feb. 15, 1857; Sheron, Jan. 27, 1859; John E., Aug. 28, 1861; Martin, Dec. 15, 1863; U. Grant, Oct. 20, 1866; Annie L., Aug. 25, 1869; Beulah B., Dec. 9, 1874; Adelia J., May 18, 1877.

Shay John, carpenter; Savanna.

Sinclair Edward, carpenter, Savanna.

Smith D. C. merchant's clerk; Savanna.

Smith Frank, fisherman; Savanna.

Smith James R. fisherman; Savanna.

Smith John, farmer; P. O. Savanna.

Smith W. C. laborer; Savanna.

Smith W. F. carpenter; Savanna.

Smith W. H. carpenter; Savanna.

TEBLER NICHOLAS, Saloon and Billiard Hall; Savanna; born in STEBLER Switzerland; came to the U.S. and to New Orleans in 1849; to this Co. in July, 1852; has been married twice; his present wife was Lyda Kehl; she was born in Potts-ville, Pa., March 17, 1841; they were married in Oct., 1868.

STEDMAN ALBERT, Farmer; Sec. 14; P.O. Savanna; born in Jefferson Co., N.Y., March 17, 1811; came to Oneco, Stephenson Co., Ill., in the Fall of 1839, and to this Co., in May, 1845; is one of the oldest settlers; owns 352 acres, valued at \$8,800; married Miss Jane Buchanan, who was born in Ontario, Co., N.Y., May 21, 1816; they were married in Nov., 1834; have nine children, four sons and five daughters: Franklin, Caroline, Adaline, Louisa, Hattic, George, Emma, Ira and Lincoln.

STEDMAN FRANK, Town Clerk and Clerk in the W. U. R. R. Freight Office; Savanna; born in Ontario Co., N. Y., Oct. 30, 1835; came to Oneco, Stephenson Co., Ill., in 1846; married Miss Mary Sargent, in 1862; she was born in this Co.;

have two sons: Harry and Kleber; lost one daughter, Rosa.

St. John S. S. saloon keeper; Savanna.
Stemmer James H., R. R. painter; Savanna.
Stoddard G. H. merchant and P.M; Savanna.
Stransky A. J. machinist; Savanna.

STRANSKY JOHN A. Wagon-making, Blacksmithing and Repairing, Savanna; born in Bohemia, March 23, 1841; came to the U. S. and to Racine, Wis., in Nov., 1854, and to this Co., April 28, 1865; has been in business here ever since; married Miss Margaret Krodell, Nov. 11, 1872; she was born in Jo Daviess Co., Ill., they have two children, twins: Julia I and Annie M.

Stube John, saloon keeper; Savanna.

TAYLOR L. J. constable; Savanna.

Taylor Pliney, butcher; Savanna. Thain Kasper, wagon maker; Savanna. Troutman Jacob.

Trusinger Ulrich, laborer; Savanna. Turner Cal. laborer; Savanna.

UNYER JOSEPH, laborer; Savanna.

Upchurch R. L. painter; Savanna.

VANBETTER A. C. steamboat engineer;

Vanbetter Geo. steamboat engineer; Savanna. Versity Jacob, R. R. laborer; Savanna.

WEBER J. G. wagon maker; Savanna.

Westbrook L. H. merchant; Savanna. Whitten George, farmer; Savanna. Whitty Michael, laborer; Savanna. Wilder R. L. laborer; Savanna. Wilder W. laborer; Savanna. Williams William, farmer; Savanna. Withart Joseph F. butcher; Savanna. Wood Jerry, banker; Savanna.

Savanna; born in Montgomery, Orange Co., N.Y., Feb. 1, 1815; commenced the study of medicine when about 18 years of age, with Dr. Eager, of Montgomery, N.Y., and graduated at the age of 21, at Jefferson Medical College, of Philadelphia; left N.Y. in Sept., 1836, and located at Joliet, Will Co., Ill., where he remained one year, and then came here, and has made Savanna his home ever since; in 1842, he married Miss Emma Eddowes, a native of Pa.

Woodruff I. S. proprietor Woodruff House; Savanna. Wooster Jacob, saloon keeper; Savanna.



### WYSOX TOWNSHIP.

ALBERTS CORNELIUS, laborer; Sec. 23; P. O. Milledgeville.

ALDRICH MRS. LUCIA A. Sec. 1; P. O. Elkhorn Grove; born in Hartford Co., Conn., Nov. 27, 1817; she married Nelson Aldrich, from Douglass, Mass., Aug. 1, 1849; he was born Feb. 9, 1819; they came to Carroll Co. in 1863; engaged in farming; he died March 16, 1865; Mrs. Aldrich owns farm of eightythree acres; Tilson Aldrich, brother of Nelson, was an early settler in this Co., and is now doing business in Polo.

Akey Peter.

Ankney Wilber, laborer; P.O. Milledgeville.

ATHERTON DANIEL V. Farmer; Sec. 35; P. O. Milledgeville; born Steuben Co., N. Y.. March 14, 1846; came to this Co. with bis parents when six years of age, in 1851; came by wagon most of the way, and arrived in Nov., 1851; lived in Town of Woodland many years; owns farm of forty acres; was in the army, Co. D, 153d I. V. I.; married Louise Taylor, from N. Y. State, in Feb., 1869.

BARTHELL HARMON, farmer; P. O. Milledgeville.

Barthell W. farm; S. 24; P. O. Milledgeville. BELDING LEMUEL C. Farmer; Sec. 27; P. O. Milledgeville; born Brad-ford Co., Penn., Nov. 19, 1817; came to Carroll Co., April, 1850, over twenty-seven years ago; not much improvement here then; he has sold good winter wheat for thirty-five cents per bushel; bought a barrel of pork, 200 pounds, for \$1.50 the Fall before his family came out; has bought corn for ten cents per bushel; he owns 320 acres of land; he taught music some years; has held office of Supervisor four years; has been Road Commissioner many years; also held school offices; married Miss Lycena Seymour, from Bradford Co., Penn., Oct., 1840; they have two children: Mrs. Elizabeth M. Stevens (now of Iowa), Mrs. Harriet S. Fryer (now of California); they have lost one daughter, Phebe M. Fletcher.

PELL CHARLES, Farmer; Sec. 2; P. O. Elkhorn Grove; born Orange Co., N. Y., Sept. 21, 1823; lived there thirty-five years; mason, plasterer and bricklayer by trade: came to Carroll Co., 1858, and engaged in farming; owns 120 acres land; has held offices of Justice of the Peace and School Trustee; married Miss Marietta Smith, from Seneca Co., N. Y., Jan. 20, 1852; they have four children: May, Ella, Walter and Charles E.

Bellows M. N.

Bennett C. farm; S. 3; P. O. Elkhorn Grove.

BENNETT WILLIAM L. Farmer; Sec. 3; P. O. Elkhorn Grove; born in Conn., March 20, 1841; lived there sixteen years; came to Carroll Co., 1857; engaged in farming; rents his brother's farm, 135 acres; married Sarah E. Taylor, March 1, 1875; she was from Blair Co., Penn., and born Feb. 16, 1849; they have one child, Carrie M. Bennett, born May 21, 1877.

Bently John, laborer; Milledgeville. Bidlack Evans, grocer; Milledgeville.

PIGBEF ELLJAH, Farmer; Sec. 32; P. O. Milledgeville; born in Virginia, April 11, 1811; moved to Ohio, and lived there forty-eight years; came to Carroll Co. in 1860, and engaged in farming; owns one hundred acres of land; married Rosina Johnson, from Ohio, December, 1835; has eight children: Columbus, Albert, James, Burr, Ann, Lydia, Louisa, Amanda.

Bigby B. farmer; Sec. 32; P.O.Milledgeville. Bigby J. farmer; Sec. 32; P.O. Milledgeville. Blough Philip, renter; Sec. 6; P. O. Lanark.

BRAND A. Farmer; Sec. 8; P. O. Milledgeville; born in England, sixty miles north of London, Dec. 25, 1821; lived there about thirty years; engaged in farming; had charge of large estate there for many years; came to America in 1855, and has lived in this Co. twenty-two years, engaged in farming; owns 270 acres of land; married Sophia Harlock, from England, in 1846; they have four children: Rosewell, Louisa, James Curtis, Lee Ella Belle; have lost five children: John A., Ann E., Frances E., Herbert, Laura.

Brand R. farmer; Sec. 17; P.O. Milledgeville.

BROWN B. FRANK, Farmer; Sec. 2; P.O. Elkhorn Grove; born in Bradford Co., Penn., Oct. 2, 1836; lived there twenty years, and came to Carroll Co. in 1856; has lived here twenty-one years; engaged in farming; owns 136 acres of land; married Miss Jennie Graham, May 31, 1864; she was born in Nova Scotia, and came to this Co. with her parents, who were early settlers; they have two children: Edith Levina, born Nov. 17, 1865; Orville Ernest, Oct. 24, 1874.

BROWN J. D. Butcher and Stock Business, Milledgeville; born in Washington Co., Md., Aug. 7, 1820; came to Indiana at the age of seven years; lived there about twenty-eight years; prepared himself for the ministry, and commenced preaching in the M. E. Church in 1851; came to Carroll Co. in 1855; preached in Lanark some time; moved to Ogle Co. for some years, then returned to this Co.;

married Miss Jane B. Stilwell, from Madison Co., Ala., in 1842; they have nine children, six sons and three daughters: William H., John C., Charles E., Phebe E., Jane M., Samuel L., Robert C., Alice C., Seward L.; his son, William H. Brown, was in the army, 15th Regt. I. V. I., Co. K; then re-enlisted in 92d Regt. I. V. I.

Brown J.C. studying medicine; Milledgeville. Brown O. farmer; Sec.2; P.O. Elkhorn Grove. BrownW. farmer; Sec.2; P.O.Elkhorn Grove. Brown William E.

Bosworth G. farm; Sec. 11; P.O. Milledgeville. Broyles David.

Buck J. W. wagon maker; Milledgeville.

BULL ABNER, Carpenter, Joiner and Cabinet Maker; Sec. 13; P. O. Milledge-ville; born in Danby, Vt., May 7, 1827; moved to York State; came to this state, to Whiteside Co. in 1845; lived there twelve years, and came to Carroll Co. in 1857; has worked his trade here twenty years; enlisted in 55th Regt. l. V. I.; married Julia Dodd, daughter of Dr. Dodd, one of the early settlers; they have four children: Emeline, Annie, Frank, Anson.

Buntly, N. H., farm; Sec 35; P. O. Milledgeville.

**BUSELL. D. C.** Farmer, Sec. 14; P. O. Milledgeville; born in Carroll Co., New Hampshire, June 20, 1837; lived there 18 years; came to Lee Co., Ill., in 1855, and came to Carroll Co., Ill., in 1856, with his parents; engaged in farming and stock raising; has 200 acres land; has held office School Treasurer some years, and also represents this town in Board Supervisors, Carroll Co; married Miss Gertrude Taylor, from Bradford Co., Penn., Feb. 7, 1870; they have two children: Ella A., born April 15, 1872, Emeline, Dec. 6, 1875. James L. Busell, father of above, was born N. H. and came to this Co., 1856; died March, 1857; his widow is living with her son, their only child living.

BUSHMAN DAVID, Farmer; Sec. 27; P. O. Milledgeville; born in Cayuga Co., N. Y., in Dec., 1799; lived there 44 years, and came with his family, by wagon, to Carroll Co., being four weeks on the way, and arrived in July, 1843; one of the early settlers; entered land from government; went to farming; has carted grain to Chicago, and has sold wheat for 25 cents a bushel, and corn for 121/2 cents; owns 144 acres land; married Miss Eve Spangler, from N. Y., in 1820; they have six children: Margaret, Henry, Isaac, Joseph, Daniel (was in army, Co. L, 17th I. V. C.), David (was in army, Co. G, 142d I. V. I.)

Bushman D. H. farmer; Sec. 27; P. O. Milledgeville.

Bushman I. E. village Milledgeville.

Bushnell G.W. farmer; Sec. 34; P. O. Milledgeville.

Bushnell W. H. elerk; Milledgeville.

AMPBELL RANDOLPH, school teach-✓ er; Milledgeville.

CANTRALL Y. M. Farmer; Sec. 15; P. O. Milledgeville; born Lee Co., Ill., June 30, 1842, and lived there 12 years, and came to Carroll Co., 1855, and has lived here 22 years; is engaged in farming, stock raising; owns 160 acres land; married Miss Emeline Busell, from Carroll Co., New Hampshire, in 1865; she died Sept., 1875; married Miss Emma Hubbard, from this state, March 6, 1877.

Chaffe Volney, farmer; Sec. 28; P. O. Mil-

ledgeville.

CHEESEMANIE. S. Farmer; Sec. 22; P. O. Milledgeville; born England, 30 miles from London, Nov. 3, 1850, and came to this country, 1858; came to Cheeseman's Grove same year, and has lived here about 20 years; is engaged in farming; rents farm of 147 acres from I. Brand; married Miss Leffie Brand of this Co., daughter of Isaac Brand, Sept. 5, 1876.

Cheeseman Herbert, farmer; Sec. 28; P. O. Milledgeville.

CHEESEMAN ROBERT, Farmer; Sec. 29; P. O. Milledgeville; born Co. East Kent, England, March 5, 1818; lived there 40 years; was engaged in milling trade some years; came to this country in 1858, and came to Carroll Co. same year; engaged in farming and stock raising; owns 160 acres land; married Miss Susan Ingram, from East Kent, England, Dec. 7, 1839; they have 9 children: Herbert, Annie, Edwin, Maria, Emily, Susan, Geo. W., Aurelia, Nellie; lost 2 children; one son in England; one daughter here.

CHITTY J. M. Farmer; Sec. 31; P. O. Coleto, Whiteside Co; born Lawrence Co., Ind., Nov. 4, 1827; lived there 28 years; came to Carroll Co., 1855; he educated himself entirely after becoming of age; experienced religion in March and was licensed to preach in April; when 30 years of age read theology and passed examination; has preached 12 years in four states; itinerant preacher; he went 300 miles to preach a funeral sermon, in 1862; 80 acres land; married Eliza Selby, from Ind., 1851; she died Aug. 2, 1861; had two children; married Jerusha Brewer, from Ind., July 19, 1862; she has seven children; the two youngest are attending college in Iowa.

CHISHOLMEJNO. Farmer; Sec. 5; P. O. Lanark; born in Scotland, Dec. 24, 1819; learned trade of mason and stone cutter; lived there 31 years, and came to America in 1850; worked in Brooklyn Navy Yard, and lived in Va. four years; came to Carroll Co., and was in employ of I. C. R. R., building bridge at Dixon, also



Forand J. Sessions

CARROLL COUNTY HERALD
MTCARROLL



in building the turn table and round house of the R. R. Co. at Amboy; laid the foundation of many of the buildings in that city; entered 640 acres of land from government, the whole of Sec. 5, on which he now lives; he has three brothers living in Scotland.

Clemments E. L.

Coe J. A. harness maker; Milledgeville.

COE J. F. Farmer; Sec. 31; P. O. Milledgeville; born in Monroe Co., N. Y., June 23, 1819; lived there until 19 years of age, when he came to Ill., to Lee Co.; came to Whiteside Co. in 1839, being one of the earliest settlers there, and was prominently identified with the early settlement and growth of that Co.; took an active part in politics, and in all leading interests tending to the improvement and development of the Co.; has held offices of Supervisor, Road Commissioner, Collector and school offices; came to this Co. in 1875; is engaged in farm and dairy business; makes a large amount of butter, which commands the highest market price; owns 320 acres land; married Miss Eliza E. Clark, Nov. 10, 1842; she died Oct. 5, 1859; they had four children; lost them all; married Miss Sarah L. Murray, from Wayne Co., N. Y., March 30, 1862; they have five children: Clarence C., Arthur E., Orpha A., Willie A., Lyle J.

Compton Ira, blacksmith; Milledgeville. Conard Daniel, laborer; Milledgeville.

CORTRIGHT O. A. Farmer; Sec. 25; P. O. Milledgevi'le; born in Luzerne Co., Pa., Dec. 25, 1844; lived there 25 years; came to Ill. in 1869; lived in Lee Co. several years; came to Carroll Co. and engaged in farming and stock raising; rents farm of 425 acres; married Miss Cora F. Casselberry, from Luzerne Co., Pa., Dec. 28, 1871; they have four children: Osborne W., Julia A., Jessie C. and Geneva L.

Croizer John.

Cronch S. farm; Sec. 31; P.O. Milledgeville. Cronch S. B. farm; S.34; P.O. Milledgeville. Cronch W. farm; Sec. 34; P.O. Milledgeville. Curtis W. D. farmer; Sec. 4; P. O. Lanark.

DAILEY THOMAS, laborer; P.O. Milledgeville.

P. O. Elkhorn Grove; born in Worthington, Ohio, Oct. 19, 1816; lived there 22 years, and came to this Co. by wagon, in Dec., 1838; settled on Plum River; married Alvah Dains, from Cortland Co., N. Y., March 13, 1839; he came to this Co. in 1835; bought claim, and entered land from government—the farm where they now live; used to cart grain to Chicago; took one load, and only had 15 cents left after paying expenses; held office of Deputy Sheriff of this Co. two years, also Postmas-

ter four years; died in Sept., 1 Mrs. Dains has husked corn night when the wolves were all around her; she owns 127 acres land; has four children living: William, Eliza, Florence and Mary; lost two sons; Wm. A. Dains was born here March 5, 1840; has lived here since, except two years in Neb.; married Mahala R. Hoover, from Luzerne Co., Pa., April 25, 1868; she died in Sept., 1872; has two children: Lilly May and Nellie Viola.

Davis Isaac, Milledgeville.

Sec. 10; P. O. Milledgeville; born in Bradford Co., Pa., April 7, 1823; lived there 30 years, and came to Carroll Co. in 1853; came with mule team, and was about three weeks coming; engaged in farming; has sold wheat for 36 cents a bushel; gave 30 bushels of corn for one hive of bees; has held office of Road Commissioner, also school offices, owns 95 acres land; married Miss Julia Dewey, from Chenango Co., N. Y., in Sept., 1849; they have two adopted children; Anna Ellen and Henry W.

Deyo H. P. hog buyer; Milledgeville.
Dilley G. A. farm; S.10; P.O. Milledgeville.
Dyer Arthur, Sec. 18; P. O. Milledgeville.
Dyer Chas. farmer; Sec. 7; P. O. Lanark.
Dyer Chas. S. farmer; Sec. 7; P. O. Lanark.

EASTERBROOKS SILAS, farmer; Sec. 11; P. O. Milledgeville.

FASTEBROOKS DECATUR. Farmer; Sec. 10; P.O. Milledgeville; born in Bradford Co., Pa., Aug. 17, 1813; lived there and in N. Y. State until 1835; came to DeKalb Co. in 1835; one of the earliest settlers in that Co.; went to Cal. in 1852; remained five years; was in army, 127th I. V. I., Co. F; was through siege of Vicksburg, and many other battles; also served in Invalid Corps; married Mary Wood, from Vt., Jan. 3, 1839; she died in 1845; married Mrs. Mary A. Eastabrooks, Nov. 14, 1867; she was born in Ohio; came to this Co. in 1845; one of the early settlers.

EASTEBROOKS A. G. Farmer; Sec. 14; P.O. Milledgeville; born in Bradford Co., Pa., Nov. 9, 1820; at the age of 18, came with his father's family, by wagon, to DeKalb Co., leaving Bradford Co. Oct. 5, 1838; reached DeKalb Co. Nov. 10; they forded the Ohio River at Wheeling, and every stream on the way; came to Elkhorn Grove in the Winter of 1839; one of the early settlers; engaged in farming; has carted grain to Chicago; sold wheat for 50 cents a bushel; sold wheat at Carroll for 35 cents, store pay; owns 160 acres land has held offices of Town Collector, School Trustee, and Constable; married Ellen Wheeler, daughter of Rollm Wheeler, an early settler and formerly Sheriff of this Co.; she died in 1850; had

three children: Annis, Abel and Rollin; married Jane Kellogg, from N. Y. State, in 1852; have seven children: Silas, Jeannette, Ida, Chauncey, John, May, Elmer; lost one in infancy; Abel was in army, in three-months' service.

EASTABROOKS LEVI F. Farmer; Sec. 11; P. O. Milledgeville; born in Bradford Co., Pa., Aug. 6, 1822; lived there 16 years; came to DeKalb Co., Ill., in 1838; came, with his parents, by team and was 32 days on the way; the family came to Carroll Co. in 1839, but the subject of this sketch, on account of sickness, was prevented from coming until 1840; were among the earliest settlers in this part of the Co.; every thing was wild, and no improvements made; bought the home farm, where he now lives, 160 acres and 10 acres of timber, for \$800; used to cart grain to Chicago with ox team; was two weeks making trip; sold wheat there for 50 cents a bushel; has sold wheat at Mt. Carroll for 25 cents a bushel; owns 630 acres land; has represented this town in Board of Supervisors several terms; also held school offices; married Miss Mary Inman, from Luzerne Co., Pa., Jan. 1, 1860; they have eight children: Geo. W., born Dec. 5, 1860; Montravill F., Dec. 8, 1862; Hattie F., Dec. 16, 1864; Carrie B., Dec. 6, 1865; Allie B., July 4, 1867; Edna C., Sept. 3, 1868; Ruth G. V., May 31, 1870; Mollie R., May 26, 1873.

EASTABROOKS N. C. Farmer; Sec. 23; P.O. Milledgeville; born in Bradford Co., Pa., Dec. 13, 1828; lived there 10 years, and came to DeKalb Co., Ill., in 1838, and to Carroll Co. in 1839; is one of the early settlers; only few here now that were here when he came; owns 130 acres land; used to haul grain to Chicago, and has sold wheat for 35 cents a bushel; has seen corn sell for 8 cents a bushel, in 1859; his mother, Mrs. Dorcas Eastabrooks, is living with him; she was born Aug. 9, 1792, and is over 85 years of age; his father died Oct. 8, 1844.

Eastarbrooks W. T. farmer; Sec. 14; P. O. Milledgeville.

FAULKNER GEO. farmer; Sec. 28; P.O. Milledgeville.

Fearheller J. farmer; Sec. 18; P. O. Milledgeville.

PIKE DANIEL, Farmer; Sec. 16; P. O. Milledgeville; born Somerset Co., Pa., May 3, 1831; lived there about 38 years; came to Ill., to Carroll Co., with his family, April 29, 1869; engaged in farming and stock raising; owns 120 acres land; married Catharine Ann Umble, from Fayette Co., Pa., April 20, 1851; they have nine children: Elias D., Daniel, Sallie, Ida E., Silas M., Catharine Ann, Amanda, Harvey E., Mary.

FIKE ELIAS D. Farmer; Sec. 21; P. O. Milledgeville; born Somerset Co., Pa., July 1, 1852; lived there 17 years, and came to Carroll Co. with parents, April 29, 1869; engaged in farming and stock raising—owns 223 acres land; married Miss Lizzie Lichty, from Somerset Co., Pa., July 6, 1873; they have one daughter, born Aug. 8, 1877. Mrs. Mary Lichty was born Somerset Co., Pa., and she married Solomon Lichty, from same place, Oct. 10, 1844; they came to this Co., 1856; he died Feb. 10, 1866; they had seven children, five sons and two daughters.

Fike Jacob.

FIKE JOSEPH J. Farmer; Sec. 15; P. O. Milledgeville; born Somerset Co., Pa., July 23, 1833; lived there 36 years; engaged in farming; came to Ill., to Carroll Co., 1869, and engaged in farming and stock raising; owns 247 acres of land; married Miss Susan Miller, from Somerset Co., Pa., Jan., 1857; they have seven children: Albert, Marzellus, Lydia, Anna, John, Cora, Emma; lost one child in infancy.

PIKE SAMUEL J. Farmer; Sec. 10; P. O. Milledgeville; born Somerset Co., Pa., Jan. 20, 1820; lived there 50 years; engaged in farming; came to Carroll Co. March 18, 1870, and engaged in farming and stock raising; owns 280 acres land; married Miss Caroline Miller, from Somerset Co., Pa., April 14, 1844; they have eight children: Susan, Emma, William, Elias, Mary, Ellen, Jacob, Sarah. Jacob S. Fike married Miss Emma Blough, of Lanark, Dec. 29, 1875; they have one son, Charlie.

Fike William, farmer; Sec. 15; P. O. Milledgeville.

Finefrock J. carpenter; Milledgeville.

Fleming H. M. farmer; Sec. 27; P. O. Milledgeville.

FLEMING ROBERT L. Farmer; Sec. 27; P. O. Milledgeville; born Ontario Co., N. Y.; April 5, 1803; lived there 15 years; moved to Ind., lived there 30 years; came by team to Carroll Co., Oct. 5, 1848; being an early settler; engaged in farming; has sold wheat 31c bush., and could not get 10c bush. for corn, 1849; owns farm 75 acres; has held office Town Clerk six years, and is now holding office of Magistrate for third term; married Jane Wilson, from Pa., Aug. 6, 1831; they have seven children; Sarah, Jasper, Margaret, Hugh, Nancy, Robert Bruce, Evaline; lost three daughters.

PLEMING WM. J. Farmer; Sec. 28; P. O. Milledgeville; born Washington Co., Ind., March 4, 1833; lived there 16 years, and came to Carroll Co., 1848, with his parents, who were early settlers; is engaged in farming; owns 80 acres land; has held office Pathmaster; married Lilla L. Johnston, from Canada, Jan. 1, 1861; they have five children: U. Grant, William S., Anna, Clara J., Edmund B.

- FLETCHER BURTON, Farmer; Sec. 12; P. O. Milledgeville; born Bradford Co., Pa., April 1, 1827; lived there 23 years, and came to Carroll Co. in 1850; engaged in teaching school; then bought land and went to farming, teaching during winters; owns 132 acres land; has represented this Town in Board Supervisors; also held office of Assessor; married Aurelia Humphrey, from Hartford Co., Conn., March, 1852; she died Oct. 11, 1877; has four children: Ida J., Myron T., Emma A., Linden B.; lost one daughter in infancy.
  - PLETCHER R. Farmer; Sec. 11; P. O. Elkhorn Grove; born Bradford Co., Penn., Feb. 12, 1825; learned the trade of carpenter and joiner; lived there 25 years; came to Carroll Co., 1852; has lived here 25 years; worked his trade 6 years, and engaged in furming; owns 100 acres land; married Miss Jane Tucker, daughter of Calvin Tucker, one of the earliest settlers of this Co., Jan. 18, 1855; they have two children: Martha E., Mamie M.

Fletcher S. J. farmer; Sec. 12; P. O. Milledgeville.

er; Sec. 10; P. O. Lanark; born Somerset Co., Pa., March 6, 1835; lived in Pa. 30 years; then lived in Ohio 3 years and came to Carroll Co. in 1868, and engaged in farming and stock raising; owns 281 acres land; has held office School Director and Overseer Highways; married Miss Catherine Peck, from Somerset Co., Pa., 1859; she died 1872; 4 children: Calvin, Annie, Samuel, Harriet; lost 1 child; married Susan Peck, from same place, 1872; they have one son, Joseph J.

Frederick G. W. farmer; Sec. 2; P. O. Milledgeville.

FREDERICK ISAAC, Farmer; Sec. 2; P. O. Elkhorn Grove; born Northhampton Co., Pa., May 9, 1806; learned trade of carpenter and builder; came to Carroll Co., Ill., April 19, 1856; bought land and engaged in farming; owns 200 acres land; married Mary Jane Hannes, from Luzerne Co., Pa., Feb. 10, 1835; they have 4 children: Geo. W., Miller Horton, Emily L., Mary E.

Frederick M. H. farmer; Sec. 2; P. O. Mil-

ledgeville.

French Harriss, laborer; Milledgeville.

Friend David.

Friend George.

PRYER DANIEL, Farmer; Sec. 27; P. O. Milledgeville; born Albany Co., New York, Dec. 6, 1837; came to Carroll Co, with his parents, in 1845, and has lived here 32 years; an early settler; engaged in farming and stock raising; owns 200 acres land; married Barbara A. Burgdorf, from New York State, Dec., 1858; they have 5 children: Derrick, Charlie, Ella, Marie,

Maud. His father, John I. Fryer, was born Albany Co., New York, June 8, 1788; came with his family to this Co., 1845; one early settlers; married Hannah Cornelius, from Albany Co., New York; he died, 1873; Mrs. Fryer still lives with her son; there are 4 children living; have lost 2; Maria Wick, Roxy A. Bushman, Daniel, Derrick F.; Derrick F. was in army; was wounded at battle Pittsburg Landing and also in front of Atlanta; was in 19 severe battles and many skirmishes; now lives in California.

GAYLORD H. P. wagon maker; Milledgeville.

GRANT, A. H. Farmer; Sec. 17; P. O. Milledgeville; born Ind., Jan. 20, 1821; lived there 31 years; came to Carroll Co., 1853; has lived here and in Whiteside Co. many years; rents farm of 130 acres of Dr. White, of Lanark; was in army. 75th Regt. I. V. I., Co. B; married Nancy J. Chitty, from Ind., 1855; has 6 hildren: Benjamin, Jennie, Susan, James, Jerusha, Isabel; lost two children.

Grant B. F. farmer; Sec. 20; P. O. Milledgeville.

GREENAWALT J. F. Firm Wolf & Greenawalt, Milledgeville; born Franklin Co., Pa., Jan. 7, 1851; lived there 18 years; then went to Virginia where he lived 6 years; came to this Co. in 1874 and engaged in Dry Goods, Groceries and Clothing business with Mr. T. O. Wolf.

Gregory E. A. farmer; Sec. 32; P. O. Milledgeville.

27; P. O. Milledgeville; born Wyoming Co., New York, April 15, 1838; came to this Co., 1868; married Miss Jane E. Hendrick, from State of New York, April 15, 1863; they have one son, Elmer E., born April 23, 1871.

Griffith E. F. farmer; Sec. 18; P. O. Milledgeville.

Griswold Jonathan, blacksmith; Milledgeville.

GROSSMAN PROF. J. H. Principal Public School, Milledgeville; born Chambersburg, Franklin Co., Pa., Dec. 6, 1842; received part of his education there; came to Ill. and attended State Normal School; also attended Bryant & Stratton's Commercial College; has been engaged in teaching 12 years; came here, 1872; the school has 3 departments—Primary, Grammar and High School; married Miss Nancy Long, from Mifflin Co., Pa., Aug. 1871; they have one son, Nathan Hale, born May 14, 1876.

GROSSMAN D. S. Physician; Milledgeville; born Franklin Co., Pa., Jan. 15, 1840, and was educated there; studied medicine and graduated University Pa., 1877, and came here the present year.

Gunder James, laborer; Milledgeville. Gyger W. F. farmer; Sec. 33; P. O. Mil-

ledgeville.

HANGER H. J. farmer; Sec. 22; P. O. Milledgeville.

Hanger Jacob S. preacher; Sec. 16; P. O. Milledgeville.

Hanna George, farmer; Sec. 30; P. O. Milledgeville.

HANNA GABRIEL, Farmer; Sec. 30; P. O. Milledgeville; born Washington Co., Maryland, Feb. 7, 1827; lived there 27 years; came to Ill., Ogle Co., 1854, and came to Carroll Co., 1862; is engaged in farming; owns 233 acres land; has held office Road Master; married Eliza Ann Furley, from Maryland, Feb., 1848; they have 7 children: Elizabeth, Stephen R., William E., George W., James M., Martin A., John H.

Hanna S. R. farmer; Sec. 30; P. O. Milledgeville.

Hanna William, farmer; Sec. 30; P. O. Milledgeville.

HANAFORD N. P. Farmer; Sec. 6; P. O. Rock Creek; born in Belknap Co., New Hampshire, Oct. 28, 1827; lived there 35 years; engaged in farming and dealing in stock; came to Ill., to Carroll Co., 1862; bought land and engaged in farming; owns 220 acres; held office Justice of the Peace for several years in New Hampshire; has held office of School Director; married Zulena Prescott, from N. H., Aug., 1852; she died April 10, 1872; they had two children: John P., born Sept. 24, 1853, Mrs. Jennie M. Webster.

Hardin Edward.

Harington Cyrus, farmer; Sec. 20; P. O. Milledgeville.

Harington David, farmer; Sec. 20; P. O. Milledgeville.

HART JACOB B. Farmer; Sec. 33; P. O. Milledgeville; born Mich., Sept. 8, 1845; came to Carroll Co., with parents, Dec., 1846; engaged in farming; owns 120 acres; married Miss Sarah Ann Gyger, from Ind., Dec. 7, 1871; they have 2 children: John S., born Jan. 6, 1873, William, Aug. 16, 1875. Jacob Hart, father of above, was born in New York, 1813; married Betsy Clute, from same state, in 1839; they moved to Michigan, and came to this Co. in 1846; were early settlers; they have five children, 2 sons and 3 daughters.

Hart W. farm; Sec. 28; P.O. Milledgeville. Haves Geo. (blind man) Milledgeville.

Haves John, billiard hall; Milledgeville.

HAYES SIMON, Proprietor DeSoto House; Milledgeville; born in the Province of New Brunswick in 1816; lived there 39 years; came to Carroll Co. in 1855; went to farming; became proprietor of this hotel in 1858, and has continued nineteen years, except three years spent in Sterling, Lanark and Sabula; the house was built in 1855; married Catherine Campbell, from the Province of New Brunswick, in 1836; they have seven children: Leah, John H., Mary E., Emma, George B., Charlotte and William F.; lost one son.

Heath Jno. farm; S. 11; P.O. Milledgeville. HEATH JOHN A. Farmer; Sec. 11; P. O. Elkhorn Grove; born in Washington Co., N.Y., July 29, 1808; lived there seventeen years; moved to Pa.; came to Carroll Co. Aug. 2, 1849; entered land from the government; has sold wheat at 25c. per bushel and corn at 10c. in trade; has carted pork to Chicago; owns 130 acres land; married Cloey Barnes, from N. Y.; she died in Dec., 1863; they had four chil-dren: John W., Delia, Henry and Wil-bur; lost three children; married Mrs. Harriet Durrin, March 2, 1865. Her son, J. Leroy, was in the army, in 92d I.V. I.

Hegeiman Jno. farm; S.7; P.O. Milledgeville. HEGEMAN JOHN, Farmer; Sec. 7; P.O. Lanark; born in Bradford Co., Pa., Aug. 8, 1834; moved to N. Y. when six years old; came to this Co. in 1848; he and his brother came from Chicago on toot; has lived here 29 years, except a short time in Kansas; engaged in farming and stock raising; owns 103 acres land; holds the office of School Director; married Evaline Spencer, daughter of Alanson Spencer, one of the early settlers of this Co., Feb. 21, 1861; they have five children: Luman E., Spencer, Lottie Alice, Polly Edith, Fanny Alida.

Heizman G. farm; Sec.6; P.O. Milledgeville. Hermence Andrew, mason; Milledgeville. Hermence George, Milledgeville.

Hermence Peter, mason; Milledgeville.

HENDRICK B. S. Farmer; Sec. 22; P.O. Milledgeville; born in Saratoga Co., N.Y., June 20, 1832; lived there 22 years; moved to Mich., and from there came to Carroll Co. in 1855; worked at the carpenter's trade, then entered the employ of the I. C. R. R. Co. as brakesman; was promoted to freight conductor for seven years, and then promoted to conductor of passenger train, which he ran five years, and then resigned, and engaged in farming; owns 120 acres land; has held the office of School Director; married Miss Sarah Pulver, from N.Y., in March, 1857; they have three children: Howard, Clara and Lillian; lost two children: Martha and Alice.

Hendricks T. C. farm; Sec. 22; P. O. Milledgeville.

HETH CHAS. P. Farmer; Sec. 22; P.O. Milledgeville; born in Erie Co., Pa., July 25, 1836; moved to O., and came with his parents by wagon from there to Carroll Co., being four weeks and two days on the way; arrived here Aug. 6, 1846, and was one of the early settlers; was little improvement here then; he broke the first forty acres in sight of Lanark, east of it; his father used to cart grain to Chicago; has sold wheat at 30c. a bushel, and has split rails at 40c. per hundred; married Sarah Stewart, from N. Y., in 1861; she died in 1870; had three children: Frank H., Jane E. and Emily; married Mrs. Sarah Middlekauff, from Washington Co., Ind., May 13, 1873; they have one son, Charles W.; she has two children, Susan and Emma.

P.O. Elkhorn Grove; born in Eric Co., Pa., May 3, 1841; came to Carroll Co. when 8 vears of age, with his parents, in 1849; has lived here 28 years; is engaged in farming; owns farm of 70 acres; married Miss Emily Frederick, from Luzerne Co., Pa., Jan. 20, 1873; they have two children: Lottie, born April 1, 1875; Royal Porter, July 27, 1876.

Farmer; Sec. 20; P. O. Milledgeville; born in Somerset Co., Pa., April 24, 1826; lived there 28 years; was engaged in farming; came to Carroll Co. in April, 1854, and has lived here 23 years; engaged in farming and stock raising; owns 200 acres land; has held school offices and Overseer of Highways; married Miss Elizabeth Meyers, from Somerset Co., Pa., March 19, 1844; they have eight children: William, Emma, Lydia, Frances, Annie, Samuel, Cyrus E., Belle; lost two children: Louise and Sarah.

11; P. O. Milledgeville; born in Erie Co., Pa., June 12, 1846; came to Carroll Co. when 3 years of age, with his parents, who were early settlers; has lived here 28 years; is engaged in farming; owns 40 acres land; married Miss Mary E. Frederick, from Luzerne Co., Pa., Nov. 25, 1870; they have one son, Thomas F., born Dec. 28, 1871.

HICKS S. T. Farmer; Sec. 36; P. O. Milledgeville; born in Luzerne Co., Pa., in 1834; lived there 34 years; came to Carroll Co. in 1869, and engaged in farming; owns farm of 40 acres; is Superintendent M. E. Church Sunday-school, Milledgeville; married Miss Margaretta Cartright, from Luzerne Co., Pa., Feb. 27, 1855; they have four children: Annie M., Clara A., Bird S. R., Ella T.

Hidlay David, teamster; Milledgeville.

Hinebaugh W. H.

Holowel F. farm; Sec. 9; P.O. Milledgeville, House F. laborer; Sec. 22; P.O. Milledgeville, Hubbard G. lab; Sec. 15; P.O. Milledgeville, Hubbard N.B. farm; S.15; P.O. Milledgeville.

Farmer; Sec. 23; P. O. Milledgeville; born in Lewis Co., N. Y., Oct. 10, 1851; came to Carroll Co. with his parents, in 1857; is engaged in farming and stock

raising; owns 180 acres land; married Miss Lottie Hayes, from this town and Co., Oct. 8, 1874; they have one son, Freddie H. Humphrey, born Aug. 7, 1875. Horace Humphrey was born in Lewis Co., N. Y., and came to Carroll Co. in 1857; engaged in farming; married Johanna Stiles, from Lewis Co., N. Y.; they now live in Polo; have four children: Emma, Emily, Alice and Charles.

Humphrey H. lab; Sec.23; P.O. Milledgeville, Humphrey C. farm; S. 23; P.O. Milledgeville, Hunter A. H. farm; S. 1; P.O. Elkhorn Grove, Hunter G.W. farm; S. 2; P.O. Elkhorn Grove.

HUNTER HENRY, Retired; Sec. 1; P.O. Elkhorn Grove; born in Wilkinson Co., Miss., Feb. 21, 1804; came north, to Ind., Feb. 13, 1811, sixty-six years ago; came to Carroll Co. in 1839, before this Co. was organized; bought a claim of 250 acres, paid \$1,350, and entered the land from the government; paid \$11.25 an acre for claim right where he now lives; has carted grain to Chicago; took 73 bushels of wheat there, was gone 19 days, and when he got home was \$8.50 in debt; took 1,614 lbs. lard to Galena, and all he got for it was a set of silver spoons worth \$7.50; married Mary F. Hughes, from Va., Sept. 1824; they have ten children: Laura, Martha, Washington, Clay, William, Samuel, James, Allen, Mary, Avlin; William, Washington, Clay and James were all in the army.

Hunter Jas. farm; S.1; P.O. Elkhorn Grove.

NMAN WHITNEY, Farmer; Sec. 25; P.O. Milledgeville; born Wyoming Valley, Luzerne Co., Pa., March 14, 1838, and came to Carroll Co. with his parents; came by team, and was six weeks on the way; arrived May 10, 1856; bought land and engaged in farming and stock raising; owns 360 acres land; holds office of Assessor of this Town, and, also, Commissioner of Highways; has held school offices for the past six years; married Miss Lydia E. Bigby, from Knox Co., O., Oct. 22, 1862; they have four children: Byron, born Oct. 27, 1863; Effie, Jan. 24, 1866; Nellie, Nov. 9, 1867; Frank, Sept. 26, 1872. John E. Inman, father of the above, was born in Luzerne Co., Pa., 1799; came to this Co. in 1856; died Jan. 30, 1876; his wife died two weeks later, Feb. 15, 1876.

Ingram R. retired; S. 29; P.O.Milledgeville.

JENKINS CHAUNCEY, Farmer; Sec. 1; P.O. Elkhorn Grove; born in Genessee Co., N.Y., in Oct., 1825; lived in Pa. four years; went to Mich.; came here by wagon with his mother and the family, and arrived Feb. 27, 1837; this was Jo Daviess Co., and Galena was the Co. seat; he and his brother followed hauling to Chicago with oxen; they took a claim and entered land from the government; he

carted grain to Chicago, also to LaSalle, and sold it for 24c. a bushel, and sold corn for 10c. a bushel; has hauled lumber from Chicago; owns a farm of 120 acres; married Mary Seaman, from N. Y., in 1848; she died in 1864; had five children: John B., Daniel J., Lucius B., Benjannin F. and Laura; married Mary Lashore, from N.Y., in 1849; have two children, Chauncey and Clara.

Jenkins J.B. farm; S.1; P.O. Elkhorn Grove. Jenkins Jay, Sec. 1.

Jenkins L.B. farm; S.1; P.O.Elkhorn Grove.

Sec. 11; P.O. Milledgeville; born in Bradford Co., Pa., Oct. 3, 1819; at the age of 18, moved to N. Y., and came to Carroll Co. in the Spring of 1839; is one of the early settlers; there were only a few here then; worked at carpenter's trade; engaged in farming; has carted grain to Chicago, and sold wheat at 60c. a bushel; has sold good wheat at 25c. a bushel; owns 100 acres of land; was elected Sheriff of Carroll Co. in 1856; has held the office of Justice of the Peace several years; married Lucy Ann Tucker, from Tompkins Co., N. Y., March 21, 1843; have two children, Laura E. and Hattie E.; lost one son, Laurentine; born Feb. 4, 1844, and died April 25, 1865; was in Co. I, 34th Regt., under Gen. Rosecrans.

Johnson S. retired; S.11; P.O. Milledgeville. Jones Lewis, farm; Sec. 4; P.O. Elkhorn. Judy Frank, farm; Sec. 8; P.O. Milledgeville. Justice L. farm; Sec. 29; P.O. Milledgeville.

JONES MRS. MARGARET, Sec. 4; P.O. Lanark; born in South Wales, Dec. 16, 1810; came to this country when six years of age, and lived in N. Y. City twelve years; went to Pa.; married Rich ard Jones, in Bradford Co., Pa., May 8, 1831; he was born in Wales, March 28, 1802; they came to Carroll Co. in 1846, over 31 years ago; engaged in farming; used to haul grain to Chicago and Rockford; he died Feb. 26, 1872, leaving estate of 160 acres land; had six children: John, Ellis, Margaret, Lewis, Elizabeth, Samuel; lost three children.

KECKLER HARRISON, farmer; Sec. 7; P. O. Lanark.

KECKLER JOHN, Farmer; Sec. 7; P. O. Lanark; born in Adams Co., Pa., 6 miles from Gettysburg; lived in Pa. 30 years; came to Carroll Co. in a wagon with one horse, with Jacob Gorgas and his family, who came in one-horse wagon and led a blind horse all the way, 1,200 miles; they were 48 days on the way, and arrived here Sept. 15, 1850, 27 years ago; early settler; engaged in farming; owns 160 acres land; has held office of School Director 9 years; married Rebecca Gorgas, from Lancaster Co, Pa., Dec. 8, 1842; they

have one son, William Henry Harrison, born March 27, 1847; lost three sons in infancy.

Keil Charles.

Kelly James, shoemaker; Milledgeville. Kendle G. W. farmer; Sec. 4; P. O. Lanark.

KIMMEL DAVID H. Farmer; Sec. 31; P. O. Milledgeville; born in Somerset Co., Pa., Jan. 14, 1842; lived there about 18 years, and then went to Iowa and enlisted in 5th Ia. V. C., Co. A; was in battles of Iuka, Corinth, Pea Ridge, and many skirmishes; came to Carroll Co. in 1868; engaged in farming; owns 80 acres land; married Miss R. Hart, daughter of Nicholas Hart, one of the old settlers,

King J. P. wagon maker; Milledgeville. Knapp B. F. farm; Sec. 14; P.O.Milledgeville. Knapp J. J. farm; Sec. 14; P.O.Milledgeville. Knapp T. farm; Sec. 14; P.O. Milledgeville. Knox Chas. teamster; Milledgeville. Knox Joachin, teamster; Milledgeville.

Koiker Andrew J.

Dec. 5, 1867.

KRIDLER JOHN, Farmer; Sec. 3; P. O. Elkhorn Grove; born in Luzerne Co., Pa., Aug. 15, 1809; lived there 44 years; was engaged in carriage and wagon making; came to Carroll Co. in Spring of 1853, and engaged in farming and stock raising; has lived here 24 years; owns 240 acres land; married Miss Lydia Ransom, from Luzerne Co., Pa., Sept., 8, 1835; they have six children: Sabina A., Red Oak, Iowa; Burton B., merchant, Polo; Wilber H., banker, Dallas Centre, Iowa; Samuel R., physician, Red Oak, Iowa; L. Emma, Polo, Ill.; Marion H., at home; lost one son, George H. Kridler, who was in army, 34th Regt., I. V. I., under Major Nasc, and was wounded at battle of Shiloh, and died on his way home.

### APONT WILLIAM.

LAMPMAN OLIVER, Farmer; Sec. 28; P. O. Milledgeville; born in Tioga Co., N. Y., July 24, 1840; learned carpenter's trade; enlisted in the 1st Mich. Regt. Engineers and Mechanics; was taken prisoner near Winchester, Tenn., and confined at Macon, Ga., 5 months; came to this Co. in 1863; was employe R. R. Co. some years; owns 37 acres land; married Miss Elizabeth Pulver, of N. Y., Nov. 18, 1865; they have one son, Fred Volney, born Aug. 1, 1871; Mrs. Ann M. Chaffee was born in Albany Co., N. Y., and came to this Co. in 1845; one of the early settlers; married Philip Pulver, from N. Y., Dec. 29, 1838; he died Dec. 9, 1848; married Samuel Chaffee, June 9, 1854; he died in Aug., 1872; one son, Volney G., lives with mother.

LAWTON CHARLES, Farmer; Sec. 25; P. O. Milledgeville; born in England, Dec., 1805; lived there 24 years; carpenter by trade; came to America 1829; came to Carroll Co., 1837; one of the earliest settlers; was one of the first carpenters who came to this Co.; in 1851,he went to California; returned and engaged in farming; owns 80 acres land; married Caroline Russell, from Mass.; they have two children: William and Joseph; have lost 4 children.

Lawton Joseph, farmer; Sec. 25; P. O. Milledgeville.

Lawton William, farmer; Sec. 25; P.O. Milledgeville.

Lemeraux Alba, farmer; Sec. 4; P. O. Lanark.

LICHTY D. S. Farmer; Sec. 26; P. O. Milledgeville; born Somerset Co., Pa., Aug. 22, 1850; lived there 23 years, and came to Carroll Co., 1873, and engaged in farming until recently, when he entered the store of Millard, Campbell & Co., Milledgeville, as salesman; owns farm of 100 acres; married Miss Katie Myers, daughter of Michael Myers of this town, Feb. 8, 1874; they have two children, Alvars and Albert.

LIVENGOOD A. Farmer; Sec. 21; P. O. Milledgeville; born Somerset Co., Pa., Sept. 22, 1822; lived there about 32 years; came to Ill., to Carroll Co., Oct. 24, 1854, and engaged in farming and stock raising; owns 400 acres of land; has held office Road Commissioner; also School Director, for many years; married Annie Myers, from Somerset Co., Pa., 1844; she died, 1847; married Fanny Meyers, from same place, Sept., 1848; they have 11 children: Henry, Elias P., Zachary T., Joseph, Mary M., Abraham L., Annie E., William, Sarah E., Samuel, Frank E.; lost 2 sons, David and John.

Livengood Henry, farmer; Sec. 17; P.O. Milledgeville.

Livengood Z. T. farmer; Sec. 17; P. O. Milledgeville.

Lockett William, laborer; P. O. Milledgeville.

Lower Isaac, clerk; Milledgeville.

# MACCUMBER FRANK, Milledgeville.

Maccumber James, carpenter; Milledgeville. Macpherson Charles, Milledgeville.

Macpherson John, laborer; Sec. 27; P. O. Milledgeville.

Macpherson Robert, Milledgeville.

Macpherson T. B. physician; Milledgeville. Manly H. G. blacksmith; Mille Igeville.

Manning Ashley.

Manning Clinton H. farmer; Sec. 19; P. O. Milledgeville.

Manning A. D. Sec. 19; P. O. Milledgeville.

MANNING ELISHA A. Farmer; Sec. 9; P. O. Milledgeville; born Clinton, Knox Co., Ohio, Oct. 1, 1815; lived there 34 years and came by team to Carroll Co., being 21 days on the way; arrived here 1849; entered 160 acres land from government; has sold wheat at 30 cents a bushel; used to haul grain to Peru; he owns, together with his son, 540 acres land; has held school offices; married Sarah Pond, March 22, 1838; she was born New York, March 7, 1815; they had 4 children: Albert W., born Feb. 7,1839, and died Oct. 12, 1877, Emily A. Shumway, Olive A., Lucy E. died in infancy.

Manning I. O. farmer; Sec. 34; P. O. Mil-

ledgeville.

MANNING S. D. Farmer; Sec. 19; P. O. Milledgeville; born McKean Co., Pa., May 30, 1824; lived there 25 years, and in New York one year; in Ohio 3 years; came to Carroll Co., in 1854; engaged in farming and stock raising; owns 334 acres land; holds office Road Commissioner and has held school offices; married Lucy M. Wright, from New York, Jan. 6, 1848; they have 8 children: Clinton H., Emma M., Justina Alice, Albert D., Oreson A., Edwin A., Viletta E., Nellie, all living in this Co.

Matthews James, blacksmith; Milledgeville. Matthews Merion, blacksmith; Milledgeville.

Mease John, farmer; Sec. 5; P. O. Lanark.

MEYERS ELDER HENRY, (Deceased) who died at the residence of his daughter, Mrs. U. W. Miller, was born near Berlin, Somerset Co., Pa., a little over eighty years ago, at which place he has a brother still living-Mr. Samuel Meyers. When about 21 years of age, he married Miss Anna Lichty, of the same Co., with whom he had sixteen children, twelve of whom grew to manhood and womanhood, married and raised families. His oldest child, Mrs. Sallie Livengood, now lives at Elklick, Pa.; Henry, Jr., and Michael Meyers, Mrs. A. Livengood, Mrs. Lichty and Mrs. Harrington, five in number, live in Carroll Co., Ill.; Joseph and Philip Meyers, Mrs. Nedrow, Mrs. Miller, and Mrs. Saylor live near this city. Meyers leaves nearly one hundred grandchildren, and fifty great-grandchildren. He always showed untiring zeal in affiliating all these with the church of his choice -the German Baptist, or Dunkard denomination—and very nearly succeeded in enlisting all of them when reaching mature years. Early in life he began preaching for this church. Soon after his marriage he removed from Berlin, to Milford, Pa., where at Middle Creek he preached to what became one of the largest and most influential congregations in that state. In accord with those days and places, Mr. and Mrs. Meyers, with the aid of the children as they grew, hewed the trees and gathered the rocks, making a fine Pennsylvania farm in a solid wilderness.

While spiritual and temporal prosperity smiled upon the labors of this family, they determined, some thirty years ago, and before railroads were extensive, to remove to the then new country of Carroll Co., Ill., taking with them most of their children, nearly all the others following within a few years. Some of the journey was made by steamboat and some by wagon. At this place, deceased helped organize, and for about twenty years assisted in presiding over, what is now known as the Dutch Low Church in Illinois; he was a walking library; nine years ago some of the children moved to this Co. with their families, Father Meyer and his wife soon following, seeking wider fields of labor, even in advanced age. There was something very touching, indeed, in the manner the people of that congregation bade adien to his remains; how young and old always rejoiced to meet him with the name "grandfather," and how he labored untiringly for the peace and prosperity of his people. He exerted much influence in keeping all his posterity from commercial business and out of politics. With one single exception, all his children, grand-With one children, and great-grandchildren, are to-day engaged in farming. We think it within bounds to say that over one hundred farms were opened and owned by himself and his descendants. His counsels to young and old in morals, business and religion were always highly respected by He retained his reason until his last moment, and departed with bright faculties for one so old. His wife, aged seventyseven, will spend her future with her children here. Her health and strength are yet good.

The funeral services were conducted at the Baptist Church, in this city, by the Rev. Joseph Lichty, of Brown Co., Kan., an old-time friend of the deceased. The remains were interred at the church cemetery, north of town, followed by a large concourse of relatives and friends.—

The Richardson (Neb.) County Record.

MEYERS HENRY H. Farmer; Sec. 17; P. O. Milledgeville; born Somerset Co., Pa., Sept.11, 1832; lived there 21 years; came to Carroll Co. March 29, 1854; and has lived here for 24 years; engaged in farming and stock raising; owns 320 acres of land; has held office Road Commissioner 3 years; married Mary A. Niekirk, daughter of Mrs. Mary Niekirk, one of the early settlers, May 20, 1858; she was born in this Co., Oct. 12, 1837; they have 3 children: Fred. B., born June, 1859, Della L., March, 1865, Oscar M., Oct. 1868.

MEYERS JACOB H. Farmer; Sec.

26; P. O. Milledgeville; born Somerset Co., Pa., April 27, 1850; lived there 11 years, and came to Carroll Co. with his parents in 1861, and has lived here 16 years, and is engaged in farming and stock raising; owns 100 acres land; married Miss Emma A. Jenkins, of this Co., Oct. 4, 1874; they have two children, Lilly May, born Aug. 29, 1875, baby, Sept., 1877.

MEYERS MICHAEL, H. Farmer; Sec. 16; P. O. Milledgeville; born Somerset Co., Pa., Oct. 22, 1823; lived in that state about 37 years; carpenter by trade, and worked at it 18 years, and removed to Iowa in 1861; came to Carroll Co. in 1863; built the church here; also engaged in farming; owns 368 acres land; married Mrs. Harriet Hanger, from Somerset Co., Pa., May 23, 1847; they have had 13 children: Ann Catherine, Jacob H., Sallie, Mary E., Hannah, Hiram, Tobias, Lydia, Abraham L., Hattie, Maggie M., Amanda E., William M.

MILLARD EDWARD S. Firm Millard, Campbell & Co.; Milledgeville; Dry Goods, Clothing, Groceries; born Steuben Co., New York, May 13, 1828; lived there 24 years, and came to Ill., to Carroll Co., in 1853; engaged in farming; then engaged in agricultural implement business for about 8 years; his sales inside of three months have amounted to \$15,000; after being out of business two years, he entered it again in his present location; married Miss Mittia Scoville, from Erie Co., Pa., Jan. 26, 1853; she is daughter of James Scoville, Esq., an early settler of this Co., now of Whiteside Co.; they have 2 children, James W., who assists his father in managing the business, and Lizzie; have lost 3 daughters.

P. O. Milledgeville; born in Steuben Co., N. Y., Sept. 17, 1833; lived there about 22 years; received his education in the State of N. Y. and in this state; came to this Co. in 1855, and was engaged in teaching for 12 years; was engaged in business in Sterling for 7 years; then returned to this Co. and engaged in farming and stock raising; owns 200 acres land; has held office of Deputy School Examiner for eight years; married Miss Mary S. Crouch, from Seneca Co., N. Y., March 31, 1859; they have four children: Anna E., Della A., Alice M. and Ralph E.

wille; born in Mt. Carroll, May 15, 1852; is a son of Dr. Miller, the oldest practicing physician of that city; studied medicine with his father, and graduated at Chicago Medical College, in 1872; has practiced his profession in Iowa and in this state; married Miss Emily E. Fisher, in Iowa, in 1875; they have one daughter, Grace E.

MILLER DANIEL M. Farmer; Sec. 8; P. O. Lanark; born in Somerset Co., Pa., Nov. 22, 1829; lived on the same farm on which he was born 35 years; was engaged in carding and fulling mill business in connection with farm, and also carried on saw mill; came to Carroll Co. in March, 1864, and engaged in farming and stock raising; owns 300 acres land; has held offices of Triangular Assessor and Town Auditor, also school offices in Somerset Co., Pa.; married Mâry Lichty, daughter of Solomon Lichty, from Somerset Co., Pa., in March, 1852; they have nine children: Ellen, Amanda, Sarah, Susan, Wilson, Calvin, John E., Annie, Alice, and William Wallace; lost one son, Albert.

Miller Isaac B.

Miller Samuel H.

Miller W. H.

Milroy G. farm; Sec. 2; P. O. Milledgeville.
Milroy W. farm; Sec. 2; P. O. Milledgeville.
Moeller A. laborer; S.28; P. O. Milledgeville.
Moeller F. renter; S. 28; P. O. Milledgeville.
Moor M. laborer; S. 19; P. O. Milledgeville.
Moore Jas. W. farmer; Sec. 6; P. O. Lanark.
Moore J. farmer; Sec. 6; P. O. Lanark.

Moore J. K. farmer; Sec. 6; P. O. Lanark.

MULL. GEO. Farmer; Sec. 26; P. O.

Milledgeville; born in Somerset Co., Pa.,
April 7, 1842; lived in that state 31 years;
came to Carroll Co. in 1863; then lived in
Whiteside Co. 12 years, and returned to
this Co.; engaged in farming; owns farm
of 160 acres: has held office of School Director; married Esther Flick, from Somerset Co., Pa.; they have four children:
Mary Ann, Susie Ann, Aaron and Sylvester; lost four children.

NEIKIRK BENJ. farmer; Sec. 12; P. O. Elkhorn Grove.

Sec. 13; P. O. Milledgeville; born in Washington Co., Md., April 20, 1810; lived there 27 years, and came to Carroll Co., being two weeks on the river and two weeks by wagon; arrived here in Sept., 1837; one of the early settlers; only few here now that were here then; married Manassas Neikirk, Dec. 21, 1831; he was born in Washington Co., Md., March 3, 1809; when coming here, bought interest in saw mill, and exchanged it for claim of farm where she lives; he carted grain to Chicago, Galena and Savanna; held office of Assessor, and school offices; he died Dec. 28, 1870; has seven children; Benjamin F. was born here, Nov. 7, 1849; engaged in farming; owns 240 acres land; married Miss Hattie Brant, from Somerset Co., Pa., April 7, 1874; they have two children; Maggie May, born July 4, 1875; Lottie, July 9, 1877.

Milledgeville; born in Bradford Co., Pa. Oct. 17, 1812; learned trade of carpenter and joiner; lived there 42 years, and came to Carroll Co. in 1854; put up several buildings; went to farming; came to this village in 1861; has held office of Assessor two years, School Trustee and School Director; has held office of Town Clerk for past seven years; married Nancy Sheldon, of Mass., in 1832; she died in 1861; had five children; Ellen, Uphelia, Amelia, Mary and Warren E.; married Mrs. Sarah Goss, from N. J., in 1861.

OLIN JAS. D. Farmer; Sec. 24; P. O. Milledgeville; born in Wyoming Co., N. Y., Aug. 4, 1842; lived there 17 years, and came to Carroll Co. in 1859; engaged in farming and stock raising; owns 170 acres land; married Miss Sophia Neikirk, daughter of the late M. Neikirk, one of the early settlers of this Co., Sept. 20, 1867; they have three children: Cora B., born March 7, 1869; Eva, April 25, 1873; Carrie May, Aug. 13, 1875.

Olmsted A. farm; S. 36; P. O. Milledgeville.

OLMSTED CHESTER E. Farmer; Sec. 15; P. O. Milledgeville; born in Wayne Co., N. Y.; lived there 25 years; came to Ill., to Aurora, and walked from there to Carroll Co.; arrived in June, 1852; in the Fall of the same year engaged in mercantile business in Milledgeville; walked to Rockford and went to Chicago, and, with \$500, bought his first stock of goods; has been engaged in farming many years, and sold the first load of wheat ever sold in Lanark, to Fletcher Hutton, for 68 cents a bushel, the day the railroad track was laid; they went to Georgetown for scales to weigh the grain; owns 160 acres land; has held offices of Postmaster, Town Trustee, for eight years, and school offices many years; married Miss Emeline Hallett, from Wayne Co., N. Y., July 15, 1848; have three children; Emma J., Homer H. and Hattie E.

Olmsted H. farm; S. 15; P.O. Milledgeville.

PALMER J. S. farmer; Sec. 6; P. O. Lanark.

Peters H. laborer; S. 25; P.O. Milledgeville. Phillips Almond.

Provont J. farm; S. 18; P. O. Milledgeville. Prowant W. farm; S. 18; P.O. Milledgeville. Purcel Thos. machinist; P. O. Milledgeville.

OUIOY GEORGE.

RANKIN GEORGE.

Richardson Chas. farmer; Sec. 32; P.O. Milledgeville.

RICHARDSON JOHN, Farmer; Sec. 32; P. O. Milledgeville; born in Ash Co., N. C., in 1825; came to Carroll Co. in Dec., 1845; only one house in Milledgeville then—sod house of Adam Knox; only five settlers here on prairie; engaged in farming; has sold wheat for 25 cts. per bushel; carted oats to Sterling and sold it for 10 cts. per bushel; entered land from government, and owns farm where he lives; has held office of School Director some years; his first wife was Lizzie Makison, from Pa.; she died in 1857; married Catherine Hanna, from Md., Sept. 4, 4, 1860; four children: Charles E., Ella B., John L., Elmer E.; lost two children.

Robinson A. farm; S. 4; P. O. Elkhorn Grove.

ROBINSON EZEKTEL, Farmer; Sec. 36; P. O. Milledgeville; born in Cayuga Co., N. Y., Jan. 17, 1804; lived there 46 years, and came to Carroll Co. in 1850, and has lived here 27 years; there was but little improvement here when he came; entered land from government and went to farming; owns 120 acres land; married Catherine Bushman, from N. Y., in Jan., 1821; they have been married 56 years; have seven children: Lany, Daniel, Norman, George, Isaac (was in army, 7th I. V. C.), Ezekiel, Jr. (was in army, 15th I. V. I.); lost five children.

Robison J. farmer; Sec. 6; P. O. Rock Creek.

RODERICK JOSEPH H. Farmer; Sec. 35; P. O. Milledgeville; born in Washington Co., Md., Jan. 21,1847; came to this state and Co. when 17 years of age, with his parents; engaged in farming; rents farm of 120 acres, belonging to his father's estate; married Miss Sarah Atherton, from Steuben Co., N. Y., Dec. 21, 1871; they have three children: George Hamilton, John William, Alexander Carroll.

RODERICK WILLIAM S. Farmer; Sec. 23; P. O. Milledgeville; born in Washington Co., Md., Dec. 5, 1848; lived there 14 years; came to Carroll Co., Ill., with his parents, in 1862; engaged in farming; married Miss Mary A. Bidlack, from Pa.; Dec. 31, 1872; they have one child, Ella May, born Oct. 2, 1873; his mother lives here on the farm; his father came to this Co. in 1862; kept store in Milledgeville, and then engaged in farming; died in 1874; left an estate of 100 acres land.

Russell J. J. constable; P. O. Milledgeville.

Saylor Militon W. Farmer; Sec. 8; P. O. Lanark; born in Somerset Co., Pa., Jan. 19, 1854; came to Carroll Co., with his parents, in 1867; is engaged in farming, and teaching school winters; owns 120 acres land; married Miss Emma Fike, daughter of Samuel Fike, of Pa., Nov. 23, 1874; they have one son, Marcellus Howard; his father, Jonathan Saylor, was born in Somerset Co., Pa.; married Mary Whipkey, from same place, and came to this Co. in 1867; have five chil-

dren: Eva, Harvey, Milton, Simon M. and Allen.

Seymor Orlando, retired; P. O. Milledgeville. Shugars J. lab.; Scc. 19; P. O. Milledgeville.

SMITH HENRY, Farmer; Sec. 14; P. O. Milledgeville; born in Bradford Co., Pa., Oct. 17, 1829; lived there about 23 years; learned carpenter and joiner's trade; came to Carroll Co. in 1853; worked at his trade two years, then engaged in farming; owns 120 acres land; has held office of Road Commissioner, and also school offices; married Miss Phæbe Humphrey, from Conn., daughter of Frederick Humphrey, one of the earliest settlers of this Co., Aug. 19, 1855; they have two children: E. Viola, Gertrude A.

Smith Jas. carpenter; Sec. 6; P. O. Lanark. Smith J. farm; Sec. 20; P. O. Milledgeville.

SNEIL FRANCIS A. Farmer; Sec. 27; P. O. Milledgeville; born in Lewis Co., N. Y., Dec. 7, 1842; lived there 15 years; went to Chicago in 1857, and came to Carroll Co., May 9, 1858; owns farm of 80 acres, and is very much interested in bee culture, raising from 1,000 to 1,500 pounds of surplus honey yearly; also, manufactures bee hives, honey extractors and apiary supplies; married Miss Ella R. Campbell, daughter of Mrs. Julia A. Campbell, of this Co., March 1, 1871; they have one daughter, Clara May, born May 9, 1874.

Spanogle C. H. tinner; P. O. Milledgeville. Spaulding E. farm; S.12; P.O. Elkhorn Grove Spaulding Geo. R. farmer; Sec. 12; P. O. Elkhorn Grove.

Spaulding H. farm; S.3; P.O. Elkhorn Grove. Spencer J. foundryman; P.O. Milledgeville. Spencer L. foundryman; P.O. Milledgeville. Spencer N. foundryman; P.O. Milledgeville. Springer G.W. farm; S.23; P.O. Milledgeville.

SPRINGER JOHN E. Farmer; Sec. 5; P. O. Lanark; born in Franklin Co., Pa., Aug. 29, 1839; lived there a short time, and was raised in Md.; came to this Co. in 1867; engaged in farming; owns 80 aeres land; married Miss Harriet Meyer, daughter of Martin Meyer, Dec. 12, 1867; they have four children: Anna Mary, Martin V., Flora A., Susan C.

Springer N.E. farm; S.23; P.O.Milledgeville. Storer D. B. farm; Sec. 3; P.O.Elkhorn Grove. Sturtevant G. farm; S. 3; P. O. Milledgeville.

TAYLOR WILLIAM C. farmer; Sec. 12; P. O. Milledgeville.

TAYLOR NELSON, Farmer; Sec. 12; P. O. Milledgeville; born in Bradford Co., Pa., Dec. 17, 1816; lived there 39 years; learned the shoemaker's trade; came to Carroll Co. in 1855; lived here 22 years; engaged in farming; owns 40 acres land; has held offices of School Director and

Overseer of Roads; married Martha Fletcher, from Bradford Co., Pa., in 1840; she died in Nov., 1868; they had five children: Byron, Charles, Gertrude, Egbert and Elbert; married Lovina Wells, from Susquehanna Co., Pa., in Jan., 1870; three children: Roy, Nellie and Fay.

TEACHOUT CYRUS, Farmer; Sec. 24; P. O. Milledgeville; born in N. Y., March 22, 1825; lived there 27 years, engaged in lumbering; came to this state, Whiteside Co., in 1852, and came to Carroll Co. in 1859; engaged in farming; owns 127 acres land; was in army, 55th Regt. I. V. I., Co. H; was wounded in the face at battle of Shiloh; married Miss Mary T. Olin, from N. Y., in 1850; they have three children: William, Morton and Lillian; lost two children.

Thomas C. farm renter; S. 11; P.O. Milledgeville.

TODD JABEZ W. Farmer; Sec. 36; P.O. Milledgeville; born in Town of Elkhorn Grove, this Co., Aug. 18, 1841, and has lived here over 36 years; is one of the oldest native-born citizens of this Co. now living here; was in the army; enlisted in Co. K, 15th I. V. I.; was in the battle of Shiloh, at the surrender of Fort Donelson, and in all the fights and skirmishes between Shiloh and Corinth; discharged June 17, 1864; owns farm of 80 acres; married Miss Iantha V. Cheesman, from this Co., July 15, 1865; they have two children, Charlie J. and Eunice W.

TRACY SQUIRE II. Retired; Milledgeville; born in Montgomery Co., N. Y., Feb. 12, 1813; lived in that state 39 years; then came to Whiteside Co., Ill.; came to Carroll Co. in 1865; engaged in farming; owns 175 acres of land; has held the office of Overseer of Highways; married Miss Graty P. Leonard, from Mass., in Nov., 1837; they have six children: Mary, Lorin, Dolly, Anna, Erwin and Leonard; lost one son, William H., in the army; was in the 75th I. V. I.

TRACY S. I. Farmer; Sec. 30; P.O. Milledgeville; born in Lewis Co., N. Y., Dec. 13, 1852; came to Whiteside Co., Ill., with his parents when three years of age; came to Carroll Co. in 1863; engaged in farming, and rents his father's farm, 160 acres; married Miss Susan Cheesman, from England, daughter of Robert Cheesman, of this Co., Sept. 19, 1876.

Tucker C. farm; S. 12; P.O. Elkhorn Grove.

TUCKER C. E. Farmer; Sec. 3; P.O. Elkhorn Grove; born in Bradford Co., Pa., April 27, 1818, moved to N. Y., and lived there 17 years; came to Chicago in 1838; came to Elkhorn Grove in 1842; one of the early settlers; was not a house within nine miles west of him then; took up a claim and entered land from the government; has carted grain to Chicago, and sold wheat at 50c. a bushel; sold wheat at

Mt. Carroll at 30c. a bushel; sold pork at Galena at \$1.25 per cwt., after draining 24 hours; owns 80 acres land; holds office of Road Commissioner; has been School Director; married Almira A. Grant, from Bradford Co., Pa., Oct. 30, 1844; they have two children, Luellen and Frank W.; lost one son in infancy.

Tucker F. farm; Sec.3; P.O. Elkhorn Grove. Tucker W. farm; S. 12; P. O. Elkhorn Grove.

VINCENS CLARK, laborer; P.O. Milledgeville.

VANDUSEN STEPHEN, Loans Money; Milledgeville; came to Jo Daviess Co. in 1836, and has lived in Iowa; came to Carroll Co. about 1849, 28 years ago; engaged in farming and in stock business; has also been engaged in merchandizing many years; has two stores in Iowa; is also a large land owner, owning from 5,000 to 6,000 acres; was in the Mexican war, in the Lead Mine Regt., 31st I. V. I.; was elected Lieut. under Capt. White; Gen. Grant was in the same Co.; afterwards joined a Cavalry Regt.; his brother was ensign or flag bearer at the battle of Buena Vista; married Nancy Eads, from Ohio, in 1849; they have eight children, and lost four.

WAGLEY JOSEPH, Sec. 33; P.O. Milledgeville.

Walker H. farm; Sec. 9; P.O. Milledgeville. Walker Jacob J.

Walker S. farm; Sec. 9; P.O. Milledgeville.

WALLACE LEWIS, Farmer; Sec. 33; P.O. Milledgeville: born in White-side Co., Oct. 15, 1848; lived there 14 years, and came to this Co. in 1862; has lived here 15 years; engaged in farming; owns 63 acres; has held office of School Director; married Miss Sarah E. Wilfong, Feb. 10, 1870; they have two children: Elnora, born Jan. 15, 1872; Libbie, March 10, 1876.

WALLACE WILLIAM. Farmer; Sec. 33; P.O. Milledgeville; born Onondaga Co., N.Y., April 17, 1841; came to this Co. in 1842, with his parents, 35 years ago; only a few people here then; lived in Dallas Co., Iowa, eight years; has held office of Path Master; owns 90 acres land; married Sarah C. Nance, from Ind., Jan. 1, 1868; they have five children: Cora, Oscar, Bertha, Harry and Edgar.

Walters Samuel, threshing machines; Sec. 18; P.O. Milledgeville.

Walters T. H. drugs; P.O. Milledgeville. Webster Ed. S. farm; S.9; P.O. Milledgeville. Webster L.W. farm; S. 9; P.O. Milledgeville. Wetherwax Edward, farm; Sec. 2; P.O. Elkhorn Grove.

Wetherwax Newberry, farm; S. 2; P.O. Elkhorn Grove.

Whitney Monroe, laborer; Milledgeville.

WILFONG GEORGE W. Farmer; Sec. 30; P.O. Milledgeville; born in Vermillion Co., Ind., Nov. 20, 1845; at the age of eight years came by team to this Co., with his parents, in 1853, being 16 days on the way; has lived here 24 years; engaged in farming; has 80 acres land; Geo. Wilfong, father of above, was born N. Y., in 1803; married Catherine Wilfong; lived in that state 30 years; in Ind. 17 years; came to this Co. in 1853; he died Jan. 17, 1874; had 10 children: James, Martin, Timothy, William, George, Elizabeth, Phebe, Mary, Sarah and Nancy; lost three children.

Willsey Ira, farm; S.32; P.O. Milledgeville.

WILLIAMS WILLIAM, Farmer; Sec. 13; P.O. Milledgeville; born in Hunterdon Co., N. J., April 10, 1837; went to Pa. when 10 years of age; lived there 10 years; came to Carroll Co. in Dec., 1855; engaged in farming and stock raising; owns 205 acres land; holds office School Director; married Miss Jeannette Neikirk, from Washington Co., Md., daughter of the late M. Neikirk, one of the early settlers, Aug. 30, 1859; they have four children: Alice May, Amy Jeannette, Walter Henry and Lilly Maud; lost one daughter, Emma A.

Winters E. farm; Sec. 29; P.O. Milledgeville. Winters J. M. farm; S.33; P.O. Milledgeville.

WINTERS W. J. Farmer; Sec. 30; P.O. Milledgeville; born in Washington Co., Ind., March 23, 1834; lived there 14 years; came with his parents by team to Carroll Co. Oct. 10, 1847, being three weeks on the way; has lived here 30 years, being one of the early settlers; owns 80 acres land; has held the office of Town Collector and school offices, and is Superintendent of Sabbath-school; married Miss Elizabeth Fowler, from Lawrence Co., Ind., Nov. 14, 1854; they have five children: William E., Mary J., James P., Sarah Elizabeth and Viola M.; lost two children.

WOLFE T. O. of the firm of Wolfe & Greenawalt; Dry Goods, Groceries and Clothing; Milledgeville; born in Pa., Aug. 31, 1850; came to this state at the age of 7 years; entered store as clerk, in 1865; became associated with Mr. J. F. Greenawalt, and they are doing a large trade; married Miss Emma Olmsted, daughter of Chester Olmsted, Esq., an old settler of this Co., Oct. 5, 1875.

Wood Henry, farmer; Sec. 1; P. O. Elkhorn Grove.

WOOD JAS. M. Farmer; Sec. 28; P. O. Milledgeville; born in Peekskill, N. Y.; removed to Cayuga Co.; lived there 8 years; came to Carroll Co. with his parents, sister and four brothers; came by wagon, being five weeks on the way, and arrived here Oct. 4, 1844, over 33 years ago; one of the early settlers; he went to work for \$10 a month; and died in 1847; Mr. Wood owns 520 acres land; married Miss Lucy Ann Baker, daughter of Rensselaer Baker, an early settler, from Cayuga Co., N. Y., April 29, 1847; they have three children: Mary Ann Gregory, Andrew J. and Franklin E.

WOOD M. A. Farmer; Sec. 33; P. O. Milledgeville; born in Branch Co., Mich., Dec. 12, 1838; came by wagon to Carroll Co., being five weeks on the way; arrived here in Nov., 1845; one of the early settlers; only little improvement here then; engaged in farming and stock raising; owns 145 acres land; married Miss Louisa Stallsmith, from Pa., Jan. 1, 1860; they have five children: Sarah P., Ida May, Edith Ann, Delia M. and William Henry.

WOODIN RANSOM, Farmer; Sec. 1; P. O. Elkhorn Grove; born in Hartford Co., Conn., July 20, 1833; came to Carroll Co., Ill., in 1849, and has lived here 28 years; engaged in farming and stock raising; owns 147 acres land; married Josephine Reynolds, from Mich., in July, 1862; they have two children: Emma Grace, born March 23, 1868; Chas. Severns, Oct. 6, 1873; Naaman Woodin, brother of the above, lives on Scc. 6, Elkhorn Tp.; born in Hartford Co., Conn., Aug. 17, 1839; came to Carroll Co. with his parents in 1849; is engaged in farming; own 280 acres land; has held offices of Commissioner of Highways, Assessor and Collector.

woodring Cyrus. Proprietor of Milledgeville Flouring Mills; Milledgeville; born in Northampton Co., Pa., May 31, 1836; lived there 20 years; then went to Lambertsville, N. J.; came to Winnebago Co., and was at Rockton four years and Brookville three years; came here in 1873; does a good business, both custom and merchant work; married Miss Mary H. Horn, from Lambertsville, N. J., in July, 1857; they have nine children: Wm. H., Chas. W., Hiram W., Joseph, Julia E., Anna M., Lizzie, Clara, Adaline.

VOCUM CALVIN.

Young Jonathan.

ZIMMERMAN SHEP. teacher; P. O. Milledgeville.

#### ROCK CREEK TOWNSHIP.

A IKENS E. teamster; Lanark.

Allemony J. H. druggist; Lanark.

Alter G. farm hand; Sec. 31; P. O. Lanark. Altenhiem W. farm; Sec. 36; P.O. Fremont. Arnold Jacob, farmer; Sec. 4; P. O. Lanark. Aspinwall Jno. wind pumps, etc.; Lanark.

BAKER GEO. H. shoemaker; Lanark.

Baker Henry, shoemaker; Lanark. Barkley E. J. farmer; Sec. 5; P. O. Lanark. Bates W. E. clergyman; Lanark.

EAN REV. JAS. M. Retired Clergyman; Lanark; born in N. H., in BEAN 1827; came to this Co. in 1870; married Miss Grace Etheridge, in 1847; she was born in N. II.; lost one son, Orlando S.; has two adopted sons: John and Willie.

BEANS WILL. Dealer in Clothing, Boots and Shoes, Hats and Caps, and Gents' Furnishing Goods; Lanark; born in Ohio, in 1835; came to this Co. in 1863; has been in business since that time; married Miss Elizabeth Morton, in 1861; she was born in Ohio; have three children: Charles M., Harry M. and Della.

BELDING DANIEL, Farmer; Sec. 30; P. O. Rock Creek; born in Vt., June 30, 1813; came to this Co. in 1855; owns 365 acres land; has held office of School Director, and holds office of Postmaster; has a large cheese factory, and is prepared to manufacture 1,000 pounds of cheese per day, the greater part of which is sold in Europe; married Harriet Black, in 1834; she was born in England; have seven children living: Martha, Helen, Annie, Lizzie, Zella, Martin and Edgar; lost two sons.

Belding E. farmer; Sec. 31; P. O. Rock Creek.

Belding W. M. farmer; Sec.31; P.O. Lanark. Bingman Elias, laborer; Lanark.

Bingman Geo. grain dealer; Lanark.

BINGMAN J. R. Grain Dealer; Lanark; born in Carroll Co., in 1854; married Miss Emma Diedrich, in 1876; R. Grain Dealer; she was born in Carroll Co.

BIRGE JOHN H. Retired Farmer; Lanark; born in Conn., July 4, 1801; came to this Co. in 1855; married Mary Deuel, in 1830; she was born in Washington Co., N. Y.; have one daughter, Emily S., the wife of Jas. S. Stevens; was Captain of the Penn. Militia 14 years, and was commissioned by Governors Schultz and Potter.

BIXBY ASA, Farmer; Sec. 27; P. O. Lanark; born in Susquehanna Co., Pa., in 1822; came to this Co. in 1852; owns 240 acres land; has been School Director and School Trustee; married Rebecca P. Squires, in 1843; she was born in Pa.; have seven children: John, Mary, Adelbert, Martha, Lydia and Charles.

Bixby A. S. blacksmith; Lanark.

Blough A. J. dentist; Lanark.

Bowen H. farmer; Sec. 10; P. O. Lanark.

Bowers Jas. farmer; Sec. 10; P. O. Lanark.

Bowers John, farmer; Lanark.

Bowman John, mason; Lanark.

Boyle M. J. tailor; Lanark.

Bradway A., Jr., farm; S. 12; P. O. Shannon. Bradway B. farmer; Sec. 12; P. O. Shannon. Bradway H. farmer; Sec. 12; P. O. Shannon.

Bradway J. farmer; Sec. 12; P. O. Shannon. Bradway L. farmer; Sec. 12; P. O. Shannon.

Bradway W. H. farm; S. 12; P. O. Shannon.

BRAY LEVI T. Farmer; Sec. 29; P. O. Lanark; born in Penn., in 1841; came to this Co. in 1866; married Miss Julia A. Dame, in 1868; she was born in N. H.; have three children: Carrie E., Mary A. and Chas. W.; he enlisted in the 57th Pa. V. I., and served three years; he was with McClellan in the Peninsula, at the siege of Yorktown, Williamsburg, Fair Oaks and Fredericksburg; was taken prisoner and confined in Libby Prison, and afterwards paroled.

Brenyan A. F. traveling agent; Lanark.

Brown M. mason; Lanark.

BROWN JOHN P. Farmer; Sec. 26; P. O. Lanark; born in Pa.; came to this Co. in 1854; married Miss Esther Snoble, in 1864; she was born in Pa.; have four children: Mary E., Laura, Elma L. and Wm. A.

BROWN MAHLON, Farmer; Sec. 4; P. O. Lanark; born in Pa., in 1849; married Miss Lolla M. Landon, in 1871; she was born in Carroll Co.; have one child, Lulu; lost one son.

BROWN ORRIN M. Farmer; Sec. 4; P. O. Lanark; born in Pa., in 1846; came to this Co. in 1855; married Miss Sophia Bosworth, in 1877; she was born

Brown W. M. farm; Sec. 32; P. O. Lanark.

BROWN WM. T. Farmer; Sec. 4; P. O. Lanark. P. O. Lanark; born in Mass., in 1802; came to this Co. in 1855; owns 80 acres land; married Cynthia Wells, in 1831; she was born in Pa.; have three children: Benj. F., Orrin and Mahlon; lost one son and two daughters.

Buchanan Jas. cloth peddler: Lanark.

Buckwalter A. farmer; Sec. 4; P. O. Lanark.

Buffington Jonas, carpenter; Lanark. Bull John, retired; Lanark.

BUNKER I. S. Farmer; Sec. 21; P.O. Lanark; born in Maine, Dec. 29, 1824; came to this Co. in 1860; owns 80 acres land; holds office of School Director; married Mary Frances Cook, in 1853; she was born in N. H.; have one daughter, Jennie. Burnett C. A. teacher; Lanark.

BUSELL SAMUEL, Farmer; Sec. 10; P. O. Lanark; born in Carroll Co., N. H., in 1824; came to this Co. in April, 1865; owns 80 acres land; has held office of Assessor two years, Supervisor four years, and School Director; married Margaret Young, in 1849; she was born in Dover, N. H.; has one child living, Chas. S.; lost one son, Geo. A.

Bussey Geo, farmer; Sec. 19; P. O. Lanark. **BUTTS** (4. H. Dealer in Agricultural Implements, Windmills and Pumps; Lanark; born in N. Y., in 1849; came to this Co. in \*865; has been in business 12 years; deals largely in the U. S. Star Windmills, manufactured at Delavan, Wis.

CAGERICE M. laborer; Lanark.

Calkins Dennis, retired; Lanark.
Carmack John, clerk Lanark Hotel.
Carroll Patrick, laborer; Lanark.
Cassidy Nelson, stone mason; Lanark.
Chaffee L. A. wagon maker; Lanark.
Chamberlain C. W. photographer; Lanark.
Champion C. farm.; Sec. 11; P. O. Lanark.
Champion P. W. farm.; S. 11; P. O. Lanark.
Clay D. R. laborer; Lanark.
Clay William, laborer; Lanark.

COGGSWELL CHAS, Farmer and Plasterer; Sec. 30; P. O. Lanark; born in Pa., in 1818; came to this Co. in 1851; holds office of Justice of the Peace and was the first one elected under town organization; he married Miss Luey Belding in 1840; has four children: Charles H., Geo. E., Leonard, and Ella.

COOK JOSIAH. Farmer; Sec. 16; P. O. Lanark; born in Carroll Co., New Hampshire, in 1801; came to this Co., in 1858; owns 100 acres; married Jane Cox, in 1823; she was born in New Hampshire, and died in 1852; his second wife was Elizabeth Hays, who was born in New Hampshire; has four children by first marriage: Mary Frances, Hattic, Susan E., and Rufus M.

Copp D. P. farmer; Sec. 33; P. O. Lanark.

COPP M. W. Farmer; Sec. 33; P. O. Lanark; born in New Hampshire, in 1804; came to this state in 1855; owns 160 acres; he married Anna Page in 1831; she was born in New Hampshire; has three children, Geo. H., Sarah and David; lost two, George and Harriet A.

CORBETT J. B. Farmer; Sec. 2; P. O. Lanark; born in Mass., in 1820; came to this Co., in 1855; owns 120 acres; he married Miss Sarah A. Thompson, in 1845; she was born in New York.

Cotta John V. nurseryman; Sec. 12; P. O. Lanark.

Creps Irwin, farmer; Lanark.

Crinklaw Gilbert, earpenter; Lanark.

CRINKLAW WM. S. Blacksmith; P. O. Lanark; born in Toronto. Canada, in 1840; came to this Co., in 1864; holds office of City Alderman; he married Mary Reynolds in 1868; she was born in this Co.; has 4 children, Herbert, Ernest, Bernice and Mark.

Cross Chas. C. laborer; Lanark. Cross John M. laborer; Lanark.

DAME C. S. farmer and stock dealer; P. O. Lanark.

Daugherty Pat. laborer; Lanark. Davis J. M. plasterer; Lanark.

DAME DANIEL W. Whose portrait appears in this work, was born in Sandwich, Carroll Co., New Hampshire, on Feb. 8, 1820. On the death of his mother, which occurred when he was but four months old, he was taken to live with his grandparents, in Rochester, Stratford Co., N. H., where he lived till he removed to Rock Creek, Carroll Co., Ill., in June, 1857. At the death of his grandparents, at the age of 13 years, he was left to his own care, and has since, without pecuniary assistance, made his way in the battle of life, by his own energy of character. He obtained such education as was to be had in the common schools of his native state, with one term in Rochester Academy.

Mr. Dame, after arriving at the age of 21 years, was often called upon to serve his country in a public capacity, and filled various offices, from town, county and state, to Representative in the State Legislature, for 2 or 3 terms; was prominently identified in the construction of several railroads leading to the city of Rochester; married Miss Mary A. Roberts, of Milton, N. H., on Nov. 28, 1841; died Sept. 4 1846, leaving one daughter, Julia A.; married Sophia W. Worster, on April 12, 1847; have one son, Charles S.; lost one by first and three by last marriage. Dame located on Sec. 29, Rock Creek Tp., 160 acres, and has since added until he has about 500 acres in that farm. He purchased the land, and laid out the present thriving City of Lanark, under the au-spices of the Northern Ill. R. R. Co.; has been publicly identified with the growth and prosperity of Carroll Co., filling various offices in town and Co., and has represented Carroll and Jo Daviess Cos. in the State Legislature; has always been interested in educational matters, and de-

voted time and means to its promotion; has been prominently identified with the construction of several railroads in this state, acting in the capacity of superintendent, and locating agent and director.

We clip the following from the Rock

Island Argus:

The party left Port Byron at 7:30, on the W. W. Ry., in charge of D. W. Dame, Esq., one of the most gentlemanly railroad men it has ever been the fortune of travelers to meet. Mr. D. is a member of the State Legislature, and has a general superintending, under the Board of Directors, over all the concerns of the company, to execute all orders of the Board in matters relating to the right of way, surveys, location of road, making contracts for land, and materials for construction of the road. buildings, fixtures, engines, cars, and making repairs and improvements. At a meeting, held in the office of G. W. Pleasant, acting Judge of the Fifth Judicial District of Illinois, we quote from the following resolutions passed:

Resolved, That the excursion to Racine and Milwaukee, from which we have just returned, has been a most complete and delightful success in all respects, exceeding our highest expectations, for which we are chiefly indebted to the courtesy of the W. W. R. R. Co. and its gentlemanly officers and agents, who had us in their charge. That our acknowledgments are especially due to D. W. Dame, of Lanark,

one of the directors, etc.

Mr. Dame was elected the first mayor of the City of Lanark, where he now resides. He has retired from active life, and is enjoying in his pleasant home the fruits of his labors, in peace and quiet, and still takes a lively interest in county, state and national prosperity.

DAVIS M. R. Retired; Lanark; born in Washington Co., Virginia, in 1825; came to this Co., in 1842, and is one of the oldest settlers; he holds office of City Alderman.

DELAUNEY GEO. W. Dealer in Paints, Oils, Paper Hangings, Picture Frames and Stationery; Lanark; he was born in Mo., in 1838; came to this Co., in 1865; he married Miss Cynthia Peniston, in 1865, who was born in Georgia; they have one child living, Mary; lost three children, John G., Dora and Intian D.

Deibler J. B. farmer; Sec. 23; P. O. Lanark. Depue F. clerk cheese factory; Lanark.

Deuel H. farmer; Sec. 22; P. O. Lanark. Deuel, W. farmer; Sec. 22; P. O. Lanark.

Dewell, I., Jr., farmer; Sec. 22; P. O. Lanark. Diehl Conrad, harness maker; Lanark.

Diehl F. farmer; Sec. 23; P. O. Lanark. Diehl G. H. farmer; Sec. 22; P. O. Lanark.

P. O. Shannon; born in Penn., in 1842;

came to this Co., in 1867; owns 303 acres; he married Catharine Fry, in 1863; she was born in Canada; they have three children, Jacob, Emma and Agnes.

Diehl H. farmer; Sec. 22; P. O. Lanark. Dietrick Samuel, hotel keeper: Lanark.

Deiterman Lewis, laborer; Lanark.

Dimon G. W. farmer; Sec. 20; P. O. Lanark.

DIMON W. J. Farmer; Sec. 19; P. O. Lanark; born in Bradford Co., Penn., 1834; came to this Co., May 28, 1856; owns 290 acres; has held offices of School Director and Road Commissioner; married Mary J. Wood, in 1868; she was born in Conn; they have two children, Cornelius and William R.

Dindermann Frank, laborer; Lanark. Dinderman John, laborer; Lanark.

DINGEE EDGAR H. Lanark; born in West Chester Co., N. Y., 1824; came to this Co. in 1860; married Miss M. Sherlock, in 1859; she was born in N. Y.; has two children, Edgar H. and Lizzie, wife of R. B. Hower; he has held offices Supervisor, School Director, and Town Trustee, enlisted in the 7th I. V. C., Co. B, and served till discharged.

DIVENS JOHN, Farmer; Sec. 17; P. O. Lanark; born in Franklin Co., Pa., in 1822; came to this Co. in 1850; owns 109 acres; has held office of School Director nine years; he married Barbary Lamp, in 1853, who was born in Pa.; died in 1861; in 1862 he married Margaret Lamb; she was born in Ill.; he has two children, Henrietta and Elsie B.

Dore George P. shoe dealer; Lanark.

Dubble D. W. farmer; Sec. 6; P. O. Lanark. Dubble Joseph, farm; Sec. 6; P. O. Lanark. Dull Emanuel, nurseryman; Lanark.

**DUMBMAN HENRY,** Farmer; Sec. 36; P. O. Elkhorn Grove; born in Germany, in 1833; came to this Co. in 1855; owns 160 acres; he married Mary Peters, in 1858; she was born in Germany; has seven children: Ida, Frank, Lizzie, Henry, William, Anna, and Emma; lost one son,

Droyer P. J. laborer; Lanark.

EASTWOOD C. E. clerk, Lanark.

Ebbekee Lewis, farm; Sec. 24; P. O. Lanark. Eby J. R. merchant; Lanark.

Eckman D. G. farm; Sec. 17; P. O. Lanark.

Eick Jacob, retired; Lanark.

Elder T. J. painter; Lanark.

Ellsworth C. B. farmer; P. O. Lanark.

ELLSWORTH OLIVER, Farmer; Sec. 28; P. O. Lanark; born in Pa., 1816; came to this Co. in 1855; owns 80 acres; has held offices of School Director and Constable; he married Julia Beardsley, Nov. 9, 1837; she was born in Conn., in 1819; has three children living: Frances A., Emma E., and Charles B.; lost one daughter, Sarah S., wife of William Bussey. Emmert Josiah, bricklayer; Lanark.

**ESHELMAN M. M.** Editor; Lanark; born in Mifllin Co., Pa., in 1844; he lived three years in Ohio, and came to this Co. in 1864; he is associated with J. H. Moore and S. H. Bashor, as editor and publisher of the *Brethren at Work;* he married Lizzie A. Best, in 1865; she was born in Pa.; has six children: Olive, Vinnie, Harvey, Clara, Alvin, and Amy.

# FAGAN NICHOLAS, harness maker;

Flanagan J. H. shoemaker; Lanark. Flautt Jacob, farm hand; Lanark.

FLAUTT JOS. Farmer and Auctioneer; Sec. 8; P. O. Lanark; born in Washington Co., Md., 1815; came to this state in April, 1855, and to this Co. in 1867; owns 58 acres; he married Catharine Williard, in 1839; she was born in Md., and died in 1862; he married Sarah Haller, in 1865; she was born in Md.; has five children by first marriage: Cinderella A., Amanda, Catharine, Emma, and Jacob, and two by second marriage, Annie and George W.

FLETCHER BYRON, Retired Farmer; Lanark; born in Pa. in 1814; came to this Co. in 1839; has held offices of Justice of the Peace, Supervisor, and School Director; he married Miss L. A. Johnson, in 1837; she was born in Pa.; has two children, Simeon J., and Helen M., wife of Maj. G. A. Root.

FLICKINGER NOAH, Farmer; Sec. 16; P. O. Lanark; born in Ohio, 1836; came to this Co. in Feb., 1870; owns 160 acres; has held office of School Director; he married Rachel A. Ettling, in 1856; she was born in Ohio; has seven children: Adam H., David D., Lottie I., Cora B., William I., Eliza M., and John F.; lost one son, Lambert.

Foley Daniel, laborer; Lanark.

Forsythe John, agricultural implements; Lanark.

Foster J. E. janitor; Lanark.

Foulds Henry, post master; Lanark.

- FRANCK CHARLES W. Retired; Lanark; born in Pa., in Nov., 1835; came to this Co. in 1860; has held office of School Director: he married Mary E. Laffin, in 1861; she was born in N. Y.; has two children, William and Edwin.
- FRAZEY JOHN C. Farmer; Sec. 16; P. O. Lanark; born in Bedford Co., Pa., in 1849; came to this Co. in 1859; he married Miss Mary L. Taylor, in 1869; she was born in Pa.; has four children: Burt, Harry, Sarah, Olive.

FRAZEY NELSON, Retired Farmer; Lanark; born in Pa., in 1815; came to this Co. in 1858; owns 100 acres; he married Sarah Myers in 1838; she was born in Pa.; has five children: Emaline, George, Mary, John, and Amanda; lost three.

FRAZEY NOAH, Retired Farmer; Lanark; born in Pa., in 1812; came to this Co. in 1859; owns 80 acres land; married Elizabeth Maiken, in 1833; she was born in Pa.; have seven children; John W., Nathan D., Mary E., Wm. David, Emma J., Ella A. and Frank H.

## TANS DAVID, retired; Lanark.

Garrett Lyman D. clerk; Lanark. Garrison Freborn, gunsmith; Lanark. Gashan M. farmer; Sec. 21; P. O. Lanark. Gibbons Thomas, laborer; Lanark.

GIBBS R. B. Farmer; Sec. 14; P. O. Lanark; born in N. Y., in 1827; came to this Co. in 1863; owns 80 acres land; has served as School Director; married Mary E. Baker in 1869; she was born in Germany; they have six children: James H., Isaac N., John E., Arthur M., Joseph C. and George H.; he enisted in the 15th I. V. I., and served till the close of the war.

Gilbert R. L. sewing machines and organs; Lanark.

Glotfelty Ed.baker and confectioner; Lanark.

GLOTFELITY J. M. of Glotfelty Bros., Bakers, Confectioners and Fancy Grocers; born in Alleghany Co., Md., in Jan., 1844; came to this Co. in 1864; holds office of School Director; does a large Fire Insurance business, representing the following companies: Home, of N. Y.; North American, of Philadelphia; Phenix, of Brooklyn; Hartford, of Hartford; American, of Chicago, and German, of Peoria; married Miss Mary A. Gans, in 1865; she was born in Lee Co., Ill.; they have one child, J. W. Clay.

Godwin Richard, cheese mfg; Lanark.

Golden G. W. sewing machine agt; Lanark.


(RAHAM JAMES, Farmer; Sec. 8; P. O. Lanark; born in Nova Scotia, in 1834; came to this Co. in 1843; owns 120 acres land; has held office of Collector; married Miss Phœbe Reynolds, in 1859; she was born in Ohio; they have five children: Nellie, Edward W., Charles, Kate and Fanny.

Grant R. P. cloth agent; Lanark.

Grimes David, farmer; Sec. 11; P.O.Lanark.


GRISINGER CALVIN M. Farmer; Sec. 10; P. O. Lanark; born in Pa, in 1849; came to this Co. in 1869; married Sadie Fagan, in Dec., 1875.

GRISINGER WILLIAM, Farmer; Sec. 10; P. O. Lanark; born in Pa., in 1819; came to this Co. in 1869; owns 240 acres land; holds office of School Director;



Lucius & Thorp

COUNTY SURVEYOR ELK HORN GROVE.



married Miss Susan A. Barndoller, in 1846; she was born in Pa.; they have eight children living: Frank, Calvin M., George B., Mary E., Emma, Albert, Millie and Maggie; lost one son, John Wesley.

Grosh Philip, laborer; Lanark.

GROSSMAN JACOB, Farmer; Sec. 1; P. O. Lanark; born in Pa., in 1837; came to Co. in 1861; owns 151 acres land; has held offices of School Director and Commissioner of Highways; married Miss Sarah Stitzel, in 1864; she was born in Carroll Co.; they have three children: Emory C., born in Oct., 1865; Addie L., March, 1867, and Gertie E., Oct., 1870.

Grossman Jerry, school teacher; Lanark. Guenther Godfred, cooper; Lanark.

HALL CHARLES S. farmer; Sec. 21; P. O. Lanark.

HALLER J. Physician, Surgeon and Gynæcologist, Lanark; born in Washington Co., Md., July 17, 1836; came to this state in 1846, and to this Co. in 1862; he graduated at the Chicago Medical College in 1862; has held office of School Director 6 years, and Secretary of the Board of Trustees of the Town of Lanark, also Secretary of the Carroll Co. Medical Society, and Medical Examiner of the leading Life Insurance companies doing business in Illinois; married Miss Martha Miller in Feb., 1863; she was born in Md., and died in Sept., 1869; he afterwards married Mrs. Lizzie S. Hostetter, who was born in Pa.; has three children: Harry M., Anna B. and Frank H.; Mrs. Haller has one son by former marriage.

HAMILTON I. L. Grocer; Lanark; born in Pa., in 1834; came to this Co. in 1845; has carted wheat to Chicago and sold it for 40 cts. per bushel; sold dressed pork for \$1.25 per cwt.; married Miss Amanda Guyer, in 1856; she was born in Dauphin Co., Pa.; they have two children living: Luella M. and Le Roy; lost two children: Oscar W. and John N.

Hammon C. M. farmer; Sec. 2; P. O. Lanark.

HAMMOND EDWIN, Farmer; Sec. 12; P. O. Lanark; born in Washington Co., Md., in 1819; came to this Co. in 1857; owns 75 acres; has held office of School Director; married Mary Knode, in 1842; she was born in Md.; they have eightchildren: James, Zerusha, Althea, Angeline, Charles, Eliza, William and Mary.

Hammond Jas. farmer; Sec. 10; P.O.Lanark.

HARNISH M. E. Lumber Dealer; Lanark; born in Pa., in 1833; came to this Co. in 1857; has served as member of the City Council and School Trustee; married Miss A. H. Hershey, in 1858; she was born in Pa.; they have four children: Emerson, Frances, Harriet and Annie.

Harrigan William, laborer; Lanark.

HAWK A. M. Grain and Stock Buyer; Lanark; born in Freedom Tp., Carroll Co., in 1853; married Miss Ella S. Puterbaugh in 1877; she was born in this Co.

Haws Leroy, clerk, cheese factory; Lanark. Hay William, laborer; Lanark.

Hedgeman Cornelius, retired; Lanark.

Henkle J. W. retired; Lanark.

Hess John F. hardware; Lanark.

Hess Wm. H. merchant; Lanark.

HETH ALONZO, Farmer; Sec. 30; P. O. Lanark; born in New York in 1831; came to this Co., in 1848; owns 378 acres; holds office of School Director; he married Mary A. Parker, in 1856; she was born in Canada; has 2 children, Ernest E. and Frank D.; lost 4: Amelia, Freddie, Hattie and Nettie.

Heth John W. merchant; Lanark.

Hill D. A. carpenter; Larark.

Hill Jacob, farmer; Sec. 7; P. O. Lanark.

Hill Jesse, farmer; Sec. 7; P. O. Lanark.

Hill John, farmer; Sec. 7; Lanark.

Hill Josiah, farmer; Sec. 7; P. O. Lanark.

Hill Sam. farmer; Sec. 7; P. O. Lanark.

Hill V. retired farmer; Lanark.

Hixon Ezra, farmer; Sec. 3; P. O. Lanark.

HIXON REUBEN, Farmer and Proprietor of Lanark Nursery; born in Pa. in 1833; came to this Co., in 1859; owns 120 acres; has held office of School Director; he married Emaline Frazey in 1859; she was born in Pa.; has 2 children, Harvey P., and Sarah C.

Hixon William, laborer; Lanark.

Hodge Joel, farmer; Sec. 13; P. O. Lanark. Hodge Mark, farmer; Sec. 13; P. O. Lanark.

Hogan Thomas, laborer; Lanark. Horner Peter, farmer; Lanark.

Howard John, laborer; Lanark.

HOWER R. B. Firm of Hower & Copp, Bakers and Confectioners; Lanark; born in Pa., 1846; came to this Co. in 1869; he married Miss Lizzie Dingee, in 1871; she was born in New York; has 2 children; Edgar H. and Alfred.

Humberger Henry, farm hand; Sec. 8; P. O. Lanark.

SRAEL BERNARD, merchant; Lanark.

KEENEY E. J. blacksmith; Sec. 24; P. O. Lanark.

Keeney O. M. farm.; Sec. 27; P. O. Lanark.

KEENEY WM. E. Farmer; Sec. 27; P. O. Lanark; born in Pa., in 1818; came to this Co., in 1855; owns 160 acres; has held office of School Director; he married Sarah A. Skinner in 1840; she was born in Pa.; has 7 children: Wait S., Edward J., Oscar M., Griffin S., William

E., Jr., Mary E., and Parke; lost 2 sons and 1 daughter, Wait S., and Edward J.; enlisted in the 7th I. V. C., and served untill the close of the war.

KEMMERLING REUBEN, Farmer; Sec. 27; P. O. Lanark; born in Ohio, in 1840; came to this Co., in 1853; owns 235 acres; is School Director; he married Miss C. Schriner, in 1861; she was born in Germany; has four children: Zipporah, Clinton, Joshua, Milton.

Kennedy Michael, farmer; Lanark. Kendle E. J. farm laborer; Lanark. Kingery Daniel, retired; Lanark.

HINKADE, W. S. Farmer; Sec. 18; P. O. Lanark; born in this Tp., in 1853; rents 200 acres of his father; he married Elizabeth Belding, Aug. 31, 1875; she was born in Pa.; has one child, Hattie J.

Kinkade Z. B. retired; Lanark.

Kimmel J. farmer; Sec. 15; P. O. Lanark. Kimmel M. farmer; Sec. 21; P. O. Lanark. Kimmel W. farmer; Sec. 20; P. O. Lanark.

AIRD JOHN, Retired Farmer; Lanark; born in Ohio, in 1817; came to this Co., in April, 1837; owns 950 acres; he married for his first wife, Elizabeth B. Beatty, who was born in Pa.; his second wife was Christine Eshelman; he has six children: William R., John E., James M., Sarah A., Amelia and Joseph; lost 2, Mary E., and Abraham.

Laird James M. farmer; Lauark. Laird John E. farmer; Lanark.

AMOREAUX JOHN, Farmer; Sec. 33; P.O. Lanark; born in Pa., in 1831; came to this Co. in 1857; owns 160 acres land; has been School Director for 10 years; married Eliza Cross, in 1859; she was born in Bradford Co., Pa.; has four children: Edwin E., Walter, Franklin and Mary.

Lamoreaux M. farm; Sec. 27; P.O. Lanark. LAMOREAUX SAMUEL, Farmer; Sec. 33; P.O. Lanark; born Luzerne Co., Pa., in 1828; came to this Co. in 1857; owns 160 acres land; has held office of School Director; married Phæbe Wilcox, in 1849; she was born in Pa.; have fifteen children: Bent, Bertha, Bethia, Maria, Reuben, Clara, William, Georgeanna, Emma J., LeRoy, Cora D., Lizzie, Samuel, David and Clarence; lost one child.

Lamoreaux W.J. carpenter; S.35; P.O. Lanark.

LELAND ERASTUS D. Professor of Music; Lanark; born in Holliston, Mass., Sept. 13, 1828, and lived with his parents until 13 years of age, when he went to Westborough, Mass.; remained there two years; learned the shoemaker's trade; then returned to Holliston, and engaged in the manufacture of shoes and studying music; remained there until the

Fall of 1851, with the exception of about six months, which were spent at Bangor, Me., where he clerked in a grocery store; Oct. 31, 1850, he married Serena C. Morgan, in Holliston, Mass.; in 1851, went to Vt., and worked at his trade; his wife died at East Randolph, Vt., May 11, 1852; married Harriet A. Persons, Nov. 24, 1852; in the Fall of 1854, moved to Erie, Pa., where he continued his business of shoemaking; in 1857, moved to Monroe, Wis., and there commenced to make a business of teaching vocal music; while living in Monroe he organized the "Nationals," a concert troupe, well known throughout the Northwest; in this undertaking he was ably assisted by his sister, Mrs. Henry Foulds, who was noted for her rich so-prano voice; Mrs. Foulds remained with the troupe during its existence; while living in Monroe, June 3, 1864, his wife died; in Aug., 1866, he moved to his present home, and has lived here ever since, with the exception of three years, during which he made Freeport, Ill., his home; March 11, 1867, married Susan C. Newcomer, who was born in Northumberland Co., Pa., Dec. 23, 1832; during the past twenty years the Professor has been engaged in teaching music in all parts of the Northwest, having taught in Aurora, Bloomington, Monmouth, Freeport, Ill., Adrian, Mich., Salem, O., Des Moines, Iowa, and has been engaged in the public schools of various Western cities, among which are Lincoln, Neb., and Freeport, Ill.; has seven children living: Effendi P., Hattie S., Henry F., Adela C., George N., Clara May and Ella P.; lost one child, Ploomey S.; was a staunch democrat until the breaking out of the war, since which time he has worked with the republican party.

Lepman David, merchant; Lanark. Lichty David, retired farmer; Lanark. Lichty Levi, farm; Sec. 22; P.O. Lanark. Lichty Milton, farm; Sec. 22; P.O. Lanark. Lines Frank, teacher; Lanark.

Lines Samuel, laborer; Lanark. Lines Washington, laborer; Lanark.

Linskell John, farm; P.O. Lanark.

LIVINGOOD ELIAS P. Farmer; Sec. 21; P.O. Lanark; born in Pa., in 1847; came to this Co. in 1854; owns 160 acres land; married Miss Ellen Miller in 1868; she was born in Pa.; has two children, Sadie A. and Mary S.; lost one son, Theodore J.

LIVINGOOD JOSEPH, Farmer; Sec. 16; P.O. Lanark; born in Pa. in 1853; came to this Co. in 1854; owns 160 acres; married Miss Susan Miller, in 1874; she was born in Pa.; has one child, Willie. Lloyd J. C.

LONG DAVID B. Constable; Lanark; born in Pa. in 1822; came to this Co. in 1856; has held offices of Highway Commissioner, School Director and Constable: married Sarah Kounson, March 29, 1846; she was born in Pa.; has six children: William, Margaret C., Emma J., Octavius L., Carrie F. and Mollie.

Lower David, retired; Lanark.

LOWELL DAVID, Dealer in Lime and Stone; Lanark; born in St. Lawrence Co., N. Y., in 1836; came to this Co. in 1867; married Jane A. Bailey, in Sept., 1855; has seven children: Charlotte E, Harriet J., Gertie, Fred F., Albert F., William P. and Ida; lost two children.

Lowell Amos, teamster; Lanark.

OWIS WM. W. Editor; Lanark; born in England, in 1849; came to this LOWIS state in 1854, and to this Co. in 1865; he is associated with F. H. B. McDowell, as editor and proprietor of the Carroll Co. Gazette; married Miss Mary Newcomer, Jan. 6, 1870; she was born in Freeport; lost one child, Orester W.

Lowman D. J. farmer; Sec. 1; P. O. Lanark.

M<sup>cCOOG</sup> MICHAEL, farmer; Sec. 14; P. O. Lanark.

McCOY S. B. Farmer; Sec. 7; P. O. Lanark; born in Washington Co., Virginia in 1835; came to this Co. in 1842; owns 160 acres; he married Mary C. Lower, Dec. 19, 1872; she was born in Penn.; has two children, Frank H. and Ethel May.

McCOY W. F. M. Farmer; Sec. 7; P. O. Lanark; born in Washington Co., Virginia, 1837; came to this Co. in 1842; owns 120 acres; he married Mary Hallowell, in Dec., 1867; she was born in Penn.; has one son, Geo. P.

McDOWELL F. H. B. Editor; Lanark; born in Freeport, in 1854; came to this Co. in 1876; he is associated with Wm. Louis, as editor and proprietor of the Carroll Co. Gazette; he married Miss A. F. Magnusson, in 1876; she was born in N. Y. McMullen Wm. M. farm hand; Lanark.

McNamer A. farmer; Sec. 31; P. O. Lanark.

MANNING I. M. Farmer; Sec. 24; P. O. Lanark; born in Knox Co., Ohio, in 1818; came to this Co. in 1842; has held offices of School Director, Assessor, Collector, and Supervisor; he married Rebecca Har mon, in 1845; she was born in Maryland, in 1825; has three children; William, Anna and Cora; lost one son, Milford.

MANNING N. W. Farmer; Sec. 25; P. O. Elkhorn Grove; born in Knox Co., Ohio, in 1830; came to this Co. in 1851; owns 576 acres; has been School Director; he married Miss M. J. Schaffer, July 3, 1863; she was born in Ohio; has four children: Wm S., Martha A., George N. and Marshal O.; lost one son, Ira P.; he enlisted in the 34th I. V. I., and served till the close of the war.

MARR AUGUST, Firm of Marr & Schaad, butchers, Lanark; born in Ogle Co. in 1854; came to this Co. in Feb., 1876; married Mary Nicodemus, Feb. 29, 1876; she was born in Lima Tp., in 1854; has one child, Lillie May.

Martin Joseph; clerk; Lanark.

MASTIN C. A. Saddle and Harness Maker; Lanark; born in N. Y., in 1851; came to this Co. in 1873; he married Miss A. W. Robson, in 1874; she was born in England; has one child.

Mastin F. R. retired elergyman; Lanark.

Matheny G. H. farm hand; Lanark.

Mathina Henry, laborer; Lanark.

Mershon E. H. farmer; Lanark.

MERSHON T. O. Physician; and Surgeon; Lanark; born in Fleming Co., Ky., in 1818; he lived in Iowa from 1856 to 1871, at which time he came to this Co.; he has practiced medicine for 38 years; he married Miss Mary J. Secrest, in 1844; she was born in Ky.; he has four children: Sarah A., James W., Elias H. and Addie Douglass.

Metzger Philip, clerk Lanark Hotel.

MEYERS B. K. Farmer; Sec. 16; P. O. Lanark; born in Lancaster Co., Pa., in 1847; came to this Co. in 1874; owns 80 acres; he married Amanda Eckman, in 1870; she was born in Pa.; has two children: Francis F. and Christian M.

Meyers George H.

Meyers J. H. wagon maker; Lanark.

Meyers J. J. farmer; Sec. 1; P. O. Shannon.

MEYER MARTIN, Farmer; Sec. 33; P. O. Lanark; born in Somerset Co., Pa., March 11, 1815; his early education was limited, not attending school quite six months, educated himself by his own efforts and taught school for 13 years during the winter season; engaged in survey-ing and was elected County Surveyor of Somerset Co., in 1853; was much interested in the church and was elected deacon and then minister 1st degree, and minister 2d degree; he came with his family to Carroll Co., Nov. 19, 1863; engaged in farming; was elected minister 3rd degree and or-dained elder or bishop, and is house-keeper of the Milledgeville Church; married Sarah Witt, from Berlin, Somerset Co., Pa., Aug. 21, 1836; she was born Nov. 27, 1820; they have 15 children: Mary, Adaline, Harriet, Rebecca, David, William, Elias, Sarah, Michael, Anna, Elizabeth, Lydia, Martin W., George and Susan.

Meyers M., Jr., farmer; Sec.33; P.O. Lanark. Meyers William M., farmer; P. O. Lanark.

MICHAELS JACOB Farmer; Sec. 11; P. O. Lanark; born in Ill., in 1848; came to this Co. in 1857; rents 240 acres of Scott Cowan; he married Miss Sarah Schnee in 1868.

Michaels Joseph.

MILLARD JAMES EDGAR, Superintendent of Public Schools for Carroll Co.; Lanark; born in Campbell, Steuben Co., N. Y., Oct. 7, 1831; removed to Tioga Co., Pa., in 1861; resided there until 1865, when he came to Milledgeville, this Co.; settled in Lanark in 1866, where he still resides; has been a republican since the organization of that party; was editor and proprietor of the Lanark Banner for three or four years; is a thorough, practical educator, most of his life having been devoted to teaching and literary pursuits; was elected to the office of Superintendent of Schools for Carroll Co. in the Fall of 1869, after a spirited contest, by a majority of only four votes, which position he has since filled; is now serving his third term of four years, having been elected in 1877 without organized

opposition; the present efficient condition

of the schools of the Co. shows very con-

clusively that their care and supervision

have fallen into the proper hands; married Miss Hannah D. Hammond, of Campbell, Steuben Co., N.Y., Oct. 17, 1855; has one son, Norman, born in Bradford, Steuben

Co., N.Y., Dec. 13, 1857.
Miller Cyrus, farmer; P. O. Lanark.
Miller David, laborer; Lanark.
Miller Geo. W. clerk; Lanark.

MILLER HIRAM M. Farmer; Sec. 21; P. O. Lanark; born in Pa., in 1840; came to this Co. in 1865; owns 120 acres land; married Miss Rosanna Hoover, in 1867; she was born in Pa.; have two children: Mary Alice and Calvin Ira; lost one son, Baton E.

Mishler Fred. confectioner; Lanark.

Mizemer W. H. laborer; Lanark. Moffett T. M. druggist; Lanark.

Moor D. farmer; Sec. 34; P. O. Lanark.

MOORE J. H. Editor; Lanark; born in Va., in 1846; lived in Woodford Co., Ill., Cedar Co., Mo., and in Adams, Cass and Champaign Cos., Ill.; he was elected to the University, in 1868; settled in this place in 1876, and is associated with M. M. Eshelmen and S. H. Bashor as editor and publisher of the Brethren at Work; married Mary S. Bishop, in 1872; she was born in Ind., and moved to Champaign Co., Ill., at an early age, where she remained until married; have two children: Geo. B. and Jas. M.

MOORE MALLERY, Farmer; Sec. 34; P. O. Lanark; born in Pa., in 1838; came to this Co. in 1861; owns 160 acres land.

Moore Wm. farmer; Sec. 34; P. O. Lanark.

MORRIS DAVID, Farmer; Sec. 35; P. O. Lanark; born in Bradford Co., Pa., in 1833; came to this Co. in 1856; owns 144 aeres land; married Mary Jacques, May 30, 1876; she was born in Pa., and died in 1877. MORRIS JOHN, Farmer and Stock Raiser; Sec. 32; P. O. Lanark; born in Bradford Co., Pa., in 1831; came to this Co. in 1854; owns 480 acres land; holds office of School Director; married Miss Sarah Copp, in 1862; she was born in N. H.; have two children: George and Baby; lost two.

Myers Christ, carpenter; Lanark.

Myers Geo. farmer; Sec. 33; P. O. Lanark. Myers H. L. farmer; Sec. 1; P. O. Shannon.

MYERS JASPER T. Farmer; Sec. 1; P. O. Shannon; born in Orange Co., N. Y., in 1821; came to this Co. in 1862; owns 160 acres land; has served as School Director; married Esther Hoyt, in 1850; she was born in Conn.; have six children: Hendricks L., Jason J., Jasper F., Marion, Martin and Myra; lost two: Emma and Maltbie.

Myers W. T. farmer; Sec. 33; P. O. Lanark.

NEWCOMER D. O. farmer; Lanark.

Newcomer Geo. retired farmer; Lanark. Newcomer T. W. ditcher; Lanark.

NICHOL ELLIOTT, Farmer; Sec. 2; P. O. Lanark; born in Scotland, in 1825; came to this Co. in 1859; owns 160 acres land; holds office of School Director; married Mary Scott, in 1858; she was born in Scotland; have six children: Elizabeth, Robert S., George W., Agnes, Thomas and Elliott; lost one son, Walter.

NOBLE BENJ. Grocer; Lanark; born in Bristol, Eng., in 1822; came to this country in 1844; lived 9 years in Mass., and 3 years in Australia, previous to his coming to Carroll Co. in 1861; has held office of School Director, and holds office of Justice of the Peace; married Mary White, in 1843, who was born in England, and died in 1857; married Hannah H. Perry, in 1865; she was born in N. Y.; has seven children: George W., Ada W. and Thursa S., by first marriage; Althea R., Harriet H., Herbert and Baby, by second marriage.

O'KIEF TIMOTHY, retired; Lanark.

OBER SAMUEL, Farmer; Sec. 33; P. O. Lanark; born in Penn. in 1813; came to this Co. in 1869; owns 227 acres land; married Mary Lichty, in 1837; she was born in Pa.; lost two children: Jacob and Elizabeth; have four grandchildren: Samuel, Joseph, Mary and Annie Miller.

Oldt F. F. T. principal public schools; Lanark.

Olmsted Edson P. farm hand; Lanark.

PALEY JOHN, Cashier First National Bank of Lanark; born in England, in 1848; came to this Co. in Feb., 1871; married Miss H. Hollister, in 1872; she was born in N. Y.; have two children: Robt, M. and Clara.

Parker Wm. retired; Lanark.

Parsons R. farmer; Sec. 3; P. O. Lanark.

Paul Jacob, farmer; Sec. 13: P. O. Lanark.

Paynter John, teamster; Lanark.

Peck J., Sr., retired farm; S. 17; P. O. Lanark. Peck J., Jr., farmer; Sec. 17; P. O. Lanark. Peck J. H. farmer; Sec. 17; P. O. Lanark.

Peck L. farmer; Sec. 34; P. O. Fremont.

Peek S. J. farmer; Sec. 17; P. O. Lanark. Peters C. farmer; Sec. 36; P. O. Fremont.

PETERS JOHN, Farmer; Sec.36; P.O. Elkhorn Grove; born in Germany, in 1831; came to this country in 1852, and to this Co. in 1854; owns 220 aeres of land; has held office of School Director; married Theodora Schriner, in 1855; she was born in Germany, and died in 1862; then married Mary Snoble, in 1863; she was born in Pennsylvania; has two children by first marriage, Adella and Catharine; six by second; Reuben, Frank, John, Albert, Melinda and Lauraetta.

Pierce R. M. carpenter; Lanark.

Pierce William, Lanark.

Plock C. farmer; Sec. 24; P. O. Lanark.

Plock H. farmer; Sec. 24; P. O. Lanark.

Pollock J. A. painter; Lanark.

Porter John B. physician; Lanark.

Porter P. physician; Lanark.

Porter P. P. druggist; Lanark.

Price John T. butter dealer; Lanark.

Puterbaugh Calvin, teacher; Lanark.

PUTERBAUGH F. P. Farmer; Sec. 18; P. O. Lanark; born in this Co. in 1851; rents 170 acres of his father; he married Bertha Lutz, in 1876; she was born in Penn.

PUTERBAUGH H. S. Druggist, Chemist and Bookseller; born in Carroll Co., in 1850; has been established in business five years.

RAHN JOHN, farmer; P. O. Shannon.

RAHN CONRAD, Farmer; Sec. 13; P. O. Shannon; born in Ogle Co., 1847; come to this Co. in 1849; owns 62 acres; he married Catharine Snoble, in 1867; she was born in Penn., and died June 3, 1873; he married Maggie Dill, in 1874; she was born in Germany; has six children by first marriage, William O., Henry S., Mary E., George, Frank and John E.; two by second marriage, James O. and Elmer.

RAHN JOHN C. Farmer; Sec. 24; P. O. Shannon; born in Germany, in 1844; came to this Co. in 1849; owns 80 acres; he married Mary E. Messner, in 1867; she was born in Penn.; they have three children, Clinton A., Ida J. and John A.; Mr. Rahn enlisted in the 15th I. V. I., and served until the close of the war.

Ramson H. farmer; Sec. 34; P. O. Lanark.

Ranson G. farmer; Sec. 35; P. O. Lanark.

RANSON MINER, Farmer; Sec. 35; P. O. Lanark; born in Penn., in 1813; came to this Co., in 1852; owns 120 acres; he married Elizabeth Shonk, in 1838; she was born in New Jersey; they have eight children, Elsia, Charles, Caleb, Keturah, Michael, George, Harrison and Rhoda; lost three; Charles enlisted in the 15th I. V. I., and served until the close of the war; Caleb enlisted in the 34th I. V. I., and was wounded at Stone River.

Rapp Lewis, blacksmith; Lanark.

Redline John G. tinsmith; Lanark.

RENNER WM. Retired Farmer; Lanark; born in Hagarstown, Maryland, in 1807; he came to this Co.,in 1837; he carted wheat to Chicago and sold for forty cents per bushel; has sold dressed pork for \$1.00 per 100 pounds; he made the first trail from North Grove to Wilson's Mills; has held offices of School Director, Highway Commissioner and Assessor; he married Miss Mary A. Rench, in 1831; she was born in Maryland; they have ten children living, Rebecca, Simon P., John D., William H., Samuel I., Eli P., Elizabeth J., Annie, David B., Daniel A.; lost one son, Theodore.

REYNOLDS HENRY, Retired; Lanark; born in Essex Co., N. Y., in 1806; he removed to Ohio, in 1827; he lived in Michigan seven years, and built twenty miles of the Michigan Southern R. R., and came to Carroll Co., in 1844; has held offices of County Commissioner, School Trustee, School Director and Supervisor; he married Miss Eleanor Haward, April 29, 1827; she was born in N. Y.; they have seven children living, Lewis, Phæbe A., Josephine, Charles, George, Mary and John; lost four; their sons, William and Charles, enlisted in the 96th I. V. I.; the former was brutally murdered after his surrender, at a skirmish near Ringgold; one son, Robert, enlisted in the 15th I. V. I., and was the first man enlisted in Carroll Co.; he served three years.

REYNOLDS J. L. Firm of Reynolds & Graham, Dealers in Dry Goods, Groceries, Boots and Shoes, Hats and Caps; Lanark; born in Carroll Co., in Feb. 1851; he married Miss Carrie Goodell, in 1873; she was born in this Co.; has two children, Flora and Fannie.

RINEHART HENRY A. Farmer; Sec. 2; P. O. Lanark; born in Md., in 1840; came to this Co. in 1870; owns 93 acres; he nearried Miss A. E. Lowman in Feb., 1866; she was born in Ogle Co.; has three children: Theodore, Sarah J., and Genora.

Rister Henry, farm; Sec. 27; P. O. Lanark.

ROBINSON ANDREW, Farmer; Sec. 31; P.O. Lanark; born in N. Y.,

1810; came to this Co. April 7, 1854; owns 322 acres; has held office School Director; he married Afla Smith in 1833; has seven children: Alanson B., William H., Sarah, John, Lydia A., Perry, and Andrew.

Robinson Henry, farm; Sec. 31; P.O.Lanark.

ROBINSON W. H. Farmer; Sec. 15; P. O. Lanark; born in Seneca Co., N. Y., in 1840; came to this Co. in 1856; owns 120 acres; holds office of School Director; he married Miss Cornelia Becker in 1868; she was born in Pa.; has three children: Harry, Hattie, and Virgii.

ROOT G. A. Farmer; Sec. 15; P. O. Lanark; born in Conn. in 1839; owns 120 acres; has held offices of School Trustee and Assessor, and holds office of Supervisor; he enlisted in the 7th I. V. C., as a private, and was promoted to Sergeant, then to 2nd Lieutenant, and 1st Lieutenant, and served as Adjutant three years, and was promoted to Major; he was at the siege and battle of Corinth, Iuka, Colliersville, Nashville, Franklin and in Grierson's Raid, and was mustered out after serving four years and three months; he married Helen Fletcher in 1866; she was born in Carroll Co.; has three children: Anna, Fletcher, and Lizzie.

Rose N. R. city marshal; Lanark. Ross William, wagon maker; Lanark. Roth Conrad, boot and shoe dealer; Lanark. Rowland Augustus M. clerk; Lanark.

Rowland M. clerk; Lanark.

Roger David B. carpenter; Lanark.

Rupp David, farmer; Brink Place.

RUTHRAUFF JOHN R. Carpenter; Lanark; born in Franklin Co., Pa., in 1833; came to this Co., June 13, 1856; holds offices of Collector and City Alderman; he married Mary A. Garner in 1858; she was born in Carroll Co.; has two children, Millie Bell and Laura May.

SANTMAN ELIAS, farm hand; Lanark.

Santiman John, farm hand; Lanark. Schaffer John.

Schadt Philip, butcher; Lanark.

SCHREINER GEORGE, Farmer; Sec. 34; P. O. Lanark; born in this Co. in 1848; owns 166 acres; he married Louisa Bond in 1872; she was born in England; has two children, May and Jennie.

SCHREINER GEORGE H. Farmer; Sec. 36; P. O. Lanark; born in Germany in 1808; came to this Co. in 1845; owns 149 acres; he married Elizabeth Rahn in 1835; she was born Germany; has seven children: Peter, Christiana, Warner, Theodore, George, Mary and John.

SCHREINER JOHN H. Farmer; Sec. 25; P. O. Lanark; born in this Co. in 1852; owns 80 acres; he married Lucy Fry, in 1876; she was born in Ogle Co.; has one child.

SCHREINER PETER, Farmer; Sec. 36; P. O. Lanark; born in Germany in 1835; came to this Co. in 1845; owns 520 aeres; holds office of School Director; he married Miss Catharine Peters, in 1855; she was born in Germany; seven children: John, Christiana, Adelaide, Wesley, Melinda, Rosa, and Albert.

SCHREINER THEODORE, Farmer; Sec. 26; P. O. Lanark; born in Germany in 1842; came to this Co. in 1845; owns 80 acres; he married Elizabeth Miller, in 1863; she was born in Germany; has three children: Charles Henry, Cpori, and Ezra.

SCHREINER W. Farmer; Sec. 26; P. O. Lanark; born in Germany in 1841; came to this Co. in 1845; owns 165 acres; he married Miss Catharine Miller, in 1861; she was born in Germany; has two children, Amelia and Mary.

Schoen Carl, harness maker; Lanark.

Schrock Josian, farmer; P. O. Lanark.

Schumeker Levi, farmer; Lanark. Scott Lafayette, farmer; P. O. Lanark.

SCOTT SAMUEL, Farmer; Sec. 18; P. O. Lanark; born in N. J. in 1826; came to this Co., June 15, 1849; owns 180 acres; holds office of School Director; he enlisted in the 34th I. V. I., and served until the close of the war; he married Mrs. Margaret Newman (whose maiden name was Neikirk), in 1851; she was born in Md.; has eight children: Mary E., Alice J., Olive R., Manasses N., Lizzie R, Laura V., Milo W., and Maggie.

Scovil B. G. farmer; Lanark.

SHAFFER JACOB, Farmer; Sec. 28; P. O. Lanark; born in Pa., 1815; came to this ('o. in 1852; owns 120 acres; holds office of School Director; he married Miss Susan Powers, in Feb., 1838; she was born in Pa.; has eight children: Joshua, Samuel T., Jemima, John, Catharine, Jacob, Emma, and Franklin; lost two, William and Ellen J.

Sheller J. G. tailor; Lanark.

Sherwood G. W. banker; Lanark.

Sherwood Warren, laborer; Lanark.

Farmer; Sec. 2; P. O. Lanark; born in Ohio, in 1840; came to this Co., in 1852; own 120 acres; she married John Shiley in 1861; he was born in Pa., and was Lilled by lightning Oct. 29, 1875; has 4 children, Laura A., William S., Elda A., John N.

SHILEY TOBIAS, Farmer; Sec. 12; P. O. Lanark; born in Northumberland Co., Pa., in 1819; came to this state in 1845, and to this Co. in 1867; owns 325 acres; has held office of School Director; he married Elizabeth Hornberger in 1839;

she was born in Pa.; has 12 children: John, Susanna, Tobias H., Ben, William, Henry, Sarah, Peter, Catherine, Samuel, Mary, and Amanda M.

Shiley, Wm. farmer; Sec. 12; P. O. Lanark. Shirey Charles, baker; Lanark.

Shively Christian, retired; Lanark.

Shultz F. M. farmer; Sec. 6; P. O. Lanark. Shultze H. D. Christian Lutheran Church; Lanark.

Public; born in Winnebago Co., April 11, 1838; he came to this Co., in 1859; has been in the business 13 years; he was the first police magistrate of the town, and the first City Attorney under city organization; has held office of Justice of the Peace 16 years, and Town Clerk; he does a general collecting business for Carroll Co.; he married Miss Emily A. Manning, in 1861; she was born in Ohio; has 3 children, Jennie, Rosa and Hattie.

Sickles Geo. A. farm hand; Lanark.

Siry Casper, farmer; Sec. 14; P. O. Lanark. Sleer John A. carpenter; Lanark.

Slick J. N. clerk; Lanark.

er; Lanark; was born in Maryland in 1822; came to this Co., in 1853; has held offices of Highway Commissioner and School Director; he married Elizabeth Sedy in 1847; she was born in Maryland; has 5 sons, George C., Jeremiah Luther, David A., John N., and Jerome Roscoe.

Slifer Ezram, farmer; Sec. 19; P.O. Lanark. Slifer Henry, retired farmer; Lanark.

- SMITH ADAM, Farmer; Sec. 23; P. O. Lanark; born in Germany in 1819; came to this Co. in 1856; owns 85 acres; he married Fredrika Dowilder, in 1846; she was born in Germany; has 5 children, Charles, William, Louisa, Mary and Catherine; lost 3 children.
- SMITH GEO. A. Station Agent, Lanark; born in Wisconsin, in 1841; came to this Co., in 1868; he enlisted in the 2d Ia. V. I., and was wounded at the first battle of Fort Donelson; he married Miss Hattie M. Platt, in 1866; she was born in New York; has three children, Mazie, Geo. H. and Homer F.

Smith Patrick, laborer; Lanark. Smith Wm., R. R. hand; Lanark.

Snyder D. H. carpenter; Lanark.

Snyder Sam. A. laborer; Lanark.

P.O. Lanark; born in Pa., 1816; came to this state in 1849; owns 80 acres; has served as School Director; he married Elizabeth Viger, in 1848; she was born in Pa., and died Jan. 1, 1877; has 8 children, Ellen, Hiram, Columbus, John, Nelson, Amanda, George, and Marcus; lost 2; he has carted his pork to Galena, and sold

for \$1.50 per cwt., and eggs for 3 cts., and butter 6 cts., all in trade.

Speicher Christian, Lanark.

STALEY W. G. Restaurant and Confectionery; Lanark; born in Ohio, in 1852; came to this Co., June 21, 1876; he married Miss Katie Tomlinson, in 1877; she was born in Ohio.

Steffy Solomon.

STEVENS JAMES S. Farmer; Sec. 22; P. O. Lanark; born in Pa., in 1826; came to this Co. in 1854; owns 280 acres; has held offices of School Director and Road Commissioner, and was the first Town Clerk after the organization of the Tp; he married Miss Emily Birge, in 1851; she was born in Pa.; has I son, Oscar.

Stickler Fred. drayman; Lanark.

Stein Conrad, Lanark.

- STILES JOHN S. Farmer; Sec. 5; P. O. Lanark; born in New York, in 1819; came to this Co., in 1865; has held office of Collector; he married Nancy Snell in 1851; she was born in New York; has 3 children, J. Stephen, George S. and Jessie L.
- STEINEMAN JOHN Farmer; Sec. 3; P. O. Lanark; born in Germany, 1834; came to this Co. in 1860; owns 80 acres; his father, Bernard Steineman, enlisted in the 92d I. V. I., and died from accident received while in pursuit of the enemy near Nashville.
- STEINEMAN MARTIN Farmer; Sec. 6; P. O. Lanark; born in Germany, Jan. 26,1832; came to this Co., in Oct., 1855; owns 175 acres; he married Miss Mary Sivelly, in 1854; she was born in Pa.; has 8 children: Lizzie, Emma, Lillie, Charles, Olive, Victor, Scott and Maud.
- STITT JOHN, Farmer; Sec. 10; P. O. Lanark; born in Franklin Co., Pa., in 1815; came to this Co. in March, 1864; owns 40 acres; has held office of School Director; married Margaret Wilt in 1839; she was born in Pa.; they have two children: John and Elizabeth.

Stitt John, Jr., farmer; P. O. Lanark.

Stone C. W. stock and grain dealer; Lanark.

- STOUFFER P. B. Dealer in Groceries, etc.; Lanark; born in Pa., in 1830; came to this Co. in 1854; has held office of School Director for many years; married Miss Mary Miller, Sept. 10, 1850; she was born in Washington Co., Md.; have two children: John W. and Emma Kate.
- STOVER E. Manufacturer of the Stover Wind Pumps and Barbs for fence wire; Lanark; born in Franklin Co., Pa., in 1828; came to this Co. in 1853; has held office of School Director; married Miss Sarah I. Moffett, in 1856; she was born in Carroll Co.; they have two children; Robert and Frank.

STRANG W. G. Blacksmith; Lanark; born on the line between N. Y. and Pa., in 1814; came to Ogle Co. in 1836, and to this Co. in 1863; married Mary M. Lowell, in 1847; she was born in N. Y.; they have six children: Mary M., Alice J., Martha A., Clara A., Willie and Nellie.

SWORD HENRY, Retired; Lanark; born in Pa., in 1806; came to this Co. in 1847: married Miss Hannah Martin, in 1831; she was born in Pa.; they have five children: Elizabeth, Catharine, Martin, James O. and Susan.

Sward M. V. pressman; Lanark.

Syforth Ed. watch mkr. and jeweler; Lanark.

TABRE G. C. Lanark.

Tabre O. B. hotel keeper; Lanark.

TALLMAN JOHN, Farmer; Sec. 23; P. O. Lanark; born in Pa., in 1841; came to this Co. in 1866; owns 120 acres; holds office of School Director; married Sarah Sarber, April 10, 1868; they have four children: Ellen P., Jacob A., Ada F., Cora A.; lost one daughter, Anna M.; he enlisted in the 173d Pa. V. I., and served 10 months; he afterwards enlisted in the 9th Pa. V. C.

TALLMAN MATHIAS, Lanark; born in Pa., Sept. 12, 1833; came to this Co. in Dec., 1866; owns 160 acres; has held office of School Director; married Miss Sallie Buffing, in 1855; she was born in Pa.; they have seven children living: Henry F., George W., Amanda, Birdie, Edward, Luella and Baby; lost three children: John J., Annie M. and Maria E.

Taylor W. S. farmer,

Teachout Henry, horse buyer; Lanark.

Teachout Henry, Jr., painter: Lanark.

Thompson M. B. farm; Sec. 32; P. O.Lanark. Thompson R. A. retired farmer; Sec. 31; P. O. Lanark.

Thompson W. L. well digger; Lanark.

Thompson W. P.

Tomlinson Andrew, Lanark.

TRESCOTT M. Lumber Dealer; Lanark; born in Penn, in 1825; came to Ogle Co. in 1825, and to this Co., in 1861; has held offices of Town Trustee, Supervisor, School Trustee, School Treasurer, and is the Mayor of the city: he married Miss Mary J. Powell, in 1863; she was born in Ohio; they have four children, Edwin M., Wm. S., Charles E. and Buritt G.

Trum C. farmer, Sec. 26; P. O. Lanark.

VALENTINE J. T. Grocer; Lanark; born in Washington Co., Maryland, in 1839; came to this Co., in 1876; he married Miss Cressia K. Hartley, in 1865; she was born in Washington Co., Maryland; they have three children, Maudie A., Ida S. and Cora M.

WALES C. E. hardware; Lanark.

WALES H. W. Physician and Surgeon; Lanark; born in Ogle Co., in 1840; came to this Co., in 1864; was educated at the Hahnemann Medical College, Chicago; he married Miss Lizzie Muir, in 1865; she was born in N. Y.; they have three children, Albert, Fred and Henry W.

WALES R. P. Physician and Surgeon Lanark; born in Ogle Co., in 1838; came to this Co., in 1859; has practiced medicine for seventeen years; he married Miss Anna Belding, in 1863; she was born in Penn.; they have two children, Albertine M. and Marianna.

WALTER CALEB, Farmer; Sec. 5; P. O. Lanark; born in Union Co., Penn., 1829; came to this Co., in 1851; owns 102 acres; he married Miss Isabel O'Neal, in 1853; she was born in N. Y.; they have two children, Sarah and Mary.

WARNER ELL, Farmer; Sec. 34; P. O. Lanark; born in Penn., Feb. 20, 1813; came to this Co., in 1869; owns 80 acres; he married Sallie A. Cole, in 1844; she was born in Penn., and died in 1875; has two children, Jerub A. and Phinis.

Waters Josiah.

WATERS R. Farmer; Sec. 23; P.O. Lanark; born in Pa., in 1817; came to this Co., in 1855; has held office of School Director and Justice of the Peace; he owns 280 acres; he married Miss Margaret C. Hower, in 1873; she was born in Penn., in 1826; has five children by former marriage, Josiah, Mary, John, Laura and Andrews; Mrs. Waters has one son by former marriage, William J. Hower.

Way Henry, photographer; Lanark.

WEED GEO. H. Meat Market; Lanark; born in Ill., in 1849; came to this Co. in 1857; married Miss Leah Lower, in 1874; she was born in Pa.; they have two children: Charlie and David.

WELCH J. H. Baker and Confectioner; Lanark; born in Iowa, in 1854; came to this Co. in 1874; is associated with F. B. Boyle, under the firm name of Boyle & Welch.

Wells Geo. D. farmer; Sec. 15; P.O. Lanark. Wells R. L. farmer; Sec. 15; P. O. Lanark.

Werntz James O. saloon; Lanark.

Wheat James C. earpenter; Lanark.

WHITE O. L. R. Retired Physician; Lanark; Porn in Mass., in 1816; came to this state in Oct., 1846, and to this Co. in April, 1864; owns 280 acres; married Miss Mary S. Smythe, in 1852; she was born in N. H.; they have four children: Estelle F., Caroline C., Emma G. and Henry Kirk. Widner J. O. blacksmith; Lanark.

Wiley Daniel D. pump dealer; Lanark.

Wiley S. C. plasterer; Lanark.

Wills D. C. carpenter; Lanark. Willis L. blacksmith; Lanark.

Wilson Rev. J. A. pastor Christian Church; Lanark.

WILSON J. S. Furniture Dealer; Lanark; born in O., in 1838; came to this Co. in 1873; married Mary J. Bishop, in 1859; she was born in O., and died in 1872; in 1874, he married Mrs. Kate Mowry, who was born in Pa.; have two children: Carrie and Frederick.

Wiltsey Joseph, poultry dealer; Lanark.

Wirth George, barber; Lanark.

Witt Herman, farmer; Sec. 8; P. O. Lanark.

WOLF AMOS, Farmer and Stock Raiser; Sec. 9; P. O. Lanark; born in this Co. in 1845; owns 380 acres; has sold 177 head of hogs in one shipment of his own raising, netting him \$4,828; has held office of School Director; married Miss Susan Sword, in 1867; she was born in Pa.; they have four children: Addie A., Carrie E., Franklin G. and Ora May.

Wolf D. E. laborer; Lanark. Wolf John, capitalist; Lanark. Wolfley J. D. carpet weaver; Lanark. Wood E. S. painter; Lanark. Wood John D. machinist; Lanark. Wood Jno. J. farmer; Sec. 8; P. O. Lanark.

Wood R. S. laborer; Lanark.

WOODIN STEPHEN, Farmer; Sec. 21; P. O. Lanark; born in this Co., June 19, 1851; owns 240 acres land. Woodside T. H. cabinet maker; Lanark.

WOODSIDE J. Furniture Dealer and Undertaker; Lanark; born in Pa., Dec. 11, 1821; came to this Co. in April, 1862; married Miss Henrietta Eshelman, July 19, 1852; she was born in Pa., Oct. 14, 1829; she died Aug. 20, 1866; married Esther Rechmire, April 27, 1869; she was born in Pa.; has four children living: T. Howard, Agnes J., Joseph F. and George B.; one daughter, Elnora, died July 11, 1860.

VENTER GOTLIEB, laborer; Lanark.

YEAGER JOS. Wagon and Carriage Maker; Lanark; born in Pa., in 1832; came to this Co. in 1861; holds office of School Director; married Miss Sarah A. Bowers, in 1856; she was born in Pa.; have five children: Verna C., J. A. Frank, Mary I., J. R. Henry, Jennie I.; lost one son, Alfred.



### FAIR HAVEN TOWNSHIP.

ALTENSEN GEORGE, farmer; Sec. 6; P.O. Mt. Carroll.

Altensen H., Sr., farm; S.5; P. O. Mt. Carroll. Altensen H., Jr., farm; S.5; P.O. Mt. Carroll.

Bachman Christian, farmer; Sec. 10; P.O. Mt. Carroll.

Bell Francis, postmaster and farmer; Sec. 28; P.O. Fair Haven.

Bell Joseph, farm; Sec.34; P.O. Fair Haven. Bissell Chr. farm; Sec. 9; P.O. Mt. Carroll. Bohn Samuel, farm; Sec. 1; P.O. Lanark. Boyts Jno. farm; Sec. 30; P.O. Fair Haven. Boyts J. A. farm; Sec. 30; P.O. Fair Haven. Brubaker H. farm; S. 27; P.O. Fair Haven. Byerly John, farm; Sec. 19; P.O. Thomson.

COON R. R. farm; Sec. 3; P. O. Mt. Carroll.

Croom Robt. farm; Sec. 34; P.O. Fair Haven.

DAHLER HENRY, farm; Sec. 3; P.O. Mt. Carroll.

Dahler L. farmer; Sec. 12; P. O. Mt. Carroll. Dahler J. C. farm; Sec. 3; P. O. Mt. Carroll. Daubmann H. farm; S.13; P.O. Milledgeville. Dampman Conrad.

Davis C. W. school teacher; Sec. 7; P. O. Argo. Davis Chr. renter; Sec. 21; P. O. Fair Haven. Davis J. M. farmer; Sec. 7; P. O. Argo. Davis Monroe farmer; Sec. 7; P. O. Argo. Davis Rufus; agent; Sec. 7; P. O. Argo.

Dial Wesley, farmer; Sec. 30; P.O. Thomson. Diehl Fred. farmer; Sec. 11; P. O. Mt. Carroll. Diehl Jacob, farmer; Sec. 3; P.O. Mt. Carroll. Dietterich Harvey, farmer; Sec. 30; P.O. Fair Haven.

Dietz Eli, farmer; Sec. 34; P.O. Fair Haven. Dietz J. L. farmer; Sec. 34; P.O. Fair Haven

ECKHART GEORGE, laborer; P. O.

Emerson C. farmer; Sec. 8; P. O. Mt. Carroll. Emerson R. G. farm; Sec. 8; P.O. Mt. Carroll.

FINK MICHAEL, farmer; Sec. 24; P.O.

Fox Daniel, farmer; Sec. 31; P.O. Fair Haven. Fox Henry, farmer; Sec. 31; P.O. Fair Haven Fox Jno. A. arm; Sec. 3; P.O. Mt. Carroll. Fox Jno. B. farm; Sec. 3; P.O. Mt. Carroll. Fox Jno. C. renter; Sec. 31; P.O. Fair Haven. Fox Josiah, lab; Sec. 29; P.O. Fair Haven. Frederick C. farm; Sec. 3; P.O. Mt. Carroll. Frederick J. farm; Sec. 10; P.O. Mt. Carroll.

FRENCH HARVEY M. Farmer; Sec. 6; P.O. Argo; born in York Tp., this Co., Feb. 24, 1844; is a son of James H. French; owns 40 acres land; married Caroline R. Otis, Nov. 4, 1868; she was born in this Co.; they have two sons and two daughters: Minnie May, Norman O., Gertie and Bernee.

Fulton David, farm; Sec. 19; P.O. Thomson. Fulton David K. farm; S. 19; P.O. Thomson. Funk Balser, farm; Sec. 10; P.O. Mt.Carroll.

GABLE HENRY, farmer; Sec. 5; P.O. Mt. Carroll.

GALUSHA L. E. Farmer; Sec. 15; P. O. Fair Haven; born in Town of Sodus, Wayne Co., N. Y., Sept. 26, 1818; came to this town in Nov., 1844; built the first house in the Tp.; has been Town Clerk about 18 years; was School Treasurer a number of years; has been married twice; first wife was Editha R. Brown, native of Ohio; married in 1843; died in April, 1858; married again to Ella A. Hewett, in June, 1860; she was born in Steuben Co., N. Y., in 1836; has five children by first wife, six by second: Daniel, Elma, Robert, James, Mary, Perry, Alinson, Henry, Emma, Byron and Sarah L.

Geisz Henry, farm; Sec. 6; P.O. Mt. Carroll. Geltmacher C. farm; S. 8; P.O. Mt. Carroll. Geltmacher F. farm; S. 8; P.O. Mt. Carroll. Ginter H. farmer; Sec. 4; P.O. Mt. Carroll.

GOLDING JAS. Farmer; Sec. 20; P. O. Fair Haven; born in England, Dec. 30, 1828; came to the U. S. and to this Co. in Dec., 1852; owns 140 acres land; married Miss Annie Grant, June 17, 1852; she was born in Inverness, Scotland, in June, 1829; they have one son and one daughter: Sarah, born in this Co., Feb. 13, 1854; Win., May 28, 1856; was School Director a number of years.

Gorwick Chas. farmer; Sec. 35; P. O. Fair Haven.

Gorwick Jacob, farmer; Sec. 36; P. O. Fair Haven.

Gorwick Lewis, farmer; Sec. 35; P. O. Fair Haven.

Grady H. farmer; Sec. 33; P. O. Fair Haven Grady J. farmer; Sec. 33; P. O. Fair Haven. Grady Jno. farm; Sec. 33; P. O. Fair Haven.

GRADDY T. B. Farmer; Sec. 33; P. O. Fair Haven; born in Nova Scotia, in 1812; came to the U. S. and this Co. in 1871; owns 127 acres land; married Miss Rebecca Stephens, in 1846; she was born in the same place, in 1825; they have five sons and three daughters: John, born Sept. 15, 1847; James, Sept. 16, 1849;

Henry, Oct. 10, 1851; Thomas, Dec. 25, 1856; Robert, Feb. 16, 1858; Annie, May 12, 1861; Lucy, April 20, 1863; Lizzie, Oct. 29, 1868.

Green P. renter; Sec. 29; P. O. Fair Haven. Greenwalt Philip, carpenter; Sec. 29; P. O. Fair Haven.

HAAG ANDREW, farmer; Sec. 16; P. O. Mt. Carroll.

Haag John, farmer; Sec. 16; P.O.Fair Haven. Hager G. farmer; Sec. 30; P.O. Fair Haven. Hage Joseph, laborer; P.O. Fair Haven.

Harris J. farmer; Sec. 15; P. O. Fair Haven. Hartman H. farmer; Sec. 5; P.O. Mt. Carroll. Hartman J. farmer; Sec. 4; P. O. Mt. Carroll.

HARTMAN MICHAEL, Farmer; Sec. 4; P. O. Mt. Carroll; born in Hesse-Darmstadt, Germany, Oct. 16, 1843; came to the U. S. and to this Co. in 1854; owns 80 acres; married Annie M. Traum, Dec. 16, 1869; she was born in the same place; they have two sons and two daughters: William, born Feb. 28, 1871; George, March 27, 1873; Annie, Jan. 27, 1876; has been School Trustee, and is School Director.

Haslam Jas. farmer; Sec.21; P.O.Fair Haven.

HATHAWAY EDWIN, Farmer; Sec. 22; P. O. Fair Haven; was born in Geauga Co., O., Jan. 19, 1832; came to this Co. in Nov., 1853; has been Justice of the Peace for 20 years; has been School Treasurer since 1861, Assessor 4 years, Town Clerk 2 years; owns 340 acres; married Miss Flora A. Downs, April 6, 1858; she was born in Bradford Co., Pa., April 18, 1838; they have four sons and three daughters: Hattle M., born Jan. 14, 1859; Frank L., Feb. 20, 1865; Fred D., May 28, 1866; J. Bird, Jan. 13, 1872; Lola M., March 24, 1873; Eva B., May 28, 1874; Charles E., July 28, 1875; lost two sons and two daughters: Carrie B., born May 10, 1861, died Jan. 24, 1863; Nettie A., born April 23, 1860; died Feb. 12, 1863; James E., born Aug. 13, 1863, died Sept. 18, 1864; Burton, born July 5, 1870; died March 3, 1871; Mr. H., taught school 12 terms in Fair Haven.

Heacock J.S. farm; Sec. 23; P.O.Fair Haven. Hill David, renter; Sec. 11; P. O. Lanark, Hiller Geo. farmer; Sec. 35; P.O.Fair Haven. Hiller M. farmer; Sec. 35; P.O. Fair Haven. Hinkle Franz, farmer; Sec. 3; P. O. Mt. Carroll.

Hohnadel G. farm. S. 22; P. O. Fair Haven. Hohnadel Henry, Sr., farmer; Sec. 22; P. O. Fair Haven.

Hohnadel Henry, Jr., farmer; Sec. 22; P. O. Fair Haven.

HOLT HEXRY H. Farmer: Sec. 21; P. O. Fair Haven; was born in Geauga Co., Ohio, July 31, 1841; he came to this town and Co., in Nov., 1850; owns 80 acres; he married Miss Mary N. Dyer, Sept. 29, 1866; she was born Bradford Co., Pa., June 6, 1848; they have 3 sons and 2 daughters: Edgar C., born June 20, 1867; Orpha B., Feb. 7, 1869; Carrie M., Nov. 7, 1871; Edwin R., June 14, 1874; James L., Oct. 21, 1876; he served nearly five years in the late Rebellion; enlisted April 21, 1861, mustered out Oct. 24, 1865; served in Co. K, 15th I. V. I.; is constable.

Homedew C. H. farm. S. 7; P.O. Mt. Carroll. Homedew Nat. farm. S. 7; P.O. Mt. Carroll. Homedew N.B. farm.; S. 7; P.O. Mt. Carroll.

HOMEDEW SAMUEL A. Farmer; Sec. 7; P. O. Mt. Carroll; was born in St. Lawrence Co., New York, June 26, 1838; came to this Co. in Sept., 1851; owns 157 acres; was Commissioner of Highways three terms; he married Miss Sallie Dwinell; she was born in Brandon, Rutland Co., Vt., Sept. 16, 1820; they were married Aug. 23, 1849; have 4 sons; Geo. W., born Sept. 23, 1850, Chas. H., April 6, 1852; Nathaniel J., June 20, 1856; Henman B., Sept. 14, 1858.

Houghman H. farm.; S. 5; P.O. Mt. Carroll. Houghman J. farmer; S. 5; P.O. Mt. Carroll.

HOWE H. D. Farmer; Sec. 1; P. O. Lanark; was born in Carroll Co., N. H., March 10, 1814; has been a resident of this Co. 24 years; owns 148 acres; he married Miss Eliza A. Johnson, Feb. 2, 1836; she was born the same Co., Sept. 18,1810; they have one son living, Orlando, born Feb. 27, 1844; lost one son and two daughters: Isah J., born Jan. 31, 1839, died June 25, 1863; Elmira W., born Oct., 14, 1850, died May 12, 1863; Rebecca H., born Jan. 29, 1853, died June 1,1863; Mr. Howe hauled the first grain ever brought to Lanark.

Huffman Aaron, farmer; Sec. 23: P. O. Fair Haven.

Huffman Frank, farmer; Sec. 23; P. O. Fair Haven.

Hughs E. L. farmer; Sec. 1; P. O. Lanark.

IMEL FRANKLIN, farmer; Sec. 30; P. O. Fair Haven.

Imel James, farm; Sec. 14; P. O. Fair Haven. Imel John, farmer; Sec. 22; P. O. Fair Haven.

IMEL JOHN, Farmer; Sec. 27; P. O. Fair Haven; was born in Fayette Co. Pa., April 12, 1853; he came to this Co. in the Fall of 1864; owns 80 acres; he married Elizabeth F. Fisher, Aug. 30, 1876; she was born in Lawrence Co., Ind., May 27, 1855; one son, Xanthus, born Aug. 14, 1877.

Imel Levi, farmer; Sec. 27; P.O. Fair Haven.
Imel Lewis, farm; Sec. 21; P.O. Fair Haven.
Isenhart Henry L. farmer; Sec. 21; P.O. Fair Haven.

ISENHART JACOB R. Farmer; Sec. 21; P. O. Fair Haven; was born in Alleghany Co., Md., Dec. 12, 1814; came to this Co. in Nov., 1853; he built the first house on the prairie; he married Elizabeth Winter; she was born in the same place, Feb. 23, 1814; they have five sons and two daughters: Nathan T., born Feb. 7, 1838; Henry L., April 3, 1839; Francis, June 25, 1841; Sarah A., July 19, 1843; Peter M., Aug. 6, 1845; David S., Aug. 11, 1848; Eugenia, Sept. 16, 1856; lost three sons and one daughter: John W., born Nov. 30, 1836, died May 29, 1875; Mary M. April 10, 1847, died April 10, 1852; Joseph G., Jan. 27, 1851, died Oct. 9, 1851; Jacob W., Sept. 21, 1853, died July 30, 1854; was Justice of the Peace 14 years, and held other town offices.

ISENHART NATHAN T. Farmer; Sec. 27; P. O. Fair Haven; was born in Alleghany Co., Md., Feb. 7, 1838; he came to this Co. in Nov. 1853; he married Miss Mary M. Bouton, Nov., 19, 1859; she was born in Oswego Co., N. Y. June 11, 1836; they have six sons and two daughters: James H., born Aug. 19, 1859; George D., March 23, 1861; Rosetta, Dec. 16, 1862; Elmer W., Dec. 5, 1864; Ernest J., Oct. 26, 1866; Chas. O., April 2, 1868; Roy, Feb. 27, 1874; Wealthy E., Oct. 27, 1872, died Feb. 15, 1873.

P.O. Fair Haven; born in Alleghany Co., Md., Aug. 6, 1845; came to this Co. April 1, 1853; owns 146 acres land; married Miss Emma Johnson, Jan. 15, 1871; she was born in Pa.; they have two sons and one daughter: Clarence B., born Jan. 24, 1872; Louisa and Leroy J., born April 17, 1874.

Iost John, farm; Sec. 4; P.O. Mt. Carroll.

JOHNSTON JAMES H. farm; Sec. 31; P.O. Fair Haven.

KIEL CHARLES, farmer; Sec. 4; P.O. Mt. Carroll.

Kiel Conrad, farm; Sec. 4; P.O. Mt. Carroll. Kness Henry, farm; S. 23; P.O. Fair Haven. Kohler Adam, farm; Sec. 9; P.O. Mt. Carroll. Kohler Casper, farm; S. 8; P.O. Mt. Carroll. Kohler John, farm; Sec. 9; P.O. Mt. Carroll. Kulp Samuel, renter; P.O. Lanark.

AKE J. P. farm; Sec. 6; P.O. Mt.Carroll.

Lanfer Adam, farm, S.24; P.O.Milledgeville. Lang Geo. farm; Sec. 3; P.O. Mt. Carroll. Lang Philip, farm; Sec. 3; P.O. Mt.Carroll. Laut M. farm; Sec. 35; P.O. Fair Haven. Laut Jacob, farm; Sec.35; P.O. Fair Haven. Lewis Decius, retired; S.15; P.O. Fair Haven. Lewis D.D. farm; Sec.15; P.O. Fair Haven. Lewis Ezra, farmer; Sec. 15; P.O. Fair

LEWIS IRA, Farmer; Scc. 15: P. O. Fair Haven; was born in Tioga Co., Penn,

April 18, 1826; he came to this Co. in May, 1857; owns 240 acres; he married Abagail Hagar, Sept. 28, 1848; she was born in Bradford Co., Penn., Sept. 28, 1832; they have a family of two sons and six daughters; lost two: Lovisa E., born Jan. 1, 1850; Daniel D., May 3, 1853; Ezra J., August 29, 1855; Emma M., June 8, 1859—deceased: Amelia R., June 15, 1862; Mary D., Nov. 11, 1864; Adella A., May 6, 1868; Mina, Jan. 1, 1870; Lyda E., Aug. 16, 1872; Hattie, July 10, 1877.

Lichel Henry, farmer; Sec. 11; P. O. Mt. Carroll.

Line Henry, farmer; Sec. 17; P. O. Fair Haven.

Lohr Z. T. renter; Sec. 33; P.O. Fair Haven. Luckert Andrew, farmer; Sec. 10; P. O. Mt. Carroll.

McCarty, Michael, Farmer; Sec. 23; P. O. Fair Haven.

McGaire Michael, farmer; Sec. 23; P.O. Fair Haven.

McMullen B. farm; Sec. 35; P. O. Morrison. Mackay James R. laborer; Sec. 16; P. O. Fair Haven.

Mead R. W. farmer; Sec. 6; P.O. Argo.

Mertz H, farmer; Sec. 24; P.O. Milledgeville. Michael Balthaser, farmer; Sec. 11; P.O. Mt. Carroll.

Michael C. farm; Sec. 3; P. O. Mt. Carroll.
Miller C. farm; Sec. 9; P. O. Mt. Carroll.
Miller C. farmer; Sec. 10; P. O. Mt. Carroll.
Miller D. farm; Sec. 33; P. O. Fair Haven.
Miller G. farm; Sec. 24; P. O. Milledgeville.
Miller Henry, farmer; Sec. 16; P. O. Mt.
Carroll.

Miller Henry, farmer; Sec. 11; P. O. Mt. Carroll.

Morris J. laborer; Scc. 34; P.O. Fair Haven. Morris S. carpenter; S. 34; P.O. Fair Haven. Mormon F. farmer; Sec. 8; P.O. Mt. Carroll. Moyer G. W. school teacher; P. O. Argo.

MOYER GEO. Farmer; Sec. 5; P. O. Argo; born in Lancaster Co., Pa., Aug. 3, 1819; came to this Co. in the Fall of 1854; owns 87 acres land; married Caroline Ancona, Dec. 25, 1845; she was born in Berks Co., Pa., Feb. 17, 1821; they have seven sons and two daughters living: Geo. P., born March 6, 1854; Jos. M., July 25, 1855; Catharine E., Sept. 22, 1856; Wm. C., March 5, 1858; Francis A. and John S. (twins), May 29, 1860; Edward L., March 21, 1862; Moses M., May 24, 1865; Mary A., Feb. 28, 1850; lost one son and two daughters: Jacob, born Jan. 7, 1849; died April 9, 1852; Martha, Feb. 28, 1850, died April 11, 1852; Hester S., May 7, 1852, died Sept. 2, 1874.

Mullen J. farmer; Sec. 11; P. O. Mt. Carroll.

Muroff J. farmer; Sec. 6; P. O. Mt. Carroll.

MYERS HENRY, JR. Farmer; Sec. 5; P. O. Mt. Carroll; born in Mercer Co., N. J., Oct. 27, 1827; came to this Co. in Nov., 1845; owns 200 acres land; married Sarah L. Myers; she was born in Monmouth Co., N. J., March 12, 1837; they have six children: Alice F., born Jan. 3, 1858; Benj. F., Nov. 10, 1860; Wm., June 14, 1863; Lewis, Aug. 27, 1865; Ella, Dec. 16, 1867; Nettie, June 14, 1874; has been School Director nine years.

Myers L. farmer; Sec. 13; P. O. Lanark.

NICKERSON H. G. farmer; Sec. 30; P. O. Fair Haven.

PLOUCH JOHN, farmer; Sec. 4; P. O. Mt. Carroll.

PLUMER B. W. Farmer; Sec. 2; P. O. Lanark; was born in Belknap Co., N. H., March 17, 1837; he came to this Co., Dec. 3, 1857; owns 163½ acres; he married Miss Elvira Green, Nov. 24, 1867; she was born in Pickaway Co., Ohio, Oct. 27, 1847; have two children, one son and one daughter: Franklin L., born Aug. 13, 1871; Bertha A., Feb. 10, 1877; was Supervisor three terms, School Trustee two terms, Justice of the Peace one term.

PLUMER D. W. Farmer; Sec. 1; P. O. Lanark; was born in Belknap Co., N. H., Feb. 10, 1844; he came to this Co. Dec. 3, 1857; owns 80 acres; not married.

PRESCOTT JOHN H. Farmer; Sec. 1; P. O. Lanark; was born in Grafton Co., N. H., June 10, 1845; he came to this Co. in Sept., 1858; owns 50 acres; he married Miss Rebecca Petitt, Feb. 17, 1865; she was born in England; no family.

QUICKBURNER CHARLES, farmer; Sec. 17; P. O. Mt. Carroll.

Quickburner Fritz; farmer; Sec. 17; P. O. Mt. Carroll.

Quickburner Philip, farmer; Sec. 11; P. O. Mt. Carroll.

RAILEY WILLIAM, Farmer; Sec. 12; P. O. Lanark.

Ray Frank, renter; P. O. Mt. Carroll.

Reagan John, farmer; Sec. 21; P. O. Fair Haven.

Reagan John, farmer; Sec. 22; P. O. Fair Haven.

Reagan Michael, farmer; Sec. 21; P. O. Fair Haven.

Reagan N. farm; Sec. 23; P.O. Fair Haven. Reagan Thos. farm; S. 21; P.O. Fair Haven. Reed Samuel, farm; Sec. 18; P.O. Thomson. Reed Wm. farm; Sec. 18; P.O. Thomson.

Riehl Henry, farm; Sec. 8; P.O. Mt.Carroll. Roemerschneider Rev. A. pastor Evangelical Church; Sec. 9; P.O. Mt. Carroll.

Ross Jno. farm; Sec. 20; P. O. Fair Haven.

SACK CONRAD, Sr., farm; Sec. 16; P.O. Fair Haven.

Sack C., Jr., farm; Sec. 16; P.O. Fair Haven.Sauer Jno. farm; Sec. 17; P.O. Mt. Carroll.Schleining Andrew, renter; Sec. 11; P.O. Lanark.

Schlenning Adam, farm; Sec. 9; P.O. Mt. Carroll.

Schlenning II. farm; S.17; P.O. Fair Haven. Schriner B. farm; Sec.13; P.O. Milledgeville. Sears W. M. farm; Sec.35; P.O. Fair Haven. Senneff A. W. farm; S. 33; P.O. Fair Haven.

SENNEFF DAVID, Farmer; Sec. 27; P.O. Fair Haven; born in Fayette Co., Pa., June 8, 1841; came to this Co. in May, 1865; owns 80 acres; served three years and six months in the late Rebellion; was sixteen months in Co. F, Pa. Reserve; then transferred to Battery G, 5th U. S. Art.; married Miss Sarah Lohr; she was born in Somerset Co., Pa., Nov. 15, 1839; were married May 23, 1865; have four sons and one daughter: Emma M., born March 31, 1866; Charles W., Feb. 18, 1868; William E, Aug. 18, 1870; Harry T., July 14, 1873; Clinton, Aug. 11, 1875.

SENNEFF JOHN B. Farmer; Sec. 33; P. O. Fair Haven; born in Fayette Co., Pa., April 6, 1822; came to this Co. in the Fall of 1855; owns 80 acres; married Miss Phoebe Fritz; she was born in Somerset Co., Pa.; they have five sons and two daughters: Joel F., born June 29; Elizabeth, Aug. 29, 1847; Amos W., Jan. 16, 1855; Samuel F., July 25, 1857; George W., May 17, 1859; David, Sept. 19, 1863; Lavinia A., April 25, 1866.

Senneff J. F. farm; Sec 33; P. O. Fair Haven.

SENNEFF SAMUEL, Farmer; Sec. 33; P. O. Fair Haven; born in Fayette Co., Pa., Ang. 19, 1838; came to Whiteside Co. in 1864, and to this Co. in 1866; owns 240 acres; married Sarah Lohr, Sept. 21, 1858; she was born in the same Co., June 14, 1837; they have five sons and two daughters: John E., born Aug. 12, 1859; Rachel, April 12, 1861; Mary E., March 26, 1863; William H., May 1, 1865; Henry B., Jan. 1, 1868; Charles D., June 5, 1870; Albert C., May 22, 1873.

SENNEFF SOLOMON, Farmer; Sec. 32; P. O. Fair Haven; born in Fayette Co., Pa.; came to this Co. in the Spring of 1857; owns 780 acres; married Miss Margaret Imel; she was born in the same place; they have two daughters: Martha A., born March 16, 1852, now Mrs. Wesley Dyal; Dora E., Oct. 11, 1864.

Senneff W. farmer; Sec. 29; P.O.Fair Haven. Senneff Wm. F. farm; S. 29; P.O.Fair Haven. Shibly G. farmer; Sec. 13; P.O.Milledgeville. Shilling J. laborer; Sec. 36; P.O.Fair Haven. Shore A. farmer; Sec. 20; P. O. Fair Haven. SHULER W. W. Pastor of Zion Church; Sec. 33; P. O. Fair Haven; born in Clinton Co., Pa., in 1840; came to this Co. in 1854; took charge of the above church, April 1, 1876; has been married twice; first wife was Miss Julia Saterlee; she was born in Stephenson Co., Ill.; she died in 1865; married again to Elizabeth E. Irwin; she was also born in this state; they have four children: Ellen B., born April 10, 1864, by first wife; Ida M., Aug. 4, 1867; Gertrude, May 15, 1871; Margaret, April 2, 1875, by second wife.

Siem G. farmer; Sec. 16; P. O. Fair Haven. Siem H., Sr., farm; S. 16; P. O. Fair Haven. Siem H., Jr., farm; Sec. 6; P. O. Mt. Carroll. Siem J. farmer; Sec. 16; P. O. Fair Haven. Smith Charles farm; Sec. 12; P. O. Lanark. Smith C. farm; Sec. 35; P. O. Fair Haven. Smith N. M. farmer; Sec. 1; P. O. Lanark. Smith W. B. farm; S. 35; P. O. Fair Haven.

SPIEALMAN EMANUEL, Farmer and Stock Raiser; Sec. 2; P. O. Lanark; was born in Washington Co., Md., Sept. 11, 1833; he came to this Co., in 1865; owns 332 acres; he married Miss Margie Tigh, Oct. 1, 1871; she was born in Canada, Dec. 25, 1848; they have two sons and one daughter: Effic May, born Dec. 13, 1873; Martin L., May 25, 1875; Harvey, March 13, 1877; is School Director.

Spinker A. farm; Sec. 8; P. O. Mt. Carroll. Stein G. farm; Sec. 14; P. O. Milledgeville. Stone A. farmer; Sec. 12; P. O. Lanark.

Stranch A. farmer; Sec. 24; P. O. Milledgeville.

Stranch G. farmer; Sec. 23; P. O. Milledgeville.

Stranch H. farmer; Sec. 24; P. O. Milledgeville.

Strumb C. renter; Sec. 2; P. O. Lanark.

Strumb G. renter; Sec. 2; P. O. Lanark.

Strumb Wm. renter; Sec. 11; P.O. Lanark. Stung Casper, lab; Sec. 10; P.O. Mt. Carroll. Sucher Jos. farm; Sec. 36; P.O. Fair Haven. Sucher Geo. farm; Sec. 36; P.O. Fair Haven. Sucher Michael, farm; S.36; P.O. Fair Haven. Swersgood H. farm; S. 16; P.O. Mt. Carroll. Switzgable D. farm; Sec.35; P.O.FairHaven.

IGH JOHN, renter; Sec. 18; P.O. Thomson.

Tilton Geo. farm; Sec. 26; P. O. Fair Haven. Tilton J. T. farm: Sec. 34; P.O. Fair Haven. Traum Geo. farm; Sec. 3; P.O. Mt. Carroll. Traum H. C. farm; Sec. 9; P.O. Mt. Carroll. Traum M. farm; Sec. 4; P.O. Mt. Carroll. Tripp Anthony.

TURNBAUGH JOSEPH, Farmer; Sec. 29; P. O. Thomson; born in Luzerne

Co., Pa., July 13, 1829; came to Lee Co. in 1851, and to this Co. in 1861; is Supervisor, and has been School Director eight years; has been married twice; first wife was Miss Harriet Smith, born in the same Co.; died Sept. 24, 1869, aged 39 years, 3 months and 27 days; married again to Harriet Brink, born in Pa.; died Jan. 24, 1877, aged 31 years, 8 months and 18 days; had five children by first wife: Mary, Catherine, Adaline, Elmira and Samuel; three children by second wife: Bertie, Nora and Alice.

JORNHOFF WILLIAM, pastor Lutheran Church; Sec. 5; P.O. Mt. Carroll.

WAGONER SYLVESTER, farmer; Sec. 4; P. O. Mt. Carroll.

Ward C. farmer; Sec. 30; P. O. Fair Haven. Williams H. farmer; Sec. 18; P. O. Thomson.

WINGERD JACOB. Farmer; Sec. 28; P. O. Fair Haven; was born in Franklin Co., Pa., March 1, 1826; he came to this Co. in 1865; owns 117 acres; he married Miss Nancy Brechbiel, Sept. 17, 1857; she was born in the same place, Jan. 2, 1831; have one son and one daughter: Katie, born Nov. 6, 1863; Simon, June 22, 1867; Mr. W. has one daughter by a former marriage, Elizabeth, born Feb. 12, 1850.

Wingard S. farm; Sec. 27; P. O. Fair Haven.

WRESSELL DAVID, Farmer; Sec. 27; P. O. Fair Haven; was born in Home Dist., Upper Canada, Sept. 30, 1825; he came to the U. S., and to this Co., in 1839; owns 80 acres; has been married twice, first wife was Elnora E. Johnson; she was born in Pa., May 11, 1832; they were married Nov. 19, 1851; she died April 3, 1864; he married Mrs. Elizabeth Bailey, Dec. 14, 1864; she was born in Alleghany Co., Pa., Feb. 3, 1833; has one son by first wife, and three daughters by second: Saml. D., born Nov. 28, 1858; Lydia, Sept. 9, 1865; Charlotte, June 5, 1869; Ella M., Nov. 11, 1873; Mrs. W. has three children: Israel J., born July 29, 1853; Willis W., Nov. 29, 1856; Mary J., Aug. 14, 1862; Mr. W. served three years in the late Rebellion, in Co. D, 46th, İ. V.I.; mustered on Dec. 1, 1861; was wounded in the right hand and injured in the back at the battle of the Hatchee.

Wressell J. W. farm; Sec.28; P.O. Fair Haven.

WRESSELL JOSEPH, Farmer; Sec. 28: P. O. Fair Haven; was born in Canada, Sept. 14, 1823; he came to the U. S., and to this Co., in 1838; owns 320 acres; he married Miss Amelia Lambert, July 13, 1848; she was born in England, June 17, 1828; they have five sons and three daughters: Saml. Y., born June 20, 1850; John, Oct. 1, 1855; Wm., June 15, 1860; Geo., July 27, 1862; Orville, July 7, 1867; Barbara, June 23, 1849; Mary A., Sept 16, 1852; Amelia, July 4, 1864; lost one son and one daughter: Thos. L, born Sept. 20, 1858, died Oct., 1862; Lena, born March 8, 1871; died Nov. 6, 1876.

WRESSELL SAMUEL, Farmer; Sec. 22; P. O. Fair Haven; born in Lincolnshire, England, April 23, 1816; came to the U. S. and to N. Y., with his parents, in 1818; they remained there about three years, and then removed to Canada; he came to Whiteside Co. in 1839, and to this Co. in the Fall of 1865; married Miss Susan Davis; she was born in Canada, Aug. 27, 1819; no family; owns 40 acres.

YOCHIM HENRY, farmer; Sec. 14; P. O. Fair Haven.


ZINNEL HENRY, farmer; Sec. 9; P.O. Mt. Carroll.

Zinnel J. farmer; Sec. 20; P. O. Fair Haven. Zugschwerdt Henry, farmer; Sec. 16; P. O. Fair Haven.

ZUGSCHWERDT HENRY B. Farmer; Sec. 16; P. O. Fair Haven; born in Hesse-Darmstadt, Germany, May 5, 1834;

came to the U. S. and to this Co. in the Spring of 1848; owns 160 acres; married Margaret Quickbourner, Oct. 5, 1858; she was born in Germany, June 3, 1834; they have five sons and four daughters: John, born May 6, 1859; Frank, Feb. 8, 1861; Eliza, May 25, 1863; George, May 3, 1865; Henry, June 3, 1867; Annie, Nov. 23, 1869; Fred, Jan. 6, 1871; Alice, April 27, 1873; Emily, Oct. 18, 1876.

ZUGSCHWERDT WERNER, Farmer and Stock Raiser; Sec. 11; P. O. Lanark; born in Hesse-Darmstadt, Germany, Nov. 17, 1825; he left there April 18, and arrived in N. Y., June 1, 1846; came to this Co. in Sept., 1850; owns 560 acres; married Miss Catherine Eiszfelter, April 29, 1860; she was born in the same place, Oct. 22, 1840; have six sons and two daughters: William, born Feb. 4, 1861; Mary, Aug. 24, 1862; Carl, April 23, 1864; John, Dec. 28, 1866; Henry, April 17, 1870; Annie, March 5, 1872; Lewis, May, 23, 1874; Frank W., Dec. 11, 1876; lost one, Mary A., born March 20, 1868; died May 3, 1868.



#### CHERRY GROVE.

ANDERSON WILLIAM, Farmer; Sec. 3; P. O. Shannon; born in Scotland, in 1830; came to this country in 1857, and to this Co., in 1863; owns 160 acres; he married Miss Marion Craig, in 1855; she was born in Scotland; has four children, Isabel, Alexander, John and Margaret.

BARNES WILLIAM, Farmer; Sec. 8; P. O. Shannon.

BAIRD J. S. Farmer; Sec. 36; P. O. Shannon; born in Penn., in 1836; came to this Co., in 1858; owns 240 acres; holds office of Assessor and School Director; he married Mary A. Hutchinson, in June, 1860; she was born in Penn.; they have three children, Irene, Suetta, John S., Jr.

Baum; H, farmer; Sec. 2; P. O. Shannon. Bear E. farmer; Sec. 13; P. O. Shannon.

BECK AARON S. Farmer; Sec. 25; P.O. Shannon; born in Penn., in 1842; came to this Co. in 1846; owns 160 acres; he married Mary A. Miller, in 1867; she was born in Lima Tp.; they have four children, Emory E., Minnie M., Ira L., and Lester M.

Beck G. farmer; Sec. 36; P. O. Shannon. Beck J. farmer; Sec. 36; P. O. Shannon.

BILES WILLIAM, Farmer; Sec. 23; P. O. Shannon; born in England, in 1820; came to this country in 1847 and to this Co., in 1849; owns 300 acres of land; holds office of School Director; he married Mary A. Dunman, 1851; she was born in England; they have three children, William, Annie and Mary.

Biles W., Jr., farm; Sec. 23; P. O. Shannon. Binkley E. farm hand; S. 20; P. O. Lanark. Bixler John, farmer; P. O. Shannon.

Blue W. farmer; Sec. 12; P. O. Shannon. Bohlinger G. farm; Sec. 15; P. O. Shannon. Bolinger M. farmer; Sec. 20; P. O. Lanark. Bowen J. farmer; Sec. 12; P. O. Shannon. Bowman A. farmer; Sec. 36; P. O. Shannon. Bowman A. D. farm; Sec. 36; P. O. Shannon. Bowman G. farmer; Sec. 36; P. O. Shannon. Bowman H. farm; Sec. 36; P. O. Shannon. Bowman J. farmer; Sec. 36; P. O. Shannon. Boyd David, farm; Sec. 15; P. O. Shannon. Boyd Geo. farmer; Sec. 21; P. O. Lanark. Boyd Jacob, farmer; Sec. 21; P. O. Lanark.

Boyd Otho, farmer; Sec. 21; P. O. Lanark.

Boyd Wm. farmer.

Brennerman J. farm hand; P. O. Shannon.

BROWN JOHN, Farmer; Sec. 31; P. O. Lanark; born in Penn. Nov. 12, 1831;

came to this Co. in 1854; owns 251 acres; he married Miss Sarah Miller in 1858; she was born in Maryland; they have five children: George, Oliver, Benjamin, J. Franklin and Charles.

Buckwalter Irving, school teacher; Sec. 20; P. O. Lanark.

Buckwalter Jos. farm; Sec. 20; P.O. Lanark.

BUNDY ISAAC, Farmer; Sec. 10; P. O. Shannon; born in Indiana, 1814; came to this Co, in 1850; owns 80 acres; he married Sarah Vest in 1839; she was born in North Carolina; they have eight children living: Ambrose, Charles, Sarah J., Mary, Obadiah, Angeline, Willie, Abraham, they lost nine.

Burt J. F. carpenter; P. O. Lanark.

BUTCHERS DANIEL, Farmer and Well Driller; Sec. 22; P. O. Shannon; born in New York in 1832; came to this Co. in 1857; owns 160 acres; he is the inventor of what is known as the Boss Drill, which excels any drill in use; he married Phebe A. Cassidey in 1854; she was born in New York, they have six children: William L., Frank L., John P., David B., Lillian M. and Nellie S.

Butcher Wm. L. well driller; Sec. 22; P.O. Shannon.

Butterbaugh J. F. farm; Sec. 30; P.O. Lanark. Butterbaugh John, retired farmer; Sec. 31; P.O. Lanark.

Byington E. L. farm; Sec. 16; P.O. Lanark.

ARTER GEORGE, farm; P.O. Lanark.

CHEESEMAN GEORGE, Farmer; Sec. 25; P.O. Shannon; born in Kent, England, Dec. 25, 1814; came to this Co. in 1858; owns 160 acres land; has held the office of School Director; married Caroline Fowle in 1842; she was born in England, have ten children: Alfred, George, Caroline, Robert, Joseph, Elizabeth, Henry, Elijah, Esther and Charles; lost two, Harriet and William.

Cheeseman Robt. farm; S. 25; P.O. Shannon. Chitty J. N. farm; Sec. 3; P.O. Shannon. Chitty O. B. farm; Sec. 10; P.O. Shannon.

CHITY R. L. Farmer; Sec. 10; P.O. Shannon; born in Ky. in 1826; came to this Co. Dec. 1, 1848; owns 160 acres; has held offices of School Director and Commissioner of Highways; married M. J. Creppin in 1851; she was born in Mich., and died Feb. 28, 1865; July 4, 1865, married Susan B. Potter, who was born in Ohio; has nine children by first marriage: Sarah J., Sophronia A., Robert N., Edward L., Mary, Julia, George, William H. and Flora; five children by second marriage: Stella, John, Edna, Rosa and Charles H. Christley Philip, farm; S. 11; P.O. Shannon. Clark Henry, farm; Sec. 12; P. O. Shannon. Coon Ralph, farm; Sec. 3; P.O. Shannon. Coon Sheldon, farm; Sec. 3; P.O. Shannon. Cromwell John, farm; Sec. 29; P.O. Lanark.

CRIPPEN R. H. Farmer; Sec. 4; P. O. Shannon; born in Pa., in 1830; came to this Co. in 1850; owns 220 acres land; has held offices of School Director and Road Commissioner; married Miss P. Powers, in 1851; she was born in Mich., and died in June, 1865; in Dec., 1865, married Esther Wilkins, who was born in Ohio; had six children by first marriage, and two by second.

Crippen Wm. farmer; Sec. 4; P.O. Shannon.

CURTICE JOHN, Farmer; Sec. 24;
P. O. Shannon; born in Carroll Co., in
1841; rents 86 acres of his father; he married Mary Lutz, in 1863; she was born in

ried Mary Lutz, in 1868; she was born in Pa., and died in April, 1876; has 3 children: Lula, William and John.

DILLEHAUNT JOHN F. laborer; Sec. 6; P. O. Lanark.

DILLEY ZENAS R. Farmer; Sec. 20; P. O. Lanark; born in Pa., 1854; came to this Co. in 1870.

Dumfmeir Henry, farmer.

Dysbin Clark, Sec. 6; P. O. Lanark.

Eby Jacob, farmer; Sec. 22; P. O. Shannon. Eisenbice Lee, farmer; S. 18; P. O. Lanark. Eisenbice N. W. P. O. Lanark.

Eisenbice Wm., farm. Sec. 18; P. O. Lanark. Eshelman John, farm hand; P. O. Lanark. Eshelman M. farm hand; P. O. Lanark.

FINNEFROCK ELIAS, farmer; Sec. 20; P. O. Lanark.

Forney Elias, farm. S. 2; P. O. Shannon. Forney F. B. farmer; Sec. 2; P. O. Shannon. Forney Peter, farmer; Sec. 2; P.O. Shannon.

GARNER CHARLES, retired; Sec. 30; P. O. Lanark.

Garner George S. farm; S. 29; P. O. Lanark. Garner J. F. farmer; Sec. 29; P. O. Lanark.

GARNER I. G. Farmer; Sec. 30; P.O. Lanark; born in Randolph Co., Ill., in 1829; came to this Co. March 3, 1834, and is one of the oldest settlers; his father, Francis Garner, was born in N. C., in 1787, and died in 1860; his mother was Miss Amelia Crane previous to her marriage; she was born in Knoxville, Tenn., in 1795; they were among the earliest settlers of the Co.

Garrison M. farmer; Sec. 8; P. O. Lanark. Gaul Henry, farmer; Sec. 18; P. O. Lanark. Gault Samuel. GILMAN L. U. Farmer; Sec. 3; P. O. Shannon; born in Freeport, in 1854; came to this Co. in 1877; owns 69 acres land; married Mary Myers, in 1876; have one child, Arthur M.

**GRILLY A. F.** Book-keeper for H. B. Puterbaugh; Lanark; born in Oswego Co., N. Y., in 1833; came to this state in 1862, and to this Co. in 1864; holds office of Supervisor.

Grove Jas. farmer; Sec. 11; P. O. Shannon. Grove M. farmer; Sec. 11; P. O. Shannon. Grove Sol. farmer; Sec. 11; P. O. Shannon.

HAMMOND JOHN, farmer; Sec. 34; P. O. Lanark.

HAMMOND CHAS. Farmer; Sec. 34; P. O. Lanark; born in Md., in 1822; came to this Co. in 1864; owns 160 acres land; has been School Director for many years, also Road Commissioner; married Miss A. Bloomfield, in 1848; she was born in Ohio; have five children: Francis H., John E., Mary L., Chas. B. and Isaac B.

Harmon John, farmer; Sec. 34; P.O. Lanark. Harris Sam'l, farm; Sec. 12; P.O. Shannon. Harsh Benj. farmer; Sec. 31; P.O. Lanark. Harsh David, retired; Sec. 31; P.O. Lanark.

HARSH G. W. Miller; Sec. 31; P.O. Lanark; born in Ohio, in 1851; came to this Co. in 1860; married C. M. Eyler, in 1873; she was born in Md.; have two children: Rosa L. and Ida M.

HAY JACOB. Retired Farmer; Sec. 29; P. O. Lanark; born in Pa., in 1811; came to this Co. in 1856; married Elizabeth Puterbaugh, in 1857; she was born in Pa.; have one child, Sarah A.

Hay Samuel, farm hand; P. O. Lanark.

HEISLER JOHN GEORGE, Farmer; Sec. 16; P. O. Shannon; born in Germany, in 1819; came to this country in 1851, and to this Co. in 1866; owns 200 acres; married Christine Shilling, in 1845; she was born in Germany; they have five children: Conrad, Maggie, Henry, Daniel and Katie.

Hepfir John, laborer; Shannon.

Hofer M. farmer; Sec. 13; P. O. Shannon.

Hofer Wm. farmer; Sec. 13; P. O. Shannon. Holmes David, farmer; Sec. 9; P.O.Shannon.

HOLMES THOMAS, Farmer; Sec. 10; P. O. Shannon; born in England, in 1830; came to this Co. in 1851; owns 671% acres; married Miss Margaret Boardman, in 1853; she was born in La Salle Co., Ill.; they have five children living: William B., Martha, Mary J., Fanny and Thomas; lost five: Mary, John, Anna, Phæbe and Ida A.

HOY HENRY, Farmer; Sec. 13; P.O. Shannon; born in Pa., in 1840; came to this Co. in 1869; owns 210 acres land; served three years in the 92d I. V. I., and

was with Sherman in his March to the Sea; married Miss Eliza R. Johnson, in 1871; she was born in Carroll Co.; they have three children: Amanda, Daniel and Una.

JONES ISRAEL, retired farmer; Sec. 23; P. O. Shannon.

Jones Jas. farmer; Sec. 23; P. O. Shannon.

 $K^{\mathrm{EENEY}}_{\mathrm{Lanark.}}$  GRIFFIN, farmer; P. O.

Kersey Henry, farmer; Sec. 14; P.O.Shannon. Kersey Sam'l, farmer; Sec. 14; P.O.Shannon. Kopph John, farmer; Sec. 24; P.O.Shannon. Kramer B. F. farmer; Sec. 23; P.O.Shannon. Kramer W. F. farmer, Sec. 23; P.O.Shannon.

L AMM ANDREW, farmer; Sec. 1; P. O. Shannon.

Lamm T., Sec. 1; P. O. Shannon.

Layman S. farmer; Sec. 25; P. O. Shannon. Larking Robert, farm.; S. 17; P. O. Lanark. Leonard Sam. farm.; Sec. 3; P. O. Shannon. Lindsey Jas. laborer; Sec. 28; P. O. Lanark. Lowman S. F. farmer; S. 36; P. O. Lanark. Lowman Scott, farm.; Sec. 36; P. O. Lanark. Lutz Isaac, farmer; Sec. 13; P. O. Shannon. Lutz John, farmer; Sec. 23; P. O. Shannon. Lutz Wm. farmer; Sec. 4; P. O. Shannon.

M CCUNE FRANK, farmer; Sec. 35; P. O. Lanark.

McCune John, farmer; Sec. 33; P.O. Lanark. McGinness Patrick, farm. S. 7; P.O. Lanark. Mackey Fred. farmer; Sec. 31; P.O. Lanark. Martin Henry M. farmer; Sec. 16.

Mattis John, farmer; Sec. 3; P. O. Shannon. Mattis Sol. farmer; Sec. 3; P. O. Shannon.

Mellinger Ed. farmer; Sec. 30; P. O. Lanark.

MELLINGER HENRY, Farmer; Sec. 30; P. O., Lanark; born in Franklin Co., Pa., 1819; came to this Co. in 1856; has been a School Director, and held the office of Assessor two terms; he married Sarah Wolf, in 1846; she was born in Pa., and died Sept. 5, 1875; has seven children: Annie, Edward, Emma, Ella, Alicc, Mazie, and William.

Merchant Jas. farmer; Sec. 5; P. O. Lanark. Miller Abraham, farmer S. 6; P. O. Lanark. Miller J. P. renter.

Miller J. farm; Sec. 6; P. O. Lanark.

MOLL DAVID, Farmer; Sec. 1; P. O. Shannon; born in Penn., 1821; came to this state in 1854 and to this Co. in 1863; owns 240 acres; has held office of School Director; he married Miss Sarah Hildebrand, Dec. 24, 1846; she was born in Penn; they have six children: John G., Eli H., Susan Verdelia, Rosilla M., David G. and Oscar B.

Moll Eli, farmer; Sec. 12; P. O. Shannon. Moll J. G. farmer; Sec. 15; P. O. Shannon. Montague A. farm; Sec. 26; P. O. Shannon. Mooney E. laborer; P. O. Lanark.

P. O. Shannon; born in England, 1819; came to this country in 1832, to Ogle Co. in 1837, and to this Co. in 1859; owns 75 acres; he has carted wheat to Chicago and sold for 40 cts., and sold his pork for \$1.50 per 100 lbs.; has held office of School Director; he married Fanny Basset, in 1852, she was born in N. Y.; they have four children: Mary E., Myrena, Lucy and William.

PAYNE DAVID, farmer; Sec. 11; P. O. Shannon.

Payne J. farmer; Sec. 11; P. O. Shannon. Payne Wm. farmer; Sec. 11; P. O. Shannon. Payne W. B. farm; Sec. 11; P. O. Shannon.

PEARSE JOHN, Farmer; Sec. 24; P. O. Shannon; born in England in 1820, came to this country in 1837, and to this Co. in 1838, and during this time has lived some years in Jo Daviess Co.; owns 240 acres; holds office of School Director; he married Miss C. Dunman in 1857; she was born in England; they have seven children: John, Charles, Franklin, Alfred, Emma, Ida and Nellie.

Peterson J. farmer; Scc. 5; P. O. Lanark. Pratt J. farmer; Sec. 22; P. O. Shannon.

PRATT JOHN, Farmer; Sec. 9; P.O. Shannon; born in England in 1818; came to this Co. in 1854; owns 360 acres; he married Ann Callow, in 1854; she was born in the Isle of Man.

Puterbaugh A. farm; Sec. 22; P. O. Shannon. Puterbaugh D. B. farmer; Sec. 31; P. O. Lanark.

PUTERBAUGH DAVID, Farmer; Sec. 22; P. O. Shannon; born in Pa. in 1817; came to this Co. in 1846; owns 678 acres in this state, and 377 acres in Iowa; he married Martha Neal, in 1840; she was born in Pa.; has nine children: Willoughby, Samuel, Stephen, Isaac, Almer, Eugene, Sarah, Minnie, Aaron.

Puterbaugh Eugene, farmer; Sec. 22; P. O. Shannon.

PUTERBAUGH GEORGE W. Farmer; Sec. 28; P. O. Lanark; born in Pa., 1834; came to this Co. in 1848; owns 300 acres; married Katie Sword, in 1869; has three children: Collin P., Howard R., and George E.

Farmer; Sec. 27; P. O. Lanark; born in Pa. in 1828; came to this Co. in 1848; owns 258 acres; has held office of School Director; he married Ruth Prather, in 1858; she was born in Md.; has four children: Walter Scott, Flora, Harry, Ernest.

PUTERBAUGH HENRY B. Farmer and Grain and Stock Dealer; Sec. 29; P. O. Lanark; born in Pa. in 1827; came to this Co. in 1827; owns 625 acres; has held offices of Town Treasurer, Supervisor, and Justice of the Peace; he ships more cars of stock and grain than any one shipper on the line of the Western Union R. R.; he married Miss M. E. Yontz, in 1850; she was born in Md.; has nine children living: Frank P., Amanda, Ella S., Emma, Albert, Willie, Edwin, Ida, and Maud; lost one.

Puterbaugh Isaac, farmer; Sec. 22; P. O. Shannon.

Puterbaugh Nicholas, farmer; Sec. 20; P. O. Lanark.

Puterbaugh Samuel, farmer; Sec. 26; P. O. Lanark.

Puterbaugh Stephen, farmer; Sec. 22; P. O. Shannon.

Puterbaugh Willoughby, farmer; Sec. 15; P. O. Shannon.

RANDALL A. E. farmer; Sec. 6; P. O. Lanark.

Reaper Philip, farm; Sec. 20; P.O. Lanark. Reasoner Geo. farmer; Sec. 32; P.O. Lanark. Reasoner W. farmer; Sec. 32; P.O. Lanark. Reffley Fred. farmer; Sec. 20; P. O. Lanark. Renner J. D. farmer; Sec. 5; P. O. Lanark. Roach John, farmer; Sec. 6; P. O. Lanark. Rodgers Wm. farmer; Sec. 6; P.O. Shannon.

ROWLAND COLLIN P. Farmer; Sec. 33; P. O. Lanark; born in Cherry Grove Tp.; owns 240 acres land; married Sadie Boyd, in 1873; she was born in this Tp.; have two children: Harry M. and Clinton P.

Rowland D. farmer; Sec. 35; P. O. Lanark.

ROWLAND GEO. H. Farmer; Sec. 28; P. O. Lanark; born in this Tp., in 1848; owns 160 acres land; married Hannah Zuck, in 1870; she was born in Pa.; have three children: Bertha, Katie and Charlie.

Rowland Jno., Sr., retired farmer; Sec. 33; P. O. Lanark.

ROWLAND JOHN E. Farmer; Sec. 32; P. O. Lanark; born in Cherry Grove Tp., in 1854; owns 160 aeres land; married Helen A. Dubbel, in 1876; she was born in Md.; have one child, Carrie E.

Rowland S. farmer; Sec. 23; P. O. Shannon. Royer Dan'l, farmer; Sec. 33; P. O. Lanark. Royer D. B. carpenter; Sec. 33; P. O. Lanark. Royer D. S. farmer; Sec. 31; P. O. Lanark. Royer G. A. farmer Sec. 31; P. O. Lanark.

RUBENDALL BENJ. Farmer; Sec. 36; P. O. Shannon; born in Pa., in 1827; came to this Co. in 1846; owns 80 acres land; has held offices of School Director and Collector; married Rebecca Wolf, in 1845; she was born in Pa., and died in 1863; in 1864, he married Rebecca Deet, who was born in Pa.; he has eight children: James, Henry, William, David, George, Abagail, John and Samuel; lost one son, Isaac.

SCHNEIDER JOHN M. farmer; Sec. 19; P. O. Lanark.

Schrader E. farmer; Sec. 6; P. O. Shannon. Sheller David, farm; Sec. 31; P.O. Lanark. Sheller Samuel, farm; Sec. 30; P.O. Lanark. Shideler David, farm; Sec. 18; P.O. Lanark. Shore Daniel.

SHORE JOSHUA, Farmer; Sec. 1; P. O. Shannon; born in Pa. in 1815; came to this Co., April 13, 1866; owns 160 acres land; married Miss Nancy Parks, in 1838; she was born in Pa.; have seven children: Edward A., Evaline, Daniel, Nelson, Jennie, William and Lizzie.

Smith John, farmer; Sec. 7; P.O. Lanark.

SPANGLER FRANK A. Farmer; Sec. 11; P.O. Shannon; born in Germany, in 1834; came to this Co. in 1856; owns 160 acres land; married Mary Stephens, in 1857; she was born in N. Y.; have six children: Josephine, Joseph, Charles, Barney, Mary and Rosa.

Stall C. G. laborer; Sec. 17; P.O. Lanark. Straup E. A. farmer; Sec. 2; P.O. Shannon. Straup Henry, farm; Sec. 2; P.O. Shannon. Straup Jacob, farm; Sec. 14; P.O. Shannon. Straup John, farm; Sec. 2; P.O. Shannon. Straup Wilson G. farm; S. 14; P.O. Shannon. Straup Wilson, farm; Sec. 2; P.O. Shannon. Straup Wilson, farm; Sec. 2; P.O. Shannon. Straw R. B. farm; Sec. 14; P.O. Shannon. Strickler Henry, farm; Sec. 34; P.O. Lanark. Strickler Jacob H. farm; S. 34; P.O. Lanark. Stover Benj. farm; Sec. 32; P.O. Lanark. Stubbs William, rambler.

Sturtevant Jacob, lab; Sec. 17; P.O. Shannon. Sturtevant J. laborer: P. O. Shannon.

Sturtevant J. laborer; P. O. Shannon.
Sword B. F. farmer; Sec. 34; P. O. Lanark.
Sword David, farmer; Sec. 21; P. O. Lanark.
Sword Geo. farmer; Sec. 28; P. O. Lanark.
Sword John farmer; Sec. 15; P. O. Shannon.
Sword J. B. farmer; Sec. 32; P. O. Lanark.
Sword N. M. farmer; Sec. 31; P. O. Lanark.
Shrader H. C. farmer; Sec. 7; P. O. Shannon.
Sword Mon. farmer; Sec. 32; P. O. Lanark.
Sword Saml. farmer; Sec. 28; P. O. Lanark.

TEMPLEMAN JOSEPH, Farmer; Sec. 2; P. O. Shannon; born in the place he now lives, in 1853; owns 120 acres; he married Miss S. Verdelia Moll, in 1877; she was born in Stephenson Co.

THORNTON GEO. Farmer; Sec. 35; P. O. Lanark; born in Nottinghamshire, England, in 1820; came to this Co. in 1853; owns 220 acres; has held office of School Director; he married Miss A. Holmes, in 1851; she was born in England, and died Feb. 21, 1877; has three children: Mary A., John W. and Elizabeth.

UPDEGRAPH WILLIAM, farmer; Sec. 23; P. O. Shannon.

 $m V_{8; P. O. Lanark.}^{AN \, BROCKLIN \, NELSON, \, farmer; Sec.}$ 

Van Brocklin S. farmer; Sec. 8 P. O. Lanark.

VAN BROCKLIN GILES, Farmer; P. O. Lanark; born in N. Y., March 18, 1824; came to this state, Oct. 15, 1849; has held offices of School Director, Town Trustee and Collector; he married Matilda Garrison, March 14, 1852; she was born in Pa.; has four children: Nelson M., Silas G., Francis S and Phebe R.; lost two: Eunice E. and Maurice G.

WARBLE AARON, farmer; Sec 34; P. O. Lanark.

Weigle Jacob, farmer; Sec. 3; P. O. Shannon. Whitmer A. M. carp. Sec. 21; P. O. Lanark.

WILFONG JAMES, Farmer; Sec. 1; P. O. Shannon; born in Ind., 1829; came to this Co. in 1856; owns 185 acres; has held offices of School Director, School Trustee, Road Commissioner and Collector; he married Miss Elizabeth Hepbern, in 1850; she was born in Ind.; they have eight children living: Martin, Marinda, Phebe, William, Mary, George, John and Thomas.

Wilfong M. farmer; Sec. 1; P. O. Shannon.

Wilhelm E. farmer; Sec. 14; P. O. Shannon. Wilhelm H. farmer; Sec. 13; P. O. Shannon. Wilhelm G. farmer; Sec. 14; P. O. Shannon. Willey R. farmer; Sec. 1; P. O. Shannon.

WILLEY WM. Farmer; Sec. 1; P.O. Shannon; born in England, in 1809; came to this country in 1831, and to this Co. in 1837; owns 200 acres; has held office of School Director; he married Miss Jane Pearse, in 1844; she was born in England; they have six children living: Dorathy J., Mary C., Robert P., Maggie F., John A. and Abraham L.; lost three: John, Elizabeth and William.

Wolf S. farmer; Sec. 16; P. O. Shannon. Wolford D. farmer; Sec. 19; P. O. Lanark.

ZIER JOHN, Farmer; Sec. 16; P. O. Shannon; born in Germany, in 1829; came to this country, in 1849, and to this Co., in 1854; owns 214 acres; he married Margaret Dieterich, Dec. 4, 1857; she was born in Germany; they have three children: Emanuel Lenford and John.

ZIER PAUL, Farmer; Sec. 18; P. O. Lanark; born in Germany, in 1824; came to this country, in 1849; lived five years in Penn., and came to this Co., in 1854; owns 230 acres; has sold pork for \$1 per 100 pounds; has worked for \$12 per month; he married Lizzie Paul, in 1853; she was born in Germany; they have four children: Mary, Margaret, George H. and Frank.

Zuck David, farmer; Sec. 21; P. O. Lanark.

Zuck Jacob, farmer; Sec. 21: P. O. Lanark.

Zuck Samuel, farmer; Sec. 21; P. O. Lanark.



#### SHANNON TOWNSHIP.

A LEXANDER JAMES, retired farmer; Shannon.

Amelsberg Benhard, laborer; Shannon. Amelsberg Dick, teamster; Shannon.

Artz Amos, teamster; Shannon.

Artz Sam, farmer; Sec. 18; P. O. Shannon.

Ayers Mahlon, well driller; Shannon.

Ayers Robert, well driller; Shannon.

BARNES WILLIAM H. farmer; Sec. 20; P. O. Shannon.

BARNES JEFFERSON, Farmer; Sec. 20; P. O. Shannon; born in Maryland, in 1827; came to this Co., in 1871; owns 560 acres; he married Miss Amanda Dye, in 1853; she was born in Maryland; has four children; William H., John J., Edward S., and Delpha; lost one daughter, Louisa.

Barron Jos., farmer; Sec. 6; P. O. Shannon. Barron Thos. Sr., farm; S. 6; P.O. Shannon.

BARRON THOMAS, Jr. Farmer; Sec. 6; P. O. Shannon; born in Ireland in 1831; came to this state in 1849; has held office of Road Commissioner; owns 450 acres; he married Miss Ann Barron, in 1862; she was born in Ireland; has four children: Mary J., William H., C. Agnes, and Alice C.

BAYSORE JOSEPH, Miller; Shannon; born in Pa., in 1836; came to this Co. in 1877; he is proprietor of the Shannon Steam Mills; he married Miss Eliza Medora, in 1858; she was born in Pa.; has two children: Elmerand Merrill; lost two, Russell and Merritt.

Bear F. X. clerk; Shannon.

Beahler Reuben, shoemaker; Shannon.

Beck Joseph, farmer; Sec. 17; P.O. Shannon.

Beggin Patrick, laborer; Shannon.

Beldt John, farmer; Sec. 28; P. O. Shannon.

Berket Henry, laborer; Shannon.

Black William, blacksmith; Shannon.

BOHEN J. T. Shoemaker; Shannon; born in Germany, in 1825; came to this Co. in 1855; married Hannah Feltman, in 1856; she was born in Germany; they have six children: Herman, Elias, John, Lizzie, Mary and Hannah.

Bolinger Eli, farmer; Sec. 7; P.O.Shannon. Bowen James, farmer; P.O. Cherry Grove. Bowers H. farmer; Sec. 31; P.O. Shannon.

Bowers Jos. farmer; Sec. 31; P. O. Shannon

Brandt M. L. well driller; Shannon. Brenner Benjamin, farmer; P. O. Shannon.

Brenner Henry, wagon maker; Shannon. Bromse Wilkie, farmer. Brown Sanford, carpenter; Shannon. Burt Edmund, stock dealer; Shannon.

Burt R. B. farmer; Sec. 30; P. O. Shannon. Burt Wm. farmer; Sec. 30; P. O. Shannon.

BUTTERBAUGH S. H. Druggist; Shannon; born in Pa. in 1844; came to this Co. in 1849; has been established in business 9 years; he enlisted in the 146th I. V. I., and served until the regiment was mustered out; has held office of Town Clerk; married Miss M. Giddings, in 1868; they have four children: Anna M., Lucia G., Meda and Ethel.

Byers D. C. farmer; Sec. 31; P.O.Shannon.

BYERS GEO. C. Farmer; Sec. 31; P. O. Shannon; born in Blair Co., Pa., in 1844; came to this Co. in 1854; owns 160 acres; married Miss Mary Bossler, in 1873; she was born in Pa.; they have one child, Charles H.; enlisted in the 142d I. V. I., and afterwards re-enlisted in the 15th I. V. I., and served until the close of the war.

CAMPBELL GEORGE, laborer; Shannon.

Cannon Michael, laborer; Shannon.

Carter George, farmer; Sec. 5; P.O. Shannon. Clark John, blind man; Shannon.

Clark Owen, stone mason; Shannon.

COLLINS CHARLES C. Grain Dealer; Shannon; born in Orleans Co., N. Y., in 1831; came to this Co. in 1865; he married Miss Cornelia Goodrich, in 1856; she was born in N. Y; they have three children: Minnie B., Kitty G. and Albert, lost one son, Harvey.

Connelly R. clerk post office; Shannon.

Conner P. laborer; Shannon.

COOK R. M. of the firm of Sherwood & Cook, Bankers, Shannon; born in New Hampshire in 1835; came to this Co. in 1856; owns 80 acres; has held offices of Town Clerk, Supervisor, School Trustee, and School Director; he married Miss Phebe Sherwood, in 1863; she was born in N. Y; they have five children: Hattie E., Emma, Alice, Harry S. and Herbert.

Cooney Frank, laborer; Shannon.

CORRIE WILLIAM. Painter; Shannon; born in Scotland in 1845; came to this Co. in 1874; he married Anna Black, in 1866; she was born in Ogle Co.; they have four children: Belle, William A., Edward and Blanche.

Coulter J. H. meat market; Shannon.

COWAN W. S. Grain Dealer, Shannon; born in Penn. 1849; came to this Co. in 1856; married Miss Lucy Hileman, in 1873; she was born in Penn.

Cowley Joseph, Shannon.

COWLEY T. C. Hardware and House Furnishing Goods, Shannon; born in Mass. in 1852; came to this Co. in 1860.

Crabtree M. farmer; Sec. 29; P. O. Shannon. Cram D. farmer; Sec. 21; P. O. Shannon.

D<sup>ANIELS</sup> JACOB, farmer; Sec. 28; P. O. Shannon.

Daniels A. farmer; Sec. 33; P. O. Shannon. **DEAL A. W.** Druggist and Dealer in Stationery, Paper Hangings, etc., Shannon; born in Penn. in 1840; came to this Co. in 1871; he is associated in business with Jno. C. Moyer, under the firm name of Deal & Moyer; he married Miss Loretta Madison, Dec. 25, in 1872; she was born in Illinois; they have one child,

Dellinger B. L. stone mason; Shannon.

Nevvia, lost one daughter.

**DODDS ANDREW,** Farmer; Sec. 6; P. O. Shannon; born in Scotland in 1809; came to America in 1831, and settled in Savanna in 1837, and is one of the oldest settlers; owns 160 acres; has held offices of School Director, Highway Commissioner, and Supervisor; he married Miss Elizabeth Pearse, in 1838; she was born in England; has five children: William, Mary, Joseph, Dollie, and Andrew. Dodds Joseph, farmer; Sec. 6; P.O. Shannon.

DODDS WM. Clerk for C. C. Collins; Shannon; born in Savanna, Carroll Co., in 1839; he married O. E. Dougherty, in 1867; she was born in Ohio; has one child, Ida, by former marriage, and two by second marriage, Zula G. and Wm. Martin.

Dunman John, laborer; Shannon.

Dugard Charles, laborer; Shannon.

EBY JOSEPH, retired farmer; Shannon.

and Stock Dealer; Shannon; born in Pa. in 1835; came to this state in 1855, and to this Co. in 1859; owns 160 acres; has held offices of Road Commissioner, Town Clerk, School Director and School Trustee; he married Miss L. Neikirk, in Jan. 1863; she was born in Md.; has one child living; lost four.

Eisenbise John, farm; Sec.29; P.O. Shannon. Erb Joseph, farmer; Sec. 7; P. O. Shannon.

HEORY HENRY, blacksmith; Shannon.

Flory John, R. R. carpenter; Shannon.

Flory Louis, cooper; Shannon. Fox Frank, teamster; Shannon.

FRUCKSEN LUCAS, Farmer; Sec. 4; P. O. Shannon; born in Germany, 1838; came to this country in 1854; owns 280 acres; has held office of School Director; he married Miss Taka Kards, in 1865; she was born in Germany; has four children, Peter, Jopa, Nannie and Fukal.

FRY GEORGE, Retired Farmer; Shannon; born in Germany in 1814; came to this country in 1830, and to Ogle Co. in 1852; owns 260 acres; he married Margaret Kline, in 1840; she was born in Germany; has ten children: Christianson, Jacob, Samuel, George, Moses, Catharine, Elizabeth, Mary, Lucy, and Sarah; lost two.

ALLAGHER PETER, laborer; Shannon.

Garrity Pat. laborer; Shannon.

OEMMILI. WM. Farmer; Sec. 6; P. O. Shannon; born in Pa., in 1826; came to this state in 1852, and to this Co. in 1857; owns 202 acres; holds office of School Director and Assessor; married Miss Susan Brenner, in 1850; she was born in Pa.; have nine children: Wiley, Calvin, Emma J., Howard S., William N., Carrie I., Etta, Luella M., John A. and Harry E.

Gemmill W. C.

Gerhart Benjamin, hostler.

Gettemy H. II. farmer; Sec. 21; P.O.Shannon. Giddings V. farmer; Sec. 5; P. O. Shannon. Good Elias, farmer; Sec. 8; P. O. Shannon. Guyer Wm. C. farmer; Sec. 28; P.O.Shannon.

HARMAN CHRIST. farmer; Sec. 29; P. O. Shannon.

Hartman J. farmer; Sec. 29; P. O. Shannon.

HAUGHEY JOHN Y. Farmer; Sec. 20; P. O. Shannon; born in Jefferson Co., O., in 1821; came to this Co. in 1860; owns 80 acres; has held office of School Director; married Miss Mary J. Ewing, in 1846; she was born in Pa.; they have four children living: James H., Mary J., John E. and Laura B.; lost five.

HEALY RICHARD W. Insurance Agent, Real Estate Dealer and Money Loaner; Shannon; born in Wyoming Co., N. Y., in 1835; came to this Co. Aug. 5, 1845; enlisted in the 15th I. V. I., and served until the regiment was mustered ont; married Cora Z. Lambert, in 1856; she was born in Pa.; they have seven children: Livingston L., Nellic, Clyde M., Fay B., Hattie E., Stewart L. and Cora Z.; lost one daughter, Eulalia.

Heber Mat. carpenter; Shannon.

HERMAN DAVID, Farmer; Shannon; born in Pa., in 1818; came to this Co. in 1866; owns 110 acres; married Rachel Graves, in 1840; she was born in Pa; they have six children: Manuel, William, Lincoln, Sarah, Aurora and Mary; lost two: Henry and Robert.

Herman M. H. laborer; Shannon. Hillery Lemuel, preacher; Shannon.

HINES C. Dealer in Hardware, Stoves, Agricultural Implements and Tinware; born in Germany in 1833; came to this Co. in 1865; has served as Town Trustee and and Police Magistrate; he married Elizabeth Wirth, in 1857; she was born in Pa.; has ten children; Clara, Anna, hobert, Maggie, Katie, Eda, Josephine, Theodore, Paul, and Fred; lost two, Minerva and Lizzie.

Hood William, tailor; Shannon.

Hoyman H. H. grain buyer; Shannon.

Humbert D. L. laborer; Shannon.

Hursh Sam. L. teacher; Shannon.

Hyzer Andrew, farm; Sec. 31: P.O. Shannon.

HYZER PETER, Farmer; Sec. 31; P.O. Shannon; born in N.Y., 1828; came to this Co. in 1855; owns 160 acres; has held offices of School Director and Justice of the Peace; he married Elizabeth Hoyt, in 1852; she was born in N.Y.; has five children: Hannah, Andrew H., Sarah E., Abraham L., Emma J.

## TRVIN LOTT M. well driller; Shannon.

EHM JACOB, Lumber and Coal Dealer; Shannon; born in Germany in 1832; came to this Co., in 1861; has served as Town Trustee; he married Miss Catherine Meinzear, in 1861; she was was born in Germany; has three children: Jacob L., Luella, and Clayton W.; lost two; he enlisted in the 74th I. V. I., and was discharged for disability.

Kettner Peter R. school teacher; Sec. 20; P. O. Shannon.

Kenniger Jas. farmer; Sec. 7; P.O. Shannon.

Farmer; Shannon; born in Pa., in 1811; came to this Co., in 1854; has held office of School Director: he married Miss Nancy Becker, in 1830; she was born in Pa.; has four children: Julia, Reuben, Mary, Ellen, Jennie; lost six.

Kinney John, section boss; Shannon.

Krider Christ, Sec. 9; Shannon.

Krider Eli, Sec. 9; P. O. Shannon.

Krocker John, groceryman; Shannon.

Kruiger E. farmer; Sec. 20; P. O. Shannon.

LASHELL CLARENCE, clerk; Shannon.

Lashell D. H. egg and butter dealer.

Lashell George M. merchant; Shannon.

LASHELL J. S. Of the firm J. S. Lashell & Son; Shannon; Dealers in Dry Goods, Groceries, Boots and Shoes, Hats and Caps; born in Penn., in 1815; came to this state in 1854, and to this Co. in 1861; has held office of School Trustee and School Director, Supervisor and School Treasurer ten years; he married Miss Martha Kipp, in 1837; she was born in Penn.; they have eight children: George, David, Lydia, Mary, Anna, Clarence, Charles and William.

LAUKER JAMES, Retired Farmer; Shannon; born in Penn., 1825; came to this Co. in 1850; owns 160 aeres; has held offices of School Director, Commissioner of Highways, Supervisor and Collector; he married Miss Sarah Sanders, in 1847; she was born in Penn.; they have nine children: Mary S., Anna E., Sarah F., Nancy J., Emma A., Lucy A., Amanda G., James, Madison and Daniel S.

Leonard John  $\Lambda$ . carpenter; Shannon.

Lichtenberger William.

Linderman A. F. merchant; Shannon. Lockman Fred, grocery; Shannon.

Lory Abraham, butcher; Shannon. Lutz B. F. teacher; Shannon.

## McCOURT B. laborer; Lanark.

McGinnis Frank, laborer; Shannon.
McGregor J. W. retired; Shannon.
McGuire James, laborer; Shannon.
McNamond T. railroad laborer; Shannon.
McNutt T. G. farm; Sec. 7; P. O. Shannon.
Mattingly George, constable; Shannon.

MASTIN J. M. D. Lumber and Coal Dealer, Shannon; born in Ohio in 1825; settled in Stephenson Co. in 1825, and came to this Co. in 1861; has held offices of Collector and School Trustee, and holds offices of Justice of the Peace and Supervisor; is Charman of the Board; practiced medicine many years; married Miss Catherine Dougherty, in 1853; she was born in Ohio; they have three children: George C., James W. and Maggie.

Miller Geo. blacksmith, Shannon.

Miller J. B. retired; Shannon.

Mishler Barton, dealer in ag. imp.; Shannon.

Molchior H. shoemaker; Shannon.

Moran Mat. F. Shannon.

Mozer C. retired farmer; Shannon.

MOYER JNO. C. of the firm of Deal & Moyer, Dealers in Drugs, Stationery and Wall Paper, Shannon; born in Dauphin Co., Penn., in 1854; came to this Co. in 1870.

Moyer Wm. farm hand; Shannon. Mulvaney J. farmer; Sec. 5; Shannon. Mulvaney R. farm; Sec. 5; P. O. Shannon. Myers L. well driller; Shannon.

NEWCOMER T. P. Dealer in Dry Goods, Groceries, Boots and Shoes, etc., Shannon; born in Penn. in 1829; came to this state in 1857 and to this Co. in 1864; has held office of Postmaster for the past four years; is Justice of the Peace and School Trustee; he married Miss Anna M. Conway, in 1856; she was born in Penn; they have two children; Gertrude and Hortense.

NESSEMEIER CONRAD, Farmer; Sec. 16; P. O. Shannon; born in Germany, 1816; came to this Co. in 1862; owns 440 acres; he married Christine Ritchmeyer in 1855; they have five children: Fred, Harmon, Caroline, August and William; Mrs. Nessemeier has one case by Court properties. Harmon, Pitch son by former marriage: Henry Ritchmeyer.

NORTHEY ELIJAH, Jeweler and Watchmaker, Shannon; born in England in 1826; came to this country in 1832, and to this Co. in 1854; has served as School Director; he married Eliza Droze, June 13, 1850; she was born in Philadelphia.

'BRIEN P. farmer; Sec. 5; P. O. Shannon.

## PASSHITZ MAT, Cherry Grove.

Peterson E. E. carpenter; Shannon. Piper J. F. carpenter; Shannon. Potorf W. H. retired farmer;

REDDINGTON DENNIS. teamster;

Reddington Ed. teamster; Shannon. Reddington J. laborer; Shannon. Reddington Patrick, laborer; Shannon. Richards Mat. carpenter; Shannon. Rogers John, retired; Shannon.

Rummel George, laborer; Shannon.

RUMMELL JOHN, Furniture Dealer and Undertaker, Shannon; born in Germany, in 1815; came to this country in 1844; and to this Co. in 1874; owns 170 acres in Ogle Co.; he married Mary L. Guyer in 1845; she was born in Germany; has seven children: George, William, Richard, Louisa, John, Cornelius and Elizabeth; lost five.

Rummel William, clerk; Shannon.

## SHANER MIKE, merchant; Shannon.

SHAFER GEORGE, Farmer; Sec.16; P. O. Shannon; born in Germany; came to this country in 1830, and to this Co. in 1852; owns 500 acres; has held office of School Director; he married Miss Margaretta Miller, in 1841; she was born in Germany; has ten children: William H., Elizabeth, Melvina, Martha, Mary, Michael, Reuben, George, Joseph and Wesley.

Shafer George, farmer; Sec. 16; P.O.Shannon. Shannon William, Shannon.

Sheffler J. restaurant; Shannon.

Shelly E. A. farmer; Sec. 16; P. O. Shannon. Sherwood (harles, banker; Shannon.

Shily B. F. saddle and harness maker; Shannon.

Shily Frank, farmer.

Shirk Levi B. farm; Sec. 16; P.O. Shannon.

Shirk H. L. farmer; Sec. 9; P. O. Shannon. Shirk Samuel B, retired; Shannon. Shore N. C. laborer; Shannon. Shout James A. butcher; Shannon. Shout J. A. retired; Shannon. Sizer Thomas, well driller: Shannon.

SMITH JOHN I., M. D., Physician and Surgeon; Shannon; born in Canada, June, 1843; came to this Co. in 1872; he married Miss Wealthy Taber, in 1877; she was born in Ohio.

Smith Philetus, retired; Shannon.

Smith C. A. carpenter; Shannon.

SMITH T. A., M. D., Physician and Surgeon; born in Byron, Ogle Co., Dec. 30, 1846; came to this Co., 1874; he married Miss Lydia Kellogg, Jan. 1, 1873; has one child.

Snow D. plasterer; Shannon.

SPEENBURGH PETER, Proprietor of the Shannon House; Shannon; born in N. Y. in 1831; he came to this Co. in 1864; he married Adelia A. Jones, in 1852; she was born in N. Y., and died in 1863; he married for his second wife Miss Emily De Lopp, in 1869; she was born in Wis.; has four children by first marriage: Mary E., Effie M., Ada B., and Leonidas D., and two by second marriage: Arte-

misia and Ione. Spengler Charles, blacksmith; Shannon.

Spengler John, shoemaker; Shannon.

Spengler Joseph, retired; Shannon.

Spies Jacob, retired; Shannon.

Sprogle S. H. physician; Shannon.

Springstead Wm. restaurant; Shannon.

Stineman Jacob, drayman; Shannon.

Stoner David, farmer.

Stoner Henry, retired farmer; Lanark. Stoner Jacob, farmer; Sec. 29; P.O.Shannon.

STONER SOLOMON, Farmer; Sec. 8; P. O. Shannon; born in Pa., in 1846; came to this Co. in 1877; owns 120 acres; married Miss Mary Fry, in 1872; she was

born in Ogle Co.; they have two children: Laura M. and Edgar R. Stonerook S. farmer; Sec. 20; P.O. Shannon. Strow N. H. retired farmer; Shannon.

EMPLE BENJAMIN, farmer; Sec. 29; P. O. Shannon.

Temple H. farmer; Sec. 29; P. O. Shannon. Temple W. farmer; Sec. 20; P. O. Shannon.

THOMETZ STEPHEN, Restaurant and Confectionery; born in Austria, in 1840; came to this Co. in 1869; married Miss Ella Reichard, in 1865; she was born in Cook Co., Ill.; they have six children: Michael, Margaretta, Henry, Annie, Mattie and Tracy.

Thornton John, laborer; Shannon.

Truckermiller C. F. clerk; Shannon.

VANDERLAS B. plasterer; Shannon.

Vaughan M. railroad hand; Shannon. Vaughan Wm. railroad hand; Shannon.

## WHITMORE ED. laborer.

Whitmore George N. constable; Shaunon.

WHITE J. D. Shannon; born in O., in 1834; came to this state in 1854, and to this Co. in 1857; married Mrs. S. C. Bole, in 1874; she was born in Pa.; has two children by former marriage: Hortie and Lida.

Whisler Victor; laborer; Shannon. Wiche Frank, harness maker; Shannon. Williamson J. farmer; Sec. 20; P.O.Shannon. Wimer Win. J. farmer; Sec. 10; P.O.Shannon. Wolf S. R. farmer; Sec. 30; P. O. Shannon.

YEAGER A. Lumber and Coal Dealer; Shannon; born in Pa., July 15, 1821; came to this Co., April 15, 1864; has held office of School Director; married Lydia Werner, in 1844; she was born in Pa.; they have five children: Delia, Enoch L., Lizzie, Mary J. and Hannah.

ZINN PETER, carpenter.

#### FREEDOM TOWNSHIP.

A DAMS CHRIST, farmer 36; P. O. Lanark.

Adams Robert J. farm; S. 3; P. O. Lanark, Armoland Samuel, lives with father, John S. Arnold J. S. farmer; Sec. 9; P. O. Mt. Carroll.

Arnold Wallace, Sec 2; P. O. Mt. Carroll. Awbrey Thos. farm renter; Sec. 19; P. O. Mt. Carroll.

BAKER HENRY, farmer; Sec. 14; P. O. Lanark.

Baumbaugh J. S. farm; S. 21; P. O. Lanark. Bashaw D. E. farm; Sec. 6; P. O. Mt. Carroll. Bashaw J. farmer.

Bashaw Oliver, lives with father, D. E. Bashaw W. D. farm; S. 6; P. O. Mt. Carroll.

Bast Conrad, farmer; Sec. 14; P. O. Lanark. Beeler P. farmer; Sec. 27; P. O. Mt. Carroll. Bender G., Sr., farm; Sec. 27; P. O. Lanark. Bissicummer U. farmer; Sec. 17; P. O. Mt. Carroll.

Blair John, farmer; Sec. 14; P. O. Lanark. Bopp A., Sr., farmer; Sec. 11; P. O. Lanark.

CARTER S. E. farmer; Sec. 10; P. O. Lanark.

Cleridence J. T. laborer; Mt. Carroll. Collins S. farmer; Sec. 9; P. O. Lanark.

DAUGHTERTY JONES H. farmer; Sec. 15; P.O. Mt. Carroll.

Dean Oscar G. farmer; Sec.12; P.O. Lanark. Dean H. Isaac, farm; Sec. 12; P.O. Lanark. Ditsworth H. farmer; Sec. 26; P.O. Lanark. Dysling Frank, farm; Sec. 1; P.O. Lanark. Dyslin Lewis H. farm; Sec. 1; P.O. Lanark. Dyslin Morris, farm; Sec. 1; P.O. Lanark. EBY MATHIAS, farm; Sec. 22; P. O.

Eisenbise G. farm; Sec. 21; P.O. Mt. Carroll. Emert Jno. farm; Sec. 33; P.O. Mt. Carroll. Esherman David B. rents farm; Sec. 30; P.O. Lanark.

Eserhart Joseph, laborer; P.O. Mt. Carroll.

REEZER LEWIS, farmer; Sec. 24; P.O. Mt. Carroll.

Fritz Jno. Sec. 31; P.O. Mt. Carroll. Fritz Jno. Sec. 31; P.O. Mt. Carroll.

FRITZ WILLIAM, Farmer and Stock Raiser; Sec. 31; P.O. Mt. Carroll; born in Washington Co., Md., July 13, 1828; came to this Co. in 1855; owns 136 acres land, valued at \$8,160; is a democrat; never held any office; no office man; married Christina Richmond, of Alleghany Co., Pa.; had eleven children: George, William, Samuel, Thomas, John, Catherine, Margaret, Emma, David, Ralph and Franklin.

Fritz Wm., Jr., Sec. 31; P.O. Mt. Carroll.

GIDDINGS JABEZ, farmer; Sec. 3; P.O. Lanark.

Giddings Luther, Sec. 3; P. O. Lanark. Gill Eli, farmer; Sec. 14; P. O. Lanark. Grimm L. M. laborer; S.30; P.O. Mt.Carroll.

HARST CONRAD, farmer; Sec. 19; P. O. Mt. Carroll.

Hawks W. H. farmer; Sec. 35; P.O. Lanark. Haynes W. H. farm; S. 19; P.O. Mt. Carroll.

THESS CHRISTOPHER L. Farmer; Sec. 19; P. O. Mt. Carroll; born in Baltimore, Md., Oct. 18, 1833; came to this Co. in May, 1847; married Nabby Eliza Rowley, Dec. 25, 1867; she was born in Armstrong Co., Pa., Dec. 14, 1840; she

came to this Co. Oct. 15, 1854; he enlisted in Co. M, 2d Col. V. C., Jan. 21, 1863; discharged Sept. 23, 1865; did good service in Missouri against the rebels.

Hess L. farmer; Sec. 19; P. O. Mt. Carroll. Howell A. G. M. farm; Sec. 35; P.O. Lanark. Howell Henry, with father; Sec. 35; P. O. Lanark.

Howell Isaac N. Sec. 35; P. O. Mt. Carroll.

HOWELL JAS. R. Farmer; Sec. 35; P. O. Lanark; owns 102 acres land in this Co., valued at \$70 per acre; 160 in Iowa, valued at \$10 per acre; born in Hagarstown, Washington Co., Md., July 21, 1823; came to this Co. in the Fall of 1845; enlisted in the 71st I. V. I., July 9, 1862; discharged Oct. 29, 1862, having served his time of enlistment; democrat; Christian Baptist; married Barbara Eshelman, March 1, 1849; she was born at Sidehill, Bedford Co., Pa., July 20, 1822; have had six children: Abram G., Thomas F., Hannah S., Grace N., Charles S. (deceased), Joseph M.; his son, Thomas F., and daughter, Hannah S., were the first white children in Rock Creek Tp., where

Howell Thos. F. lives with father, Jas. R. Hungerford Grant, farmer; Sec. 20; P. O. Mt. Carroll.

Lanark now stands.

LER DAVID, farmer; Sec. 28; P. O. Mt. Carroll.

Her John, farmer; Sec. 15; P. O. Lanark.

JACKSON JAMES H. Farmer; Sec. 32; P. O. Mt. Carroll; rents farm; was born May 13, 1839, in Marion Co., Ind.; came to this Co., 1841; republican; Methodist; enlisted May 24, 1861, in the 15th I. V. I.; was in 20 engagements; discharged May 24, 1864; married, Aug. 1, 1864, Jane E. Stakemiller, who was born Jan. 19, 1845; they have had eight children; Alexis W., born Jan. 26, 1866; Mary C., April 29, 1867; Anna M., Jan. 30, 1869; Etta W., Aug. 3, 1870; Samuel S., Nov. 1, 1871; Jane E., Aug. 25, 1873, died July 18, 1874; Lulu May, June 2, 1875; Bertha Clara, Oct. 13, 1877.

Johnston J. M. farm; S. 18; P.O. Mt.Carroll. Johnston W. farm; Sec. 20; P.O. Mt.Carroll.

KAUFMAN D. farmer; Sec. 6; P.O. Mt. Carroll.

Kaufman G. farm; Sec. 6; P. O. Mt. Carroll.

KEISTER DAVID, Farmer; Sec. 12; P. O. Shannon; owns 120 acres land; value, \$30 per acre; republican; Evangelical; born, June 2, 1844, in Portage, Ohio; eame to this Co., June 2, 1868; enlisted Aug. 9, 1862, in the 93d I. V. I.; was in two engagements—Jackson and Champion Hull, Miss.; was wounded in the last engagement; discharged June 8, 1865; married Dorothy Behringer, who was born in Wurtemberg, Germany, Aug.

26, 1849; they have four children: William Henry, Ida May, Junsger Eliza, Harriet. Klippings F. farmer; Sec. 2; P. O. Lanark.

L AIRD WILLIAM R. farmer; Sec. 35; P. O. Lanark.

Landt Jerry, farmer; Sec. 2; P.O. Lanark. Layman Andrew, Sr., farmer; Sec. 29; P.O. Mt. Carroll.

Layman And., Jr., Sec. 29; P. O. Mt. Carroll. Lohr Jacob, auctioneer; Mt. Carroll.

Lowman A. farm; Sec. 33; P. O. Mt. Carroll. Lowman H. F. farm; S. 33; P. O. Mt. Carroll. Lowman Jos. M. Sec. 33; P. O. Mt. Carroll. Ludwick W. farm; Sec. 7; P.O. Mt. Carroll. Ludwick M. S. farm; Sec. 5; P.O. Mt. Carroll.

 ${
m M}^{
m cALHATTAN~JOHN,\,farmer\,;\,Sec.\,26\,;}_{
m P.O.~Lanark.}$ 

Sec. 35; P.O. Lanark; born in Washington Co., Md., April 15, 1842; came to this Co. Sept. 29, 1869; owns 40 acres land, valued at \$65 per acre; is a republican; member Methodist Church; married Mary Mark, July 2, 1868; she was born in Freedom, this Co; have had two children: Francis P., born Oct. 9, 1869, died March 16, 1876; Iva Auba, born Nov. 28, 1873.

Miller Jacob H. (lives with his father, Jonathan) P.O. Lanark.

Miller Jonathan, farm; S. 36; P.O. Lanark. Miller Henry, farm; Sec. 13; P.O. Lanark. Miller John E. farm; Sec. 16; P.O. Lanark.

born in Va., in Jan., 1807; came to this Co. in 1836; was among the earliest settlers of the Co.; died in Oct., 1856; was Co. Superintendent of Schools of this Co. for many years, and was a member of the second Constitutional Convention of this state for revising the constitution; married Miss Mary J. Davis, who was born in Washington Co., Va.; she still survives him; he left five children: William, John, Robert, Sarah and Margaret.

Mofflit John, farmer; Sec. 26; P.O. Lanark. Moore Jacob, farm; Sec. 31; P.O. Mt. Carroll. Moore Harlye, farm; S.31; P.O. Mt. Carroll. Murmert S., Sr., far; Sec. 18; P.O. Mt. Carroll. Murmert S., Jr., lives with father, S., Sr.

Myers Bart, Sec. 30; P. O. Mt. Carroll.

MYERS DANIEL, Farmer; Sec. 19; P. O. Mt. Carroll; owns 79 acres of land in this Co., and 14 acres in Jo Daviess Co.; born April 4, 1850, in Freedom, Carroll Co., Ill.; married Susan Deitrick, Nov. 11, 1869; she was born Oct. 13, 1850, in Freedom, Carroll Co., Ill.; they have three children; Amos, Henry and Eddy.

MYERS FRANKLIN, Farmer; Sec. 28; P. O. Mt. Carroll; was born Feb. 21, 1847, at Freedom, Carroll Co., Ill.; married Margaret A. Eisenbise, Feb. 13, 1872; she was born Oct. 13, 1851, in Elkhart Co., Ind.; they have one child, Lyman, born Feb. 15, 1874; owns 120 acres land; value, \$50 per acre; has taught school and been School Trustee four years.

Myers Paul, farm; Sec. 30; P.O. Mt. Carroll.

NASON JESSE, farmer; Sec. 31; P. O. Mt. Carroll.

Noble John, farm; Sec. 6; P. O. Mt. Carroll.

NOBLE WILLIAM, Farmer; Sec. 22;
P. O. Mt. Carroll; was born April 15, 1844,
in Ireland; married Sarah Smith, Aug. 9,
1867; she was born July 16, 1848, in Washington Co., Md.; they have six children:
Willie, Joseph, John, Laura, Ella and Libby; enlisted Aug., 1862, in the 45th Ill. Lead
Mine Regt. Inft.; re-enlisted in the 45th,
Jan. 5, 1864; served during the war; was
in twenty-three engagements; liberal republican.

ORR JESSE, farmer; Sec. 26; P. O. Mt. Carroll.

OVERCASH SAMUEL, Black-smith: Sec. 21; P. O. Lanark; was born June 10, 1825, in Franklin Co., Pa.; married Rebecca Lehman, Feb. 8, 1848; she was born Nov. 25, 1823, in Green Tp., Franklin Co., Pa; they have five children: Jacob, Daniel, Franklin, Ella and Alta; came to this Co. March 17, 1875; worked at blacksmithing twenty-four years; taken prisoner by Gen. Lee's Army at the time of his raid in Pa., and held ten days.

PARKER JOHN P. Farmer; Sec. 27; P. O. Mt. Carroll. Paul G. H. farmer; Sec. 12; P. O. Lanark. Phyle M. farmer; Sec. 23; P. O. Lanark. Peterbaugh Martin, farmer; Sec. 25; P. O.

Lanark.

## R ENNER ALBERT, Lanark.

Renner Eli P. farmer; Sec. 9; P. O. Lanark. Renner Dan. farmer; Sec. 9; P. O. Lanark. Renner David, farmer; Sec. 9; P. O. Lanark. Renner Nat, farmer; Sec. 3; P. O. Lanark. Renner Sam. farmer; Sec. 4; P. O. Lanark. Renner Simon P. farm.; S. 6; P. O. Lanark. Ritnour A. farmer; Sec. 13; P. O. Lanark.

Ritenour Adam, Sr. Rhan Henry, farmer; Sec. 12; P. O. Lanark. Rousch Kasper, farmer; Sec. 17; P. O. Mt.

Rouseh Kasper, farmer; Sec. 17; P. O. Mt. Carroll.
Rouser C. Sec. 18; P. O. Mt. Carroll.
Rouser Jno. D. farmer; Sec. 18; P. O. Mt.

Royer Dan. farmer; Sec. 15; P. O. Lanark.

SHADT WILLIAM, farmer; Sec. 16; P. O. Lanark.

Sing W. farmer; Sec. 13; P. O. Lanark. Sisler D. farmer; Sec. 29; P. O. Mt. Carroll.

P. O. Lanark; born in Carroll Co., Md., in 1847; came to this Co., in 1853; owns 220 acres; holds offices of Town Clerk, Justice of the Peace and School Director; he married Katie Ditswarth, in 1868; she was born in Penn.

Slifer J. W. painter; Sec. 29; P. O. Mt. Carroll.

Smith C. farmer; Sec. 30; P. O. Mt. Čarroll.
Smith E. farmer; Sec. 30; P. O. Mt. Carroll.
Sonders J. farmer; Sec. 33; P. O. Mt. Carroll.
Spears J. E. farmer; Sec. 1; P. O. Lanark.
Stakemiller W. farmer; Sec. 32; P. O. Mt. Carroll.

STITZEL JOSEPH, Farmer and Stock Raiser; Sec. 22; P. O. Mt. Carroll; born in Franklin Co., Pa, Jan. 20, 1833; came to this Co., June 23, 1845; was on the road five weeks coming here, in company with Mr. George Grove and family, Daniel Sherar and family, Daniel Leter and family, and Samuel Mitchell and family; owns 233 acres, valued at §6,524; takes no part in politics; German Baptist; married, Feb. 23, 1858, Catherine Slifer; they have nine children: Laura, Thomas, David, Louisa, Francis, Mary, Daniel, Alice and Isaac.

Snell Joseph, Sec. 22; P. O. Mt. Carroll.

TAYLOR HENRY, Farmer; Sec. 21; P. O. Lanark.

Taylor W. Farmer; Sec. 16; P. O. Lanark.

THETHER DANIEL, Farmer: Sec. 30; P. O. Mt. Carroll; born July 22, 1811, in Franklin Co., Pa.; came to this Co. June 25, 1845, being thirty-five days on the road; owns 200 acres land, valued at \$50 per acre: married, Nov. 26, 1840, Rebecca Stitt; she was born in Franklin Co., Pa., Oct. 19, 1817; they have ten children: Joseph, Mary Jane, Elizabeth, John, Daniel, Eliza R., Nancy, Katie, Emma (now deceased), Ida; republican; Methodist.

Teeter John, Sec. 30; P. O. Mt. Carroll.Thomas M. farmer; Sec. 12; P. O. Lanark.Truckamiller E. farmer; Sec. 29; P. O. Mt. Carroll.

WARFIELD CHARLES; Farmer; Sec. 30; P. O. Mt. Carroll.

Welder Jonathan, farm; S. 2; P. O. Lanark. Weldon S. S. farmer; Sec. 5; P.O. Lanark.

WITMORE JOSEPH, Farmer and Stock Raiser; Sec. 29; P.O. Mt. Carroll; born in Washington Co., Md., Dec. 4, 1851; came to Ogle Co., Ill., in 1873; to this Co. in 1874; owns 140 acres land, valued at \$5,600; is a republican; married Elizabeth Her, who was born in Carroll Co., in 1854; have one child, Vernie B.

WISE ANDREW J. Farmer; Sec. 28; P.O. Mt. Carroll; born in Cumberland Co., Pa., April 7, 1841; came to this Co. Feb. 25, 1875; is a democrat; is a German Baptist; married Susan Shank, April 20, 1864; they have six children: Calvin, John S., Anna E., Jacob A., Daniel W. and George Z.

Wise Samuel.

WOLF DAVID, Farmer; Sec. 34; P.

O. Lanark; born in Freedom Tp., in 1847; owns 270 acres land; married Miss Mary E. Sword, Jan. 11, 1870.

Wolf John R. farmer; Sec. 26; P.O. Lanark. Wolrod Wm. farm; Sec. 2; P.O. Shannon.

ILLHART JOHN, farmer; Sec. 21; P.O. Mt. Carroll.

Zuck Jacob, farmer; Sec. 23; P.O. Lanark.

#### ELKHORN TOWNSHIP.

A BEL SOLOMON, blacksmith; Sec. 7; P. O. Elkhorn Grove.

Adams, William T.

Allison Chas. W. farm; Sec. 31; P. O. Milledgeville.

ALLISON FISHER, Farmer; Sec. 30; P. O. Milledgeville; born Cumberland Co., England, Aug. 13, 1815; came to Canada, 1834; came to Ills. to Carroll Co. May, 1840; one of the earliest settlers; entered land from government; engaged in farming, and has lived in this town 37 years; has carted grain to Chicago; has sold wheat at 37½c. a bush; has held offices Supervisor and Collector of this town and also school offices; Mr. A. and son own 220 acres land and Elkhorn Grove Mills; married Jane G. Van Buskirk, from Ohio, Oct. 26, 1837; they have eight children, five sons and three daughters, lost five children; had four sons in the army during the war.

Allison I. farm; Sec. 30; P.O. Milledgeville. Allison J. farm; Sec. 30; P.O. Milledgeville. Allison Chas. Wesley, farmer; Sec. 30; P.O. Milledgeville.

Andrews R. farm; Sec. 28; P. O. Milledgeville.

ARBER H. farmer; Sec. 31; P. O. Mil-B ledgeville.

Baumgart H. farm; Sec. 33; P. O. Milledgeville.

Beaty S. farm; Sec. 17; P. O. Eagle Point.

BEEKMANGERARDUS, Farmer, Sec. 28; P. O. Milledgeville; born Somerset Co., N. J., March 9, 1801; lived there 19 years; went to New York City; was clerk in store, and also in Tobacco Business; came to Chicago and came to this Co. in Fall 1842—over 35 years ago; an early settler; only very few here now that were here when he came; bought claim where he now lives of Esq. Knox; owns farm 84 acres; married Miss Sophia Gillett, from Conn., in 1828; she died in 1844.

BOETTCHER, BEGEMAN & Dry Goods, Groceries, Clothing, Boots and Shoes, Fremont; P. O. Elkhorn Grove. Fred Begeman was born in Germany, and came to this country at an early age; clerked in store in Wis.; also clerked here nine years; then engaged in business here. Herman Boettcher was born in Germany, and came to America, 1871; engaged clerk in store, and associated himself with Fred Begeman in Nov., 1877, and are doing large business.

Benedict Abraham, farmer; Sec. 17; P. O. Elkhorn Grove.

Berkee Henry.

Bohner David T. farmer; Sec. 5; P. O. Elkhorn Grove.

BOHNER DAVID, Farmer; Sec. 8; P. O. Elkhorn Grove; born Northumberland Co., Pa., Sept. 22, 1823; lived there and in Dalton Co.; learned cabinet making trade; worked at it 8 years; then went to farming; lived in Pa. 46 years, and came to Carroll Co. in 1869, and engaged in farming; has held office of School Director; owns 409 acres land; married Catherine Yeager, from Dalton Co., Pa., March 6, 1845; they have eleven children; Ann E., Adaline, David T., Leah Jane, John H., Daniel L., Frank, Sallie, Lilly, Kate, George; lost two, Mary, Catherine.

Bolimer John, farmer; Elkhorn Grove.

Bohmer T. farm; S. 5; P.O. Elkhorn Grove. Boyer A. farmer; S. 7; P. O. Elkhorn Grove.

BRACKEN MRS. MELINDA, Sec. 33; P.O. Polo; born Germany, 1833, and came to this country in infancy; lived in Pa., ten years, then moved to Ind.; she has been married three times; her first husband was Charles Maccan, from Eng-land; he died, 1857; had three children: Anna M., Sarah E., and Francis M.; her second husband was James Murray, of Ireland; they had two children, William L., Samuel J.; her third husband was John Bracken, from Ireland; he died 1870; had five children: Henrictta E., John, Melinda, Nora Jane and Thomas.

Brandt John, Sr., farmer; Sec. 4; P. O.

Eagle Point.

Brandt J. farm; Sec. 4; P. O. Eagle Point. Brewbaker Isaac.

Brown James, farmer; Sec. 18; P. O. Elkhorn Grove.

Buffington Luther, laborer; Sec. 7; P.O. Elkhorn Grove.

Buffington Missus.

BUSWELL J. B. Farmer; Sec. 9; P.O. Eagle Point, Ogle Co.; born Vermont Feb. 4, 1834; lived there 20 years; then moved to Iowa; came to Carroll Co., 1858; has lived here 20 years; engaged in farming and stock raising; owns 215 acres, and has held office of Town Clerk, and also holds office School Treasurer; married Miss Laura Shoemaker, daughter of Pearson Shoemaker, Polo, one of the earliest settlers, in Feb., 1865; they have four children: Emily F., Clark A., Elizabeth P., James Cromwell.

Chafer William W. justice peace; Sec. 7; P. O. Elkhorn Grove.

Clark J. hunter; Sec.17; P.O.Elkhorn Grove. Coball P. farmer; Sec. 6; P.O.Elkhorn Grove.

CURTICE GEORGE, Farmer; Sec. 4; P. O. Eagle Point; born in Devonshire, England, April 3, 1814; learned shoemaker's trade; lived there 22 years, and came to this country Nov. 17, 1836; came to Carroll Co. by wagon, being about two months on the way; arrived here June 11, 1837; one of the earliest settlers; only very few now living that were here when he came; bought claim and entered land from government; gave yoke of eattle for claim; owns 125 acres of land; married Hannah Pierce, from England, in 1835; she died Jan. 29, 1872; they had ten children, four sons and six daughters: married Mrs. Mary Besore, from Franklin Co., Pa., Dec. 5, 1876; she was born near Harrisburg, Pa.

DARROW ALBERT, farmer; Sec. 5; P. O. Elkhorn Grove.

Delp S. M. lab; Sec. 32; P. O. Milled geville.

DERR CYRUS E. Elkhorn Grove Mills; Sec. 31; P. O. Milledgeville; born in Frederick Co., Md., in 1854; lived there 20 years; learned the milling business; came to Ill., to Ogle Co., in 1874; was in flour and feed store; rented the Elkhorn Grove Mills in 1876, and is doing good business, principally custom trade.

DEYO BENJAMIN A. Plasterer; Sec. 4; P. O. Eagle Point; born in Delaware Co., N. Y., June 9, 1833; came to Peoria, Ill., when only one year old; lived in Lee Co. some years; also lived in Whiteside Co.; enlisted in army, 92d Regt. I. V. I., Co. E; married Alice R. Davidson, from Morrison, daughter of one of the oldest settlers, Jan. 9, 1877; she owns 160 acres land.

EICK GEORGE, lives with father; Sec. 29; P. O. Milledgeville.

Eick J. farmer; Sec. 29; P.O. Milledgeville.

FARHNEY ANDREW, farmer; Sec. 32; P. O. Milledgeville.

Farhney C. farm; Sec. 28; P.O.Milledgeville. Farhney E. farm; Sec. 28; P.O.Milledgeville. Fender J. laborer; Sec. 9; P. O. Eagle Point.

FENDER HIRAM, Farmer; Sec 9; P. O. Eagle Point, Ogle Co.; born in Lawrence Co., Ind . Sept. 9, 1825; came to Sugar Grove, Lee Co., with his parents, when nine years of age; they came with an ox team, his father being one of the first settlers in that Co., and when he came, drove the first wagon through that grove with twelve yoke of oxen; they brought a large amount of stock: 100 cattle, 30 horses, 100 hogs, and 100 sheep-a large amount for that early day; they located on the north side of Sugar Grove; the first Summer there were 17 of them lived in a log cabin, 14 by 16, without floor or door; they kept tavern for all who came along; when he has been out on horseback, he has caught many a wolf, tied their mouth, and earried them home; his father entered 1,600 acres of land; he used to sharpen plows for settlers for 25 miles distant; made first mills (Iron's) in this Co.; he died in the year Hiram came to Carroll Co. in 1854, located here, and owns 400 acres land; has held office of Road Commissioner and school offices; married Miss Mary Mc-Connell, from Ind., April 3, 1851: they have two children: Adella and Alice Maud. Flowers Josiah, farm; S.16; P.O. Eagle Point. Flowers Wm. farm; S.16; P.O. Eagle Point. Flowers W. Jr. farm; S.16; P.O. Eagle Point. Fosdick L.B. farm; S.5; P.O. Elkhorn Grove.

HAWES JOHN H., Jr., farmer; Sec. 20; P. O. Milledgeville.

P.O. Milledgeville; born in Bedford Co., Va., Dec. 16, 1808; his father went to Tenn, and enlisted in the British war of 1812; went down the river with Gen. Jackson, and died just before the battle of New Orleans; John H. went to Ohio for eight years; lived in Ind.; came to this Co. Sept. 22, 1840; settled on the claim made by Levi Warner, the first claim made on the south side of the grove; there are only a few here now that were here then; has carted wheat to Chicago and sold it for 49 cents a bushel; carted lumber from Chicago to put in the house where he now lives; has held the office of Justice of the Peace for eight years, was Highway Commissioner many years, and has held various school offices; has been married twice; first wife was Mary Hunter, from Miss, she died Dec. 25, 1840; married Catherine J. Sisney, from Ohio, in 1841; has three sons and six daughters.

Hawes T.H.B. farm; S.20; P.O.Milledgeville.

O. Elkhorn Grove; born in Genesee Co., N.Y., Dec. 26, 1818; lived there 23 years; started for this state, and arrived here Oct. 12, 1841, with only fifty cents in his pocket, over 36 years ago; was one of the early settlers; in 1844 and 1845 was breaking prairie; he and M. Z. Landon raised 40 acres wheat in 1845; had 47 bushels per acre; has hauled wheat to Chicago, and sold it for 51 cents a bushel, taking nine days to make the trip; owns 235 acres land; has held the offices of Supervisor, Road Commissioner, Assessor, and school offices; holds office of Postmaster here; married Naomi Tucker, from N. Y., in 1847; she died in 1853; had one son, Fred F., now in Kas.; he was in the army, 55th I. V. I.; married Martha Fields, from N.Y., in Jan., 1854; they have five children: Laura, Clara, Mattie, Ola and Lottie.

HEALEY HORACE T. Farmer; See. 32; P. O. Milledgeville; born in Erie Co., N.Y., April 22, 1843; came to Ogle Co., Ill., at an early age, with his parents; they came by wagon, and were six weeks on the way; has also lived in Whiteside Co.; owns farm of 200 acres; was in the army, in Co. H, 55th I. V. I.; was wounded at Vicksburg; was in the battles of Shiloh, Arkansas Post, and others; married Miss Sarah Jane Scoville, daughter of James Scoville, one of the earliest settlers of this Co., June 19, 1866; have seven children: Horace G., Frank, Bennie, Virgil, Albert, James and Nettie Maud.

Holly Henry, farm; S 29; P.O. Milledgeville.

HOLLY LEONARD, Farmer; Sec. 29; P.O. Milledgeville; born in Bradford Co., Pa., Oct. 25, 1827; lived there 23 years; came to Carroll Co. May 27, 1850; bought land of Isaac West; has lived here over 27 years; has carted grain to Rockford; has sold wheat at 27 cents a bushel, and corn at 12½ cents; owns farm of 80 acres; was in the army, Co. I, 75th I.V. I.; had held offices of Town Collector and Road Commissioner; married Catherine Johnston, from Canada, July 7, 1853; they have four children: Francis A., Henry J., Hannah L. and William B.; lost one child in infancy.

Hodge G. farm; Sec. 20; P.O. Milledgeville.Host Jacob, shoemaker; Sec. 17; P. O. Elkhorn Grove.

Huff Aaron, blacksmith; Sec. 32; P. O. Milledgeville.

Hull Joseph.

HUNTER HENRY C. Mason; Sec. 7; P. O. Elkhorn Grove; born March 23, 1834; came to this Co. in 1839; owns one half of a stone quarry, lime kiln, brick-yard and grist mill; valuation of his share is \$5,000; married Miss A. Dyer, in July, 1857; she was born in Pa.; they have three children living, one son and two daugh-

ters; Mr. H. enlisted in Co. F, 1st Art., in 1863; was in all engagements from Mission Ridge to Nashville; was connected with what was called the Salt Water Battery; served to the close of the war, and was honorably discharged.

Hutchison Albert, cooper; Sec. 7; P. O. Elkhorn Grove.

Hutchison Chas. farmer; Sec. 7; P. O. Elkhorn Grove.

Hutchison Eugene, farmer; Sec. 7; P. O. Elkhorn Grove.

Hutchison Robt. broom-maker; Sec. 7; P. O. Elkhorn Grove.

Hutchison Wm. farmer; Sec. 7; P. O. Elkhorn Grove.

Hutchison Willis, farmer; Sec. 7; P. O. Elkhorn Grove.

JACKSON JAS. farmer; Sec. 30; P. O. Milledgeville.

Jenkins B. F. Elkhorn Grove.

Jenkins Jas. H. farmer; Sec. 6; P. O. Elkhorn Grove.

Jenkins L. B. farmer; Sec. 1; P. O. Elkhorn Grove.

Johnston B. farm; S. 29; P.O. Milledgeville.

graph of the state of Patrick and the state of Patrick and the state of N. Y.; lived there five years; came by wagon, with his own family and two nephews, and they were just four weeks coming from their old home in Canada to this Co.; one of the early settlers; entered land from government; owns 327 acres land; has carted grain to Chicago; married Hannah Johnston, from Canada, in July, 1831; they have seven children: Catharine, Lois, Susan, Mary, Samuel, Benjamin and William; lost three children: James, John and Abagail; James enlisted in Co. B, 7th I. V. C.; was shot while on scout, in Alabama; John enlisted in Co. H, 55th I. V. I.; was in battle of Pittsburg Landing, and died in hospital.

Johnston Samuel, farmer; Sec. 31; P. O. Milledgeville.

Johnston Samuel P. farmer; Sec. 31; P. O. Milledgeville.

Johnson Wm. B. farmer; Sec. 29; P. O. Milledgeville.

JOHNSTON WM. L. Farmer; Sec. 31; P. O. Milledgeville; born in Canada, March 28, 1848; lived there eight years, and came to Carroll Co., with his parents, at the age of 17; went to California, overland route; was engaged in teaming five years; went to Mexico, on his way home; returned home, and bought the home farm; owns 190 acres; married Miss Mary J. Thomas, from Canada, March 7, 1870;

they have four children: Nellie, Minnie, Olla, Hattie.

Jones Samuel, farmer; Sec. 5; P. O. Lanark. Judson L. farmer; Sec. 4; P. O. Eagle Point.

## KECKLER PETER, Elkhorn.

Kimball Isaac, farmer; Sec. 5; P. O. Elkhorn Grove.

· Knox Walter R. farmer; Sec. 21; P. O. Milledgeville.

KNOX G. W. Farmer; Sec. 21; P. O. Milledgeville; born Grayson Co., Ky., Feb. 6, 1818; he came to Sangamon Co., Ills., near Springfield, when nine years of age, with his father's family, in 1827; in 1829, they moved to Putnam Co., his father having located a claim there the previous year; was the first settler in Putnam Co., and was there during the Black Hawk War; he started to mill from there, in Dec., 1829, and was gone three months before he returned, on account of swollen streams; he came to this Co. in 1834, and located claim upon which they now live, and Washington came with the family in Nov., 1835, over 42 years ago; there are only two families, Levi Warner and Hiram McNamer, living here now that were here when he came; he has carted wheat to Chicago and sold it for 42 cts. per bush., and has also carted flour to Chicago; sold the first pork here for \$12 per ewt., and has seen it sold at Galena for 80 cts. per ewt; owns 161 acres land; has held office of Constable; was elected Associate County Justice, 1849; has held office Justice Peace about 25 years; also office of Collector and Assessor, and various school offices; married Miss Mary Jane Palmer, from Ashtabula Co., Ohio, December 23, 1851; they have three sons: Walter R., born May 27, 1855; Harry, Jan. 8, 1863; George W., June 21, 1865.

LANDON ALEXANDER M. farmer; Sec. 6; P. O. Elkhorn Grove.

Landon Asa, blacksmith; Sec. 6; P. O. Elkhorn Grove.

Landon George W. miller; Sec. 6; P. O. Elkhorn Grove.

Landon M. E. farm; Sec. 5; P. O. Elkhorn Grove.

LANDON M. Z. Farmer; Sec. 6; P. O. Elkhorn Grove; born in Delhi, Delaware Co, N. Y., March 13, 1819; lived there 19 years; worked at carpenter's trade; came by lake and wagon; came from Mich. across the lake, and arrived in Chicago Nov. 1, 1838; came to Carroll Co. in Nov., 1838, over 39 years ago; one of the earliest settlers; only few living here now that were here when he came; worked at carpenter's trade about 15 years; was also engaged in farming; has carted wheat to Chicago, and sold it for 60 cents a bushel;

has held office of Magistrate 15 years; was elected Sheriff of Carroll Co. in 1860; has held offices of Assessor, Road Commissioner and School Trustee; is now Supervisor of this Town; owns 344 acres land; married Mary Sanborn, from Canada, Dec. 11, 1845; they have four children: Alexander M., Gertrude, John P., Jessie S.; lost two daughters.

Lardis John R.

LEIGH MRS. ELIZA JANE, Sec. 18; P. O. Milledgeville; born in Dutchess Co., N. Y., Dec. 10, 1834; lived there 20 years; she married B. Prindle, from same place, in 1854; they had one son, Theron; she married James Leigh, in 1860; he was born in England, and came to this country in 1844; engaged in farming; he died Oct. 22, 1876; she has four children: Amanda, Henry J., Joseph A. and Arthur C.; owns 369 acres land.

Lester J. M. farm; S. 20; P.O. Milledgeville. Lester S. farm; Sec. 20; P. O. Milledgeville. Lester Samuel, farmer; Sec. 20; P. O. Milledgeville.

Lester W. farm; Sec. 20; P.O. Milledgeville.

A. Sec. 30; P. O. Milledgeville; born in Davis Co., Ky., March 16, 1821; she came to this Town and Co. at the age of 18, in 1839; one of the early settlers; married John Lowry, from Pa., July 7, 1844; he was born in 1805; followed school teaching many years; he held office of Justice of the Peace; died Aug. 14, 1875; left an estate of 165 acres land; has five children: Wesley, Hiram, John, Clarinda and Annis; lost two children: Augustus and Martha; Wesley enlisted in 147th I. V. I.; Augustus enlisted in 92d I. V. I., and died in hospital, at Mound City.

Lowry E. farm; Sec. 30; P.O. Milledgeville. Lowry J. farm; Sec. 30; P.O. Milledgeville. Lowry W. farm; Sec. 30; P.O. Milledgeville. Lowry Wm. farmer; Sec. 30; P.O. Milledgeville.

 $\mathbf{M}^{ ext{cARTHUR D.}}$ 

McELHANEY ANDREW J. Farmer; Sec. 17; P. O. Eagle Point, Ogle Co.; born in Chester Co., Pa., July 7, 1829; came to this Co. in 1855, and engaged in farming; owns farm of 20 acres; married Miss Anna Boyer, from Lancaster Co., Pa., July 17, 1859; they have two children: Clinton, born April 21, 1860; Ennma, April 20, 1864; lost one son, Frances Marion, born March 28, 1862; died April 22, 1876.

McElhaney G. farm; S.28; P.O.Milledgeville. McElhaney J. farm; S.21; P.O.Milledgeville.

MCELHANEY SAMUEL, Farmer; Sec. 21; P.O. Milledgeville; born in Chester Co., Pa., Oct. 3, 1811; lived there 21 years; learned the blacksmith trade; lived in Lancaster Co., Pa., 22 years; came to this Co. in April 1854, and lives on the old Father McKean place; he entered it from the government; owns farm of 135 acres; has held the office of Overseer of Highways; married Hannah McCue, from Lebanon Co., Pa., Feb. 28, 1839; they have three children: George W., Joseph and Lizzie; have lost five children; Joseph and William McElhaney were in the army; Joseph was slightly wounded at Atlanta: was with the regiment during its campaigns.

McNamer E. farm; S.20; P.O. Milledgeville.

Menamer Hiram, Farmer; Sec. 20; P.O. Milledgeville; born in Davis Co., Ky., June 2, 1812; came to Carroll Co. when 23 years of age; arrived here April 27, 1835; one of the very earliest settlers here; Levi Warner is the only settler here now that was here when he came; camped here on this place three weeks in his wagon; built a cabin; paid Mr. Shoemaker nine dollars in silver, the only money he had, to break three acres of prairie; they had so little money, it made him glad to get letters, and sorry he did not have money to take them from the post-office; entered land from the government: has carted grain to Chicago; has hauled lumber from Chicago to put in this house; owns 200 acres land; has held the office of Commissioner of Highways, and school offices; was Trustee of School Fund 17 years; married Emeline Locket, from Ky., March 28, 1833; she died Feb. 29, 1843; had one child, Martha, now in Iowa; married Maria Stewart, from N. Y., April 20,1848; they have seven children: Eugene, John, Willie, Nellie, Frank, Harry and Jessie.

McNamer Wm.farm; S.20; P.O. Milledgeville. McWhinney T. farm; S.18; P.O. Milledgeville. Mathews W. farm; S. 19; P.O. Milledgeville. Messner E. farm; Sec. 5; P.O. Eagle Point. Miller P. farm; Sec. 6; P.O. Elkhorn Grove. Misner E. farm; Sec. 5; P.O. Elkhorn Grove. Myres Harry.

P. O. Elkhorn Grove: born in this town and Co. May 14, 1844, on the farm where his mother now lives; has lived in this Co. 33 years; engaged in farming and stock raising; owns 142 acres land; has held the offices of School Director and Overseer of Highways; married Miss Eliza S. Patton, from this Co., March 23, 1863; they have three children: Willie U., born June 16, 1865; Harry M., Sept. 7, 1867, and Jessie M., Sept. 3, 1874.

ORMSBEE CHARLES N. farmer; Sec. 4; P. O. Eagle Point.

PAGE HERBERT, farmer; Sec. 6; P. O. Elkhorn Grove.

Paget Wm. farmer; Sec. 10; P.O. Eagle Point.

PAYNTER HIRAM A. Farmer; Sec. 33; P. O. Milledgeville; born in Litchfield Co., Conn., Feb. 6, 1820; moved to Mass. when 10 years of age; came to this state with his father's family; came by wagon to Albany, thence by lake to Detroit; they were 16 days on Lake Erie; came from Detroit by wagon; got to Ogle Co. in 1836, and came to Carroll Co. in 1837; bought claim and entered land from government; has carted wheat to Chicago and sold it for 50 cts. per bushel; owns farm of 85 acres; has held office of Constable; married Elizabeth Miller, from Canada, Nov. 3, 1842; his father has carted pork to Albany, 40 miles, and sold it for 75 cts. per cwt.

Ports D. farmer; Sec. 20; P.O.Milledgeville. Ports J.H. farmer; Sec. 20; P.O.Milledgeville. Ports O. farmer; Sec. 33; P.O. Milledgeville. Ports S. farmer; Sec. 28; P.O. Milledgeville. Prindle T. farmer; Sec. 18; P.O.Milledgeville.

RANSOM FIRMAN, farmer; Sec. 7; P. O. Elkhorn Grove.

Ransom T. farm; S. 7; P. O. Elkhorn Grove. Reynolds B. lab; S. 6; P. O. Elkhorn Grove.

REYNOLDS LEWIS, Farmer; Sec. 4; P.O.Brookville; was born in Cayuga Co., N. Y., Aug. 8, 1832; came to this Co. with parents by wagon, 1842; owns a farm 168 acres; held office Road Commissioner and School offices; married Miss Martha Maria Warner, daughter Levi Warner, Esq., oldest settler here, Sept. 7, 1854; she was born here at the Grove, Feb. 15, 1837, the oldest child now living here that was born here; they have one son, Harry, born May 9, 1859; lost one son, Leonard.

Reynolds L. farm; Sec. 4; P. O. Eagle Point. Rogers D.

ROGERS G. P. Farmer; Sec. 4; P. O. Elkhorn Grove; born in Elk Co., Pa., Dec. 15, 1846; lived there 20 years; came to Carroll Co. in 1865; is engaged in farming; owns 160 acres land; has held office of Overseer of Highways; married Abbie Ripley, from Polo, Feb. 24, 1873; they have one child, Ada Anna, born Aug. 26, 1876.

Rogers Jos. farmer; Sec. 4; P. O. Eagle Point. Rogers Plummer.

SARGENT ENOCH, Stumptown, Sec. 7; P. O. Elkhorn Grove.

Schryver E. W. farmer; Sec. 33; P. O. Milledgeville.

Schultz J. farm; Sec. 20; P. O. Milledgeville. Selover Andrew, house mover; Sec. 7; P. O. Elkhorn Grove. Sheetz Luther, well driller; Sec. 6; Fremont; P. O. Elkhorn Grove.

Shooly Peter, Sec. 6; Fremont; P. O. Elkhorn Grove.

Shryon Amos.

Shryon Erastus.

Shryon John H.

Shultz J. farm; Sec. 20; P. O. Milledgeville. Smith A.H. farm; Sec. 8; P.O. Elkhorn Grove. Smith F.G. farm; Sec. 8; P.O. Elkhorn Grove. Smith F. farmer; Sec. 8; P.O. Elkhorn Grove.

SMITH HARRY, Sec. 8; P. O. Elk-horn Grove. Harry Smith, familiarly known all over the Co. as "Uncle Har ry," was born in Nottingham, Stratford Co., New Hampshire, Dec. 21, 1803; moved to Virginia when eight years of age; lived in N. Y. State five years, and then moved to Ind.; came to Ill., to Rock Island, in 1827; went to the lead mines in Wis. in 1832; was there at the breaking out of the Black Hawk War; was enrolled and was elected Captain of the company called the White Oak Springs Volunteers; he and S. M. Jarney were in partnership, the latter attending to their interests here, where they started the first store in this Grove; "Unele Harry" came to this Co. in Feb., 1840, and bought claim where he now lives from John C. Ankeny, and afterwards entered it from government, the first claim entered in this town; he has lived on this farm thirty-seven years; he has carted grain to Chicago, and sold wheat for 40 per bushel, and he has also sold it for \$2.50 per bushel; has driven hogs to Galena, killed them and sold the pork for \$1.50 per ewt.; owns 400 acres of land; he has held offices of Supervisor and Road Commissioner; was member of Constitutional Convention in 1860-1, and represented this Co. in the State Legislature in 1843 and 1844; married Mrs. Lucinda Dalton, from N. C., Oct. 2, 1837; they have five children: Samuel S., born July 14, 1838, in Kansas; Tip Garland, Jan. 3, 1841; Frank, June 29, 1843, in Kansas; Albert H., Feb. 9, 1846; John Quincy, Jan. 6, 1848; Samuel was in 1st Ills. Artillery, Battery F; was transferred and promoted Captain, Battery A; was taken prisoner before Atlanta and confined for eight months, at Macon, Columbia, and Charleston; Tip was in Co. H, 7th I. V. C.; Frank was in the 140th Regt. I. V. I., Cap. Co. D.

Smith Henry, Jr.

Smith John Q. Sec. 8.

Smith W. R. farmer; Sec. 21; P.O. Milledgeville.

Snook Adam.

Snook H. farm; Sec. 29; P. O. Milledgeville.

SNOOK JOSEPH, Farmer; Sec. 29; P. O. Milledgeville; born Canada West, Nov. 28, 1837; came to America when two years of age; came to Ogle Co. in 1839, and came to Carroll Co. in 1863; engaged in farming; owns 160 acres land; was in the army, Co. G, 15th Regt. I. V. I; holds offices Road Commissioner and School Director; married Miss Mary J. Berry, from this Co., March 3, 1864; they have four children: William II., born June 5, 1865; Vesta A., Nov. 16, 1868; Hetty A., May 7, 1872; Mary M., Oct. 9, 1875; lost one, Effic May, born Dec. 24, 1866, and died Jan. 25, 1872.

Spencer Elmer, driller; Fremont; Sec. 6; P. O. Elkhorn Grove.

Stapley Henry, farmer; Sec. 6: P. O. Elkhorn Grove.

STARMER DANIEL, Farmer; Sec. 19; P. O. Milledgevilie; born Washington Co., East Tenn., Sept. 12, 1799; lived there about 20 years; then came to Morgan Co., Ills.; lived there ten years; was there during the Black Hawk War; was in Black Hawk War, under Capt. Massus, in Gen. Hardy's command; came to Carroll Co. in 1836, over 41 years ago; one earliest settlers; only three families here at the Grove that were here when he came; bought claim and entered land from government; he has earted grain and pork to Ghicago; his house is one of the oldest, if not the oldest, house here at the Grove; owns 127 acres land; married Sarah E. Hart, in Jacksonville, Ills., April 3, 1836; she was born in Tenn., March 17, 1820, and died April, 1871; they have four children: Harriet, Mary, Samuel, Carrie; lost two children: Catherine and Ella; Samuel was in the army, Co. I, 34th Regt. I. V. I., and was wounded at Battle of Shiloh.

STEFFENS ALFRED, Farmer; Sec. 32; P. O. Milledgeville; born Niagara District, Canada, Jan. 18, 1822; lived there about 18 years; came here with parents to Carroll Co., Spring 1840, and has lived here over 37 years; one of the early settlers; only a few here when he came; owns 260 acres land; has carted wheat to Chicago and sold it for 40 cts. a bush.; has held office of Road Commissioner; married Miss Ellen H. Hawes, daughter of John H. Hawes, Esq., one of the early settlers, Oct. 24, 1855; she died Aug. 26, 1875; they have three children: Mary Ellen, Sarah Gertrude, Fred A.

Steffens J. farm; Sec. 20; P. O. Milledgeville.

THORP GEORGE, Sec. 7; Stumptown; P.O. Elkhorn Grove.

Thorp Horace L. farmer and pedler; Sec. 7; P. O. Elkhorn Grove.

Thorp John, Sec. 7; Stumptown; P. O. Elkhorn Grove.

**THORP LUCIUS S.** Co. Surveyor and Drainage Commissioner; P. O. Elkhorn Grove; born in Genesee Co., N. Y., Nov. 15; 1825; came to this state and Co. Oct. 26, 1846; Mr. T. is proprietor of Flouring Mill at Elkhorn Grove; owns

47 acres, with improvements, all of which is valued at \$12,000; he married Miss Phœbe A. Biles, who was born in Bradford Co., Pa., Oct. 26, 1832; they were married June 18, 1854; have three children: Eva A., Charles S., and Carrie E.; he was Justice of the Peace from 1862 until 1877; was Supervisor one term, and Assessor a number of years.

Todd E. W. farmer; Sec. 30; P. O. Milledgeville.

Todd Samuel, farmer; Sec. 31; P. O. Milledgeville.

Turpin John, farmer; Sec. 7; P O. Elkhorn Grove.

## TAUGHT HENRY.

WAKEFIELD EDWARD, farmer; Sec. 9; P. O. Eagle Point.

Wakefield Thomas, farmer; Sec. 9; P. O. Eagle Point.

WARNER LEVI, Retired; Sec. 4; P. O. Brookville, Ogle Co.; born in Pitts-ford, Rutland Co., Vermont, Sept. 11, 1795; at the age of 21, he started on a tour of observation, on foot, for the purpose of seeing the country; came as far West as Missouri, then through the Southern States, on foot and alone, keeping a daily journal of where he went and what he had seen; returned in the Fall, having walked 4,000 miles; the following year he came to Bond Co., Ill., went South to New Orleans; came to Galena, and was there during the Black Hawk War; came to Elkhorn Grove in 1832, and made the first claim on the south side of the Grove, where 'Squire Hawes now lives; he surveyed the State Road from Peoria to Galena; also Co. road from here to Mt. Carroll; he is the oldest settler here at the Grove, if not the oldest in the Co.; he was the first Co. Surveyor of this Co.; was the first Town Clerk of this Town and served until 1866; held office Justice of Peace; examined teachers; first settlement; married Mrs. Martha Winters, formerly Martha Bailey, from Greenbriar Co., Va., April 12, 1835; she kept Stage House for John D. Winters, at Cherry Grove, at an early day; they have only one child, Mrs.L. Reynolds;

Mrs. Winters had seven children: Catherine J., John C., Robert, James, William K., Joshua J., William H. C.

Warner Norman.

WEBSTER NOVATUS B. Farmer; Sec. 33; P. O. Milledgeville; born Delaware Co., N. Y., Dec. 29, 1821; came to Ogle Co., Ill., Nov. 25, 1836; came to Carroll Co. in 1845, and has lived here 32 years; one of the early settlers; engaged in farming and stock raising; owns 135 acres of land; has held office of School Director; married Martha Beardsley, of Delaware Co., N. Y., in 1845; she died in 1861; married Mrs. Sallie A. Ruggles, from Delaware Co., N. Y., in 1863; they have five children by first wife: Urbane, Hester A., Eliza M., Aaron, Franklin; one son, George, by present wife.

WELSTEAD MRS. HARRIET M. Sec. 19; P.O. Milledgeville; born in this town and Co. Oct. 29, 1838; she married Fletcher Hutton, from Pa., Sept. 7, 1853; married John H. Welstead, from N. Y., Oct. 10, 1866; owns farm of 40 acres; she has had seven children: Jennie, Bennie, Emma, Jessie, Maggie, Mary, Della.

Wilson C. farm; Sec. 8; P.O. Eagle Point. Wilson H. farm; Sec. 8; P.O. Eagle Point.

WILSON MRS. ISABELLA, Sec. 8; P.O. Eagle Point; born in England; came to America in infancy; was raised in Wis.; married Ransom Wilson, from Richland Co., O., July 29, 1849; they came to this Co. in 1849, and bought the Journey farm, one of the earliest located claims here; he drove cattle across the plains to Cal.; drove the first drove of cattle from here to Chicago; he died Sept. 5, 1873, leaving an estate of 240 acres; she lives in the old stage house, where the first store was kept in this town; has ten children, seven sons and three daughters.

Wilson S. farm; Sec.5; P.O. Elkhorn Grove. Woodin Dennis, blacksmith; Sec. 6; P. O. Elkhorn Grove.

Woodin N. farm; S. 6; P.O. Elkhorn Grove. Worlferl F. farm; S. 19; P.O. Milledgeville.

70H CHORAS.

### SALEM TOWNSHIP.

A DAMS ARTHUR, farmer; Sec.21; P.O. Mt. Carroll.

Apple Baltze, farm; Sec. 19; P.O. Mt. Carroll. Apple John, farm; Sec. 19; P.O. Mt. Carroll. Avery Alex.

Arnold Joseph, farm; Sec. 12; P.O. Lanark. Asay Edwin, Sec. 34; P.O. Mt. Carroll.

Asay J. H. renter; Sec. 16; P.O. Mt. Carroll. Asay Jno.W. renter; S. 34; P.O. Mt. Carroll.

PAST HENRY, farmer; Sec. 33; P.O. Mt. Carroll.

Beattie Jas. farm; Sec. 21; P.O. Mt. Carroll. Beargenstock John, farmer; Sec. 31; P.O. Mt. Carroll.

Beardenstock Philip, farmer; Sec. 31; P. O. Mt. Carroll.

Beede C. H. farm; Sec. 36; P.O. Mt. Carroll. Beede T. H. farm; Sec. 36; P.O. Mt. Carroll. Bermond Daniel, renter; P. O. Mt. Carroll. Betner Geo. farm; Sec. 32; P.O. Mt. Carroll. Bowman Abram, farm; S. 4; P.O. Mt. Carroll.

BOWNAN GEORGE, Farmer; Sec. 5; P.O. Mt. Carroll; born in Cumberland Co., Pa., Aug. 21, 1813; bought land on this section 24 years ago, and settled here permanently 19 years ago; owns 172 acres land, worth \$75 per acre; married, in Aug., 1836; Susan Hostetter, who was born in Lancaster Co., Pa., in 1812; have three children: John, Abraham and Ann Martha. Burwell A. farmer; Sec. 22; P.O.Mt. Carroll.

BURWELL CHAS. Well Drilling; Sec. 22; P. O. Mt. Carroll; born in Pickaway Co., O., Dec. 8, 1852; came to this Co., with his parents, in 1855; not married. Burwell M. S. renter; Sec. 36; P.O.Mt.Carroll.

CHAPMAN THOMAS H. farmer; Sec. 23; P. O. Mt. Carroll.

CHAPMAN CHAS, G. Farmer; Sec. 23; P. O. Mt. Carroll; born in Monmouth Co., N. J., June 9, 1830; came to this Co. in April, 1873; married Miss Mary Hancock, May 23, 1850; she was born in Clinton, May 6, 1833; they have nine children living: Mahlon, Thomas H., John J., U. S. Grant, Harry, Peerless S., Sadie, Mary, Fanny; lost five: Charles G., Jr., William H., Edward, Eliza, Daniel.

Clina Jacob, renter; Sec. 35; P.O.Mt. Carroll. Corning R. R. farmer; Sec. 24; P. O. Lanark. Cummings D. lab; Sec. 14; P. O. Mt. Carroll.

DAGGART HENRY, farmer; Sec. 31; P. O. Mt. Carroll.

**DAGGERT ADAM.** Farmer; Sec. 30; P.O. Mt. Carroll; democrat; Lutheran;

born Aug. 24, 1809, in Germany; came to this Co. in 1836; owns 390 acres land, value \$11,700; married Kath. Weitzel, in 1835; three children living and three deceased; she died July 12, 1849; married second time Miss Elizabeth Schriner; she died Feb. 5, 1865, and April 15, 1870, he married Miss Margaretha Friedrich, his present wife.

Daggart J. farmer; Sec. 30; P.O. Mt. Carroll. Daggart W. farmer; Sec. 29; P.O. Mt. Carroll. Davis P. T. farmer; Sec. 35; P.O. Mt. Carroll.

DITSWORTH JOHN, Farmer; Sec. 12; P. O. Lanark; born in Mifflin Co., Pa., in 1834; lived there 18 years; came to Carroll Co., Ill., in 1852, and has lived here 25 years; but little improvement here when he came; not a house in Lanark; has husked corn where the town now stands; engaged in farming and stock raising; owns 160 acres land; has held school offices; married Catherine Emmert, daughter of Joseph Emmert, Nov. 9, 1865; they have five children: Clayton, Oliver, William, Charles, Frank; lost one son.

Downs C. P. farmer; Sec. 24; P. O. Lanark. Downs J. K. farmer; Sec. —; P. O. Lanark. Downs Seymour, farmer; Secs. 23, 24, 25; P. O. Lanark.

Dresbach H. farmer; Sec. 13; P. O. Lanark. Dresbach J. M. farm; S. 9; P.O. Mt. Carroll.

EISEFELLOW JOHN, farmer; Sec. 33; P. O. Mt. Carroll.

Eisehowen W. renter; Sec. 18; P. O. Mt. Carroll.

Ethridge Jas. farmer; Sec. 11; P. O. Lanark. Evans Andrew, Mt. Carroll.

Evans John, Sr. renter; Sec. 5; P. O. Mt. Carroll.

EVANS JOHN R., JR., Farmer; Sec. 5; P. O. Mt. Carroll; born in Laneaster Co., Pa., May 15, 1851; lived there 16 years, and came to Ill., Carroll Co., in 1869; has lived here 8 years; engaged in farming; rents Geo. Bowman's farm, 200 acres; married Miss Annie Walburg, from Pa., April 18, 1871; they have two children: Ada May and Mable Dora.

FINK EMANUEL, laborer; Sec. 9; P. O. Mt. Carroll.

Finlayson Chas. Sec. 29; P. O. Mt. Carroll. Finlayson W. farm; S. 29; P.O. Mt. Carroll. Fox Chas. II. laborer for A. Willis.

French J. J. farmer; Sec. 1; P. O. Lanark. Frisbec C. A. farm; Sec. 23; P. O. Lanark. Frisbec H. M. farm; Sec. 23; P. O. Lanark. Fritz T. laborer; Sec. 29; P. O. Mt. Carroll. GALEGHER HUGH, stone quarry; Sec. 28; P.O. Mt. Carroll.

Gearhardt John, laborer with A. Adams. Gelwicks G. W. farm; S. 4; P. O. Mt. Carroll.

**GELWICKS JOHN**, Farmer; Sec. 4; P. O. Mt. Carroll; born in Adams Co., Pa., April 12, 1812; married Feb. 8, 1838, Elizabeth Alleman, who was born Oct. 9, 1815; they came to this Co. April 16, 1848; they have ten children, six boys and four girls.

Graham R. farmer; Sec. 29; P.O.Mt. Carroll.

GRAHAM WM. Farmer; Sec. 28; P.O. Mt. Carroll; born in the Parish of Lairg, Sutherlandshire, North of Scotland, in June, 1802; landed in Nova Scotia 14 years after; coming to this state in 1843; married Deorna Mackay in 1828 or 29, who was born at the same place as her husband, in 1804; they have seven children: James, Jennie, William, Ellen, Daniel, Annie and Robert.

Greenan J. farmer; Sec. 28; P.O.Mt. Carroll. Greenan T. renter; Sec. 28; P.O. Mt. Carroll.

HALL SAMUEL, farmer; Sec. 34; P. O. Mt. Carroll.

Hallowell Wm. farmer; Sec. 24; P.O.Lanark. Hamiller F. farmer; Sec. 19; P.O.Mt.Carroll. Hammond F. renter; Sec. 3; P. O. Lanark. Hartimer D. farmer; Sec. 19; P.O.Mt.Carroll. Hawk T. M. farmer; Sec. 2; P. O. Lanark. Heimbaugh Catharine, Sec. 21; P. O. Mt. Carroll.

Holmes D. F. farmer; Sec. 9; P.O.Mt.Carroll.

HOSTETTER ABRAM B. Farmer and Stock Breeder; Sec. 9; P. O. Mt. Carroll; lives on East Wilderberg; born in Mt. Carroll, Ill., June 1, 1847; his father, Dr. Abraham Hostetter, was one of the early settlers; owns 213 acres land, worth \$60 per acre; married, May 19, 1875, Hattie S. Irvine, who was born Sept. 18, 1848, at Mt. Carroll, Ill.; have one daughter, Ada I.; Mr. Hostetter is a breeder of short-horn cattle and Berkshire and Poland China hogs.

8; P. O. Mt. Carroll; owns "Wilderberg Place;" born in Cumberland Co., Pa., near Harrisburg, Nov. 18, 1842, and came to this Co. with his parents in 1845; his father, Dr. Abraham Hostetter, was a practicing physician of Mt. Carroll for ten years, bringing the first complete stock of drugs to that place; he moved on the farm in 1852; in 1865 he brought the first herd of short-horn cattle into the Co.; Mr. C. L. Hostetter is breeding them at the present time quite extensively, having some of the best cattle in the U. S.; has served two terms as Justice of the Peace, and is now serving his fourth term as Su-

pervisor; owns 187 acres land, worth \$75 per acre.

Hostetter W. R. farm; S.18; P.O. Mt. Carroll. Howe A. M. farmer; Sec. 36; P. O. Lanark. Howell H. farm; Sec. 22; P. O. Mt. Carroll. Hurly J. farmer; Sec. —; P. O. Mt. Carroll.

 $J_{\mathrm{Mt.\ Carroll.}}^{\mathrm{ACK\ ROBERT\ L.\ renter}}$ ; Sec. 27; P. O.

Johnson Mason B. lives with father; Sec. 36; P. O. Mt. Carroll.

Johnson W. E. farm; Sec. 30; P. O. Lanark. Jones E. farmer; Sec. 10; P. O. Mt. Carroll. Jones Jos. Sec. 15; P. O. Mt. Carroll.

KEEFER RICHARD, laborer; Sec. 26; P. O. Mt. Carroll.

Keiter Edwin, lives with father; Sec. 10; P. O. Mt. Carroll.

REITER GEO. W. Farmer; Sec. 10; P. O. Mt. Carroll; born in Philadelphia, Pa., Dec. 22, 1817; lived there 27 years; removed to Pittsburg, and lived there 5 years; came to Ill., to Carroll Co., in 1854; has lived here 23 years; engaged in farming and stock raising; owns 87 acres land; has held office of School Director; married Miss Emma M. Miles, from Chester Co., Pa., Feb. 4, 1841; they have five children: Lewis M., John M., Charles I., Sallie M. and Edwin.

**KENNEDY HENRY R.** Rents his mother's farm; Sec. 4; P. O. Mt. Carroll; born in this Co. April 24, 1850; married Mary B. Philips March 3, 1875; she was born in this Co. March 3, 1856; one child only.

Keohleor G. farm; Sec. 19; P.O. Mt. Carroll. Kingery B. renter; S. 17; P. O. Mt. Carroll. Kingery D. farm; Sec. 8; P. O. Mt. Carroll. Kime C. H. farm; Sec. 17; P. O. Mt. Carroll. Kinney Albert, P. O. Mt. Carroll.

Knot Jas. renter; Sec. 9; P. O. Mt. Carroll. Kreps Jos. farmer; Sec. 2; P. O. Lanark.

LAMP CONRAD, farmer; Sec. 12; P. O. Lanark.

Lear George, farmer; P. O. Mt. Carroll. Lego Albert, farm; S. 14; P. O. Mt. Carroll. Lego Henry, farm; S. 14; P. O. Mt. Carroll. Lego John, farm; Sec. 14; P.O. Mt. Carroll. Lego T. Sec. 14; P. O. Mt. Carroll.

Low C. renter; Sec. 25; P. O. Mt. Carroll. Low J. D. renter; Sec. 25; P. O. Mt. Carroll. Low Wm. renter; Sec. 25; Mt. Carroll.

Raiser; Sec. 13; P. O. Lanark; came to this Co. in the Fall of 1865; was born in Blair Co., Pa., in July 17, 1843; has 320 acres land, valued at \$35 per acre—\$11,-200; republican; maiden name of wife, Naoma Snell; born in Bedford Co., Pa.,

Feb. 3, 1852; married in 1871; one child, George Clyde.

 $M^{\rm cLAUGHLIN}_{9;\;{
m P.\;O.\;Mt.\;Carroll.}}$  MILTON, laborer; Sec.

Mckay A. renter; Sec. 5; P. O. Mt. Carroll. MacKay Daniel S. teacher; Mt. Carroll.

MACKAY DUNCAN, Banker, Farmer and Stock Raiser; P.O. Mt. Carroll; born in Sutherlandshire, Scotland, in 1812; came to Nova Scotia in 1833, and to Maine in 1835; he engaged in the manufacture of fine carriages, and did an extensive business, but in 1837 his affairs suffered on account of the panic; in 1840 he removed to Carroll Co., Ill.; purchased several claims on arriving here, one of which is his present residence in the Tp. of Salem; Mr. Mackay has given especial attention to the raising and developing of horses, having some of the finest specimens to be found in the country of the Percheron stock, having taken the sweepstake premium at the State Fair at Freeport in the Fall of 1877; in 1862 he associated with seven other eitizens of Carroll Co. in establishing the First National Bank at Mt. Carroll, with a paid up capital of \$50,000, increasing the second year to \$100,000; M. has been President of this Mr. institution for the last 14 years; has held most of the Co. offices of trust and confidence in the gift of the people; in 1873 Gov. Beveridge appointed him Commissioner to the Vienna Exposition; after discharging the duties connected therewith, he traveled extensively in Europe, where born; married Miss Jessie Mackay, of Nova Scotia, June 9, 1840; had twelve children: Anna M., Donald J., Helen B., Jennie M., Lena B., Kate and Ellen, (twins) Charles, Henrietta J., M. Jenette, Duncan and Ada.

Mackay Henry, teacher; P.O. Mt. Carroll.

MACKAY JOHN, Farmer; Sec. 27; P.O. Mt. Carroll.

Mackay Wm. farm; Sec. 22; P.O. Mt. Carroll.

Mackay Wm. A. teacher; Sec. 28; P.O. Mt. Carroll.

Merboth H. farm; Sec. 19; P.O. Mt. Carroll. Miller Albertus, farm renter; Sec. 13; P.O. Lanark.

Miller George, renter; Sec. 23; P.O. Lanark.

MILLER GEO. FRTE (Deceased), died June 20, 1877; born in Brensbach, Hesse-Darmstadt, Germany, April 11, 1808; came to this country in April, 1832, 10 Baltimore, where he staid a few years; married Margaret E. Davis June 28, 1838; she was born in Youngstown, Westmoreland Co., Pa., Oct. 15, 1819; they came to the state in 1855, and settled on Sec. 16 the following year, where they have since resided; have had thirteen children: Mary A., George (since dead),

Kate, Louisa E. (also dead), S. Elliot, Emma R., W. Albert, M. Luther, J. Scott, Upton McHenry, Gertrude A., Abe Lincoln and Maggie M.

Miller L. renter; Sec. 16; P.O. Mt. Carroll. Miller L. M. farm; Sec. 16; P.O. Mt. Carroll. Miller J. S. farm; Sec. 16; P.O. Mt. Carroll.

MOFFETT WM. D. Farmer; Sec. 2; P.O. Lanark; born in Hancock Co., Ind., June 27, 1832; came to this Co. in 1836; married Susan R. Reichard, March 5, 1861; she was born near Martinsburg, Va., March 19, 1836, and came to this Co. in 1861; they have three children: Lester C., Nellie R. and Thorn J.

Moore Robt. farm; Sec. 22; P.O. Mt. Carroll.

NESBITT John D. farmer; Sec. 33; P. O. Mt. Carroll.

Nesbitt'R. J. farm; S. 33; P. O. Mt. Carroll.

PAUL J. renter; Sec. 22; P. O. Mt. Carroll.

Phillips G. renter; Sec. 14; P. O. Lanark. Phillips Henry, Sec. 13; P. O. Lanark.

Phillips Jos. renter; Sec. 14; P. O. Lanark. Phillips Wm. farmer; Sec. 13; P. O. Lanark. Pluck H. farmer; Sec. 33; P. O. Mt. Carroll. Poorman H. B. farm; S. 5; P. O. Mt. Carroll. Poorman William, Sec. 5; P. O. Mt. Carroll. Prescott J. C. farmer; Sec. 35; P. O. Lanark.

 $R^{
m AHAN\ PETER}$ , farmer; Sec. 32; P. O. Mt. Carroll.

Ray Willis, renter; Sec. 2; P. O. Lanark. Richter C. farm; Sec. 32; P. O. Mt. Carroll. Richter G. farm; Sec. 20; P. O. Mt. Carroll. Richter J. G. farm; S. 20; P. O. Mt. Carroll.

RICHTER JOHN, Farmer; Sec. 20; P. O. Mt. Carroll; born July 8, 1832, in Germany; came to this Co. in 1856; owns 356 acres of land, valued at \$12,468; married Miss E. Weitman, in 1859; she was born in Germany; they have three children living, two boys and one girl; Mr. R. is Commissioner of Highways.

Robbins W. farmer; S. 33; P. O. Mt. Carroll. Roderick E. P. Sec. 10; P. O. Mt. Carroll. Roderick John, Sec. 10; P. O. Mt. Carroll. Roderick P. farm; S. 10; P. O. Mt. Carroll. Rohrer A. H. farm; Sec 9; P.O. Mt. Carroll. Ruple F. farmer; Sec. 20; P. O. Mt. Carroll.

SACK HENRY, farmer; Sec. 29; P.O. Mt. Carroll.

SEIPLE D. J. Renter; Sec. 25; P. O. Mt. Carroll; born in Lancaster Co., Pa., Feb. 25, 1850; came to this Co. in 1870; owns personal property to the amount of \$2,500; married Carrie Jeffers Jan. 4, 1872; she was born in Del.; they have one child living.

SCHRINER CHAS. R. Farmer; Sec. 29; P. O. Mt. Carroll; independent; Evangelical Association; born in Germany Dec. 27, 1847; came to this Co. in 1854; owns 80 acres land, valued at \$3,200; married Miss Eliza Schriner April 7,1868; she was born in this Co. Oct. 6, 1849; they have four children living, three sons and one daughter: Chas. W., Johnny A., Frankie B. and Katie A.

Shriner C. farm; Sec. 32; P. O. Mt. Carroll.
Shriner C. R. farm; S. 29; P. O. Mt. Carroll.
Shriner F. farm; Sec. 20; P. O. Mt. Carroll.
Shriner Geo, lives with father; Sec. 32; P. O. Mt. Carroll.

Shriner H. C. farm; S. 19; P. O. Mt. Carroll. Shriner H., Jr., farm; S.32; P.O. Mt. Carroll. Shriner J. J. renter; Sec.32; P.O. Mt. Carroll. Sheller G. renter; Sec. 17; P. O. Mt. Carroll. Shrader Albert, student; Mt. Carroll.

Shrader P. farm; Sec. 10; P. O. Mt. Carroll.

SHRADER PETER, Farmer; Sec. 15; P. O. Mt. Carroll; born in Sunbury, Northumberland Co., Pa., Jan. 8, 1822; came to this Co. in 1846; married Cordelia Ray in Aug., 1849; she was born in Trumbull Co., Ohio, Aug. 21, 1830; have six children, three sons and three daughters; owns 180 acres land, valued at \$65 per acre. Smith J. farmer; Sec. 26; P. O. Mt. Carroll. Smith J. L. renter; S. 28; P. O. Mt. Carroll. Smith Wm. P. farm; Sec. 36; P. O. Lanark. Snyder M. farm; Sec. 20; P. O. Mt. Carroll. Spealman J. farm; Sec. 26; P.O. Mt. Carroll. Stakemiller Jacob, Sec. 16; P.O. Mt. Carroll. Stakemiller Sam. farm; S.7; P.O. Mt. Carroll. Stakemiller W. farm; S.16; P.O. Mt. Carroll. Stakemiller J. Wm. farm; Sec. 9; P.O. Mt. Carroll.

Stakemiller Wm. K. farm; Sec. 8; P.O. Mt. Carroll.

Stevens Gould, farm; Sec. 25; P.O. Lanark.

TAYLOR JOHN, Farmer; Sec. 24; P. O. Mt. Carroll; born in Alleghany Co., Pa., May 14, 1837; came to this Co. in Sept., 1857; owns 120 acres land, worth \$50 per acre; married, Jan, 20, 1863, Emma C. Beaver, who was born in Franklin Co., Pa., April 13, 1846; have no children. Teeter D. farm; Sec. 10; P.O. Mt. Carroll. Teeter John, Sec. 10; P.O. Mt. Carroll.

Thoman C. renter; Sec. 14; P.O. Mt. Carroll. Traum C. renter; Sec. 26; P.O. Mt. Carroll. Traum C. M. farm; Sec. 32; P.O. Mt. Carroll.

VAN BUSKIRK THOMAS, farmer; Sec. 15; P.O. Mt. Carroll.

VAN BUSKIRK JESSE, Farmer and Stock Raiser; Sec. 15; P. O. Mt. Carroll; born in Ohio, July 26, 1804; came to Jo Daviess Co. in 1827; came to this Co. in 1841; owns 320 acres land, valued at \$35 per acre, or \$11,200; is a democrat; married Clarasa Morton, who was born in Summit Co., O., Jan. 29, 1827; have had six children, three of whom died in infancy; Washington Elderado, Julia and Francis.

WATERS JOSIAH, renter; Sec. 4; P. O. Lanark.

Watson O. renter; Sec. 26; P.O. Mt. Carroll.

WEBER HENRY, Farmer; Sec. 30; P.O. Mt. Carroll; born in Germany in 1843; came to this Co. 1858; is a democrat; member Lutheran Church; owns 160 acres land, valued at \$5,000; enlisted in Co. I, I. V. Mounted I., in 1862; was in all the skirmishes that his Regt. was engaged in, and served to the close of the war; married Miss D. Shulz, March 30, 1866; she was born in Germany; they have five children living, three boys and two girls.

Weitzel H. farm; Sec. 32; P. O. Mt. Carroll. Willis A. farmer; Sec. 11; P. O. Lanark. Willis N. farmer; Sec. 32; P. O. Lanark.

ZAILLHART JACOB, farmer; Sec. 18; P. O. Mt. Carroll.

ZIESCHE GOTTFRIED, Farmer; Sec. 20; P. O. Mt. Carroll; democrat; Lutheran; born July 17, 1822, in Germany; came to this Co. in 1868; owns 100 acres of land, valued at \$4,000; married Christiana Richter in 1848; she was born in Germany; they have three children; two boys and one girl.

P. O. Mt. Carroll; born March 20, 1836, in Washington Co., Md.; came to this Co. in 1849; owns 120 acres of land; married Miss Sarah Iler, May 14, 1864; she was born in this Co.; they have five children living, two boys and three girls: Ira, Emery, Ina, Lizzie and Lydia; lost one, Effie, who died in 1872.

Zuck H. farmer; Sec. 20; P. O. Mt. Carroll. Zuck J. H. farm; Sec. 20; P. O. Mt. Carroll.

## WASHINGTON TOWNSHIP.

## A TKINSON THOMAS.

BARBER ARMOR, farmer; Sec. 7; P.O. Savanna.

Barber Wm. farmer; Sec. 7; P. O. Savanna. Barth Julius, farmer; Sec. 15; P.O. Savanna. Beam A. laborer; P. O. Savanna.

Boden Wm. renter; Sec. 2; P. O. Hanover. Breneker H. farmer; Sec. 15; P. O. Savanna. Byars F. farmer; Sec. 12; P. O. Savanna. Byars John, farmer; Sec 12; P. O. Savanna.

AROTHERS JOHN A. farmer; Sec. 11; P. O. Savanna.

Chapman W. farm; Sec. 17; P. O. Savanna. Cooper T. farmer; Sec. 4; P. O. Hanover. Corbett John, farm; Sec. 14; P. O. Savanna. Corbett Jos. farmer; Sec. 14; P. O. Savanna. Croffoot H. farmer; Sec. 3; P. O. Hanover. Croffoot H. farmer; Sec. 3; P. O. Hanover. Curtis William, laborer; P. O. Savanna.

ANGLE CHRISTIAN, farmer; Sec. 23; P. O. Savanna.

Donaldson Jos. farm; Sec. 8; P. O. Savanna.

ELLIOTT JOHN, farmer; Sec. 23; P. O. Savanna.

P.O. Savanna; born in Orleans Co., Vt., Sept. 8, 1825; came to this Co. in 1856; owns 416 acres land; has been married twice; first wife was Miss Eveline Pierce; she was born and married in this Co.; he was married again, to Lizzie Stakemiller, of Mt. Carroll, April 14, 1870; she was born June 20, 1843; has two children by first wife: Julia Bell, born Oct. 27; 1861; Ira A., June 9, 1864; three by second wife: Geo. A., born April 3, 1873; Mary L., Nov. 25, 1875; Chas., Nov. 7, 1877.

Fosdick Francis, farmer; P. O. Savanna.

IBBONS JAMES, farmer; Sec. 18; P. O. Savanna.

Gibbons W. farmer; Sec. 18; P. O. Savanna. Gillespie H. farmer; Sec. 11; P. O. Savanna. Gillespie I. farmer; Sec. 2; P. O. Savanna. Gillogly Jas. farmer; Sec. 36; P.O. Savanna. Gillogly J., Sr., farm; S. 36; P. O. Savanna. Gillogly J. Jr., farm; Sec. 36; P.O. Savanna. Gillogly H. farmer; Sec. 24; P. O. Savanna. Gillogly R. farmer; Sec. 24; P. O. Savanna. Gillogly R. F. farm; Sec. 36; P. O. Savanna. Gravon Henry, laborer; P. O. Savanna.

Grigsby Chas. laborer; P. O. Savanna. Groves J. farmer; Sec. 13; P. O. Savanna.

HANDLE DANIEL, farmer; Sec. 8; P. O. Savanna.

Handel John, farmer; Sec. 8; P.O. Savanna. Hatfield Benj. farmer; Sec. 21; P.O. Savanna. Hatfield D. B. farmer; Sec. 21; P.O.Savanna.

HATFIELD EDWARD, Farmer; Sec. 21; P. O. Savanna; born in Henry Co., Ind., June 18, 1831; came to Jo Daviess Co. in 1837, and to this Co. in 1859; owns 240 acres; married Miss Clemmie Snead March 19, 1873; she was born in Grant Co., Wis., June 7, 1849; they have two children: Shirley A., born July 14, 1875: Myrta E., Aug. 17, 1877.

Hatfield J., farmer; Sec. 17; P. O. Savanna. Higly Jacob, laborer; P. O. Savanna. Hingle Jacob, farmer; P. O. Savanna.

Howland S. G. farmer; Sec. 35; P.O.Savanna.

EARNINGHAM HENRY, farmer; Sec. 2; P. O. Savanna.

Kearningham S. farm; Sec. 2; P.O. Savanna.

KELLEY JOHN, Farmer; Sec. 6; P. O. Savanna; born in Ireland in 1821; came to the U. S. in 1852; came to this Co. in 1865; owns 170 acres; married Mary Jordon; she was born in Ireland in 1852; they have five children, two sons and three daughters: Bridget, James, Anne, John and Gatherine.

Keyger George, farmer; P. O. Savanna. Keyger John, farmer; P. O. Savanna.

ANGHRAN BERNARD, farmer; Sec. 4; P. O. Savanna;

Langhran D. farm; S. 2; P. O. Savanna. Langhran S. farmer; Sec. 3; P. O. Savanna. Langhran T, farmer; Sec. 11; P.O. Savanna. Law A. farmer; Sec. 25; P. O. Savanna. Learts Henry, farm; Sec. 5; P. O. Savanna.

Lennday T. farmer; Sec. 1; P. O. Savanna. Lister Barker, blacksmith: Savanna.

McCABE ROBERT, farmer; Sec. 3; P.O. Hanover.

McCall J. farmer; Sec. 2; P. O. Savanna. McFarland Noah, farmer; Sec. 28; P. O. Savanna.

McGuire Thomas, laborer; Savanna. McHale J. laborer; Sec. 7; P.O. Savanna. McIntyre D. farmer; Sec. 6; P. O. Savanna. McIntyre II. farmer; Sec. 6; P. O. Savanna.

MCINTYRE NEIL, Farmer; Sec. 7; P. O. Savanna; born in Canada, Feb. 17, 1837; came to this Co. in 1849; not married; owns 193½ acres of land, valued at \$5,790; was Justice of the Peace four years and Constable two years.

McKeague A. farmer; Sec. 2; P. O. Savanna. McMicken J. laborer; Sec. 7; P. O. Savanna. Mace Joseph, farmer; Sec. 1; P. O. Savanna.

MACE JOHANNA MRS. Farming; Sec. 7; P. O. Savanna; was born in the Province of Hanover, Germany, Jan. 21, 1826; has been a resident of this Cosince Oct. 9, 1855; has been married twice; first husband was Leo Kratzenstein, born in Prussia, July 17, 1824, and died Jan. 9, 1861; she married again, to Thomas Mace, July 9, 1861; he died in Feb. 1874; she has two children by her second husband: Emily R., born Jan. 2, 1874; George B., Jan. 3, 1866.

Martin Jas. farmer; Sec. 9; P. O. Savanna. May John, farmer; Sec. 3; P. O. Hanover. May Wm., Sr. farm; Sec. 3; P. O. Hanover. May Wm., Jr., farm; Sec. 3; P. O. Hanover.

NESBIT MICHAEL, Farmer; Sec. 13; P. O. Savanna.

PAISLEY WILLIAM, Farmer; Sec. 23; P. O. Savanna.

Phillips George, laborer; P. O. Savanna. Pinfer F. farmer; Sec. 34; P. O. Savanna.

RATH JOHN, farmer; P. O. Savanna.

Reisel C. farmer; Sec. 27; P. O. Savanna. Riley Charles, laborer; Savanna.

ROBISON JOHN A. Farmer; Sec.12; P. O. Savanna; was born in this Co. Nov. 12, 1837; his father, Milos C., came here in 1833, and was one of the first settlers; he married Miss Lyda A. Hatfield, Feb. 22, 1859; she was born in Ohio, April 19, 1834; they have six children: Ida E., born Dec. 26, 1859; Mary C., April 8, 1862; M. John, Jan. 12, 1865; Jennie L., July 6, 1867; Jesse A., June 26, 1870; Clara B., Jan. 1, 1873; served eighteen months in the late Rebellion, in Co. F, 96th I. V. I.; had his right arm shot off in the Battle of

Chicamauga, Sept. 20, 1863; Justice three terms; School Trustee twelve years; Collector three years; Assessor two.

Ross J. farmer; Sec. 25; P. O. Savanna. Ross J. farmer; Sec. 35; P. O. Savanna. Ross W. J. farmer; Sec. 13; P. O. Savanna. Rush P. farmer; Sec. 10; P. O. Savanna.

CALSER ADAM, farmer; P. O. Savanna.

Salser Christian, farmer; P. O. Savanna.
Salser John, farmer; P. O. Savanna.
Sanderson Andrew, farmer; P. O. Savanna.
Shannon S. farmer; Sec. 23; P. O. Savanna.
Snyder N. laborer; Sec. 34; P. O. Savanna.
Story E. farmer; Sec. 1; P. O.Hanavor.
Sture Henry, laborer; P. O. Savanna.
Sullivan P. farmer; Sec. 18; P. O. Savanna.

TACK JOHN, Sr., farmer; P. O. Savanna.

Taylor J. L. farmer; Sec. 1; P. O. Savanna.

TAYLOR MASON C. Farmer; See, 1; P. O. Savanna; born in Chillicothe, O., Jan. 1, 1806; came to Galena in Spring of 1829; was reared in Ky. and Va.; mined around Galena and worked at wagon-making, for six years; he enlisted in the Volunteers at Galena, and served during the Black Hawk War, and was honorably discharged at its close; settled on a farm near where he now resides; helped gather corn on the farm located by Kirker, in Rush Tp., in the Fall of 1831, for Hiram Innis; married Miss Mary Cummings in 1840; she was born in Pa.; were married in Iowa; have two children living; James W. and Jos. L. owns 260 acres of land; served two terms as Coroner of Carroll Co., and three years as Supervisor of the Tp. in which he lives.

VANDORN NATHANIEL, renter; Sec. 1; P. O. Savanna.

Voegle Jacob, farmer; P. O. Savanna.

WATSON GEORGE W. laborer; P. O. Savanna.

Westfall J. farmer; Sec. 22; P. O. Savanna. White John, farmer; P. O. Savanna.

## WOODLAND TOWNSHIP.

ADAMS JAMES, Sr., farmer; Sec. 30; P. O. Mt. Carroll.

Adams Jas., Jr., farmer; Sec. 30; P. O. Mt. Carroll.

Adams S. farmer; Sec. 30; P. O. Savanna.

Adams S. B. farmer; Sec. 30; P.O. Savanna. Adams T. farmer; Sec. 18; P. O. Mt.Carroll. Alban N. farmer; Sec. 35; P.O. Mt. Carroll.

BAIRD JOHN, farmer; Sec. 35; P. O. Mt. Carroll.

Bayers Henry, laborer.

Benson Benfeil, renter; Sec. 5; P. O. Pleasant Valley.

Bense A. farmer; Sec. 8; P. O. Mt. Carroll. Bock Fred. farmer; Sec. 18; P. O. Savanna. Bowman D. renter; Sec. 23; P.O. Mt. Carroll. Boyer H. farmer; Sec. 25; P.O. Mt. Carroll. Brock W. farmer; Sec. 27; P.O. Mt. Carroll. Buckwalter Benj. laborer; Sec. 27; P.O. Mt. Carroll.

Buckwalter Clayton, laborer: Sec. 27; P. O. Mt. Carroll.

Buckwalter S. mason; S.27; P.O. Mt.Carroll.

CARSON SOLOMON, farmer; Sec. 6; P. O. Savanna.

Christenson P. C. farmer; Sec. 29; P. O. Mt. Carroll.

Church A. mason Sec. 28; P. O. Mt. Carroll. Coates J. farmer; Sec. 28; P. O. Mt. Carroll. Curbay P. farmer; Sec. 4; P. O. Mt. Carroll.

DAVIS ANDREW I. farmer; Sec. 17; P. O. Mt. Carroll.

Davis A. renter; Sec. 17; P. O. Mt. Carroll.
Davis J. farmer; Sec. 18; P. O. Mt. Carroll.
Davis J. S. farmer; Sec. 5; P. O. Polsgrove.
Davis Jos. farm; Sec. 18; P. O. Mt. Carroll.
Davis S. farmer; Sec. 18; P. O. Mt. Carroll.
Davis Wm. farmer and carpenter; Sec. 18; P. O. Mt. Carroll.

Davis W. S. farmer; S.18; P. O. Mt. Carroll.

DAVIS WM. Farmer; Sec. 7; P. O. Mt. Carroll; born in W. Va. April 13, 1815; moved to Ohio; came to this state in 1824, to Vermillion Co., and then to La Salle Co.; lived on Indian Creek, six miles from Ottawa, in 1832, where his father was building mill at the commencement of the Indian War; all the neighbors had gone to Ottawa, except the two families of Hall and Pettigrew, who were at tacked by the Indians; his father, mother, two brothers and two sisters were killed, together with Mr. and Mrs. Hall and one daughter; two daughters of Mr. Hall were

takeu prisoners; Mr. Davis and his brother Stephen, escaped; Mr. Davis came to this Co. in Feb., 1841; there was not a house here then, the Claim House not being built; he run a saw mill for some time, the first mill' built in the Co.; owns farm of 125 acres land; has held office of School Director; married Sarah Ann Law, from Ireland, Dec. 24, 1848; they have eight children, six sons and two daughters: Stephen, Alexander, Thomas, Matnew, John, Robert, Sarah Jane and Mary Ann; lost two children.

Denney G. farmer; Sec. 35; P. O. Savanna. Denney Jas. farmer; Sec. 7; P. O. Savanna. Douglas L. farmer; Sec. 32; P.O. Mt. Carroll. Durham G. laborer; Sec. 12; P.O.Mt. Carroll. Durham J. C. Sec. 11; P. O. Mt. Carroll.

EACKER BYRON L. farmer; Sec. 10; P. O. Polsgrove.

Eacker G. farmer; Sec. 9; P. O. Polsgrove. Eacker J. I. farmer; Sec. 15; P. O. Polsgrove. Eacker J. J., Jr., farm; Sec. 9; P.O. Polsgrove.

**EACKER L. B.** Farmer; Sec. 10; P. O. Polsgrove; born in Herkimer Co., N. Y., Oct. 23, 1829; came to this Co. in 1860; Independent; married Edelind Shulz in 1854; she was born in Montgomery Co., N. Y.; owns 50 acres land, valued at \$1,500; they have three children living, one boy and two girls.

EACKER MRS. SALOME, Widow; Sec. 10; P. O. Polsgrove; owns 260 acres land, valued at \$7,000; married John I. Eacker in 1820; Mr. Eacker was born July 14, 1800, in Montgomery Co., N. Y.; came to this Co. in 1858; has been Supervisor 17 years; four sons living and one deceased; Mr. E. died June 23, 1877.

EDWARDS HARMON, Farmer; Sec. 26; P. O. Mt. Carroll; republican; Methodist; born in Conn.; owns 290 acres, valued at \$8,700; married M. Gillmore in 1839; she was born in Va.; they have nine children living, four boys and five girls; Nancy; Ancheline, Reuben, John, Ella, Alice, Ida, Edward and Freeman; three deceased.

EDWARDS JOHN G. Farmer; Sec. 6; P. O. Mt. Carroll; born April 27, 1852, in this Co., and has been here ever since; married M. Deitrich, Jan. 11, 1873; she was born in this Co. also; they have one child, a little girl; Mr. E. owns 130 acres land, valued at \$4,500.

Elliott Jas renter; Sec. 4; P. O. Polsgrove. Elliott J. farmer; Sec. 12; P. O. Mt. Carroll. Elliott R. farmer; Sec. 18; P. O. Mt. Carroll. Ellioth T. farmer; Sec. 12; P. O. Mt. Carroll. Espie A. farmer; Sec. 33; P. O. Mt. Carroll. Espie J. farmer; Sec. 34; P. O. Mt. Carroll. Espie R. farmer; Sec. 34; P. O. Mt. Carroll.

ESPIE WILLIAM, Farmer; Sec. 34; P. O. Mt. Carroll; born Feb. 29, 1844, in Scotland; republican; Lutheran; came to this Co. in 1866; owns 140 acres land, valued at \$4,200; not married; lives with his father, James Espie, who came to this Co. with him.

Etnyer S. laborer; Sec. 38; P. O. Mt. Carroll.

FISHER JAMES, farmer; Sec. 35; P. O. Mt. Carroll.

Fisher E. renter; Sec. 14; P. O. Mt. Carroll. **FISHER GEORGE I.** Farmer and Stock Raiser; Sec. 35; P. O. Mt. Carroll; born in Wayne Co., O., in 1833; owns 38 acres land, valued at \$1,500; married Susan Itnyre, who was born in Washington Co., Md., Jan. 6, 1838; has held offices of Justice of the Peace, Assessor, Commissioner and Collector; their children are: Mary, Ellen, Jennette, Martha and Linna.

Fisher H. farmer; Sec. 16; P. O. Polsgrove. Fisher H., Jr., farm; Sec. 27; P.O. Mt. Carroll. Flink O. farmer; Sec. 35; P. O. Mt. Carroll. Flink N. laborer; Sec. 35; P. O. Mt. Carroll. Frederick R. N. farm; S.17; P.O.Mt. Carroll.

GABLE ANDREW, farmer; Sec. 11; P. O. Mt. Carroll.

Gill Philip, farm; Sec. 4; P.O. Polsgrove. Gill Philip C. farm; Sec. 5; P.O. Polsgrove. Gill Zach. farm; Sec. 5: P.O. Polsgrove.

Gordon Cal. farm; Sec. 36; P.O. Mt. Carroll. Gordon H. W. farm; S. 36; P.O. Mt. Carroll. Grim C. V. farm; Sec. 25; P.O. Mt. Carroll. Grim J. H. farm; Sec. 25; P.O. Mt. Carroll. Grim Samuel, farm; S. 25; P.O. Mt. Carroll.

HALL ARCHIE, farmer; Sec. 21; P. O. Mt. Carroll.

Hall E. W. farmer; Sec. 11; P.O. Polsgrove. Hall Geo. laborer; Sec. 21; P.O. Mt.Carroll.

HARRISON THOMAS, Renter; Sec. 15; P.O. Polsgrove; born in Jo Daviess Co., Jan. 22, 1851; came to this Co. in 1876; has personal property valued at \$500; married Mary A. Eacker May 1, 1877; she was born in this Co. in 1860.

Harshaw Jos. farmer; Sec. 6; P.O. Savanna. Harshaw W. farmer; Sec. 6; P.O. Savanna. Harshaw Wm. farm; Sec. 9; P.O. Savanna.

MAY ELIZABETH, Sec. 35; P. O. Mt. Carroll; born in Scotland in 1835; came to this Co. in 1851; married Peter Hay July 3, 1854; he was born in Scotland; died Feb. 20, 1871; she has four boys living: William J., John H., Alfred and George; lost one son; John H. graduated at Mt. Carroll College as a school teacher; has been teaching one year.

Ilay Wm. farmer; Sec. 35; P.O. Mt. Carroll.
Helsinger H. lab; Sec. 25; P.O. Mt. Carroll.
Helsinger J. farm; Sec. 25; P.O. Mt. Carroll.
Helsinger Jos. renter; S.23; P.O. Mt. Carroll.
Helocuger W. farm; Sec. 25; P.O. Mt. Carroll.
Henas John, farmer; Sec. 2; P.O. Polsgrove.
Hengerford John G. farmer; Sec. 12; P.O. Mt. Carroll.

Henderson C. farm; Sec. 14; P.O. Mt Carroll. Henderson Lawson.

Hess Felix, farmer; S. 19; P.O. Mt. Carroll. Hicks Ed. laborer; Sec. 34; P.O. Mt. Carroll. Hickman J. C. farm; Sec.15; P.O. Polsgrove. Hickman W.A. farm; S. 15; P.O. Polsgrove. Hilsinger B. lab; Sec. 25; P.O. Mt. Carroll. Hodges S. S. farm; Sec. 18; P.O. Mt. Carroll. Horner Geo. farm; Sec. 8; P.O. Mt. Carroll. Horner F. lab; Sec. 36; P.O. Mt. Carroll. Humbert J. W. lab; S. 21; P.O. Mt. Carroll. Humbert Jno. farm; S. 24; P.O. Mt. Carroll. Hungerford G. farm; S. 12; P.O. Mt. Carroll. Hungerford W. farm; S. 12; P.O. Mt. Carroll.

JEFFERS CHARLES, farmer; Sec. 1; P. O. Mt. Carroll.

Jeffers J. farmer; Sec. 1; P. O. Mt. Carroll. Jeffers R. J. farm; S. 11; P. O. Mt. Carroll. Johnson E. farm; Sec. 20; P. O. Mt. Carroll. Jordon E. laborer; Sec. 6; P. O. Mt. Carroll.

 $K^{
m ING~JOHN,~farmer;~Sec.~28;~P.~O.~Mt.}$ 

King R. laborer; Sec. 29; P. O. Mt. Carroll. Kling J. renter; Sec. 16; P. O. Mt. Carroll. Klites S. farmer; Sec. 26; P. O. Mt. Carroll. Kretser<sup>2</sup><sub>4</sub>D. lab.; Sec. 20; P. O. Mt. Carroll.

LANGHRIN OWEN, farmer; Sec. 6; P. O. Savanna.

Lashill G. H. lab.; S. 16; P. O. Mt. Carroll.
Lashill T. F. lab.; Sec. 1; P. O. Mt. Carroll.
Lashill W. farm; Sec. 33; P. O. Mt. Carroll.
Law Sam. farmer; Sec. 28; P. O. Mt. Carroll.
Law Thos. farm; Sec. 18; P. O. Mt. Carroll.
Liberton J. farm; Sec. 28; P. O. Mt. Carroll.
Liberton P. B. farm; S. 28; P. O. Mt. Carroll.
Liberton R. M. farm; S. 28; P. O. Mt. Carroll.
Lowler P. farm; Sec. 35; P. O. Mt. Carroll.

 $\mathbf{M}^{\text{cCAIN}}$  ALEXANDER; farmer; Sec. 4; P. O. Polsgrove.

McCall R. farmer; Sec. 8; P. O. Mt. Carroll.

MADER JOHN, Stock Raiser and Shipper; Sec. 2; P. O. Pleasant Valley, Jo Daviess Co.; property valued at \$6,500; married Miss Anna Green, November 5, 1867; she was born in this Co.; Mr. Mader was born in Pa., Feb. 14, 1844; came to this Co. in

1867; they have five children, one boy and four girls; he enlisted in Co. F, 92d I. V. I., in 1862; was in the battle of Chicamanga and Atlanta, where he was taken prisoner and kept eight months; served to the end of the war, and was honorably discharged.

Markley J. farm; Sec. 25; P. O. Mt. Carroll.

MARLOW ALEX. Renter; Sec. 3; P. O. Polsgrove; born in Ohio, March 17, 1849; came to this Co. in 1851; works a farm belonging to D. W. Wooton, in partnership with him, valued at \$2,000.

Mason Sam, farmer; Sec. 7; P. O. Savanna.Mathewson A. farm; S. 34; P.O. Mt. Carroll.Mathewson Archie, farmer; Sec. 34; P. O. Mt. Carroll.

Mitchell Charles H. Pastor of Presbyterian Church; Sec. 7; P. O. Savanna.

Morehead J. G. farmer; Sec. 5; P. O. Polsgrove.

Morehead S. farm; Sec. 5; P. O. Polsgrove. Morehead F. farm; Sec. 5; P. O. Polsgrove. Motehman J. farm; Sec. 8; P. O. Polsgrove. Myers L. farmer; Sec. 25; P. O. Mt. Carroll.

NICKOLAS GILBERT, farmer; Sec. 29; P. O. Mt. Carroll.

Nickolas Nicholas N. farmer; Sec. 29; P. O. Mt. Carroll.

Nickolas T. farm; Sec. 29; P.O. Mt. Carroll. Noble John, farm; Sec. 1; P.O. Mt. Carroll. Noble Wm. laborer; Sec. 1; P.O. Mt. Carroll.

OLSON OLEY, farmer; Sec. 27; P. O. Mt. Carroll.

Orr Jesse, farmer; Sec. 25; P.O. Mt. Carroll. Orr L. farmer; Sec. 25; P.O. Mt. Carroll.

PALMER DAVID G. farmer; Sec. 16; P. O. Mt. Carroll.

Palmer E. farmer; Sec. 16; P. O. Polsgrove. Palmer G. S. laborer; S. 3; P. O. Polsgrove. Palmer Heram, farmer; Sec. 16; P. O. Mt. Carroll.

Palmer H. G. farm; S. 16; P. O. Polsgrove. Panly Aaron, farm; S. 21; P. O. Mt. Carroll. Patton J. farmer; Sec. 12; P. O. Mt. Carroll. Patton J. C. farm; S. 32; P. O. Mt. Carroll. Phillips J. farm; Sec. 27; P. O. Mt. Carroll. Powers J. farmer; Sec. 28; P.O. Mt. Carroll. Powers J. Jr., laborer; Sec. 28; P. O. Mt. Carroll.

Powers John, farmer; Sec. 29; P. O. Mt. Carroll.

Powers M. laborer; S. 28; P. O. Mt. Carroll. Powers P. laborer; S. 28; P. O. Mt. Carroll. Price D. M. farm; Sec. 36; P. O. Mt. Carroll. Price D. W. farmer; S. 18; P. O. Mt. Carroll. RANDECKER CHRISTOPH, Farmer; Sec. 11; P. O. Polsgrove;

Farmer; Sec. 11; P. O. Polsgrove; born in Wurtemburg, Germany, Sept. 29, 1827; republican; Lutheran; came to this Co. in 1859; owns 150 acres of land, valued at \$4,000; married B. Kanfman, March 15, 1860; she was born in Germany; they have three children living, two boys and one girl, and one deceased; Mr. R. has been School Director for twelve years.

Rittenhauer Henry, laborer; Sec. 36; P. O. Mt. Carroll.

Roberts J. R. farm; S. 29; P. O. Mt. Carroll. Roberts John R., Jr., farmer; Sec. 29; P. O. Mt. Carroll.

Roberts Win. farm; S. 33; P. O. Mt. Carroll.

ROBERTSON L. N. Renter; Sec. 15; P. O. Polsgrove; born in Washington Co., N. Y., Oct. 2, 1851; came to this Co. in 1857; owns property valued at \$500; married H. Eackert, Oct. 20, 1874; she was born Wis.; they have two children, one boy and one girl.

SCHILLY JOHN, farmer; Sec. 24; P. O. Mt. Carroll.

Scroppel W. J. laborer; Sec. 11; P. O. Polsgrove.

Scroppel William, farmer; Sec. 11; P. O. Polsgrove.

Shirk J. B. farm; Sec. 10; P. O. Polsgrove. Shultz C. farmer; Sec. 10; P. O. Polsgrove. Schultze W. farm; Sec. 10; P. O. Polsgrove. Schultze W. farm; Sec. 36; P.O. Mt. Carroll. Sisler Ben. farmer; Sec. 36; P.O. Mt. Carroll. Sisler John, farm; S. 36; P.O. Mt. Carroll. Sisler W. S. farm; Sec. 36; P.O. Mt. Carroll. Sisler Wm. farm; Sec. 25; P.O. Mt. Carroll. Smith D. farmer; Sec. 6; P.O. Mt. Carroll. Smith Ely Y. farm; S. 36; P.O. Mt. Carroll. Smith J. farmer; Sec. 5; P.O. Polsgrove.

Somerville George, farmer; Sec. 28; P. O. Mt. Carroll.

Somerville Joseph, farmer; Sec. 21; P. O. Mt. Carroll.

Somerville R. farm; Sec. 19; P.O. Mt. Carroll. Sonders W. farm; Sec. 27; P.O. Mt. Carroll. Spahr John farmer; Sec. 5; P.O. Mt. Carroll. Summerville J. retired; Sec. 28; P.O. Mt. Carroll.

Summerville William, renter; Sec. 30; P. O. Mt. Carroll.

Stewart H. farmer; Sec. 24; P.O. Mt. Carroll. Strickler V. farmer; Sec. 16; P.O. Mt. Carroll.

TAYLOR ELISHA, farmer; Sec. 27; P. O. Mt. Carroll.

Taylor William H.

Thompson David.

Thompson J. farmer; Sec. 5; P. O. Pleasant Valley.

Tibbits E. farmer; Sec. 26; P.O. Mt. Carroll.

Tibbits T. laborer; Sec. 26; P.O. Mt. Carroll, Tibbits W. laborer; Sec. 26; P.O. Mt. Carroll, Tripp S. A. farmer; Sec. 9; P. O. Polsgrove, Tubes R. renter; Sec. 35; P. O. Mt. Carroll.

WAY GEORGE, teacher; P. O. Mt.

Watson R. farmer; Sec. 35; P.O. Mt. Carroll. Wacker J. P. farmer; Sec. 4, P.O. Polsgrove. Wells Andrew, Sec. 28; P.O. Mt. Carroll. Wells J. farmer; Sec. 28; P.O. Mt. Carroll. White E. C. farmer; Sec. 36; P.O. Mt. Carroll. White Robert, farmer; Sec. 7; P.O. Savanna. White Thos. farmer; Sec. 7; P.O. Savanna. Williams T. farmer; Sec. 13; P.O. Mt. Carroll. Williamson A.farm; Sec. 13; P.O. Mt. Carroll.

Williamson J. farm; Sec.13; P.O. Mt. Carroll.

WILLIAMS R. A. Teacher and Post Master; Polsgrove; born in Pa. July 25, 1844; came to this Co. in 1870; owns a house and lot of three acres, valued at \$1 000; married Mary E. Tailor Jan. 25, 1874; she was born in Oswego Co., N. Y.; they have two boys living; Mr. W. has taught school for seven years, and is Tp. Treasurer; enlisted in Co. F, 184th Pa. V. I. in Jan., 1864; served about nine months; was taken with typhoid fever, and by improper treatment lost one leg.

Williamson W. farm; Sec. 13; P.O. Polsgrove. Winters F. farmer; Sec. 4; P. O. Polsgrove. Wooton D. farmer; Sec. 3; P. O. Polsgrove.

YOUNG EDWARD, farmer; Sec. 34; P. O. Mt. Carroll.

#### LIMA TOWNSHIP.

ACKER A. B. Farmer; Sec. 33; P. O. Brookville; born in Pa. in 1830; came to this Co. in 1867; owns 310 acres land; has held offices of School Director, Highway Commissioner and Supervisor; married Miss Sarah Shenefel in 1854; she was born in Pa.; have four children: Almira, William, Calvin and Bertie.

BAHNEY ADAM, farmer; Sec. 21; P.O. Brookville.

Bahney J. farmer; Sec. 21; P.O. Brookville. Bahney Jno. farm; Sec. 21; P.O. Brookville. Baker Henry, retired farmer; Sec. 19; P.O. Brookville.

Beck Geo, farm; Sec. 17; P.O. Brookville.

BECK JONAS, Farmer; Sec. 16; P.O. Brookville, Ogle Co.; horn in Pa. in 1813; came to this Co. in 1847; owns 215 acres land; has held the offices of School Director and Highway Commissioner; married Miss Elizabeth Shaffstall in 1841; she was born in Pa. in 1823; have three children: Aaron S., Julia A. and Sarah J.

**BINGAMEN WM.** Farmer; Sec. 18; P. O. Brookville; born in this Co. in 1847; farms 160 land; married Miss Eleanor Marks, Dec. 26, 1876; she was born in this Co.

Bitner John, farm hand; P. O. Brookville. Boddeger Peter, Sec. 28; P. O. Brookville. Bohmer G. farm; Sec. 28; P. O. Brookville. Bohmer Wm. farm; S. 28; P. O. Brookville. Boyer H. B. stone mason; Sec. 21; P.O. Brookville.

BYERS DAVID, Farmer; Sec. 9; P. O. Shannon; born in Pa. in 1812; came to this state March 27, 1854; owns 177% acres land; has held the offices of School Director and Highway Commissioner;

married Susan Cowen in 1844; she was horn in Pa.; have three children: George, David and John.

CARBAUGH SEYMOUR, farm hand; Sec. 7; P. O. Shannon.

CARBAUGH J. H. Farmer; Sec. 7; P. O. Shannon; born in Franklin Co., Pa., in 1851; came to this Co. June 1, 1872; owns 160 acres land; has held the office of School Director; married Mrs. Jane M. Dean, March 13, 1873; has one child, Nellie; lost one child, Mary Edith.

Cheesman A. farm; Sec. 9; P.O. Brookville. Cheeseman G. farm; Sec. 9; P.O. Brookville. Cobell I. farm hand; Sec. 31; P.O. Fremont. Cowen G. farmer; Sec. 32; P.O. Brookville. Cowen O. farmer; Sec. 32; P.O. Brookville.

PREIBELBIS ORLANDO, farmer; Sec. 20; P.O. Brookville.

FLEISHER W. H. Farmer; Sec. 17; P.O. Brookville.

FRANKS CHAS. Retired Farmer; Sec. 21; P.O. Brookville; born in England in 1793; came to this state in 1835; to this Co. in 1846; has held the offices of Justice of the Peace, Town Treasurer and School Director; married Ellen Young in 1818; she was born in England; died in 1828; he married his second wife, Mary Hart, in 1831; she was born in England; died in 1862; has three children by first marriage: James, Millie and Jane; nine by second marriage: Charles, John, Joseph, William, Jeremiah, George, Hannah, Margaret and Sarah.

Franks Geo. farm; Sec. 21; P.O. Brookville.

FRANKS JOHN W. Farmer; Sec. 21; P.O. Brookville; born in Canada in

1834; came to this Co. in 1846; owns 120 acres land; married Miss Charlotte Gressinger in 1860; she was born in Pa.

FRANKS JOSEPH, Farmer; Sec. 21; P.O. Brookville; born in Toronto, C. W., in 1836; came to this Co. in 1844; owns 98 acres land; married Miss M. Mossington in 1864; she was born in Canada; they have four children: Frederick, Mary, Nellie and Jane.

Fry Christian, farm; Sec. 4; P.O. Shannon. Fry Samuel, farmer; Sec. 8; P. O. Shannon.

GERMAN PRATT, farm hand; Sec. 10; P.O. Brookville.

Good Christian, farm; Sec. 8; P.O. Shannon.

OOD DAVID S. Farmer; Sec. 5; P. O. Shannon; born in Pa. in 1833; came to this Co. May 11, 1852; owns 240 acres land; has held the offices of School Director and Assessor; married Susan Kingery in 1858; she was born in Pa.; they have eight children: Tillie A., Flora E., Ira K., Harvey C., Samuel K., Levi J., Etta M. and Nancy L.; lost three children: Andrew J., Mary C. and Lydia B.

Grimes Jesse, farmer; Sec. 6; P.O. Shannon. Grimes S. farmer; Sec. 6; P.O. Shannon.

Gross Chas. farmer; Sec. 8; P. O. Shannon.

GUYER F. Farmer; Sec. 20; P. O. Brookville; born in Germany in 1820; came to this Co. June 3, 1853; owns 160 acres; has held office of School Director; married Mrs. Susan Betterman; she was born in Pa.; they have two children: Joseph and Louisa; Mrs. Guyer has three children by a former marriage: Amanda A., Cyrus and Catherine.

Guyer Jos. farmer; Sec. 20; P. O. Shannon.

HARMAN CHRISTIAN, farmer; Sec. 9; P. O. Brookville.

Harman William.

HEPLER EMANUEL, Farmer; Sec. 28; P. O. Brookville; born in Pa. in 1823; came to this Co. in 1849; owns 96 acres; has held offices of Assessor, Collector, Supervisor and Highway Commissioner; married Mary Herb in 1846; she was born in Pa., and died Oct. 31, 1876; eight children: Daniel, Lydia, John, Amelia A., Mary, Cora D., Nora A. and Franklin; lost two.

P. O. Brookville; born in this Co.; owns 160 acres; his father, John Hileman, came to this Co. in 1856, and died in 1872.

Horming M. agent; Sec. 28; P.O.Brookville. Horming S. farmer; Sec. 28; P.O.Brookville. Hull Jos. farmer; Sec. 29; P.O.Brookville.

ISKIE GEORGE, farmer; Sec. 19; P.O. Brookville.

KETTERMAN JOHN, Farmer; Sec. 6; P. O. Shannon; born in Pa. March 22, 1822; came to this Co. April 7, 1855; owns 160 acres land; holds office of School Director; married Elizabeth Stoner in 1849; she was born in Pa.; they have four children: John S., Lottie A., Mary J. and Daniel B.; lost three: William, Jacob and David R.

KETTERMAN JOHN S. Teacher; Sec. 6; P. O. Shannon; born in Pa. in 1853; came to this Co. in 1855; is the inventor and has letters patent for a pruning shear that excels any thing of the kind yet invented, and is worthy the attention of any one interested.

Kingery G. farmer; Sec. 17; P.O. Brookville. Krider J. farmer; Sec. 7; P. O. Brookville.

RREBS NATHAN, Farmer; Sec. 9; P. O. Brookville; born in Pa. in 1816; came to this Co. in 1845; owns 190 acres; has held oflice of School Director; married Miss Catherine Hamilton in 1840; she was born in Pa.; they have two children: Mary and Sarah A.

Krider Wm. farmer; Sec. 7; P.O. Brookville.

INKER GEORGE, farmer; Sec. 20; P. O. Brookville.

Lograntz Wm. farmer; Sec. 31; P. O. Elkhorn Grove.

Long W. A. farm hand; Sec. 33; P. O. Brookville.

McCULLOUGH CHARLES, Sr., carpenter; Sec. 28; P.O. Brookville.

Marks D. farmer; Sec. 18; P. O. Brookville.

MARKS Z. D. Farmer; Sec. 18; P. O.
Brookville, Ogle Co.; born in Conn. in
1822; came to this Co. in 1848; owns 160
acres; has held office of School Director;
married Miss Ellen Reynolds in 1856; she
was born in Mich., and died Nov. 16, 1871;
married Ellen Hilemen, Oct. 28, 1875; she
was born in Pa.; has seven children by
first marriage: Amy L., Dennis, Robert,
Eleanor, Henry, Leslie and Luna; two by
second marriage: Elmer E. and Lionel.

Messner J. farm hand; Sec.8; P.O. Brookville. Meyers J. farmer; Sec. 19; P. O. Brookville.

MICHAEL ELIAS, Farmer; Sec. 28; P. O. Brookville; born in Pa. in 1825; came to this Co. in 1853; owns 87½ acres land; has held offices of School Director, Collector and Assessor; married Elizabeth Bomgardner in 1852; she was born in Pa., and died seventeen days after marriage; married Catherine Rickert in 1853; she was born in Pa.; they have eight children: Mary E., John W., Charles, Samuel, George, Della, Joseph and Albert.

Michaels J. farmer; Sec. 28; P. O. Brookville. Michael P. farmer; Sec. 20; P. O. Brookville. Michael Wm. farmer; Sec. 8; P.O. Brookville. Miller J. farmer; Sec. 30; P. O. Brookville. Miller L. farmer; Sec. 19; P. O. Brookville.

MILLER WARNER, Farmer; Sec. 19; P. O. Brookville; born in Germany

in 1817; came to this Co. in 1846; has held office of School Director; married Christiana Baker in 1846; she was born in Germany; they have eight children: Mary, Louisa, Lewis, Amelia, Sarah, William, Josephine and Robert C.

Morris Edw. carpenter; Sec. 31; P. O. Elkhorn Grove.

NICODEMUS GEO. farmer; Sec. 4; P. O. Shannon.

OTTO SAMUEL, farmer; Sec. 32; P. O. Brookville.

**OVERFIELD F. S.** Physician; Sec. 21; P. O. Brookville; born in Germany in 1827; came to this state in 1856, and to this Co. in 1867; owns 93 acres land; has held office of School Director; married Miss Elizabeth Walkey; she was born in Pa.; have three children: Joseph, Walter and Lee.

PAUL ISAAU, Farmer; Sec. 33; P. O. Brookville; born in Pa. in 1838; came to this Co. in 1849; owns 100 acres land; has held office of Highway Commissioner; enlisted in the 92d I. V. I., and served three years; married Miss Susan B. Acker in 1870; she was born in Pa.; have four children: Ida M., Eva A., Aza A. and Maggie E.

Plock Casper, farm; Sec. 16; P.O. Brookville. Plock Chas. farm; Sec. 19; P.O. Brookville. Plock Conrad, farm; S. 19; P.O. Brookville. Polm Benj. farmer; Sec. 5; P.O. Shannon.

RAHN H. C. Farmer; Sec. 18; P. O. Shannon; born in Ogle Co. in 1848; came to this Co. in 1849; owns 120 acres land; married Elizabeth Fry in 1871; she was born in III.; have three children: Geo. W., John A. and Harvey E.

RAHN JOHN, Farmer; Sec. 31; P. O, Elkhorn Grove; born in Germany in 1820; came to this Co. in 1847; owns 800 acres land; married Louisa Shelp in 1855; she was born in Germany; have six children: Catharine, Mena, Abimelech, Emma, Enoch and Henry; lost two: Emma and Esther.

Rubendall Jas. farm; Sec. 4; P. O. Shannon.

SARBER SAMUEL, farmer; Sec. 17; P. O. Brookville.

SARBER ALBERT, Farmer; Sec. 16; P. O. Brookville; born in Ogle Co., this state, in 1851; came to this Co. in 1857; owns 80 acres land; married Miss Sarah E. Tate in 1873; she was born in Pa.

SARBER ENANUEL, Farmer; Sec. 32; P. O. Brookville; born in Pa. in 1830; came to this Co. in 1865; owns 250 acres land; has held office of School Director; enlisted in the late war, in the 15th I. V. I., and served till the close of the war; married Mary Chaffee in 1851; she was born in Pa.; have seven children: Rosella A., William Wirt, Lucinda J.,

John Edward, Charles H., Lovina E., Lola Viola; lost four.

SARBER GABRIEL, Farmer; Sec. 18; P. O. Brookville; born in Pa. in 1829; came to this Co. in 1845; owns 220 acres land; holds offices of Justice of the Peace and School Director; married Harriet Michael in 1849; she was born in Pa.; have fourteen children living: Sarah, Albert, Julia A., Elizabeth, Ellen J., Jonathan M., Nathaniel W., Margaret L., Jas. O., Alice M., Andrew J., Ada T., Harry C. and Baby.

Sarber Wm. farmer; Sec. 32; P. O. Fremont. Schnee W. F. farm; S. 17; P. O. Brookville. Schreffler J. A. farm hand; Sec. 17; P. O. Brookville.

SHAFER REUBEN, Farmer; Sec. 29; P. O. Brookville; born on the place he now lives June 18, 1854; owns 160 acres land; married Miss Adella Peters March 28, 1877; she was born in this Co.; have one child.

SHAFER WM. Farmer; Sec. 29; P. O. Brookville; born in Ind. in 1842; came to this Co. in 1852; owns 400 acres land; married Elizabeth Emrick in 1868; she was born in Brookville, Ogle Co.; he enlisted in 15th I. V. I., and served till close of war.

Shelly J. farmer; Sec. 18; P. O. Brookville.

5; P. O. Shannon; born in Pa. in 1844; came to this Co. in 1865; rents 200 acres of his father; enlisted in the 142d I. V. I. during the late war; married Mary A. Stoner in 1867; she was born in Pa.; have 4 children; Ida, Minerva, Mary A., Adella.

Spatz W. S. farm; Sec. 29; P. O. Brookville. Swisher J. farmer; Sec. 21; P. O. Shannon.

VALKAMA HIRAM, farmer; Sec. 6; P. O. Shannon.

WALKEY HARVEY, farmer; Sec. 21; P. O. Brookville.

WALKEY JACOB, Farmer; Sec. 21; P. O. Brookville; born in Pa. in 1808; came to this Co. in 1851; owns 132 acres land; has held offices of School Trustee and School Director; married Mary Winters in 1829; she was born in Md., and died in 1861; has eight children: Benjamin, William, Jacob, Amanda, Elizabeth, Mary Jane, Joanna and Harvey.

Weaver E. farm hand; S. 29; P.O. Brookville. Weaver F. farm; Sec. 33; P. O. Brookville.

WEAVER MOSES, Farmer; Sec. 23; P. O. Brookville; born in Pa. in 1818; came to this Co. in 1864; owns 287 acres land; has held offices of School Director and Highway Commissioner; married Sarah Freas in 1845; she was born in Pa.; have six children: Henry, Jesse, Freeman, Mary, John and William.

ZOBLE HENRY, farm hand; Sec. 20; P. O. Brookville.

#### TOO LATES.

[Received too late for insertion in its proper place.—See pages 383 and 384].

## UNITED BRETHREN IN CHRIST, OTTER CREEK CLASS.-WYSOX TOWNSHIP.

This class or church was organized in the Fall of 1864, by Rev. J. D. Brown. It is a branch of the Hazel Green Class, in Whiteside Co., organized on account of the distance of the members here from Hazel Green. There were three members, or three who signed their names the day they made the organization: Mrs. Susan Winters, John Meakins and W. J. Winters. The class organized with twenty-six members. The day being bad prevented their coming out. They organized in the Otter Creek school house, and worshipped there until 1870, when the original building at Hazel Green was donated by that church or society. It was moved here, on its present location, May, 1870. It was built in 1862, at a cost of \$1,000. Upon its being moved here, it was repaired at a cost of \$650, and was re-dedicated in July, 1870. It has just undergone repairs again at an additional cost of \$230. Ministers of Otter Creek Class: 1. J. D. Brown; 2. C. Wendle; 3. J. H. Grim; 4. J. W. Bird; 5. Wm. Coursey; 6. E. D. Palmer; 7. F. Reible; 8. N. E. Gardner is the present pastor, and lives in Coleto, Whiteside Co. Present church membership, thirty-seven; Sunday-school of sixty scholars in a flourishing condition. W. J. Winters, one of the three organizing members, is leader of the S. D. Manning, class steward; B. M. Beers, Sunday-school superintendent.

#### ELKHORN GROVE.—OLD CLAIM ASSOCIATION.

The settlers were Charles Hawes, T. Hughes, John Hill, Jesse Hill, Clark Green, George Green, and George Maider entered the land from them, which caused the settlers to hold a large meeting in 1846. Many were in favor of sending them across the Mississippi River unless they would give up the land. This they refused to do, and the consequences were that Clark Green was given thirty-three lashes with a raw-hide; Bob Green had received eleven, when they gave up the land. Maider gave up the land, and was not whipped. But instead of giving up the land, they prosecuted the citizens for riot, and many were fined. Old Centre School House, Elkhorn Grove, was built in the Fall of 1835. A man named Ingalls was the first teacher. He was frozen to death in the Winter of 1836, while going home intoxicated. Levi Warner was first Justice of the Peace. M. Z. Landon and Wm. Lowry, first Justices of the Peace under town organ-Elkhorn Grove Mutual Fire Insurance Company was organized in 1868, of people of township. Present officers: Miles Z. Landon, Pres.; Lucius L. Thorp, Sec.; Naamin Woodin, Treas.; William Lowry, Surveyor.

## ERRATA.

J.P. Seedy, page 279, should read "Leedy." Dr. B. L. Miller, page 280, should read "B. P."

Danger, courage and strife, page 281, should read "carnage and strife."

Since friendship, on page 298, should read "sincere."

Hegerman, on page 300, should read "Hegeman."

Tector, on page 300, should read "Tector," and J. G. Garner should read "I. G. Garner."

Pean, on page 301, should be "Pean."
Mellendy, on page 304, should read "Melendy." Teachut should be "Teachout."
Stahler, page 305, should be "Stebler."

Thus they travel together, page 306, should read "traveled."

## A. H. Andrews & Co..

211 & 213 WABASH AVENUE,

CHICAGO, ILL.

Largest Manufacturers in the World of

# School, Church, Office & Bank Fittings,

SCHOOL GLOBES (The very Rest Made.), APPARATUS, MAPS AND CHARTS.

#### SCHOOL FURNITURE APPARATUS.

Andrews' "Triumph" Desk. The best offer the only School in the world, because Dovetailed together.

We believe that we Desk that is durable, and which will grow stronger and stronger by use and time.

It is made by dovetailing the iron into the wood, and the shrinking of the wood only tightens the work.

School Officers will ob-serve that we received the highest award for the Tri-umph School Desks at the Philadelphia International Exposition of 1876.



Send for Illustrated Catalogue of School, Church and Office FURNITURE.

MARQUETRY FLOORING, &c.

CHURCH. HALL

Sunday School Fittings.



No. 4941/2. PULPIT.

No. 613.

We have very large facilities for the manufacture of

# Church Eurniture,

PULPITS, PEWS,

Chairs, Settees, &c.

SUNDAY SCHOOL SEATS.

Estimates sent on short notice.

No. 180. SUNDAY SCHOOL SETTEE. Arranged for sweeping or for entering the Pew. A reversible seat corresponding accompanies the above to alternate.



