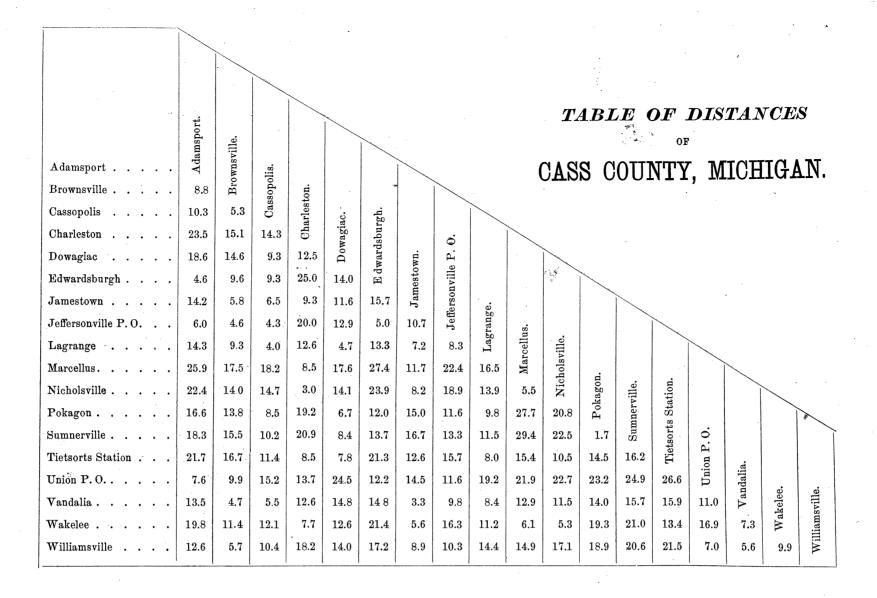




Entered according to Act of Congress in the year 1872 by C. O. Titus in the Clerks Office of the office of the Inbrarian of Congress at Washington D. C.

TABLE OF CONTENTS.

			•	F. 24			PAGE	PAGE
Title	•						1	Milton Township, and Plans of Brownsville
Table of Conter	its .						3	and Wakelee 33
Table of Distan	ces and	Pop	ulatio	on	•		4	Ontwa Township, and Plan of Cassopolis 36, 37
Outline Map of	Cass C	ounty	У	•			5	Mason Township, and Plans of Union, Poka-
Silver Creek To	wnship				•		7	gon, Vandalia, and Nicholsville . 40, 41
Wayne	"				•		9.	Plan of North Half of Dowagiac 44, 45
\mathbf{V} olinia	66 '		•			•	11	Plan of South Half of Dowagiac, and Dow-
Marcellus	•	• .			• .*		13	agiac Business Directory 48, 49
Pokagon	.""		. •	•	<i>(</i> •		1 5	Plans of Edwardsburg, Sumnerville, James-
La Grange	"		•	•	•		17	town, and Charleston 51
Penn	"			*•			19	Plans of La Grange, Williamsville, and Chris-
\mathbf{N} ewberg	"	•	• ,, ,		•		21	tiann
\mathbf{Howard}	"	•	· •				23	Township, Sectional, and Railroad Map of
${f J}{f e}{f f}{f e}{f r}{f s}{f o}{f n}$	"			•			25	Michigan.
Calvin	"						27	Outline and Railroad Map of the United
Porter Townsh	ip, and	Pla	ns o	f Ma	arcell	lus,		States.
${f A}$ damsport	, and A	\mathbf{nder}	sonvi	ille		30	, 31	



POPULATION OF CASS COUNTY,

Michigan.

BY CENSUS OF 1860 and 1870.

	1860.	1870.
Calvin Township	1,375	1,788
Howard Township	1,139	1,171
Jefferson Township	1,071	1,047
La Grange Township	1,702	1,884
Cassopolis		728
Marcellus Township	753	1,255
Mason Township	768	809
Milton Township	575	594
Newberg Township	861	1,314
Ontwa Township	879	995
Adamsville		104
Edwardsburg		297
Penn Township	1,303	1,421
Pokagon Township	1,249	1,386
Pokagon	,	22 8
Sumnerville		184
Porter Township	1,832	1,933
Silver Creek Township.	1,102	3,084
Dowagiac	1,181	2,047
Volinia Township	993	1,414
Wayne	938	999
Total	17,895	21,094

POPULATION

STATE OF MICHIGAN BY COUNTIES. CENSUS OF 1860 and 1870.

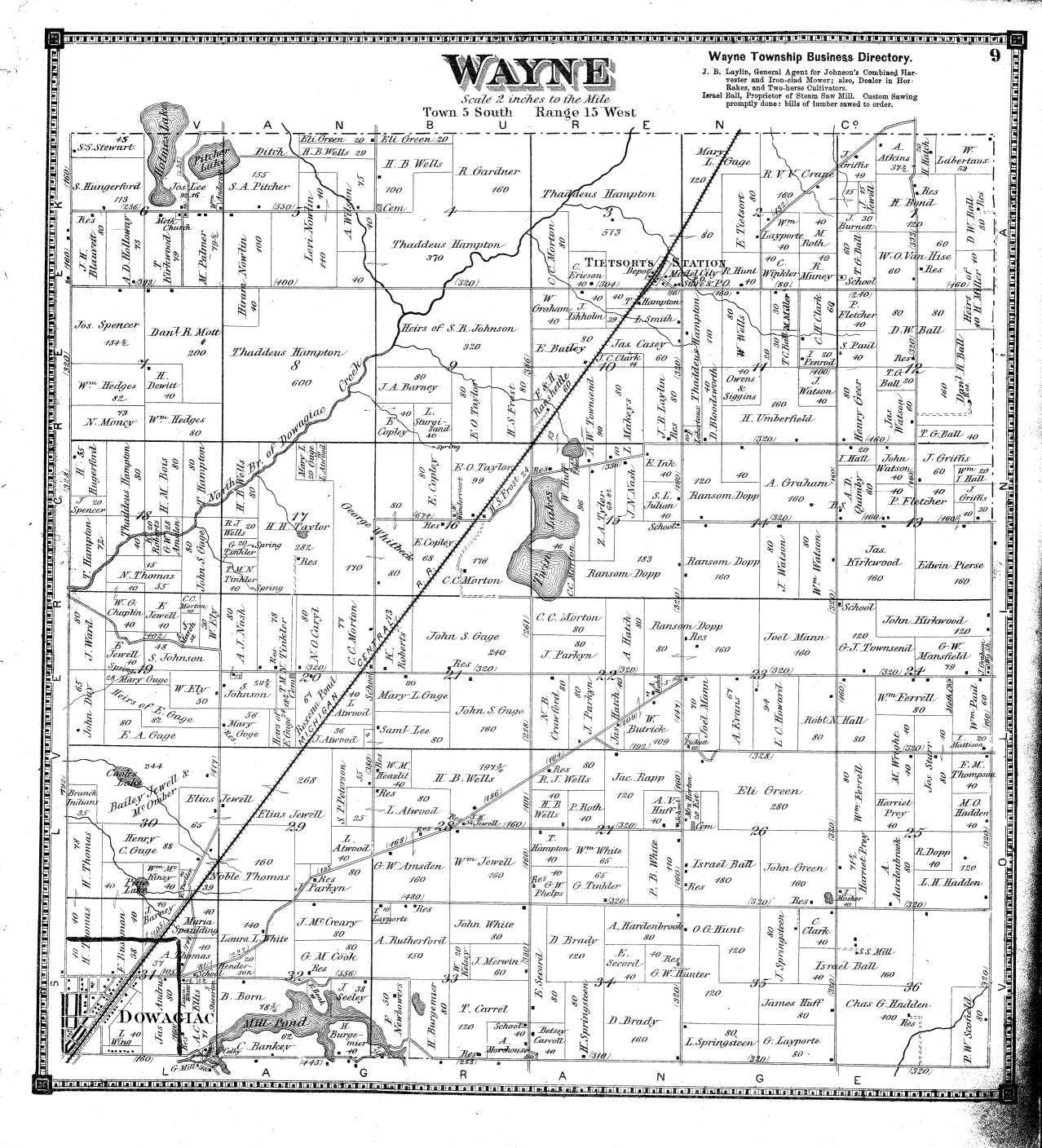
Counties.	1860.	1870.	Counties.	1860.	1870.
Alcona	181	696	Leelanaw	2,445	4,576
Allegan	16,091	32,105	Lenawee	38,497	45,595
Alphena	317	2,756	Livingston	16,629	19,336
Antrim		1,985	Mackinac	1,939	1,716
Barry	14,041	22,199	Macomb	23,112	27,616
Bay	3,169	15,900	Manistee	874	6,074
Benzie		2,184	Manitou	1,043	891
Berrien	$22,\!274$	35,104	Marquette	2,899	. 15,033
Branch	$21,\!197$	26,226	Mason	831	3,263
Calhoun	29,398	36,569	Mecosta	1,017	5,642
Cass	17,895	21,094	Menominee		1,791
Charlevoix		1,724	Midland	782	3,285
Cheboygan	599	2,196	Missaukee	•••••	130
Chippewa	1,544	1,698	Monroe	21,648	27,483
Clare	•••••	366	Montcalm	3,984	13,629
Clinton	13,923	22,845	Muskegon	3,893	14,894
Delta	1,172	2,542	Newaygo	2,767	7,294
Eaton	16,574	$25,\!171$	Oakland	38,020	40,867
Emmett	1,155	1,211	Oceana	1,802	7,222
Genesee	22,607	33,900	Ogemaw	•••••	12
Grand Traverse	1,288	4,443	Ontonagon	4,575	2,845
Gratiot	4,027	11,810	Osceola	27	2,093
Hillsdale	26,301	31,684	Oscoda	•••••	70
Houghton	9,253	13,879	Ottawa	13,127	26,651
Huron	3,167	9,049	Presque Isle		355
Ingham	17,456	25,268	Saginaw	12,758	39,097
Ionia	16,665	27,681	Sanilac	7,623	14,562
Iosco	175	3,163	Shiawassee	12,888	20,858
Isabella	$1,\!445$	4,113	St. Clair	26,814	36,661
Jackson	26,664	36,047	St. Joseph	21,111	26,275
Kalamazoo	24,663	32,054	Tuscola	4,885	13,714
Kalkaska		424	Van Buren	15,230	28,829
Kent	30,743	50,403	Washtenaw	35,747	41,434
Keweenaw		4,205	Wayne	$75,\!284$	119,038
Lake		548	Wexford		650
Lapeer	14,875	21,345	. ₩ 	751 110	1 104 050
			Total	751,110	1,184,059
Į.			•		

APPROXIMATE POPULATION

UNITED STATES,

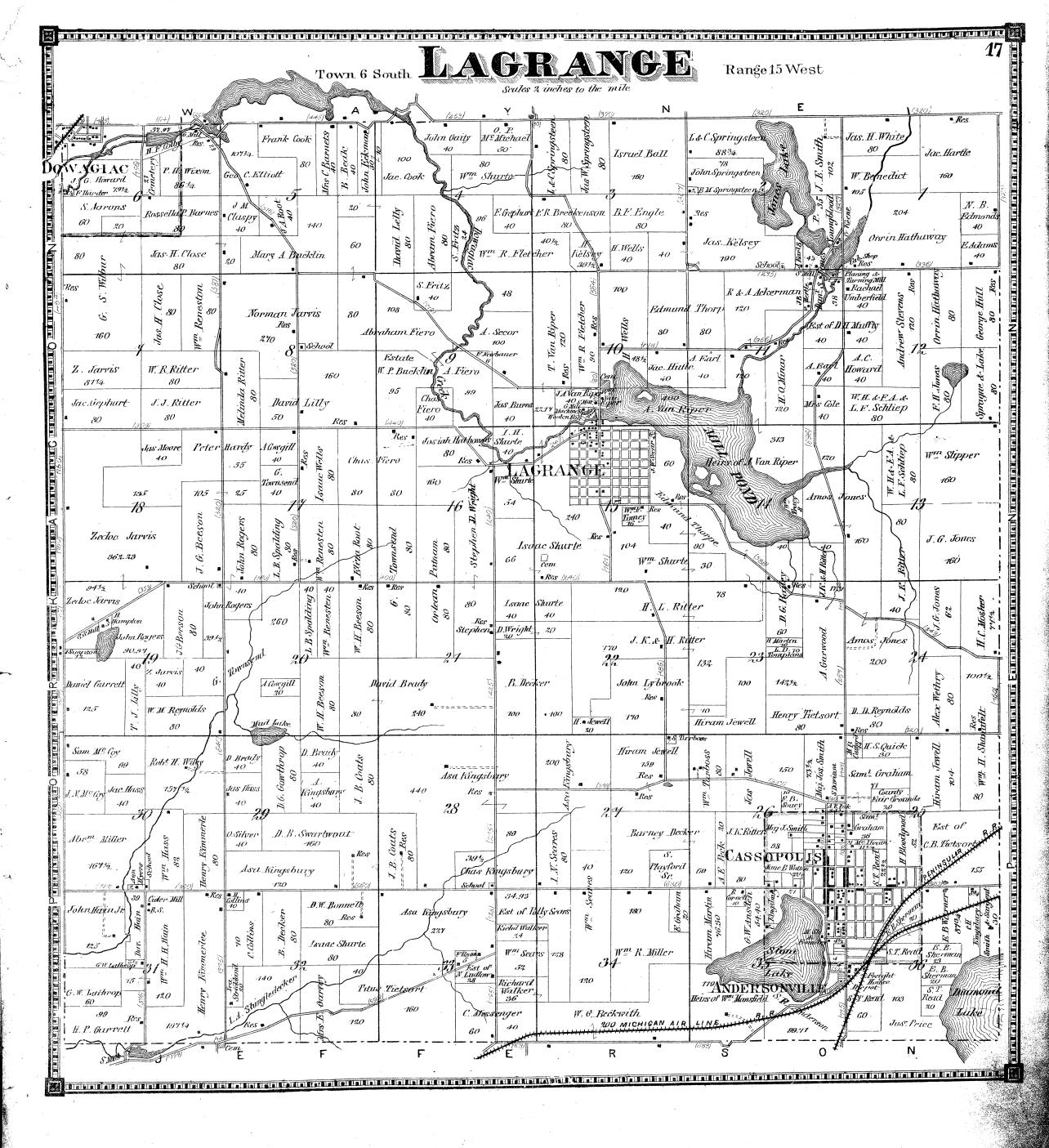
CENSUS OF	1860	and	1870.	,
STATES.	18	70.	18	60.
Alabama	996	,992	964	201
Arkansas		,471	435	
California	560	,247	379	994
Connecticut	537	,454	460.	147
Delaware	125	,015	112	216
Florida	187	,748	140.	424
Georgia	1,184	,109	1,057	,286
Illinois	2,539	,891	1,711,	951
Indiana	1,680	,637	1.350	.428
Iowa	1,191	,792	$\begin{array}{c} 674 \\ 107 \end{array}$	913
Kansas	364	,399	107	206
Kentucky	1,321		1,155	,684
Louisiana	726	,915	708	,002
Maine		,915	628,	279
Maryland,		,894	687	,049
Massachusetts	1,457	,351	1,231	066
Michigan	1,184	,059	749	,113
Minnesota	439	,706	172	,023
Mississippi	827	,922	791	,305
Missouri			$1,\!182$	
Nebraska		,993		,841
Nevada	42	,491	6	,857
New Hampshire		,300	326	,073
New Jersey	906	,096	672	,035
New York	4,382	,759	3,880	,735
North Carolina	1,071		992	622
Ohio	2,665	,260	2,339	,511
Oregon		,923	52	,465
Pennsylvania	$3,521 \\ 217$,791	2,906	$,\!215$
Rhode Island	217	,353	174	,620
South Carolina	705	,606	703	,708
Tennessee		,520	1,109	
Texas	818	,579		,215
Vermont	330	,551	. 315	,098
Virginia	1,225	,163	1,596	,318
West Virginia		,014		
Wisconsin	1,054	,670	775	,881
Total States	38.113	.253	31,183	744
TERRIT	ORIES			, ,
Arizona	, 9	,658	}	
Colorado	39	,864	34	,277
Dakota	14	.181	. 4	,837
Dist. of Columbia.	131	,700 L,999	75	,080
Idaho	. 14	£,999)	•
Montana	. 20),595)	
New Mexico	. 91	L,8 7 4	l 93	,516
Utah	. 86	5.786	40	,273
Washington	2	,955	5 11	,594
Wyoming		9,118	3	
Total Territories.	116	2.730	950	,577
Total States				
		,,20		, , 44
Total U. States	38,555	5,98	31,443	3,321

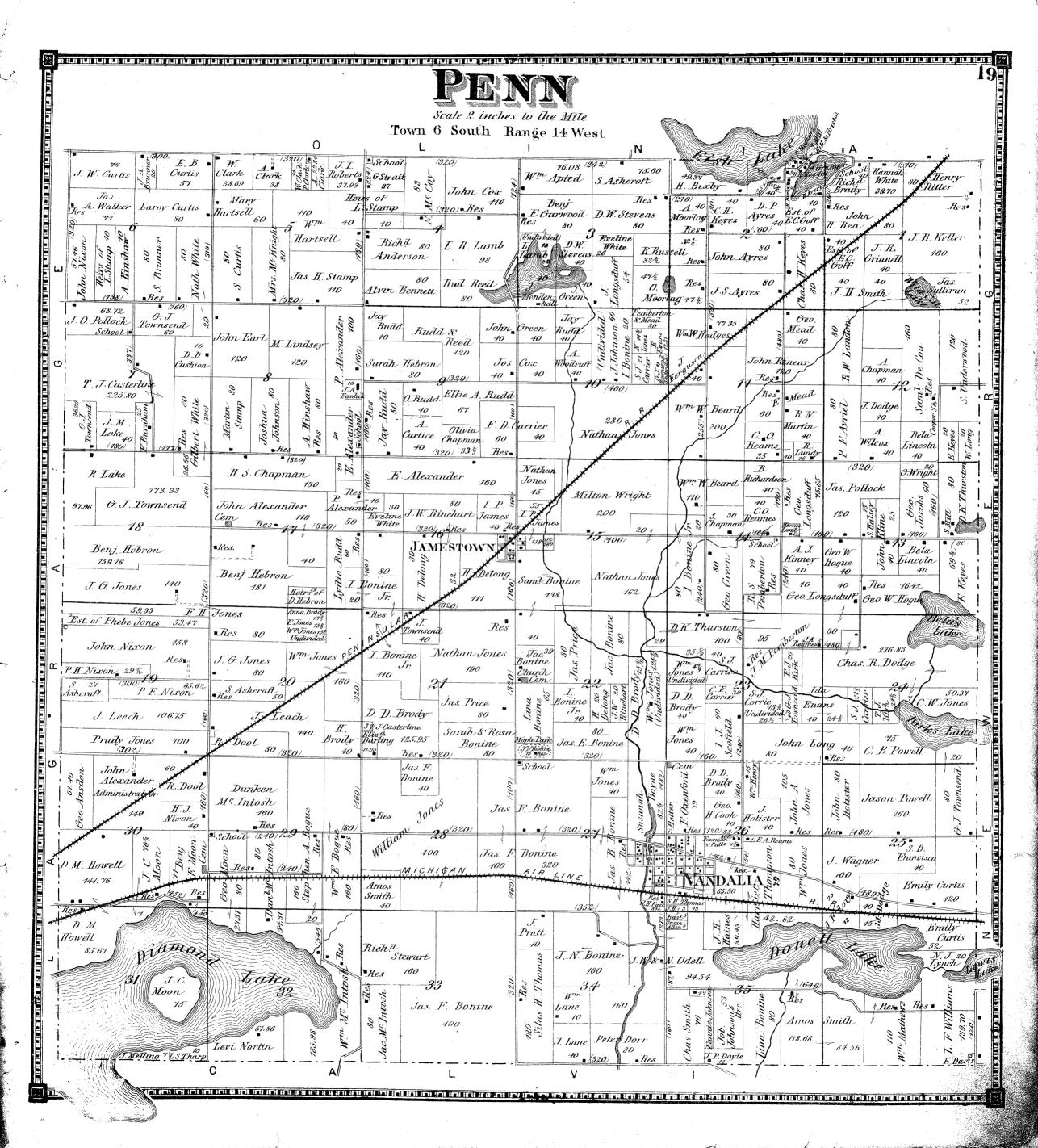


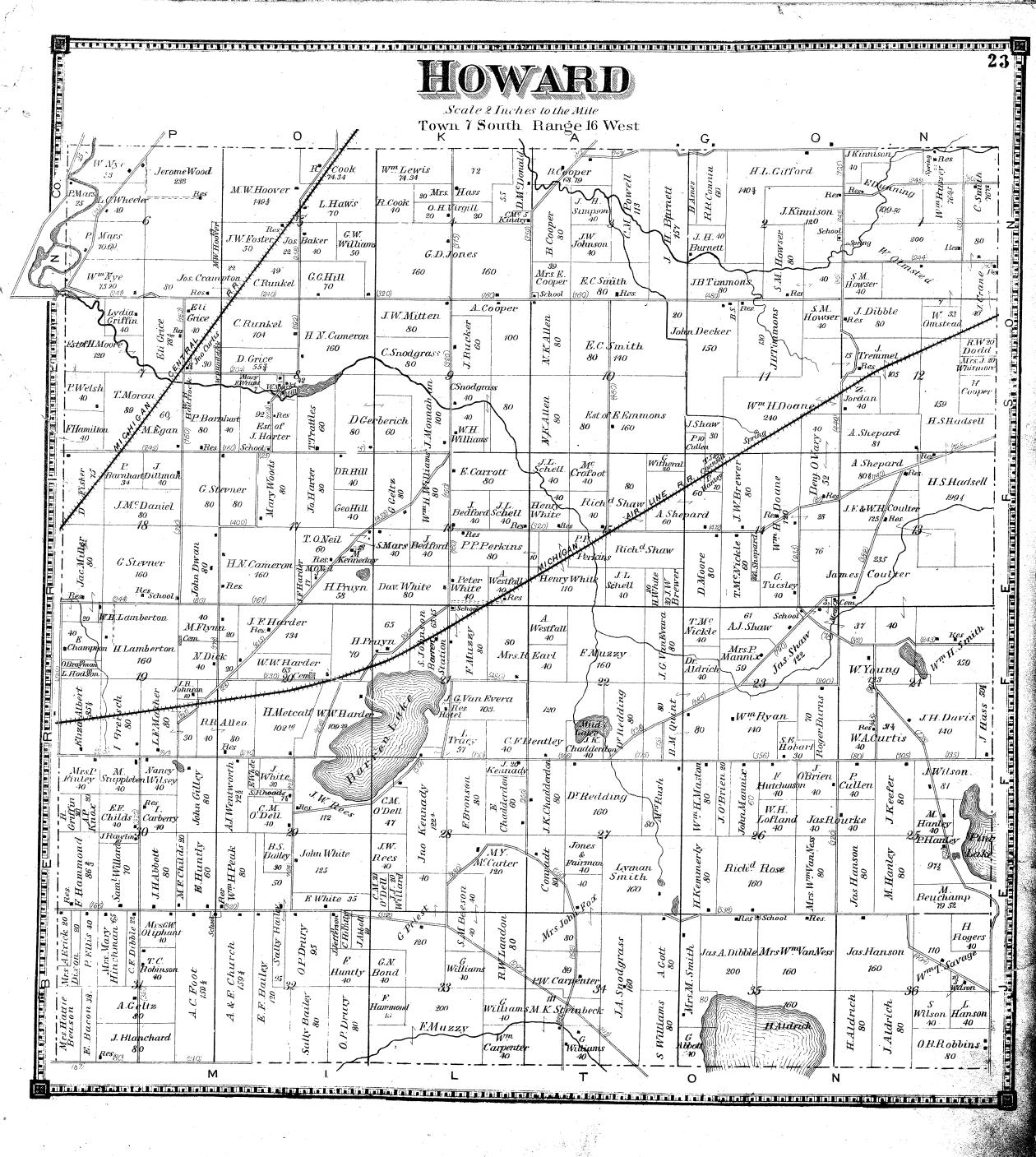


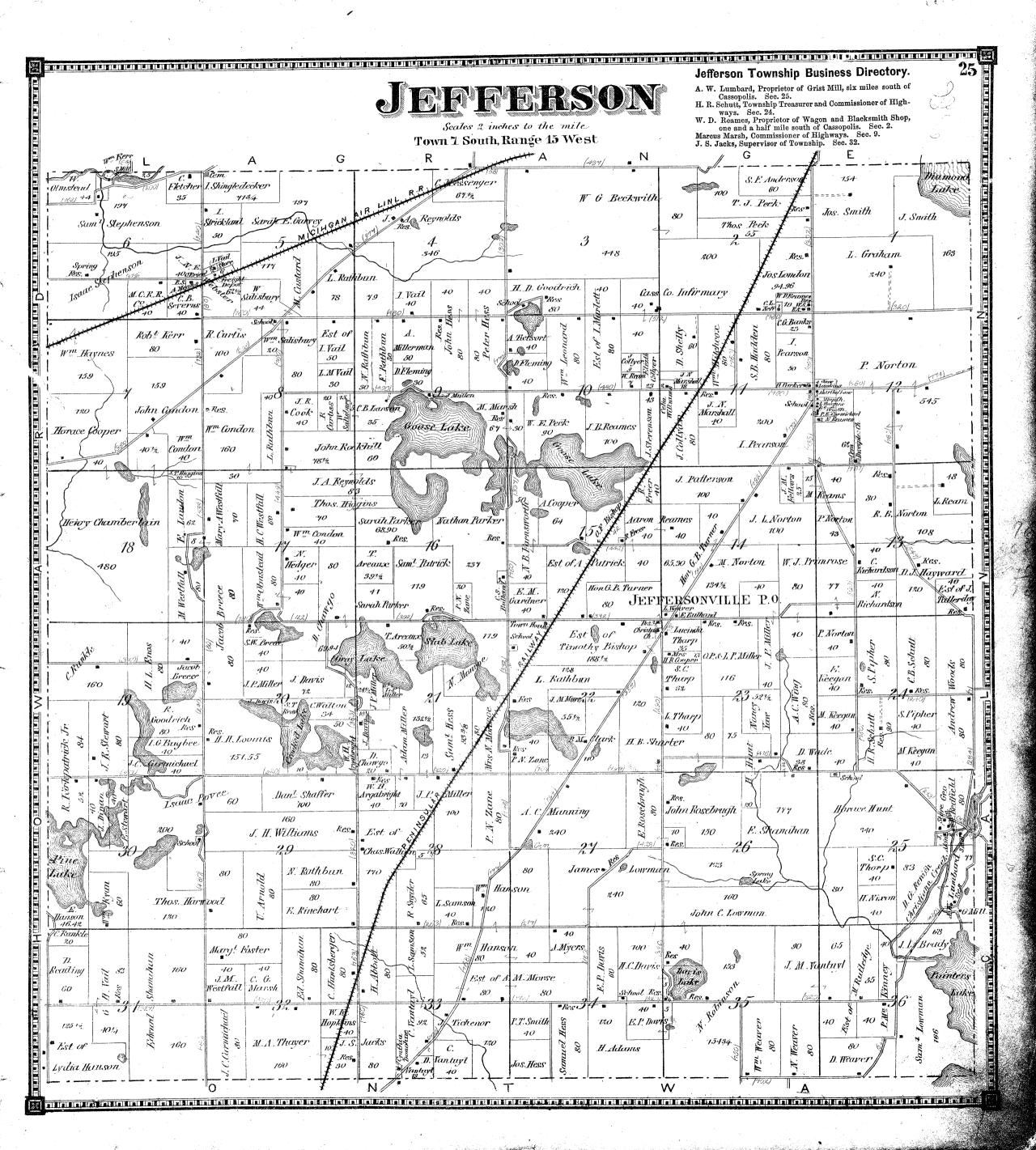
	New York		11
		Scale 2 Inches to the Mile.	
No.		Town 5 South Range 14 West	44 44
		42 - 4 Morris (80) (80) (80) (320) (# .
	7	APine A.J. Foster 10 L.Welcher 34 Sam! Morris 33 64 Sam! Morris 33 64	
		DBall 200 Fred Smith Conrad Gant Wood Elias Morris	
		Jasper Van S J S S S S S S S S S S S S S S S S S	S
		Mariah Wheaton 40 40 Vought 120 153 \$ B.G.Buell L.B. Lawrence	
		T.P.Bond 160 160 160 S. J. S.	
		Res T.J. H. Caswell S. C. H. D. F. S	
		TFBond E 60 40 WJBaxter 40 80 Samt Rich 30 E LBLawrence) D
		Switzer S. vancuren	
		B Graham A. WmI Hall S. S. J. Chavileer F. E. Warner	
	(480)	3	
Z		ER STOR Robt-King 20 ER 40 E School	
2		AJ Simpson S & Land S & La	
		Jas S. Jos Warner A. John Zimmerman	
		Resa 40 18 180 180 180 180 180 180 180 180 180	
		Hes Sarah A A J. Zimmerman Strong Welcher Rutherford	la l
		28 H 119 & W. Huff B. F. Gard 22 4 2 2 2 2 2 2 2 2 2 2 2 2 2 2 2 2 2	
3 8 9 5	(320)	40 Cem School (320) Res. 40 S S S S S S S S S	Ш
1 1 1 1 1 1 1 1 1 1 1 1 1 1 1 1 1 1 1		30 S Wellard M.I. Gard N. H. Goodenough S Denise Wetherelt Shart Cietian S Huft 40 40 S 40 40 S 40 S 40 S 38	
R		W. Traster 42 Groves Jac. Groves F. F. Card Wm Kirby 40 Geo. Corner Thos. Corner 148 935 W. L. GoodspeedBowles 120	
NI BIN	y	10 10 10 10 10 10 10 10	J
Z		H.G. 11 Corne Words May 15 15 15 15 15 15 15 15 15 15 15 15 15	
	72	Jas Apted	
22 28 28 28 28 28 28 28 28 28 28 28 28 2	is is	** (290) Res Res Res (320) ** (320) ** (320) ** (320) ** (320) **	
MIN NIE		Jas Apted Simon B Poor Simon B Poor P	C E
A B I		$\begin{bmatrix} E \\ E $	
	1000	30 Barrett & Res. 35 D. 9035	
>		Daniel Huff Sam Lowery Mariah Wheaton Res M DH Good nough	
	35	120 120 Lucas Stutting Brown Beebe E 160 160 50 40	A
	100 01	*Res* N.I. Wm Chas TH CI P 5 5 C T P80	
	"Hurti	The second secon	
	W.		NISTRIA.
	1	80 524 80 School \$ 80 C	Σ
		137 N. Shanafelt 160 160 I. Bonine Ir E S N. Guffin Hannah Levi Garwood S	4
	+	Windspield that 40 40 40 20 Fallow List in 1910	ARTISTA K
		P (320) E (242) N (242) N (242) N (270) P (270	

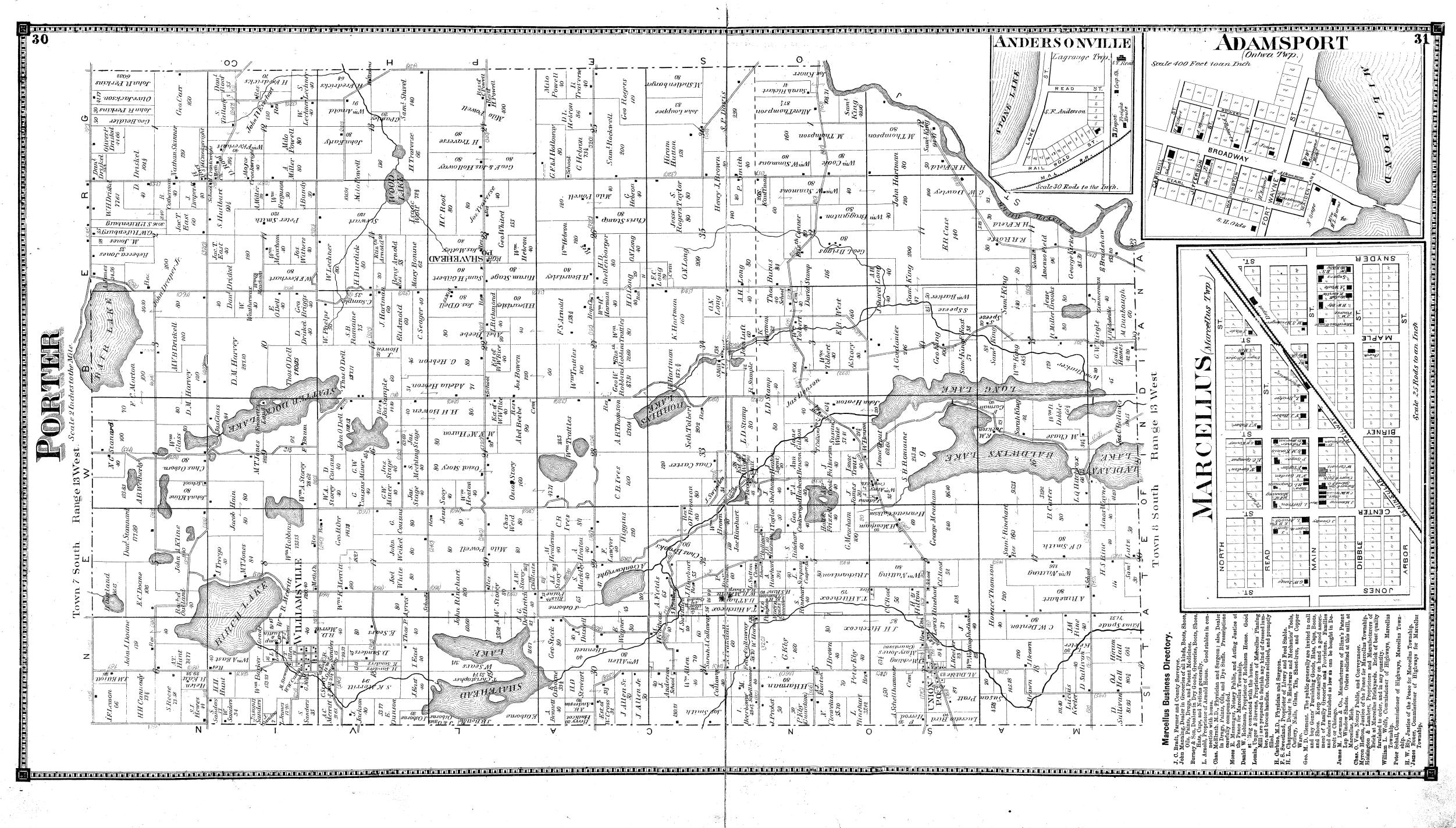
TOWN 5 SOUTH HAUSE STORY NOT 15 Trainburs TOWN 5 SOUTH HAUSE STORY TOWN 5 SOUTH HAUSE STO								AMILION, MINISTER,					13
S. D. S. D. S.			0		Town	5 South	Range1			ě			
AS Department of the property	_	· · ·	598) A /		B		J (240)	(34) R (80)	E	(445) N	Co	O. ₍₂₄₀₎	
Secretary of the second state of the second st		M Kern 40 W ^m HPaddock	Howland 69 40 J. Cave Wedge 38	Curts 5 5 Young E Etizth Kinney Bartlett	Win S.YoungHerbert	Castner 69 (85)	E.S.Mack		58\62	n C. Tappin	Tappin 9987	82 20	
Short of strick St. Difference St.	* ***			I.S.Stone	E Newth	O. Holden Holden	J.F. Fuller Newcomb 403 35	Geo. Griffin 36,95	Est. of H		(305)	80 Mathews	80 (305) CO
Different land with the control of t	ا ۲	State of Mich		(2)	80	40	40		Sears 60 H	180	Byron F.Beebe 80	7 4	
S. S. Righter S. S.		R.J.Huyck	Jno Hice	30 School	Shanon Vincent 40 40 C. WMHH	Timm H				120	Matthew Matthe	200	00
The control of the co	-	• • • • • • • • • • • • • • • • • • • •		10 40 1020 10 S I. Casselman Mullen	Drury Vincent 40 40 FR. CM. Littell Bootman	P. Gerold	ident DI	92 40 • 92 92 40 •	Res Res	10 nes(320)	School Reg Mrs	Vm Carrier	
S. Bigitler S. Bi	-	U.S. M. Goodspeed 59 67	Morton	Wm Hough &	M.Vandercook	TE TAS Ohls	CBatchelor	Hes 80	80 00 40 40	19	00 10 10 10 10 10 10 10 10 10 10 10 10 1	J.Westveer 80 Cath	z
The second of th	i	S. S. Bailey	elland 80 Bodge: 80	J.V.Lewis 100 Challesebron	L Michigan	OBeck Poorman 40 40	• Res W.H. Errec 40	TP. L Studley Vdall	40 00 00 M	N. Bucklin 40 Res	30 Burnam	Geo.Vliet	
Handle J. W. H. W.		(309) 18		80 (388)	HKnick	erbocker Taisington 40 6 8	AR AR		Fenest	CA. ermacher* 80 4 N 20 ====	624	80	Ш
Finale Have Forman As Property As I should be a second as the second as I should be a second as I shou		Ann C. Haight 82 J.W. Christie Etter 40 40	Hall Hall Chas	Hartman 40 J.M. Ho 10	Beebe 40 JohnKo sington ¹²⁰	Ely 40 40 HM Vottinghar	93	Rocker 40	220	Ilizate Bair.	55	Spaya Z	90
Hayon Distry 1. Shore		Property C. A George 40 Finch Huyek J. School Etter	50 1072	Howe 1	HH. Poorman	W	58 GWJone	Hes Hes Hes Hes	Shoemaker School = HLutes ST	use	St Sam L Bright		S
We will be a series of the ser		Huyek D Elsey 71.38 80	894	<u>Ditch</u>	Schall \$2		Cooper it (280)	2 in the second	038) • 0300 • 1	W ^{rm} Patmer 40	Win Sears D.CM Intire 30 50	1	- γγ 0
Willer Honne H Daylon Hong Hong Hong Hong Hong Hong Hong Ho	<u> </u>	I Shore Huyck		93) Res \$	nool (240)	Res •	Danie Danie HAI	er Stewar	S.J. E	Cotherman 40	40 Mich 40	40 Hartwee	u _
To the state of th		Wolf Wolf	140		80 60 8	so s	Bradt SMull	93 Littl	A.S. Hille	M. Beson	Homig 40 (324) 58 M. Kasdorf		<i>وہ</i> ا
Am Boyce A Scott S		JE Goff Vy (77)	H D 44	J.H.S.	28		Est of Adaline Brown	Hutler \	T.Nickel	Peter 5	1 40 25 mu	Chrader Ster	
Tones of Hudin T. Walter Patrick Stevens Walter Pat	A	MILLOUGE RICOTT South	A Huyck W	Hough 33	160	77 140 00 2 00 3 00 3 00 3 00 4 00 4 00 4 00 4 00 4	80	Pig.	80	Bowers C	J. C. H. C. H. S.	Conservation of the second	
Keenë N 40 S. White Patrick Stevens 40 A0 A0 A0 A0 A0 A0 A0 A0 A0	11	150 160	15 E	W.W.20	hart peed illeyput		Stong 78	80 2	80 Hes School	ugton	Burn 80	s & Bro	15
WAKELER 80 McDonald Savage Savage Savage 8 100 F To See Caul Hes 1	Joi	White I	C. C. Patrick Stevens	Tugore 120 1700 1700	7. C Gep. 160	· · · · · · · · · · · · · · · · · · ·	8	Q J	80 2 AF	Willer	Lake S	36	
N E W B R' G	V	VAKELER 80 McDonaid 40	F. J	Jas. 1 HHa	,		Geo.Ran Geo.Ran EB. Goou	I.C.Bas.	,7 3	Jos Caul			
TO THE POST OF THE PROPERTY OF THE PROPERTY OF THE POST OF THE POS			E				В			R			
				ייו היו ובו) זיא וכון לבון	। को कि का कि है।	क्षा हर हर हम हम	ार्त्त हर तुम्ह क्या हर	ប្រើស្នា ក្រាស្នា ក្រាព្	ત્યા મુજબ જિલ્લા છે. તે તે	ក្រស់ ស្រា មេ ស្រា មេ		ក្សាការ ក្រៅ ក្រៀ អូម៉ា រ	

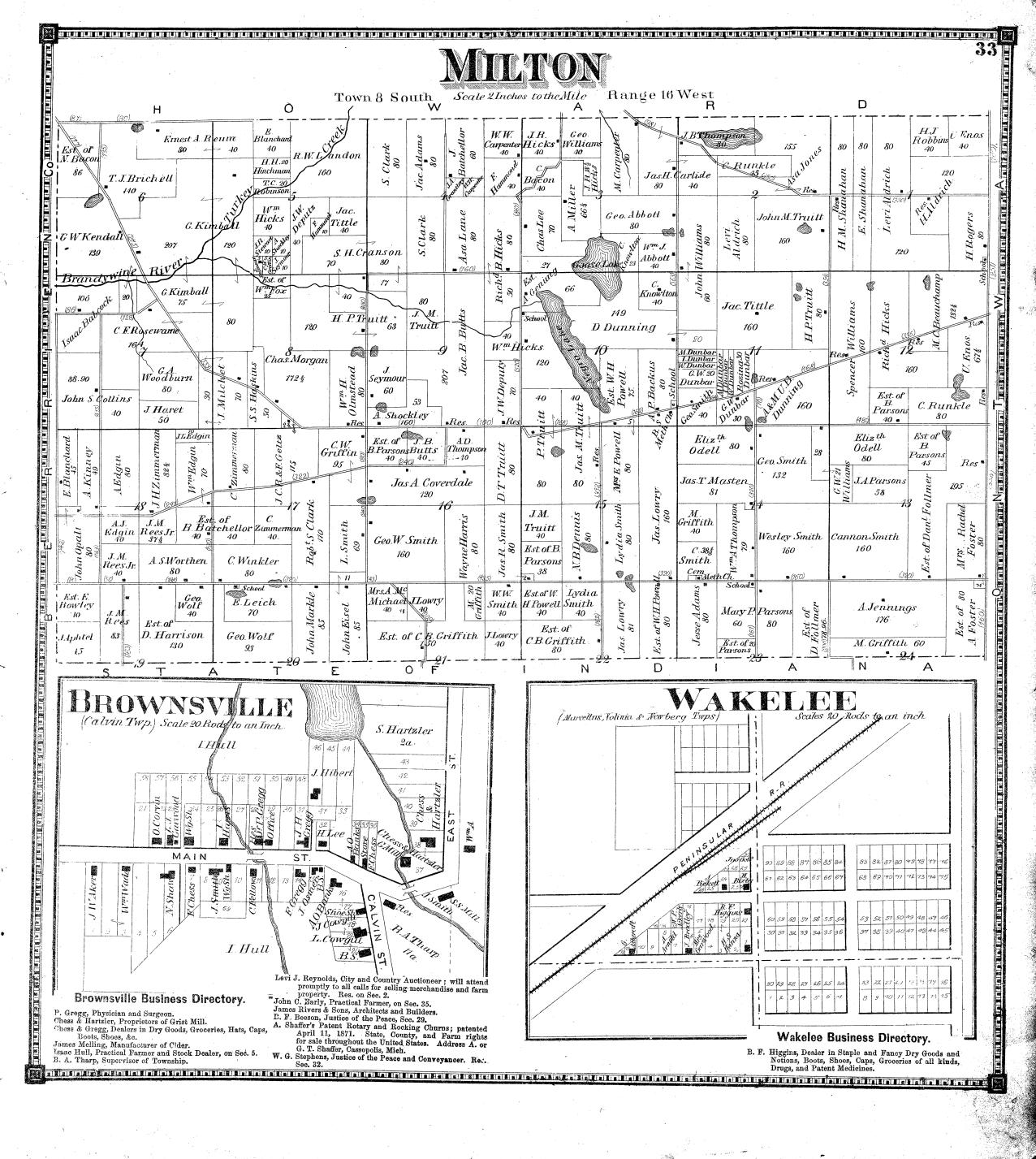


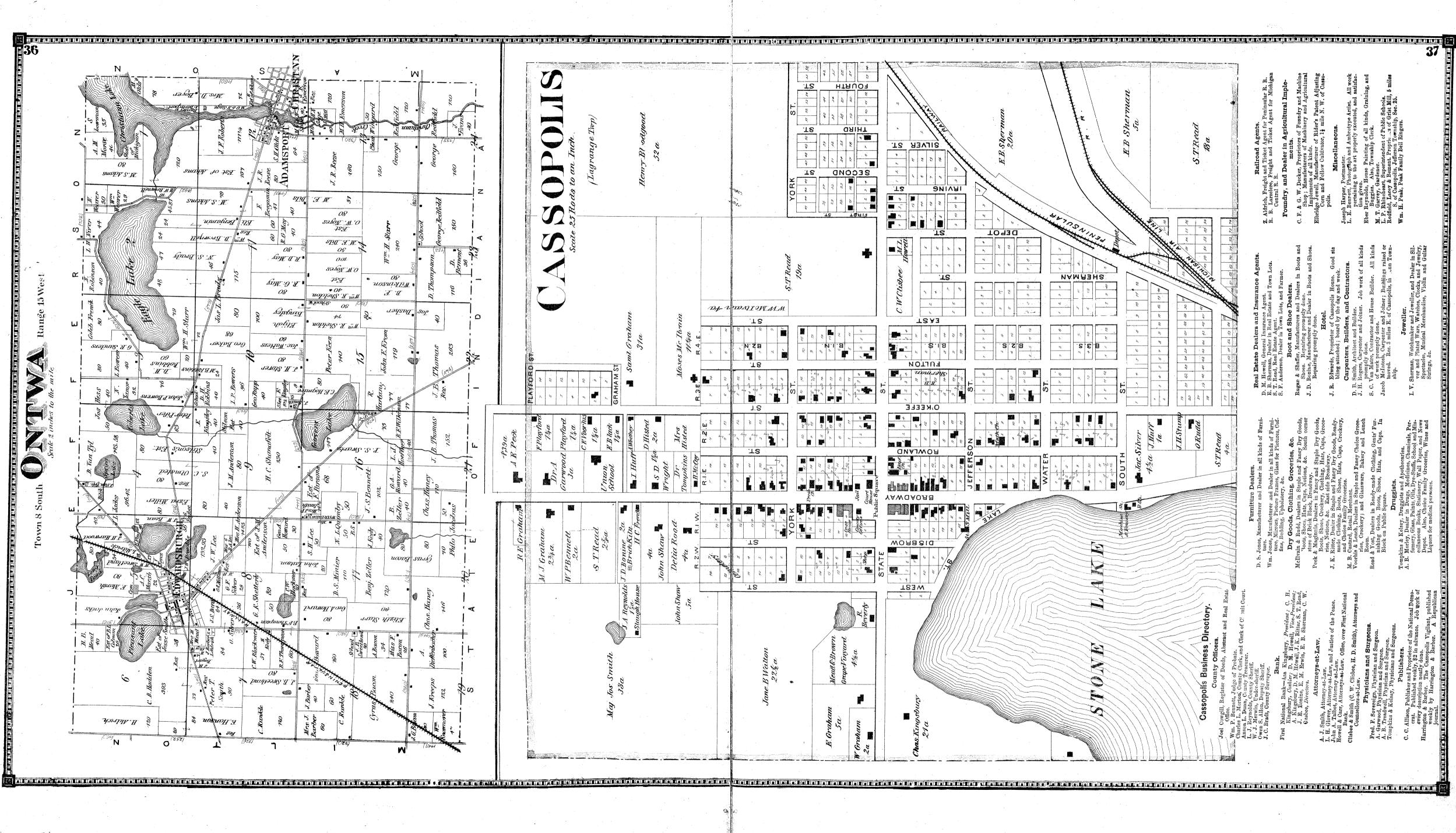


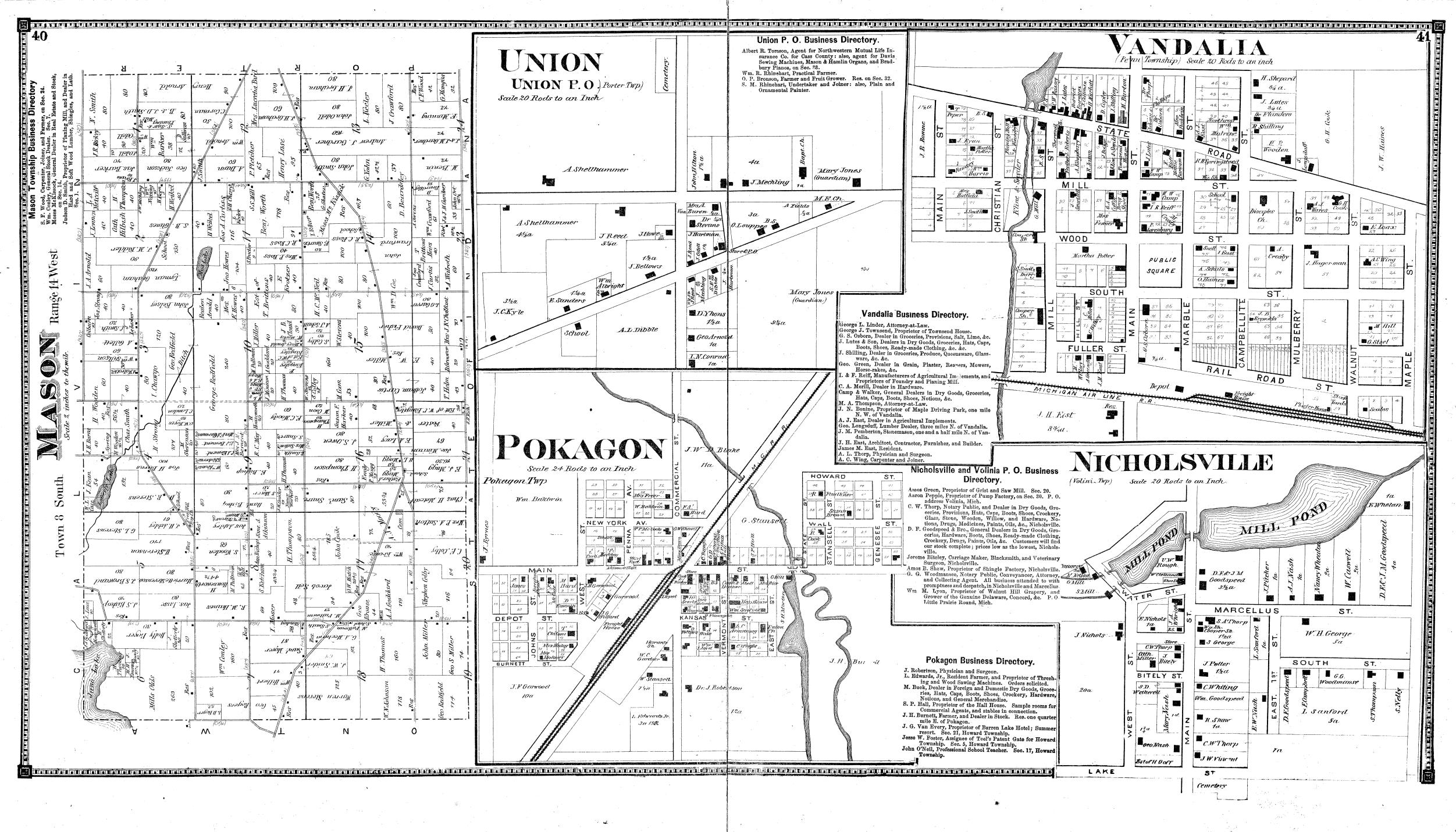


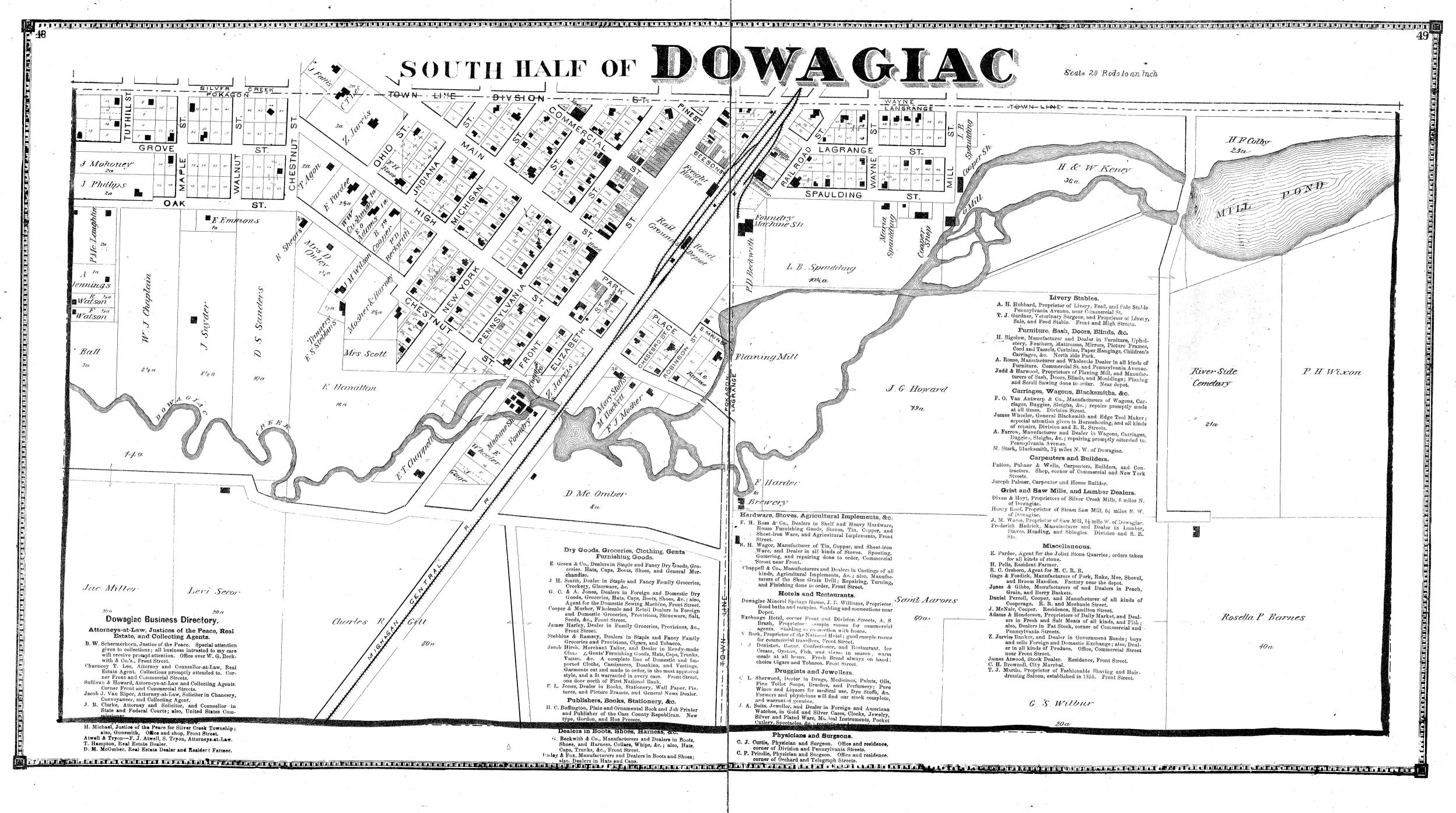




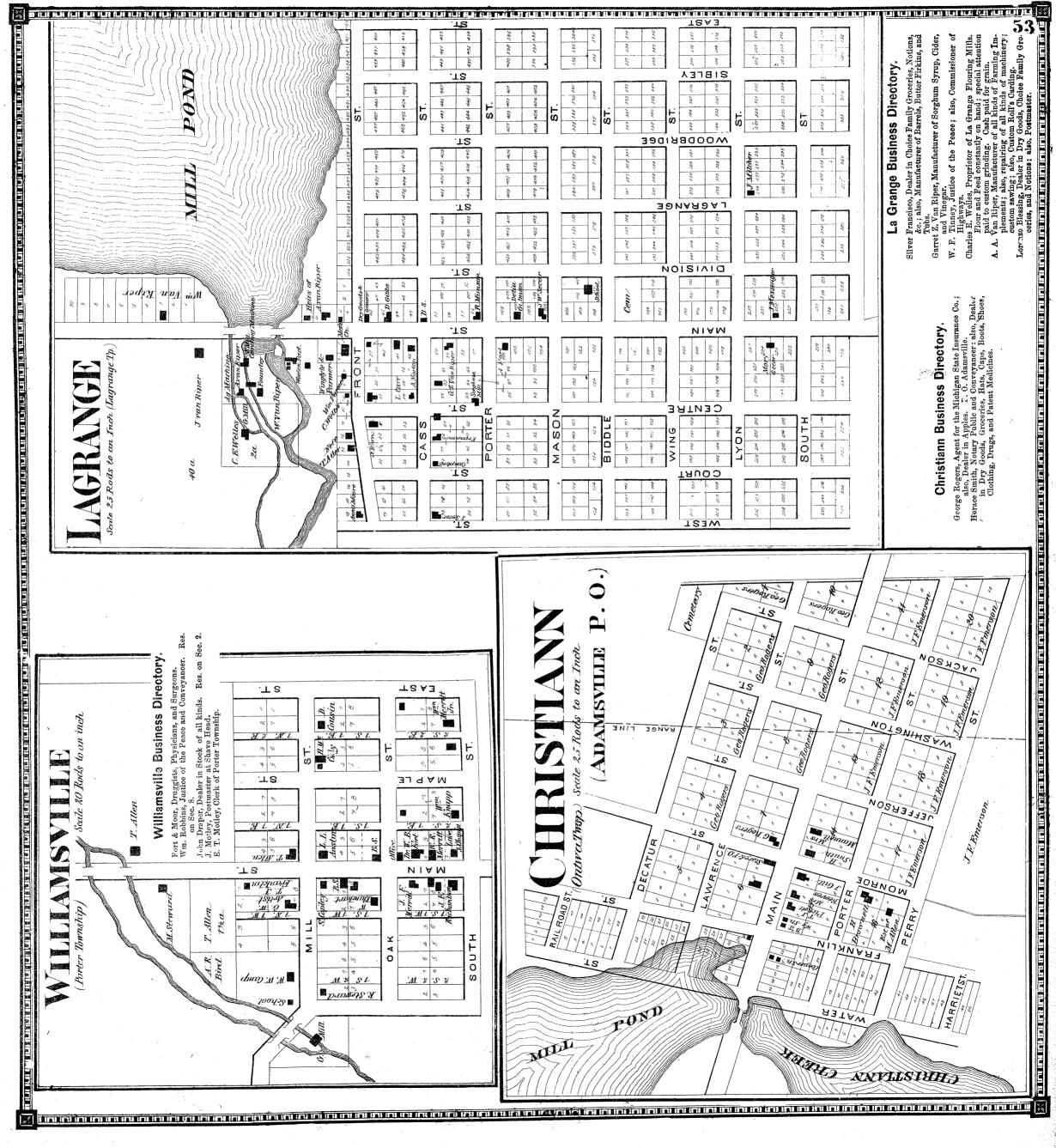








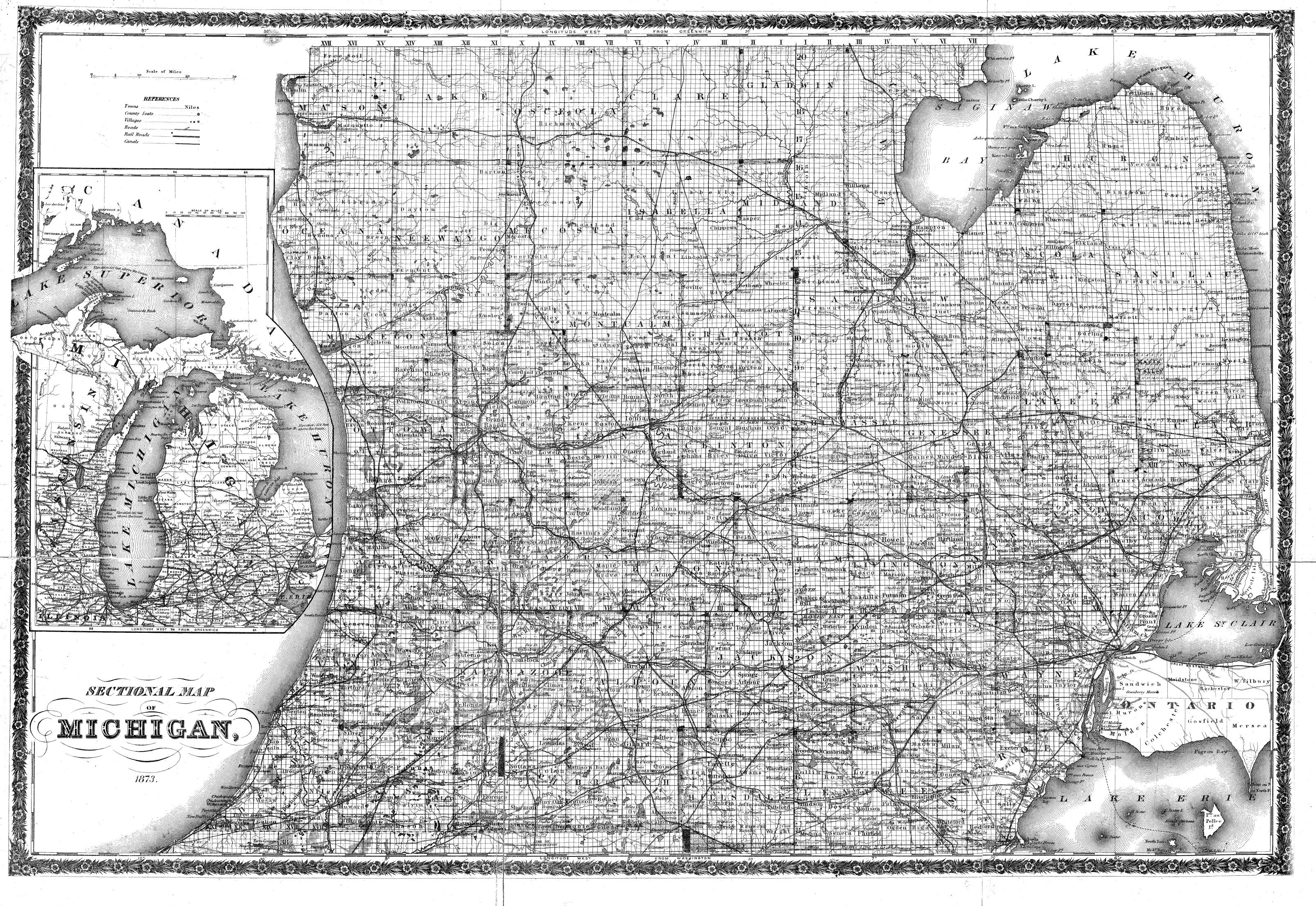




1

Q





ATLAS OF CASS COUNTY - TITUS - 1872

RECEIVED: Book had been previously repaired. Covers were held together and to the book by black thread. Paper was deteriorated with oily finger marks in the lower right-hand corner of each page. Book had cloth covers with leather (calf) back. Most of back was missing. Covers were worn away at edges and corners. Back cover was somewhat abraded.

TREATMENT: Picked to pieces. Repaired title page by leaf casting to fill in holes. Removed old guards, cut maps along fold lines. Laminated all pages. Guarded pages. Bound in scrapbook style with lockpins.

MATERIALS: PROMATCO reinforcing paper, end sheet paper, nylon tissue, polymide heat-set tissue. 100% rag museum board, McBee saw-tooth lockpins, Pyroxylin impregnated cotton buckram, Davey "Red Label" binders board, Swifts ZF295 hot glue, LAL215 P.V.A., Talas #30 wheat paste, 23K gold.

JAMES W. CRAVEN October 32, 1977

