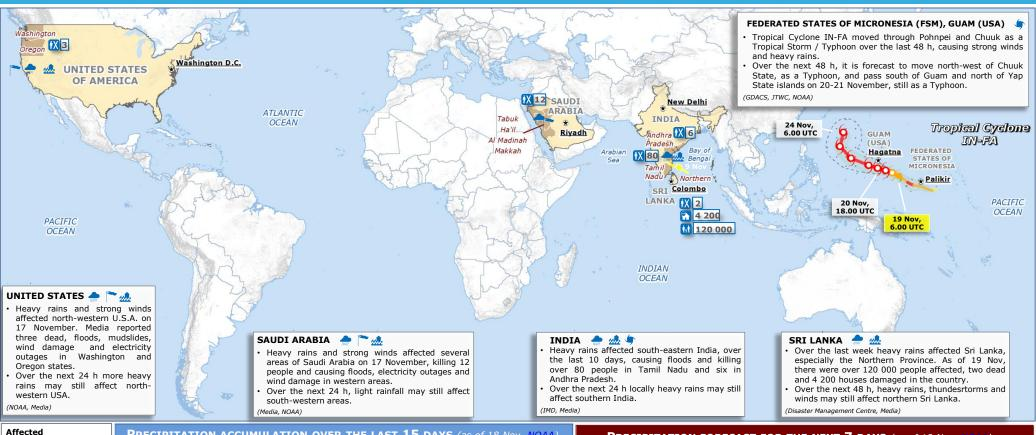
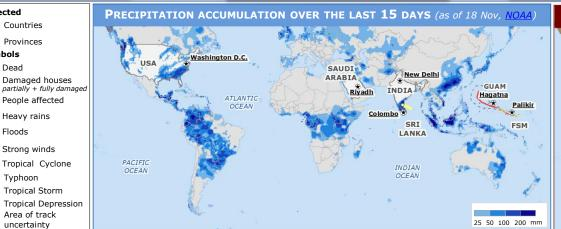
Emergency Response Coordination Centre (ERCC) - ECHO Daily Map | 19/11/2015 **World – Severe weather events**







Countries Provinces Symbols

Damaged houses

M People affected

Strong winds

Tropical Cyclone

Area of track

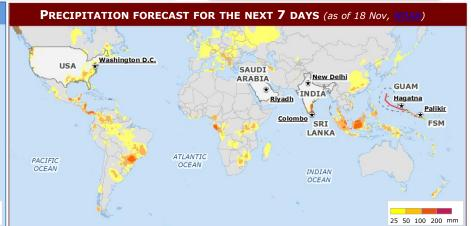
uncertainty

Heavy rains

Typhoon Tropical Storm

..... Floods

Dead



Copyright, European Union, 2015. Map created by EC-JRC. The boundaries and names shown on this map do not imply official endorsement or acceptance by the European Union.